

# THE UNIVERSITY OF HONG KONG LIBRARIES



Hong Kong Collection

## Public Transport in Hong Kong – A Guide to Services 1998

















#### **GUIDE**

TO

## HONG KONG'S BUS, LIGHT BUS, RAIL

AND

### FERRY SERVICES



#### PUBLIC TRANSPORT IN HONG KONG — A GUIDE TO SERVICES 1996

Introduction	5
Enquiries Hotlines of Public Transport Operators	7
Index—Citybus, CMB, KMB Kowloon Local Routes/	
NT Local Routes, Cross Harbour Routes and NLB	9
Public Transport Services Index—by Area	
Hong Kong Island	22
Kowioon	27
New Territories including Outlying Islands	32
Public Transport Services by Operators	
Hongkong Tramways Limited Services	41
Peak Tramway Company Limited Services	47
Mass Transit Railway Corporation Services	48
Kowloon-Canton Railway Corporation	
—Heavy Rail Services	62
Kowloon-Canton Railway Corporation —Heavy Rail Feeder Services	66
Kowloon-Canton Railway Corporation —Light Rail Transit Services	69
Kowloon-Canton Railway Corporation  —Light Rail Transit Bus Services	74
Citybus Limited	79
China Motor Bus Company Limited Services	. 108
Kowloon Motor Bus Company (1933) Limited Services	158
Cross Harbour Routes	336
New Lantao Bus Company (1973) Limited Services	372
Public Light Bus 'Green Minibus' Services	
Hong Kong Island	386
Kowloon	426
New Territories	456
'Star' Ferry Company Limited Services	530
Hongkong & Yaumati Ferry Company Limited Services	532
Other Ferry Services	563
Taxi Fares (as at Feb 4, 1996)	597
Map—The Territory of Hong Kong	

#### INTRODUCTION

The people of Hong Kong make some 10 million passenger journeys a day on the territory's comprehensive and efficient public transport network at relatively low costs.

The Transport Department is publishing this service guide for the 13th year. The guide contains information on our railway, bus, tram, minibus, taxi and ferry services. It aims to help passengers in planning their journeys. At the same time, we also encourage major transport operators to provide service information to commuters.

In this Guide, Part 1 contains the telephone numbers which passengers may use to make enquiries about public transport services.

Part 2 is an index of the services provided by franchised bus operators.

Part 3 is an index of public transport information grouped by area to help passengers identify the most convenient public transport routes for any particular journey.

Part 4 gives detail on the routes, fares, journey distances, first and last departure times, headways and journey times of scheduled public transport services.

Part 5 shows the urban and New Territories taxi fares.

A map of Hong Kong is displayed in Part 6 of this Guide.

This Guide is revised annually. Passengers should contact the operators direct through the enquiry hotlines for the latest service information.

#### ENQUIRY HOTLINES OF PUBLIC TRANSPORT OPERATORS

Services	Operator	Telephone Number
Tram	Hongkong Tramways Ltd.	2548 7102 (24 hours) 2559 8918 (Office hours)
Peak Tram	Peak Tramway Company Ltd.	2522 0922 (7:00 a.m. – midnight)
MTR	Mass Transit Railway Corporation	2881 8888 (Mon. – Fri.: 8:30 a.m. – 5:00 p.m. Sat.: 8:30 a.m. – 1:00 p.m. Sun. & PH: Recording machine)
KCR	Kowloon-Canton Railway Corporation	
	— Heavy Rail	2602 7799 (7:30 a.m 9:00 p.m.)
	— Light Rail	2468 7788 (Mon Fri.: 8:00 a.m 6:00 p.m. Sat. & Sun.: 9:00 a.m 5:00 p.m. (Except lunch hours from 1:00 p.m 2:00 p.m.) PH: Recording machine
Bus (Hong Kong Island)	China Motor Bus Company Ltd.	2565 8556 (24 hours)
	Citybus Ltd.	2873 0818 (24 hours)
Bus (Kowloon and New Territories)	Kowloon Motor Bus Company (1933) Ltd.	2745 4466 (24 hours)
Bus (Lantao)	New Lantao Bus Company (1973) Ltd.	2984 9848 (24 hours)
'Star' Ferry	'Star' Ferry Company Ltd.	2366 2576 (6:30 a.m 11:30 p.m.)
HYF Ferry	Hongkong & Yaumati Ferry Company Ltd.	2310 4091 (24 hours)

Transport Department Enquiries 2829 5258 (24 hours)

Transport Advisory Committee's Transport Complaints Unit (TAC)

2577 6866

#### INDEX

#### (i) Citybus Hong Kong Local Routes page 79 — page 107

Route No.	Route
1	Central (Rumsey Street) — Happy Valley (Upper)
1M	Admiralty MTR Station (East) - Happy Valley Race Course
5	· Causeway Bay (Whitfield Road) — Sai Ying Poon
5A	Kennedy Town — Happy Valley (Lower)
5B	Felix Villas — Causeway Bay (Circular)
5M	Kennedy Town — Admiralty MTR Station (East)
6	Central (Exchange Square) - Stanley Prison
6A	Central (Exchange Square) — Stanley Fort
6X	Central (Exchange Square) — Stanley Prison
7	Shek Pai Wan - Central (HYF Central Ferry Piers)
10X	Kennedy Town — Admiralty MTR Station (West)
11	Central (HYF Central Ferry Piers ) — Jardine's Lookout (Circular)
12	Central (HYF Central Ferry Piers ) — Robinson Road (Circular)
12A	Admiralty (Tamar Street) - Macdonnell Road (Circular)
12M	Admiralty MTR Station (West) - Peak Road (Circular)
37	Chi Fu Fa Yuen — Central (HYF Central Ferry Piers )
37M	Chi Fu Fa Yuen — Admiralty (Rodney Street)
40	Wah Fu (North) - Wan Chai Ferry
40M	Wah Fu (North) — Wan Chai Ferry
48	Wah Fu (North) — Wong Chuk Hang/Ocean Park
61	Central (Exchange Square) — Repulse Bay/Ma Hang
61M	Central (Exchange Square) — Repulse Bay
70	Aberdeen — Central (Exchange Square)
70M	Aberdeen — Admiralty MTR Station (East)
71	Wong Chuk Hang Estate — Central (HYF Central Ferry Piers )
72	Wah Kwai — Causeway Bay (Moreton Terrace)
72A	Wong Chuk Hang — Causeway Bay (Moreton Terrace)
72B	Aberdeen — Causeway Bay (Moreton Terrace)
73	Wah Fu (North) — Stanley Prison
74	Central (Star Ferry) — Tai Shue Wan
75	Central (Exchange Square) — Wong Chuk Hang
76	Shek Pai Wan — Causeway Bay (Moreton Terrace)
85	Siu Sai Wan — North Point Ferry
90	Ap Lei Chau Estate — Central (Exchange Square)
90A	Ap Lei Chau (Citybus Depot) — Central (Exchange Square)
90B	South Horizons — Admiralty MTR Station (East)
92	Ap Lei Chau Estate — Causeway Bay (Moreton Terrace)
96	Lei Tung Estate — Causeway Bay (Moreton Terrace)
97	Lei Tung Estate — Central (Exchange Square)

Route No.	Route
97A	Lei Tung Estate Wong Chuk Hang
98	Lei Tung Estate — Aberdeen (Chengtu Road)
99	South Horizons — Sai Wan Ho Ferry
260	Stanley Prison — Central (Exchange Square)
511	Central (HYF Central Ferry Piers ) — Jardine's Lookout (Circular)
592	South Horizons — Causeway Bay (Moreton Terrace)
N72	Wah Kwai — Causeway Bay (Hennessy Centre)
N90	South Horizons Central (Exchange Square)
	(ii) CMB Hong Kong Local Routes page 108 — page 157
Route No.	Route
2	Shau Kei Wan — Central (Macau Ferry)
2A	Yiu Tung Estate — Wan Chai Ferry
2M	Yiu Tung Estate Shau Kei Wan (Circular)
3	Central (Rumsey Street) — Pokfield Road
3A	Central (HYF Central Ferry Piers) - Felix Villas
4	Wah Fu (South) — Central (HYF Central Ferry Pier)
8	Siu Sai Wan — Wan Chai Ferry Pier
9	Shau Kei Wan — Shek O
10	North Point Ferry — Kennedy Town
10A	City Garden to Central (Gilman Street)
	Central (Gilman Street) to North Point Ferry
11A	Wan Chai Ferry — Lai Tak Tsuen
13	Central (Star Ferry) — Kotewall Road
14	Sai Wan Ho Ferry Pier — Stanley Fort
15	Central (Exchange Square) — The Peak
15A	North Point Ferry — The Peak
15B	Tin Hau MTR Station — The Peak
15M	Admiralty MTR Station (East) — The Peak
18	North Point (Healthy Street Central) West Point (Holland Street)
19	North Point Ferry — Tai Hang Road
20	Shau Kei Wan — Central (Wing Wo Street)
21	Taikoo Shing — Central (Exchange Square) (Circular)
22	Yiu Tung Estate — Central (Rumsey Street)
23	North Point Ferry — Pokfield Road
23 A	Lai Tak Tsuen — Seymour Road (Circular)
23B	Lai Tak Tsuen — Park Road (Circular)
25	Central (HYF Central Ferry Piers) — Tin Hau Temple Road (Circular)
25M	Causeway Bay (Tin Hau) — Braemar Hill (Circular)
26	Lai Tak Tsuen — Hollywood Road (Circular)
27	North Point Ferry Pier — Braemar Hill (Circular)
38	Chi Fu Fa Yuen — North Point Ferry
38A	Chi Fu Fa Yuen — Causeway Bay (Tin Hau)

Route No.	Route
41	North Point Ferry Wah Fu (Central)
42	Wah Fu (South) - North Point Ferry
43	Wah Kwai - Admiralty MTR Station (West)
43X	Wah Kwai — Central (Exchange Square)
45	Wah Fu (South) — Robinson Road (Circular)
47	Wah Fu (North) Admiralty MTR Station (West)
63	North Point Ferry — Stanley Prison
64	Central (Exchange Square) — Ma Hang Estate
65	North Point Ferry — Stanley Village
66	Central (Exchange Square) — Ma Hang Estate
77	Aberdeen — West Point
78	Wah Kwai — Wong Chuk Hang Estate
79	Wah Kwai — Aberdeen (Circular)
80	Siu Sai Wan - Central (Wing Wo Street)
81	Chai Wan (Hing Wah) — Lai Tak Tsuen
81A	Chai Wan (Hing Wah) to Lai Tak Tsuen
82	Chai Wan (East) — North Point Ferry
83	Siu Sai Wan — Taikoo Shing (Circular)
84	Chai Wan (Heng Fa Chuen) — Yiu Tung Estate (Circular)
84M	Siu Sai Wan — Chai Wan MTR Station
86	Causeway Bay (Causeway Road) Chai Wan (East)
88	Hing Wah Estate — Central (Exchange Square)
91	Ap Lei Chau Estate — Central (HYF Central Ferry Piers)
91A	Ap Lei Chau Estate — Wah Fu (South)
93	Ap Lei Chan Estate — Robinson Road (Circular)
93A	Lei Tung to Robinson Road
94	Lei Tung — Central (HYF Central Ferry Piers)
94A	Wah Fu (Central) — Lei Tung (Circular)
95	Ap Lei Chau Estate — Shek Pai Wan (Circular)
95A	Ap Lei Chau (Lee Nam Road Industrial Area) — Aberdeen
95B	South Horizons — Wong Chuk Hang (Circular)
260X	Central (Exchange Square) — Repulse Bay
262	Central (Exchange Square) — Ma Hang Estate
304	Causeway Bay (Causeway Road) — Wah Fu (South)
308	Causeway Bay (Causeway Road) — Siu Sai Wan
338	Chi Fu Fa Yuen — Aberdeen (Circular)
357	Central (Exchange Square) — Chinese Christian Cemetery (Circular)
374	Wah Kwai — Repulse Bay
388	Chai Wan MTR Bus Station — Chai Wan Cemetery (Circular)
389	Shau Kei Wan — Chai Wan Cemetery (Circular)
392	Causeway Bay — South Horizons
399	South Horizons — Repulse Bay
500	Central (HYF Central Ferry Piers) to Admiralty MTR Station (West)

Route No.	Route
504	Wah Fu (South) — Wan Chai Ferry
537	Chi Fu Fa Yuen — Admiralty MTR Station (West)
543	Wah Kwai — Central (Exchange Square)
590	South Horizons — Central (Exchange Square)
595	South Horizons — Aberdeen (Circular)
720	Shau Kei Wan — Central (Gilman Street)
721	Taikoo Shing — Central (Exchange Square)
722	Yiu Tung Estate Central (Rumsey Street)
780	Siu Sai Wan Central (Wing Wo Street)
781	Chai Wan (Hing Wah) — Central (Exchange Square)
788	Siu Sai Wan Central (Wing Wo Street)
	(iii) KMB Kowloon Local Routes page 158 page 200
Route No.	Route
1	Star Ferry — Chuk Yuen Estate
1 <b>A</b>	Star Ferry — Sau Mau Ping (Central)
2	Star Ferry — So Uk
2A	Lok Wah So Uk
28	Chuk Yuen Estate Cheung Sha Wan
2C	Yau Yat Tsuen — Star Ferry
2D	Tung Tau Estate Chak On Estate
2E	Pak Tin — Kowloon City Ferry
2F	Tsz Wan Shan (South) — Cheung Sha Wan
3	Diamond Hill MTR Station — Jordan Road Ferry
3B	Tsz Wan Shan (North) — Hung Hom Ferry Concourse
3C	Tsz Wan Shan (North) China Ferry Terminal
3D	Tsz Wan Shan (North) Kwun Tong (Yuet Wah Street)
3 <b>M</b>	Tsz Wan Shan (South) — Choi Wan
38	Diamond Hill MTR Station — Diamond Hill Cemetery (Circular)
4.A.	Tai Hang Tung — Jordan Road Ferry
5	Star Ferry — Choi Hung
5A	Star Ferry — Kowloon City (Shing Tak Street)
5C	Star Ferry — Tsz Wan Shan (South)
5D	Telford Gardens — Hung Hom Ferry Concourse
6	Star Ferry — Mei Foo
6A	Star Ferry — Lai Chi Kok (Amusement Park)
6B	Wong Tai Sin — Mei Foo
6C	Kowloon City Ferry — Mei Foo
6D	Ngau Tau Kok — Cheung Sha Wan (Kom Tsun Street)
6 <b>F</b>	Kowloon City Ferry — Lai Kok
6S	Star Ferry — Mei Foo
7	Star Ferry — Lok Fu
7B	Lok Fu — Hung Hom Ferry Concourse

Route No.	Route
7M	Luk Fu — Chuk Yuen Estate (Circular)
8	Star Ferry — Jordan Road Ferry
8A	Whampao Garden — Tsim Sha Tsui (Circular)
9	Star Ferry — Ping Shek
10	Choi Wan — Tai Kok Tsui Ferry
11	Wong Tai Sin — Jordan Road Ferry
HB	Kwun Tong (Tsui Ping Road) — Kowloon City Ferry
11C	Chuk Yuen Estate — Sau Mau Ping (Central)
11 <b>D</b>	Lok Fu — Kwun Tong Ferry
11 <b>K</b> .	Chuk Yuen Estate - Kowloon Station
12	China Ferry Terminal Lai Chi Kok (Amusement Park)
12A	Whampao Garden — Sham Shui Po Ferry
13D	Sau Mau Ping (Central) — Tai Kok Tsui
13E	Sau Mau Ping (Upper) Kai Yip
13K	Sau Mau Ping (Upper) Kowloon Station
13M	Kwun Tong MTR Station Sau Mau Ping (Central) (Circular)
13X	Sau Mau Ping (Central) - Star Ferry
14	Yau Tong (Ko Chiu Road) — China Ferry Terminal
14B	Lam Tin (Kwong Tin Estate) — Ngau Tau Kok
14C	Lei Yue Mun (Sam Ka Tsuen Ferry) — Kwun Tong (Yue Man Square)
14R	Yau Tong (Ko Chiu Road) Tseung Kwan O Cemetery (Circular)
14X	Yau Tong (Ko Chiu Road) Jordan Road Ferry
15	Lam Tin (North) — Hung Hom Ferry Concourse
15A	Lam Tin (North) Tsz Wan Shan (North)
16	Lam Tin (Kwong Tin Estate) Tai Kok Tsui Ferry
16M	Kwun Tong (Yuet Wah Street) — Lam Tín (Hong Wah Court)
17	Kwun Tong (Yuet Wah Street ) — Oi Man
18	Sham Shui Po Ferry — Oi Man (Circular)
21	Choi Wan — Kowloon Station
23	Kwun Tong Ferry — Shun Lee (Circular)
23M	Lok Wah Shun Lee (Circular)
24K	Kai Yip — Mong Kok KCR Station (Circular)
26	Shun Tin — Tsim Sha Tsui East
26M	Kwun Tong (Yuet Wah Street) — Choi Hung MTR Station (Circular)
26S	Shun Tin — Kowloon KCR Station
27K	Shun Tin — Mong Kok KCR Station (Circular)
28	Lok Wah — Tsim Sha Tsui (Hanhow Road)
28A	Lok Wah — Kwun Tong Ferry
29M	Shun Lee — San Po Kong (Circular)
203	Yau Yat Tsuen — Tsim Sha Tsui East
203E	Fu Shan (King Tung Street) Jordan Road Ferry
208	Broadcast Drive — Tsim Sha Tsui East
211	Tsui Chuk Garden — Wong Tai Sin MTR Station (Circular)

Route No.	Route '
212	Whampao Garden — Sham Shui Po Ferry
215X	Lam Tin (Kwong Tin Estate) — Jordon Road (Canton Road)
216M	Lam Tin (Kwong Tin Estate) - Lam Tin MTR Station (Circular)
2168	Lam Tin (Kwong Tin Estate) - Kowloon KCR Station
219X	Laguna City — Tsim Sha Tsui (Circular)
224M	Telford Gardens — Kowloon Bay (Circular)
224X	Kai Yip — Tsim Sha Tsui (Circular)
Al	Airport — Tsim Sha Tsui (Circular)
A7	Airport — Kowloon Tong MTR Station (Circular)
Bi	Prince Edward MTR Station — Star Ferry (Circular)
	(iv) KMB New Territories Local Routes page 201 page 335
Route No.	Route
30	Allway Gardens — Cheung Sha Wan
30X	Allway Gardens — Whampoa Garden
31	Tsuen Wan Ferry Shek Lei (Circular)
31B	Sham Shui Po Ferry — Shek Lei
31M	Shek Lei — (Lei Pui Street) — Kwai Fong MTR Station
32	Shek Wai Kok — Tai Kok Tsui
32B	Cheung Shan Tsuen Wan Ferry (Circular)
32M	Cheung Shan Kwai Fong MTR Station
33A	Tsuen Wan Ferry — Tai Kok Tsui
34	Kwai Shing (East) - Bayview Garden (Circular)
34B	Sham Tseng — Tsuen Wan Ferry
34M	Bayview Garden — Tsuen Wan MTR Station (Circular)
35A	On Yam Sham Shui Po Ferry
36	Lei Muk Shue — Tsuen Wan Ferry
36A	Lei Muk Shue — Sham Shui Po Ferry
36B	Lei Muk Shue — Jordan Road Ferry
36M	Lei Muk Shue — Kwai Fong MTR Station
37	Kwai Shing (Central) Tai Kok Tsui
37M	Kwai Shing (Central) — Kwai Hing MTR Station
38	Kwai Shing (East) — Lam Tin MTR Station
38A	Riviera Gardens — Mei Foo
38P	Riviera Gardens — Mong Kok (Sai Yeung Choi Street)
38S	Kwai Fong MTR Station Tsuen Wan Chinese Cemetery (Circular)
39A	Tsuen Wan Ferry — Allway Gardens (Circular)
39M	Allway Gardens - Tsuen Wan MTR Station
39R	Tsuen Wan MTR Station - Tsuen Wan Plaza (Circular)
40	Tsuen Wan Ferry — Kwun Tong Ferry
40X	Lee On - Kwai Hing MTR Station
41	Cheung Ching — Kowloon City Ferry
41A	Cheung On — Tsin Sha Tsui East

Route No.	Route
41M	Tsing Yi Estate Tsuen Wan MTR Station
41P	Tsing Yi Ferry - Tsuen Wan MTR Station
	(Please refer to 41M)
42	Cheung Ching — Shun Lee
42A	Cheung Hang Jordan Road Ferry
42C	Cheung Hang — Lam Tin MTR Station
42M	Tsing Yan — Tsuen Wan MTR Station (Circular)
43	Cheung Hong — Tsuen Wan Ferry
43A	Tsing Yan — Shek Lei (Circular)
43B	Cheung Ching — Tsuen Wan Ferry
43C	Cheung Hong — Tai Kok Tsui
43M	Kwai Fong MTR Station Cheung Ching (Circular)
43S	Tsuen Wan MTR Station - Mayfair Gardens (Circular)
43X	Yiu On Tsuen Wan Ferry
44	Tsing Yi Estate — Mong Kok KCR Station
44M	Cheung On Estate — Kwai Hing MTR Station
44P	Mong Kok KCR Station — Tsing Yi Ferry
	(Please refer to 44)
4 <b>4</b> S	Cheung Ching — Mong Kok KCR Station
45	Lai Yiu — Kowloon City Ferry
46	Lai Yiu Jordan Road Ferry
46P	Lai King (North) — Hin Keng/Tin Sam Street
	(Please refer to 46X)
46X	Hin Keng — Mei Foo
47X	Chun Shek Kwai Shing (East)
48X	Wo Che Bayview Garden
49P	Sha Tin Central — Tsing Yi Ferry
	(Please refer to 49X)
49X	Kwong Yuen — Tsing Yi Ferry
51	Kam Tin — Tsuen Wan Ferry
51 <b>P</b>	Kam Tin Road (Opp. Shek Kong Swimming Pool) — Tsuen Wan Ferry
	(Please refer to 51)
52M	Prime View Garden — Kwai Fong MTR Station
52X	Tuen Mun Town Centre — Sham Shui Po Ferry
53	Yuen Long (East) — Tsuen Wan Ferry
54	Yuen Long (West) — Sheung Tsuen (Shek Kong)
57M	Shan King Estate — Lai King (South)
58M	Leung King Estate — Kwai Fong MTR Station
58P	Kwai Fong MTR Station — Leung King Estate
	(Please refer to 58M)
58X	Leung King Estate Mong Kok KCR Station
59A	Tuen Mun Pier Head — Sham Shui Po Ferry
59M	Tuen Mun Pier Head — Tsuen Wan MTR Station

Route No.	Route
59S	Tuen Mun Pier Head - Mong Kok (Sai Yeung Choi Street)
59X	Tuen Mun Pier Head — Mong Kok KCR Station
60	Yau Oi (South) — Cheung Sha Wan
60M	Tuen Mun Town Centre - Tsuen Wan MTR Station
60S	Tsuen Wan MTR Station — Tuen Mun Town Centre
60X	Tuen Mun Town Centre - Jordan Road Ferry
61X	Tuen Mun Town Centre — Kowloon City Ferry
62X	Tuen Mun Town Centre — Yau Tong (Ko Chiu Road)
64K	Yuen Long (West) - Tai Po KCR Station
64M	Tin Yiu Estate — Tsuen Wan Ferry
64P	Yuen Long (West) Tai Po KCR Station
	(Please refer to 64K)
65K	Sheung Tsuen — Tai Po KCR Station
66	Tai Hing — Tai Kok Tsui
66M	Tai Hing — Tsuen Wan MTR Station
66P	Tai Hing — Tsuen Wan MTR Station
	(Please refer to 66M)
66X	Tai Hing — Tai Kok Tsui
67M	Siu Hong Court - Kwai Fong MTR Station
67X	Siu Hong Court — Mong Kok KCR Station
68	Yuen Long (East) — Sham Shui Po (Yen Chow Street)
68A	Long Ping Estate — Sham Shui Po (Yen Chow Street)
68M	Yuen Long (West) — Tsuen Wan MTR Station
688	Jordan Road Ferry — Yuen Long (East)
68X	Yuen Long (East) — Jordan Road Ferry
69M	Tin Shui Estate — Kwai Fong MTR Station
69X	Tin Shui — Kowloon Station
70	Sheung Shui — Jordan Road Ferry
70K	Wan Ming Sheung Shui (Circular)
70P	Sheung Shui — Kwun Tong (Tsui Ping Road)
	(Please refer to 70X)
70R	Fanling KCR Station — We Hop Shek
70S	Wo Hop Shek — Jordan Road Ferry
70X	Sheung Shui — Kwun Tong (Tsui Ping Road)
71A	Fu Heng — Tai Po KCR Station
71B	Tai Po Central — Fu Heng (Circular)
71K	Tai Wo — Tai Po Market (Circular)
71S	Fu Shin — Kwong Fuk
72	Tai Wo — Tai Kok Tsui
72A	Tai Po Industrial Estate — Tai Wai
72X	Tai Po Central — Tai Kok Tsui
73	Choi Yuen — Tai Po Industrial Estate
73A	Choi Yuen — Yuen Chau Kok

Route No.	Route
73K	Sheung Shui — Man Kam To (San Uk Ling)
73X	Fu Shin — Tsuen Wan Ferry
74A	Tai Wo — Kwun Tong Ferry
74K	Sam Mun Tsui — Tai Po KCR Station
74R	Lam Tin MTR Station — Wo Hop Shek
74X	Tai Po Central — Kwun Tong Ferry
75K	Tai Mei Tuk - Tai Po KCR Station
75X	Fu Shin Kowloon City Ferry
76K	Sheung Shui — Yuen Long (West)
77 <b>K</b>	Cheung Wah — Yuen Long (West)
78K	Sheung Shui — Sha Tau Kok
79 <b>K</b>	Sheung Shui Ta Kwu Ling
80	Mei Lam — Kwun Tong Ferry
80K	Sun Chui — Yuen Chau Kok
80M	Sui Wo Court - Kowloon Tong MTR Station
80P	Hin Keng — Kwun Tong Ferry
	(Please refer to 80)
80S	Sui Wo Court — Kowloon Tong MTR Station
80X	Chun Shek — Kwun Tong Ferry
81	Wo Che — Jordan Road Ferry
81C	Yiu On — Kowloon Station
81K	Sun Tin Wai — Sui Wo Court
81M	Sun Tin Wai Kowloon Tong MTR Station
81P	Sha Tin Wai - Tsim Sha Tsui (Chatham Road South)
	(Please refer to 81C)
82K	Mei Lam Fo Tan KCR Station
82M	Kwong Yuen — Kowloon Tong MTR Station
82P	Kwong Yuen — Wong Tai Sin (Circular) (Please refer to 82X)
82S	Kwong Yuen — Kowloon Tong MTR Station
82X	Ravana Garden Wong Tai Sin (Circular)
83K	Wong Nai Tau - Sha Tin Central (Circular)
83P	Kwong Yuen — Kowloon City Ferry
83X	Kwong Yuen — Kwun Tong Ferry
84M	Chevalier Garden Lok Fu
85	Fo Tan (Shan Mei Street) Kowloon City Ferry
85A	Yuen Chau Kok — Kowloon City Ferry
85B	Chun Shek — Kowloon City Ferry
85C	Ma On Shan Town Centre Bus Terminal — Hung Hom Ferry Concourse
85K	Heng On — Sha Tin KCR Station .
85M	Kam Ying Court — Wong Tai Sin (Circular)
85P	Chevalier Garden Sha Tin KCR Station
	(Please refer to 85K)

Route No.	Route
85S	Kam Ying Court Sha Tin KCR Station
86	Wong Nai Tau — Mei Foo
86A	Sha Tin Wai — Cheung Sha Wan
86B	Hin Keng — Mei Foo
86C	Lee On — Cheung Sha Wan
86K	Kam Ying Court - Sha Tin KCR Station
86P	Heng On Cheung Sha Wan Plaza
	(Piease refer to 86C)
87	Lek Yuen — Tai Kok Tsui
87A	Pok Høng — Tai Kok Tsui
87B	Sun Tin Wai Tai Kok Tsui
87D	Kam Ying Court — Kowloon Station
87K	University KCR Station — Kam Ying Court (Circular)
87P	Hin Keng Tai Kok Tsui
	(Please refer to 87B)
87S	Kam Ying Court — University KCR Station (Circular)
	(Please refer to 87K)
88K	Hin Keng — Ho Tung Lau
88M	Hin Keng Kowloon Tong MTR Station
88P	Hin Keng — Shatin Central
	(Please refer to 88K)
89	Lek Yuen Kwun Tong (Yuet Wah Street)
89B	Sha Tin Wai — Kwun Tong (Elegance Road)
89C	Heng On — Kwun Tong (Tsui Ping Road)
89D	Lee On — Lam Tin MTR Station
89X	Sha Tin KCR Station — Kwun Tong (Yuet Wah Street)
90	Tiu Keng Leng — Choi Hung
91	Choi Hung — Clear Water Bay
91M	Hang Hau (On Ning Garden) — Choi Hung MTR Station
91R	Clear Water Bay — Wong Tai Sin (June to Sept. only)
92	Choi Hung — Sai Kung
93A	Po Lam — Kwun Tong Ferry
93K	Po Lam — Mong Kok KCR Station
93M	Po Lam — Lam Tin MTR Station (Circular)
94	Sai Kung Wong Shek Pier
95	Tsui Lam — Jordan Road Ferry
95M	Tsui Lam — Kwun Tong (Elegance Road)
96R	Choi Hung — Wong Shek Pier
98A	Hang Hau (North) — Kwun Tong (Yue Man Square)
98C	Hang Hau (North) — Mei Foo
98D	Hang Hau (North) — Jordan Road Ferry
99	Sai Kung — Nai Chung
230X	Allway Gardens — Whampoa Garden

Route No.	Route
234A	Sea Creat Villa — Tsuen Wan Ferry
234P	Sham Sheng to Tsuen Wan MTR Station
234X	Bayview Garden - Tsim Sha Tsui (Hankow Road)
235	On Yam — Tsuen Wan (Circular)
235M	On Yam - Kwai Fong MTR Station (Circular)
235X	On Yam — Star Ferry
238M	Riviera Gardens — Tsuen Wan MTR Station
238X	Riviera Gardens — China Ferry Terminal
2418	Cheung Hang — Kowloon Station
242X	Cheung Hang — Star Ferry
243M	Mayfair Garden — Tsuen Wan MTR Station
252B	Handsome Court — Star Ferry
257B	Shan King Estate — Star Ferry
258B	Leung King Estate - Star Ferry
258C	Kin Sang Estate — Star Ferry
258D	Leung King Estate — Lam Tin MTR Station
259B	Tuen Mun Pier Head — Star Ferry
259C	Sun Tuen Mun Centre — Star Ferry
259D	Tuen Mun Pier Head - Lam Tin MTR Station
260B	Tuen Mun Town Centre - Star Ferry
260C	Yau Oi (South) - Kwai Fong MTR Station
261B	Sam Shing - Star Ferry
261M	Sam Shing - Tsuen Wan MTR Station
262P	Sam Shing - Tsuen Wan MTR Station
263R	Tuen Mun Town Centre - Shatin Central
2678	Siu Hong Court Star Ferry
268B	Yuen Long (East) Star Ferry
269C	Tin Shui Estate Lam Tin MTR Station
270	Tin Ping — Tsui Lai Garden
271	Fu Heng — Tsim Sha Tssui (Canton Road)
271S	Fu Heng Kowloon KCR Station
272P	Fu Heng — Cheung Sha Wan
273	Wah Ming - Fanling KCR Station (Circular)
276	Tin Shui Wai Town Centre Sheung Shui
276P	Tin Shui Estate — Sheung Shui
	(Please refer to 276)
280P	Siu Wo Court — Star Ferry
281P	Kwong Yuen - Kowloon Station
281\$	Kam Ying Court — Kowloon Station
282	Shatin Central — San Tin Wai (Circular)
284	Ravana Garden — Sha Tin Central
289R	Shatin Central — Pak Tam Chung
290	Choi Hung — Tiu Keng Leng

Route No.	Route
291R	Tai Au Mun — Tai Hang Tun
293P	Po Lam - Kowloon City (Prince Edward Road East)
293S	Hang Hau (North) — Mong Kok
298	Lam Tin MTR Station — HK University of Science & Technology
299	Sha Tin Central Sai Kung
848	Shatin Race Course — Kwai Fong MTR Station
868	Tuen Mun Town Centre — Shatin Race Course
872	Tai Po Central - Shatin Race Course
885	Lee On Shatin Race Course
886	Shatin Race Course — Mei Foo
887	Shatin Race Course — Tai Kok Tsui
888	Shatin KCR Station — Shatin Race Course
889	Kwun Tong Ferry — Shatin Race Course
891	Kowloon City Ferry Shatin Race Course
	(v) Cross Harbour Tunnel Routes page 336 page 371
Route No.	Route
A2	Airport Central (Macau Ferry)
A3	Airport — Causeway Bay (Circular)
A5	Airport — Tai Koo Shing (Circular)
A20	Kai Tak Airport — Central (Exchange Square)
100	Tsim Sha Tsui — Causeway Bay (Circular)
101	Kwun Tong (Yue Man Square) — Kennedy Town
101R	Happy Valley Race Course to Kwun Tong (Yue Man Square)
102	Mei Foo — Shau Kei Wan
102R	Happy Valley Race Course to Mei Foo
103	Chuk Yuen Estate — Pokfield Road
104	Pak Tin — Kennedy Town
105	Lai Chi Kok (Amusement Park) West Point (Sai Cheung Street)
106	Wong Tai Sin — Chai Wan (East)
107	Kowloon Bay — Aberdeen
108	Kowloon City (Shing Tak Street) — Braemar Hill
109	Ho Man Tin — Central (Macau Ferry)
110	Jordan Road Ferry — Sai Wan Ho Ferry
111	Ping Shek — Central (Macau Ferry)
1118	Choi Hung — Causeway Bay (Victoria Park)
112	So Uk — North Point
112S	Prince Edward MTR Station — Causeway Bay (Victoria Park Flower Fair)
113	Choi Hung — West Point
114	Sham Shui Po Ferry — Central (Macau Ferry)
115	Kowloon City Ferry — Central (Macau Ferry)
116	Tsz Wan Shan (North) — Quarry Bay
117	Sham Shui Po (Yen Chow Street) to Happy Valley (Lower)

Route No.	Route
118	Chai Wan (East) to Sham Shui Po (Yen Chow Street) Bus Terminus
121	Ngau Tau Kok Central (Macau Ferry) (All night)
122	Mei Foo - North Point Ferry (All night)
170	Sha Tin KCR Station Wah Fu (Central)
171	Cheung Sha Wan — South Horizons
182	City One Shatin — Central (Macau Ferry)
300	Prince Edward MTR Station - Sheung Wan
301	Hung Hom (Cross Harbour Tunnel Toll Plaza) to Sheung Wan
302	Tsz Wan Shan (North) to Sheung Wan
303	Yiu On to Sheung Wan
305	Mei Lam to Sheung Wan
307	Tai Po Central to Sheung Wan
334	Bayview Garden Sheung Wan
336	Lei Muk Shue to Sheung Wan
337	Kwai Shing (East) to Sheung Wan
348	Cheung On to Sheung Wan
368	Yuen Long (West) — Sheung Wan
369	Tin Shui Estate — Sheung Wan
373	Sheung Shui — Sheung Wan
601	Sau Mau Ping (Central) Admiralty MTR Station (East)
603	Lam Tin (North) — Central
606	Choi Wan — Siu Sai Wan Estate
619	Shun Lee — Central (Macau Ferry)
641	Kai Yip — Central (Macau Ferry)
680	Lee On — Central (Macau Ferry)
690	Hong Sing Garden — Central (Macau Ferry)
691	Hang Hau (North) — Central (Macau Ferry)
802	Shatin Race Course to Shau Kei Wan
811	Shatin Race Course to Central (Macau Ferry)

#### (vi) New Lantao Bus Routes page 372 — page 385

Route No.	Route
1	Mui Wo Tai O
2	Mui Wo - Ngong Ping
3	Mui Wo - Tung Chung
4	Mui Wo Tong Fuk
5	Mui Wo - Shek Pik
7	Mui Wo Pui O (Chi Ma Wan Road)
21	Tai O - Ngong Ping
23	Tung Chung — Ngong Ping

#### PUBLIC TRANSPORT SERVICES INDEX - BY AREA

#### HONG KONG ISLAND

Area and Terminal Terminating Services

Aberdeen

Aberdeen Bus Terminus CMB 77, 95A, 338 City Bus 70, 70M, 72B
Pier at Reclamation 2A Ferry to Ap Lei Chau, Sok Kwu Wan, Mo Tat

Nam Ning Street Green Minibus 5, 35M
Sai On Street Green Minibus 27, 38
Shek Pai Wan Estate Bus Terminus CMB 95, City Bus 7, 76
Shek Pai Wan (Yue Kwong Road) Green Minibus 4A, 4B, 4C, 52

Tin Wan (Ka Wo Street) Green Minibus 11, 31
Tung Sing Road City Bus 107 KMB 107

Chengtu Road City Bus 98

Ap Lei Chau

South Horizons CMB 95B, 392, 399, 595 City Bus 90B, 99, 171, 592, N90

KMB 171

Pier off London Lane

Ap Lei Chau

Ferry to Aberdeen

Ap Lei Chau Estate Green Minibus 29, 29A, 37

Ap Lei Chau Estate Bus Terminus CMB 91, 91A, 93, 95 City Bus 90, 92

Main Street, Ap Lei Chau City Bus 90A

Ping Lan Street Green Minibus 36, 36A, 37

Wai Fung Street Green Minibus 27

Lei Tung Estate CMB 93A, 94 City Bus 96, 97, 97A, 98

Green Minibus 37, 38

Yue On Court Green Minibus 39M
East Ap Lei Chau Green Minibus 36, 37

Lee Nam Road Industrial Area CMB 95A

Causeway Bay

Causeway Bay CMB 86, 304, 308, 392 KMB 100

Hennessy Road City Bus N72

Hing Fat Street CMB 111S, 112S KMB 111A, 112A

Jaffe RoadGreen Minibus 11, 31Lan Fong RoadGreen Minibus 21A, 21MLee Garden RoadGreen Minibus 30, 30ALockhart RoadGreen Minibus 4A, 4C, 10

Moreton Terrace Bus Terminus City Bus 72, 72A, 72B, 76, 92, 96 592

Pak Sha Road Green Minibus 14M

Paterson Street **CMB 15B** 

Tung Lo Wan Road

Whitfield Road City Bus 5 Yee Wo Street Tram

Green Minibus 4A, 4C, 28 Yun Ping Road Tang Ling Street Green Minibus 5, 40

Tin Hau MTR Station Green Minibus 39M, 49M CMB 25M, 49M

Central

Pier B19B Ferry to Jordan Road

Pier 5 Ferry to Tuen Mun, Tai O via Tuen Mun and

Sha Lo Wan (Excursion)

Ferry to Cheung Chau (Hoverferry), Mui Wo via Peng Chau (Hoverferry), Tsuen Wan, Tsing Yi, Sok Kwu Wan, Yung Shue Wan Pier 6

Pier 7 Ferry to Cheung Chau, Mui Wo, Peng Chau

Rumsey Street CMOB 3, 22, 722 City Bus 1 Edinburgh Place Green Minibus 1, 2, 3, 3A

Green Minibus 6, 7, 8, 9, 22 Ferry to Hung Hom, Tsim Sha Tsui, Tsim Sha Tsui East, Gold Coast and Discovery Bay Edinburgh Place (Star Ferry Carpark)

Edinburgh Place (opposite

Star Ferry Carpark)

Green Minibus 1A

Central (Star Ferry) Bus Terminus **CMB** 13 Central MTR Station MTR

Green Minibus 53 Central (Pier Road)

Tram CMB 300, 301, 302, 303, 305, 307 301, 302, 303, 305, 307, 334, 368, 369, 373 KMB 300, Des Voeux Road Central

Garden Road Peak Tram Admiralty MTR Station City Bus 37M

(Rodney Street)

Admiralty MTR Station

(Drake Street)

Green Minibus 24A, 24M, 25, 25A MTR

CMB 601, 336 City Bus 1M, 12M, 70M, 90B

Admiralty MTR Station Bus KMB 601, 336 Terminus (East)

City Bus 10X Admiralty MTR Station Bus CMB 43, 537, 47

Terminus (West)

Admiralty (Tamar Street) City Bus 12A

CMB 15, 21, 64, 66, 88, 260X, 262, 721, 781, 543, 525, 590, 43X, A20 City Bus 6, 6A, 6X, 12, 61M, 61X, 61, 70, 75, 90, 90A, 97, N90, 260 Central Bus Station (Exchange Square)

CMB 10A, 720 Gilman Street Wellington Street Green Minibus 10A CMB 20, 80, 780, 788 Wing Wo Street

Terminating Services Area and Terminal

CMB 3A, 4, 25, 91, 94, 500 City Bus 7, 11, 25, 37, 71, Central (HYF Central Ferry 511

Pier)

Chai Wan

Green Minibus 20, 20M Chai Wan Ferry Concourse Green Minibus 18M

Cape Collinson

(Correctional Institution)

CMB 388, 389 Chai Wan Cemetery

CMB 84M, 388 Green Minibus 16M, 18M, 44M, 47M, Chai Wan MTR Station

48M

Chai Wan (East) CMB 82, 86, 106 City Bus 118 KMB 106

Hing Wah Esate CMB 81, 81A, 81M, 88, 781

CMB 8, 80, 82, 83, 84M, 308, 606, 780, 788, Siu Sai Wan City Bus 85

KMB 606

CMB 88 Green Minibus 20M Hing Man Estate

Fung Wah Estate Green Minibus 43M

**CMB** 84 Heng Fa Chuen

Chung Hom Kok

Green Minibus 16M Chung Hom Kok Road CMB 64, 261, 262

Happy Valley

Broom Road CMB 1 Happy Valley Bus Terminus City Bus 5A

Holly Road Green Minibus 30 Mount Nicholson Gap Green Minibus 7

Tai Hang Road **CMB** 19

Wong Nai Chung Road CMB 102R Tram KMB 102R City Bus 1M

Sports Road CMB 101R KMB 101R Happy Valley (Lower) City Bus 117 KMB 117

. Jardine's Lookout

Jardine's Lookout City Bus 11, 511 Mount Butler Road Green Minibus 24M

Kennedy Town

Cadogan Street Tram

Hau Wo Street Green Minibus 23, 13

Holland Street CMB 18, 77, 113 KMB113

Ka Wai Man Road Green Minibus 13

Kennedy Town Bus Terminus CMB 10, 101, 104 City Bus 5A, 10X KMB 101, 104

Kwun Lung Lau Green Minibus 12 Sai Heung Street CMB 105 KMB 105

Mid-levels

Conduit Road Green Minibus 3A

Kotewall Road CMB 13

MacDonnell Road Green Minibus 1A
Po Shan Road Green Minibus 3

Pokfield Road Bus Terminus CMB 3, 23 KMB 103 City Bus 103
Robinson Road CMB 45, 93, 93A Green Minibus 56

Lyttelton Road Green Minibus 45A

Mount Davis

Mount Davis Road CMB 3A
Victoria Road City Bus 5B

Sandy Bay/Scenic Villas Green Minibus 10, 10A
Old Pok Fu Lam Road Green Minibus 54

North Point

North Point Ferry Concourse CMB 10, 10A, 15A, 19, 23, 27, 38, 41, 42, 63, 65, 82, 122

City Bus 85 KMB 122 Ferry to Hung Hom, Kowloon City, Kowloon City (Vehicular service), Kwun Tong, Kwun

Tong (Dangerous goods vehicular service)

Healthy Street Central CMB 18
King's Road Tram

Marble Road Green Minibus 33, 56
Pak Fuk Road CMB 112 KMB 112

Tong Shui Road Tram

Braemar Hill Bus Terminus KMB 108 Green Minibus 25, 25M

Kingsford Gardens Green Minibus 25A

Pok Fu Lam

Baguio Vilias (lower) Green Minibus 8
Baguio Villas (upper) Green Minibus 28

Chi Fu Fa Yuen CMB 38, 38A, 537, 338 City Bus 37, 37M Green

Minibus 23

Chinese Christian Cemetrery CMB 357

Pok Fu Lam Gardens Green Minibus 22

Queen Mary Hospital Green Minibus 55

Sandy Bay Road Green Minibus 10, 10A

Quarry Bay

Kornhill Development Green Minibus 32, 33, 33M

Taikoo Shing CMB 21, 83, 721

Terminating Services Area and Terminal CMB 116 KMB 116 Yau Man Street Green Minibus 25M MTR Quarry Bay Station Green Minibus 33M MTR Tai Koo Station Green Minibus 32A Mount Parker Ludge

Repuise Bay

City Bus 61, 61X 61M Repulse Bay Road CMB 374, 399 260X

Sai Wan Ho

CMB 14 City Bus 99 Green Minibus 20 Ferry to Sai Wan Ho Ferry Concourse

Sam Ka Tsuen, Rennie's Mill

Shau Kei Wan Road Tram

Shau Kei Wan

A Kung Ngam Road CMB 85

Kam Wa Street CMB 102 KMB 102

Shau Kei Wan Bus Terminus CMB 2, 9, 20, 389, 720, 802 **KMB** 802 Tram

Shau Kei Wan Road

Shau Kei Wan Main Street East Tram

MTR Shau Kei Wan Station Green Minibus 32, 57M

Yiu Tung Estate CMB 2A, 2M, 22, 722 Green Minibus 50

Shek O

Shek O CMB 9

Turtle Cove Green Minibus 16M

Shek Tong Tsui

Whitty Street Tram

Shouson Hill

Ocean Park City Bus 48 Green Minibus 6, 29

Shouson Hill Road Green Minibus 6

Sheung Wan

Des Voeux Road Central KMB 334, 336, 300 Tram

Macau Ferry Bus Terminal CMB 2, 109, 111, 114, 121, 337, 348, 619, 641, 680, 690, 691, 811 KMB 109, 111, 114, 121, A2, 641, 182, 690, 619, 691, 348, 680, 337, 811 City Bus 182

Stanley

Stanley Fort **CMB** 14 City Bus 6A Green Minibus 15

Stanley Prison **CMB** 63 City Bus 6, 73, 260, 6X

Stanley Village CMB 65 Green Minibus 15, 16A, 16M, 40

Ma Hang CMB 64, 66, 262 Green Minibus 52,

Tai Hang

Lai Tak Tsuen CMB 11A, 23A, 23B, 26, 81, 81A Green Minibus 21M

Moorsom Road Green Minibus 14M Green Minibus 21M Tai Hang Drive

The Peak

Old Peak Road Green Minibus 2

Peak Tram CMB 15, 15A, 15B, 15M Green Minibus 1 Upper Peak Tram Terminus

Watford Road Green Minibus 30A

Wah Fu

Wah Fu (Central) CMB 41, 94A KMB 170 City Bus 170

City Bus 40, 40M, 48, 73 Wah Fu (North) CMB 47

Wah Fu (South) CMB 4, 42, 45, 91A, 304, 504

Wah Kwai

Wah Kwai Estate CMB 43, 43X, 78, 79, 374, 543 Green Minibus 51, 53 City Bus 72, N72

Wan Chai

CMB 2A, 8, 11A, 81A, 504, 543 Ferry to Hung Hom, Tuen Mun, Tsim Sha Tsui City Bus 40, 40M Wan Chai Ferry Concourse

Lup Fat Street Green Minibus 35M Wan Chai Road Green Minibus 4B Strewart Road Green Minibus 36, 36A

Wong Chuk Hang

Heung Yip Road Green Minibus 29A

City Bus 48, 71, 72A, 75, 97A Wong Chuk Hang Bus Terminus **CMB** 78

Tai Shue Wan City Bus 74

KOWLOON

Area and Terminal Terminating Services

Cheung Sha Wan

Cheung Sha Wan MTR Station MTR Green Minibus 11M Cheung Shun Street KMB 2B, 2F, 30, 60, 86C, 171

(Cheung Sha Wan Plaza)

Hing Wah Street Green Minibus NT97A

Lai Kok Estate KMB 6F

Kom Tsun Street KMB 6D, 86A Yu Chau Street Green Minibus 42

**KMB 272P** Cheung Sha Wan Road (Cheung Sha Wan Plaza)

Terminating Services Area and Terminal

He Man Tin

Oi Man Estate KMB 17, 18

KMB 109 CMB 109 Green Minibus 8 Ho Man Tin Estate

Green Minibus 5M Waterloo Hill

Hung Hom

KMB 3B, 5D, 7B, 15, 85C Green Minibus 13 Ferry to Central, Wan Chai, North Point Ferry Concourse

KCR Feeder K16 KMB 5K, 11K, 21, 271S Kowloon KCR Station

KMB 8A, 12A, 30X, 212, 203X, 230X Green Minibus Whampoo Gardens

Green Minibus 57M King's Park Queen

Elizabeth Hospital

Kowloon Bay

Kowloon Bay MTR Station MTR KMB 5D, 224M Green Minibus 51M, NT I

**Telford Gardens** MTR KMB 5D, 224M Green Minibus 51M, NT 1

Richland Gardens Green Minibus 51M, 56

Kowloon Bay Bus Terminus KMB 107 City Bus 107 Green Minibus 48, 68

Kowloon City

KMB 2E, 6C, 6F, 11B, 41, 45, 61X, 75X, 83P, 85, 85A, 85B, 115, 891 Green Minibus 15A, 33 Ferry to North Point, Ferry Concourse

North Point (Vehicle and passenger services)

Kai Tak Air Cargo Terminal Green Minibus 15, 15A

Kai Tak Airport Passenger KMB A1, A2, A3, A5, A7 Green Minibus 15

Terminal **CMB** A20

Shing Tak Street KMB 5A, 108 Maidstone Road Green Minibus 27M Wai King Street Green Minibus 7, 28M

Sa Po Road Green Minibus 25M

Kowloon Tong

Beacon Hill Green Minibus 29

Broadcast Drive KMB 208 Green Minibus 13, 13A, 29

Kowloon Tong MTR Station MTR KMB A7, 80M, 81M, 82M, 88M Green Minibus

29, 25M, 61M

Kowloon Tong KCR Station KCR

Kwun Tong

Cha Kwo Ling Green Minibus 23, 23B

KMB 11D, 23, 28A, 40, 74A, 74X, 80, 809, 80X, 83X, 93A, 889 Ferry to North Point, North Point (Dangerous goods vehicular service) Green Minibus 36 Ferry Concourse

Kwun Tong MTR Station MTR **KMB** 13M Area and Terminal Terminating Services Tsui Ping Road KMB 11B, 70X, 89C Wan Hong Street Green Minibus 23

Yan Oi Court CMB 101, 101R KMB 14C, 98A, 101, 101R Green

Minibus 23B, 23M NT 10A, 13

Fit Yan Street Green Minibus 63

Yue Man Square Green Minibus 22M, 34M, 36A Kai Yip Estate KMB 13E, 24K, 224X, 641

Lok Wah Estate KMB 2A, 23M, 28, 28A Green Minibus 22M

Yuet Wah Street KMB 3D, 16M 17, 26M, 89, 89X Hong Lee Court (Ngok Yue Shan) Green Minibus 35, 36, 36A

Shung Yan Street Green Minibus 56

Ping Shek Estate KMB 9, 91M, 111 CMB 111 Green Minibus 16

Tsui Ping Estate KMB 59

Lai Chi Kok

Lai Chi Kok (Amusement Park) CMB 105 KMB 6A, 12, 105

CMB 102, 102R, 122 Mei Foo KMB 6, 6B, 6C, 38A, 86, 86B, 46X,

886, 102, 102R, 122 Green Minibus NT90M, 92M

Mei Foo MTR Station MTR

Lam Tin

KMB 40, 219X Laguna City Lam Tin Estate (North) KMB 15, 15A, 603 Lam Tin Estate (South) Green Minibus 24M, 60

Lam Tin MTR Station Green Minibus 24M, NT Route 17, 501S KMB 38, 42C,

89D, 93M, 258D, 259D, 269C, 298

Kwong Tin Estate KMB 14B, 16, 215X, 216M, 216S Green Minibus 62S, 63

Mong Kok

**Bute Street** Green Minibus NT47S

KMB 112S CMB 1128 Green Minibus 5M, Mong Kok MTR Station

27M, 28M, 30A, 30M, NT61M, 63K, 65K

KMB 44, 95K, 93K, 58X, 59X, 67X Green Minibus 12, 21K, 66S Mong Kok KCR Station KCR Feeder K15

Prince Edward MTR Station MTR Green Minibus 17M KMB B1, 300 CMB 300

Sai Yeung Choi Street KMB 38P Sai Yeung Choi Street South KMB 59S

Mong Kok Road Green Minibus NT58S

Argyle Street KMB 2938

Ngau Chi Wan

CMB 111S, 113 KMB 5, 90, 91, 92, 96R, 111S, 113, 290 Choi Hung Estate

Choi Hung MTR Station MTR KMB 91M, 26M

Choi Wan Estate KMB 3M, 10, 21, 606 CMB 606 Green Minibus 16, 68

Ngau Tau Kok

Ngan Tan Kok MTR Station MTR KMB 95M, 89B

Choi Ha Estate Green Minibus 35

Ngau Tau Kok Bus Terminus KMB 6D, 14B, 121 CMB 121

Piper's Hill

Caldecott Road Green Minibus 30M

Sau Mau Ping

Sau Mau Ping Estate (Central) KMB 1A, 13D, 13M, 13X, 601 CMB 601

Sau Mau Ping Estate (Upper) KMB 11C, 13E, 13K Lower Sau Mau Ping Green Minibus 34M

Sham Shui Po

Ferry Concourse KMB 12A, 18, 31B, 35A, 36A, 52X, 59A, 68A, 212

Sham Shui Po MTR Station MTR

Nam Cheong Estate Green Minibus 10M

Yen Chow Street Bus Terminus KMB 52X, 59A, 68, 68A, 117, 118 City Bus 117, 118

Shek Kip Mei

Shek Kip Mei MTR Station MTR Green Minibus 9M, 41M
Tai Hang Tung KMB 4A Green Minibus 10M

Chak On Estate KMB 2D Green Minibus 30A, 42, 40M

Upper Pak Tin Estate CMB 104 KMB 2E, 104 Green Minibus 9M, 12

Tat Chee Avenue KMB 2C, 203 Green Minibus 2, 41M

Shun Lee

Shun Lee Estate KMB 29M, 42, 23M, 23, 619 CMB 619 Green Minibus

47, 48, 49

Shun Tin Estate KMB 26, 27K Green Minibus 54

So Uk

So Uk Estate CMB 112 KMB 2, 2A, 112 Green Minibus 11M

Tai Kok Tsui

Tai Kok Tsui Bus Teriminus KMB 10, 13D, 16, 32, 33A, 37, 43C, 46, 66, 66X, 72, 72B,

72X, 87, 87A, 87B, 887

Tai Tung Sun Chuen Green Minibus 3, 12

Ivy Street Green Minibus 21K

To Kwa Wan

Sung On Street Green Minibus 26

Tsim Sha Tsui

KMB 100 Tsim Sha Tsui Canton Road KMB 271

Canton Road (China Ferry

Terminal)

KMB 3C, 12, 14, 238X KCR Feeder K15

Science Museum Road KMB 24X, 206S

Tsim Sha Tsui East Green Minibus 1, 7 Ferry to Central (Edinburgh Place)

KMB 41A, 26, 98D, 203, 208

Hankow Road KMB 234X, 15X, 28 Ashley Road Green Minibus 3, 6

Star Ferry

KMB B1, 1, 1A, 2, 2C, 5, 5A, 5C, 6, 6A, 7, 8, 9, 13X, 252B, 257B, 258B, 258C, 259B, 259C, 260B, 261B, 267S, 280P, 268B, 269B Ferry to Central (Edinburgh Place), Wan

Chai, Mui Wo, Cheung Chau Green Minibus 1

Tsim Sha Tsui MTR Station MTR

Middle Road Green Minibus 8 KCR Feeder K16

Kowloon Portal of Cross KMB 301

Harbour Tunnel

CMB 301

Tsz Wan Shan

Tsz Wan Shan Estate (North) CMB 116, 302 KMB 3B, 3C, 3D, 15A, 116, 302

Green Minibus 20, 37M

Shatin Pass Estate Green Minibus 18, 19

Tsz Wan Shan Estate (South) KMB 2F, 3M, 5C Green Minibus 65

Wong Tai Sin

Wong Tai Sin CMB 106 KMB 6B, 11, 82X, 85M, 106

Lok Fu MTR KMB 7, 7B, 7M, 11D, 84M Green Minibus 13A,

39M, 53M, 54

KMB 211 Green Minibus 20M, 33M, 37M, MTR Wong Tai Sin MTR Station

38M

Tung Tau Estate (Tung Lung Road) KMB 2D Green Minibus 39M

KMB 1, 2B, 3A, 7M, 11C, 11K, 103 City Bus 103 Chuk Yuen Estate (North)

Green Minibus 38M, 65, 67

Chuk Yuen Estate (South) Green Minibus 52

Fu Shan Green Minibus 33, 33M

Tsui Chuk Garden KMB 211

Upper Wong Tai Sin Estate Green Minibus 18

King Tung Street KMB 203E

Green Minibus 53M Wang Tau Hom East Road

San Po Kong (Hong Keung Street) Green Minibus 20, 20M, 52, 102

San Po Kong (Yi Lun Street) Green Minibus 19

KMB 3, 35 Diamond Hill (Fung Tak Road)

Diamond Hill (Lung Poon Street) Green Minibus 40M

Yau Ma Tei

Canton Road KMB 8A, 68

Canton Road Government Ferry to Central

Dockyard

Jordan MTR Station MTR Green Minibus 26, 57M

Jordan Road Ferry Concourse KMB 3, 4A, 8, 11, 14X, 30, 36B, 60X 68X, 70, 81, 70S, 110

CMB 110

Yau Ma Tei MTR Station MTR

Queen Elizabeth Hospital Green Minibus 57M

Yau Tong

Ko Chiu Road KMB 14, 14X

Sam Ka Tsuen Ferry KMB 14C, 62X Green Minibus 24M Ferry to Sai

Wan Ho

NEW TERRITORIES

Area and Terminal Terminating Services

Fauling

Cheung Wah Estate KMB 77K

Fanling KCR Station KCR KMB 70R, 273 Green Minibus 52K, 54K, 56K,

52A, 54A, 56A

Fan Leng Wai Green Minibus 53K
Luk Keng Green Minibus 56K
Lung Yeuk Tau Green Minibus 54K
Wah Ming Estate KMB 70K, 76K, 273
Wo Hop Shek KMB 70R, 70S, 74R

Wing Fuk Centre Green Minibus 52A, 54A, 56A

Frontier

Man Kam To (San Uk Ling) KMB 73K

Sha Tau Kok KMB 78K Green Minibus 55K

Ta Kwu Ling KMB 79K

Ping Che Green Minibus 52K
Lin Ma Hang Green Minibus 59K

Sai Kung

Clear Water Bay KMB 91, 91R

Fuk Man Road KMB 92, 94, 99, 299 Green Minibus 1, 9, 12

Hang Hau (North) KMB 98C, 98D, 98A, 293S, 691 Green Minibus 11, 15,

18, 19S

Hang Hau (On Ning Garden) KMB 91M

Hong Kong University of KMB 298 Green Minibus 12A Science and Technology

Hong Sing Garden XHT 690 Green Minibus 13, 15

Ho Chung Green Minibus 2
Hoi Ha Green Minibus 7
Lady MacLehose Holiday Village Green Minibus 9

Man Nin Street Green Minibus 2, 3, 3A, 4, 4A
Nai Chung KMB 99 Green Minibus 807K
Pak Tam Chung KMB 289R Green Minibus 7

Po Lam KMB 93A, 93K, 93M, 293P Green Minibus 12, 16

Po Lo Che Green Minibus 3
Po Toi O Green Minibus 16

Rennie's Mill (Po Lam Road) KMB 90, 290 Green Minibus 10A

Rennie's Mill Cottage Area Ferry to Sai Wan Ho

Tai Au Mun KMB 291R
Tai Hang Tun KMB 291R

Tsui Lam KMB 95, 95M Green Minibus 17

Tui Min Hoi Green Minibus 4, 4A

Sha Tin

A Kung Kok Street Green Minibus 67K
A Kung Kok Hill Road Green Minibus 67K
Chevalier Garden KMB 84M, 85P
Chun Shek Estate KMB 47X, 80X, 85B

Fo Tan KCR Station KMB 82K Green Minibus 65K

Fo Tan (Cottage Area) Green Minibus 60K

Fo Tan (Shan Mei Street) KMB 85 Green Minibus 481, 801, 806M

Heng On Estate KMB 85K, 89C, 86P

Hing Keng Bus Terminus KMB 46P, 46X, 80P, 86B, 88K, 88P, 88M, 87P

Hin Tin Street Green Minibus 803, 804

Ho Tung Lau KMB 88K

Julimount GardenGreen Minibus 68KKau ToGreen Minibus 66K

Kam Ying Court KMB 85M, 85S, 86K, 281S, 87K, 87D, 87S Green

Minibus 805S

Kwong Yuen Estate KMB 49X, 82M, 82S, 83X, 83P, 281P Green Minibus

804

Lee On Estate KMB 680, 40X, 89D, 86C, 88S Green Minibus 803

Area and Terminal Terminating Services

Lek Yuen Estate KMB 87, 89

Fu Shan Lower Shing Mun,

T.H.A.

Ma Liu Shui KCR Ferry to Tung Ping Chau, Sham Chung, Lai Chi

Green Minibus 64K

Chong, Wong Shek, Chek Keng, Kau Lau Wan, Tap Mun

City One Sha Tin KMB 182

Mei Lam Estate KMB 80, 82K, 305
Pak Tin (Mui Lee T.H.A.) Green Minibus 63K

 Pok Hong Estate
 KMB 87A

 Ravana Garden
 KMB 284, 82X

 Sun Tin Wai Estate
 KMB 81K, 81M, 87B

Sha Tin Central Bus Terminus KMB 83K, 284, 282, 263R, 299, 88P, 289R

Sha Tin KCR Station KCR KMB 85K, 86K, 85P, 89X, 170, 888, 85S. Green

Green Minibus 68K, 69K

Minibus 60K, 62K, 66K, 67K

Sha Tin KCR Station (Pui Tau Street)

Sha Tin Lodge

Green Minibus 62K

Sha Tin Race Course KCR KMB 848, 872, 887, 888, 889, 891, 885, 886, 868,

802, 811

Sha Tin Wai KMB 81P, 86A, 89B, 282 Green Minibus 403, 403A

Sui Wo Court KMB 80M, 81K, 280P, 80S

Sun Chui Estate KMB 80K

Tai Wai KCR Station KCR KMB 72A Green Minibus 63K, 64K

Ville de Jordin/Greenwood

Garden

Green Minibus 69K

Wo Che Estate KMB 48X, 81

Yiu On KMB 81C, 43X, 303 Green Minibus 801

Yuen Chau Kok KMB 73A, 80K, 85A

Wong Nai Tau KMB 83K, 86 Green Minibus 65K

World-wide Gardens Green Minibus 61M

University KCR Station KMB 87K, 87S Green Minibus 807K

Sha Tin Central

(Tam Kon Po Street)

Green Minibus 482

Ma On Shan Town Centre KMB 85C Bus Terminus

Channer Chu

Sheung Shui

Choi Yuen KMB 73, 73A

Hang Tau Green Minibus 50K

Shek Wu Hui KMB 70, 70K, 70X, 73K, 78K, 79K

Sheung Shui KCR Station KCR KMB 276 Green Minibus 50K, 51K, 55K, 57K,

58K, 58S, 59K, 60S, 605

Area and Terminal Terminating Services Ho Sheung Heung Green Minibus 51K Ping Kong Green Minibus 58K

Tin Ping Estate KMB 270

Tong Kung Leng Green Minibus 57K

Tsui Lai Garden KMB 270

Tai Po

Chung UK Tsuen Green Minibus 25K

KMB 71A, 71B, 271, 271S, 272P Fu Heng Estate

Fu Shin Estate KMB 71S, 73X, 75X, 271, 271S KCR Feeder Service

K17

Green Minibus 22K Kam Shan Green Minibus 25K Kau Lung Hang

Kwong Fuk Estate KMB 71S KCR Feeder Service K18

Lai Chi Shan Green Minibus 23K Ma Po Mei Green Minibus 25K Nam Wa Po Green Minibus 25K Ng Tung Chai Green Minibus 25K. San UK Ka Green Minibus 23K

Sam Mun Tsai KMB 74K Green Minibus 20K

Ta Tit Yan Green Minibus 23K.

Tai Mei Tuk KMB 75K

Tai Po Central KMB 71B, 72X, 74X, 307 KCR Feeder Service K14

Tai Po Eightland Garden KCR Feeder Service K12

Tai Po Industrial Estate KMB 72A, 73

KCR KMB 64K, 65K, 71A, 74K, 75K Green Minibus 20K, 21K, 22K, 23K, 25K KCR Feeder Service K12, K14, K17, K18 Tai Po KCR Station

Tai Po Market KMB 71K

Tai Po Tau Green Minibus 21K Tai Wo KMB 71K, 72, 74A Ting Kok Road near Tai Po Green Minibus 58S Government Offices

Green Minibus 20K Tung Tsz Wai Tau Green Minibus 21K

Ferry to Ma Liu Shui, Lai Chi Chong, Wong Shek, Chek Sham Chung

Keng, Ko Lau Wan, Tap Mun

Wong Shek Pier KMB 94, 96R Ferry to Ma Liu Shui, Sham Chung, Lai Chi

Chong, Tap Mun

Ferry to Ma Liu Shui, Sham Chung, Wong Shek, Chek Lai Chi Chong

Keng, Ko Lau Wan, Tap Mun

Area and Terminal Terminating Services

Ferry to Ma Liu Shui, Sham Chung, Lai Chi Chong, Wong Chek Keng

Shek, Tap Mun

Ferry to Ma Liu Shui, Sham Chung, Lai Chi Chong, Wong Ko Lau Wan

Shek, Chek Keng, Tap Mun

Tsuen Wan

Allway Gardens KMB 30, 30X, 39A, 39M, 230X

KMB 32B, 32M Green Minibus 82M Cheung Shan Estate

Chuen Lung (Route Twisk) Green Minibus 80

Green Minibus 83, 83A, 86, 86A, 86M Chuen Lung Street

Chung On Street Green Minibus 402S Clague Garden Estate Green Minibus 301 Fu Yung Shan Road Green Minibus 85

Green Minibus 87, 87M, 91, 93 Ham Tin Street

Hing Shing THA Green Minibus 301M Green Minibus 89, 98 Ho Pui Street Hong Kong Gardens Green Minibus 302

Lei Muk Shue Estate KMB 36, 36A, 36B, 36M, 336 Green Minibus 94A

Lo Wai Green Minibus 81

Riviera Gardens KMB 38A, 38P, 238M, 238X Green Minibus 99

Sea Crest Villa KMB 34B, 234A Sham Tseng KMB 234P

Shek Wai Kok Estate KMB 32 Green Minibus 81M, 94

Shing Mun Reservoir Green Minibus 82, 94\$

Shiu Wo Street Green Minibus 80, 81, 81M, 82, 82M, 85

Tsing Lung Tau (Lung Yue

Road)

Tsuen Wan Centre Green Minibus 95, 95M (Tsuen King Circuit)

Tsuen Tak Garden Green Minibus 95A

Tsuen Wan Ferry Concourse

KMB 31, 32B, 33A, 34B, 35, 36, 39A, 40, 43, 43B, 43X, 46A, 51, 73X, 64M Green Minibus 94S, 95, 96, 97, 99 Ferry to Central, Wan Chai, Tsing Yi, Tai O via Tuen Mun

and Sha Lo Wan (Excursion)

Green Minibus 96, 96M

Tsuen Wan Town Hall KMB 53, 234A

Tsuen Wan MTR Station MTR KMB 34M, 39M, 39R, 41M, 59M, 60M, 66M, 68M, 234P, 238M, 243M, 261M, 262P Green Minibus 60S,

95A, 95M, 96A, 301M

Tsuen Wan Multi-Storey

Carpark

Green Minibus 95M, 96M

Tsuen Wan Market Street Green Minibus 481, 482

Tsuen Wan Plaza **KMB** 39R Area and Terminal Terminating Services

Bayview Garden KMB 34, 34M, 48X, 234X, 334

Yau Kom Tau Village Green Minibus 96A

Kwai Chung and Tsing Yi

Cheung Ching Estate KMB 41, 42, 43B, 44S

Cheung Hang KMB 42A, 42C, 241S, 242X Green Minibus 402S, 405

Cheung Hong Estate KMB 43, 43C

Cheung On KMB 41A, 44M, 348

Container Port Road South Green Minibus 87M, 87A

Greenfield Garden Green Minibus 88B

Kwai Fong Green Minibus 302

Kwai Fong MTR Station MTR KMB 31M, 32M, 36M, 43M, 52M, 58M, 67M, 69M,

260C Green Minibus 87M, 88, 88B, 88C, 88M, 88S,

404M, 89M

Kwai Hau Street

(Kwai Shing Estate)

Green Minibus 89, 89M, 98

Kwai Hing MTR Station MTR KMB 37M, 44M Green Minibus 89M

Kwai Shing Central Bus Terminus KMB 37, 37M, 47X

Kwai Shing Circuit Green Minibus 94, 94A

(Outside Block 13)

Kwai Shing East Bus Terminus KMB 38, 337

Lai King MTR Station MTR Green Minibus 46M, 47M, 404M

Lai King (North) KMB 57M

Lai Kong Street Green Minibus 46M, 90M, 91

Lai Yiu Estate (Lai Cho Road) KMB 46, 45

Mayfair Gardens KMB 243M Green Minibus 88C

Shek Lei Estate KMB 31B

Lei Pui Street (Shek Lei Estate) KMB 31M Green Minibus 86, 86A, 86M, 403 & 403A

On Yam Estate (On Chit Street) Green Minibus 83A

On Yam Estate KMB 35A, 235, 235M, 235X

Shek Yam Green Minibus 83
Shing Fong Street Green Minibus 87

Tsing Yi Ferry Pier KMB 49X Green Minibus 401 Ferry to Central, Wan

Chai

Tsing Yi Road Green Minibus 88M

(H.K. United Docks)

Tsing Yi Estate KMB 41M, 44 Green Minibus 88

Tsing Yan KMB 42M, 43A

Wah Yuen Chuen Green Minibus 92M, 93
Wonderland Villa Green Minibus 47M, 97, 97A

Area and Terminal Terminating Services

Tuen Mun

Tuen Mun Pier Head LRT 506, 507, 610, 614, 615 KMB 59A, 59M, 59X, 59S, 259D, 259B LRT Bus 520, A51 KCRC Bus KIX, K2X

259D, 259B LRI Bus 520, A5? RCRC Bus K1X, K2X Green Minibus 47S Ferry to Central, Wan Chai, Tai O via Sha Lo Wan (Excursion), Tsuen Wan (Excursion)

Castle Peak Bay LTR Bus A59
Handsome Court KMB 252B

Kin Sang KMB 258C, 58M (special trips), 58X (special trip)

Leung King KMB 58M, 58X, 258B, 258D Green Minibus 48S LRT

Bus A59

Lung Kwu Tan LRT Bus 520

Tseng Choi Street KMB 52M LRT Bus 521

Tin King LRT 507

Gold Coast Ferry to Central Yau Oi LRT 720, 506

Sam Shing LRT 505 KMB 261M, 262P

Shan King KMB 57M, 257B

Siu Hong Court LRT 505, 722 KMB 67M, 67X, 267S

Tap Shek Kok LRT Bus A51

Tai Hing KMB 66, 66M, 66P, 66X

Tai Lam LRT Bus 521 Green Minibus 43B

Tuen Mun Town Centre KMB 52X, 60M, 60X, 61X, 62X, 60S, 260B, 263R, 868

Yau Oi (South) KMB 60, 260C

So Kwun Wat Green Minibus 43

Tsing Yung Street Green Minibus 43A

Sun Tuen Mun Centre KMB 259C, 59M (special trips), 59X (special trips)

Ho Pong Street Green Minibus 43, 43A, 43B

Wu Shan Road Green Minibus 41
Wu Sau Street KMB 59M (special trips)

Golden Beach Green Minibus 41
San Tsing Path Green Minibus 42

Yuen Long

Hong King Street Green Minibus 31, 32

Fook Hong Street Green Minibus 36, 37, 38, 73, 74, 75, 76 LRT Bus 670

On Hong Road Green Minibus 609
Ha Chuk Yuen Green Minibus 38

Fung Cheung Road Green Minibus 39, 601, 602, 603, 604, 606S, 608

Fung Kat Heung Green Minibus 603

Kam Tin KMB 51

Area and Terminal Terminating Services Ki Lun Tsuen Green Minibus 605 Kung Um Green Minibus 39

Lau Fau Shan Green Minibus 34 LRT Bus 655

KMB 68A LRT Bus 670 Long Ping Green Minibus 72

Lui Kung Tin Ha Tsuen LRT Bus 657

Ha Pak Nai Green Minibus 33 Ha Wan Tsuen Green Minibus 75 LRT Bus 657 Hung Shui Kiu

Pak Wai Tsuen Green Minibus 601 Sha Kiu (Tsim Bei Tsui) Green Minibus 35 Shan Ha Tsuen Green Minibus 604 Sheung Tsuen (Shek Kong) KMB 54, 65K

Shek Wu Tong (Ho Pui) Green Minibus 71 Green Minibus 74 Shing Uk Tsuen Siu Hom Tsuen Green Minibus 76 Sung Shan San Tsuen Green Minibus 73

Green Minibus 33, 34, 35 Tai Fung Street Yuen Long Tai Hang Street Green Minibus 71, 72 Tai Kong Po Green Minibus 602 Tai Shang Wai Rural Office Green Minibus 36

LRT Bus 656 Tai Tong Tan Kwai Tsuen Green Minibus 32

KMB 69M, 69X, 269C, 369 LRT 720, 721 Minibus 607S, 610S LRT Bus K2X, A71 Tin Shui Estate Green

Tin Yiu Estate KMB 64M

Wong Toi Shun Green Minibus 608 Green Minibus 31 Tong Yan San Tsuen Green Minibus 37 Yau Tam Mei Village Office

Yuen Long (East) Terminus KMB 53, 68, 68X, 268B LRT Bus 655 LRT 610, 614,

615, 721 Green Minibus 607S

Yuen Long West (Kik Yeung Road) KMB 54, 64K, 68M, 77K, 76K, 368

Industrial Estate LRT Bus 656 Tin Shui Wai Town Centre

Bus Terminus

LANTAU ISLAND

**KMB 276** 

Area and Terminal Terminating Services

Mni Wo NLB 1, 2, 3, 4, 5, 7 Ferry to Central, Peng Chau, Kowloon

Point, Cheung Chau. Chi Ma Wan, Discovery Bay

Area and Terminal Terminating Services

Ngong Ping NLB 2, 21, 23

Tung Chung NLB 3, 23

Chi Ma Wan Ferry to Cheung Chau, Mui Wo, Peng Chau (Inter)

 Pui O
 NLB 7

 Tong Fuk
 NLB 4

 Shek Pik
 NLB 5

Tai O NLB 1, 21 Ferry to Central via Sha Lo Wan and Tuen Mun

(Excursion) Ferry to Tsuen Wan via Sha Lo Wan & Tuen

Mun (Excursion)

Sha Lo Wan Ferry to Tsuen Wan (Excursion), Central via Tuen Mun

(Excursion), Tai O (Excursion)

Discovery Bay Ferry to Central, Mui Wo
Yi Long Wan Ferry to Central, Cheung Chau

OUTLYING ISLANDS (except Lantau Island)

Area and Terminal Terminating Services

Cheung Chau Ferry to Central, Kowloon Point, Peng Chau, Chi Ma Wan,

Mui Wo, Yi Long Wan

Hei Ling Chau Ferry to Peng Chau

Lamma Island

-Sok Kwu Wan Ferry to Central, Aberdeen, Mo Tat

---Yung Shue Wan Ferry to Central

Peng Chau Ferry to Central, Cheung Chau, Mui Wo, Chi Ma Wan, Hei

Ling Chau

Tung Ping Chau Ferry to Ma Liu Shui (Excursion)

Tap Mun Ferry to Ma Liu Shui via Ko Lau Wan, Chek Keng, Wong

Shek, Lai Chi Chong, Sham Chung

TRANSPORT DEPARTMENT

### SCHEDULE OF PUBLIC TRANSPORT SERVICES

This schedule of public transport services, which generally indicate the position in October 1995, is published for general information.

### HONGKONG TRAMWAYS LIMITED SERVICES

### Shau Kei Wan to Kennedy Town

### Route-13.5 km

Shau Kei Wan to Kennedy Town: via Shau Kei Wan Main Street East, Shau Kei Wan Road, King's Road, Kornhill Road, King's Road, Causeway Road, Yee Wo Street, Hennessy Road, Johnston Road, Hennessy Road, Queensway, Des Voeux Road Central, Morrison Street, Connaught Road West, Des Voeux Road West, Kennedy Town Praya, Catchick Street, Davis Street, Belcher's Street and Cadogan Street.

Kennedy Town to Shau Kei Wan: via Cadogan Street, Catchick Street, Kennedy Town Praya, Des Voeux Road West, Connaught Road West, Connaught Road Central, Cleverly Street, Des Voeux Road Central, Queensway, Hennessy Road, Johnston Road, Hennessy Road, Yee Wo Street, Causeway Road, King's Road, Kornhill Road, King's Road, Shau Keu Wan Road and Shau Kei Wan Main Street East.

#### Timetable

From Shau Kei Wan	From Kennedy Town	Frequency minutes
М	ondays to Fridays only	
6.28 a.m 7.32 a.m. (From SWH) 8.42 a.m 10.14 a.m. (To WS) 2.25 p.m 3.52 p.m. (From CB) 3.26 p.m 6.13 p.m.	7.36 a.m. – 8.46 a.m. 3.26 p.m. – 5.38 p.m. 5.45 p.m. – 6.13 p.m. (To CB)	6 4 7 7
WS: Whitty Street CB: Causeway Bay	SWH: Sai Wan Ho	

### Faretable

\$1.20 per single adult journey (concessionary haif fare is given to person of 65 years or more) 60 cents per child under 12 years (other than a child under 3 years accompanied by an adult) Child (accompanied) uner 3 years - Free Monthly tickets - \$100

Tourist tickets - \$20

Journey time 86 minutes

### Shau Kei Wan to Happy Valley

### Route-8.1 km

Shau Kei Wan to Happy Valley: via Shau Kei Wan Main Street East, Shau Kei Wan Road, King's Road, Kornhill Road, King's Road, Causeway Road, Yee Wo Street, Hennessy Road, Percival Street, Leighton Road and Wong Nai Chung Road.

Happy Valley to Shau Kei Wan: via Wong Nai Chung Road, Morrison Hill Road, Tin Lok Lane, Hennessy Road, Yee Wo Street, Causeway Road, King's Road, Kornhill Road, King's Road, Shau Kei Wan Road and Shau Kei Wan Main Street East.

Timetable From Shau Kei Wan	From Happy Valley	Frequency minutes	
6.06 a.m 6.30 a.m. (From SWH) 6.31 a.m 10.31 p.m.	6.38 a.m. – 10.44 p.m. 10.50 p.m. – 11.08 a.m. (To SWH)	6 6	
	SWH: Sai Wan Ho		

### Faretable

\$1.20 per single adult journey (concessionary half fare is given to person of 65 years or more) 60 cents per child under 12 years (other than a child under 3 years accompanied by an adult) Child (accompanied) under 3 years - Free

Monthly tickets - \$100 Tourist tickets - \$20

Journey time 45 minutes

### North Point to Whitty Street

#### Route—8 km

North Point to Whitty Street: via Tong Shui Road, King's Road, Causeway Road, Yee Wo Street, Hennessy Road, Johnston Road, Hennessy Road, Queensway, Des Voeux Road Central, Morrison Street, Connaught Road West, Des Voeux Road West and Connaught Road West,

Whitty Street to North Point: via Connaught Road West, Des Voeux Road West, Connaught Road West, Connaught Road central, Cleverly Street, Des Voeux Road Central, Queensway, Hennessy Road, Johnston Road, Hennessy Road, Yee Wo Street, Causeway Road, King's Road, North Point Road, Chun Yeung Street and Tong Shui Road.

### Timetable.

From North Point	From Whitty Street	Frequency minutes
6.00 a.m 11.12 p.m.	5.24 a.m 10.32 p.m.	4/8

### Faretable

\$1.20 per single adult journey (concessionary half fare is given to person of 65 years or more) 60 cents per child under 12 years (other than a child under 3 years accompanied by an adult) Child (accompanied) under 3 years - Free Monthly tickets - \$100 Tourist tickets - \$20

Journey time

57 minutes

### Happy Valley to Kennedy Town

### Route-7.9 km

Happy Valley to Kennedy Town: via Wong Nai Chung Road, Morrison Hill Road, Tin Lok Lane, Hennessy Road, Johnston Road, Hennessy Road, Queensway, Des Voeux Road Central, Morrison Stree, Connaught Road West, Des Voeux Road West, Kennedy Town Praya, Catchick Street, Davis Street, Belcher's Street and Cadogan Street.

Kennedy Town to Happy Valley: via Cadogan Street, Catchick Street, Kennedy Town Praya, Des Voeux Road West, Connaught Road West, Connaught Road Central, Cleverly Street, Des Voeux Road Central, Queensway, Hennessy Road, Johnston Road, Hennessy Road, Percival Street, Leighton Road and Wong Nai Chung Road.

### Timetable

From Happy Valley	From Kennedy Town	Frequency minutes
6.03 a.m 6.35 a.m. 6.35 a.m 12.15 a.m. 12.19 a.m 12.31 a.m. (To WS)	5.59 a.m. — 6.39 a.m. 6.39 a.m. —11.55 p.m.	8 4 4

WS: Whitty Street

### Faretable

\$1.20 per single adult journey (concessionary half fare is given to person of 65 years or more) 60 cents per child under 12 years (other than a child under 3 years accompanied by an adult) Child (accompanied) under 3 years - Free Monthly tickets - \$100

Monthly tickets – \$100 Tourist tickets – \$20

Journey time

55.5 minutes

### Causeway Bay to Western Market

### Route-4.3 km

Causeway Bay to Western Market: via Yee Wo Street, Hennessy Road, Johnston Road, Hennessy Road, Queensway and Des Voeux Road Central.

Western Market to Causeway Bay: via Des Voeux Road Central, Morrison Street, Connaught Road Central, Cleverly Street, Des Voeux Road Central, Queensway, Hennessy Road, Johnston Road, Hennessy Road and Yee Wo Street.

### Timetable

From Causeway Bay	From Western Market	Frequency minutes
7.39 a.m. – 8.17 a.m. (From SWH) 8.02 a.m. – 4.17 p.m. 4.50 p.m. – 5.56 p.m. (To WS)	7.33 a.m 8.18 a.m. (From WS) 8.38 a.m 5.23 p.m. 5.38 p.m 5.59 p.m. (From WS)	3 3 3
WS: Whitty Street	SWH: Sai Wan Ho	

### Faretable

\$1.20 per single adult journey (concessionary half fare is given to person of 65 years or more) 60 cents per child under 12 years (other than a child under 3 years accompanied by an adult) Child (accompanied) under 3 years – Free

Monthly tickets - \$100 Tourist tickets - \$20

### Journey time

31.5 minutes

### Shau Kei Wan to Western Market

### Route-10.6 km

Shau Kei Wan to Western Market: via Shau Kei Wan Main Street East, Shau Kei Wan Road, King's Road, Kornhill Road, King's Road, Causeway Road, Yee Wo Street, Hennessy Road, Johnston Road, Hennessy Road, Queensway and Des Voeux Road Central.

Western Market to Shau Kei Wan: via Des Voeux Road Central, Morrison Street, Connaught Road Central, Cleverly Street, Des Voeux Road Central, Queensway, Hennessy Road, Johnston Road, Hennessy Road, Yee Wo Street, Causeway Road, King's Road, Kornhill Road, King's Road, Shau Kei Wan Road and Shau Kei Wan Main Street East.

Timetable		
From Shau Kei Wan	From Western Market	Frequency minutes
	Mondays to Fridays	
6.00 a.m 10.04 p.m.	6,08 a.m 10.40 p.m.	4
10.04 p.m 12.08 a.m. (To WS)	10.34 p.m 12.02 a.m. (From WS)	4
.,	12.06 a.m 12.10 a.m. (To SWH)	4
	Saturdays	
6.00 a.m 6.56 a.m.	6.04 a.m 7.44 a.m.	4
6.58 a.m 8.48 a.m.	7.44 a.m 9.54 a.m.	2
8.48 a.m 12.28 p.m.	9.54 a.m 11.18 a.m.	2.7
8.50 a.m 1.06 p.m. (To WS)	<del></del>	8
12.28 p.m. – 2.32 p.m.	11.18 a.m. – 12.06 p.m.	2
2.32 p.m 4.40 p.m.	12.06 p.m 1.24 p.m.	2.7
<del>-</del>	1.24 p.m. – 3.40 p.m.	2 <b>8</b>
2.34 p.m 5.54 p.m. ( To WS)	<del>-</del>	8
<del></del>	3.40 p.m 5.48 p.m.	2.7
4.40 p.m. – 10.04 p.m.	5.48 p.m. – 10.40 p.m.	4
10.04 p.m. – 12.08 a.m. (To WS)	10.34 p.m 12.02 a.m. (From WS)	4
_	12.06 a.m 12.10 a.m. (To SWH)	4
	Sundays and Public Holidays	
6.00 a.m 8.40 a.m.	6.08 a.m 9.28 a.m.	4
8.40 a.m 4.38 p.m.	9.28 a.m 5.32 p.m.	2
4.38 p.m 6.08 p.m.	5.32 p.m. – 7.08 p.m.	2.7
4.40 p.m 6.02 p.m. (To WS)	<del>-</del>	8
<u> </u>	7.08  p.m. - 10.40  p.m.	8 4
6.08 p.m. – 10.00 p.m.	10.34 p.m 12.02 a.m. (From WS)	4
10.04 p.m 12.08 a.m. (To WS)	12.06 a.m 12.10 a.m. (From SWH)	4

### Faretable

\$1.20 per single adult journey (concessionary half fare is given to person of 65 years or more) 60 cents per child under 12 years (other than a child under 3 years accompanied by an adult) Child (accompanied) under 3 years - Free Monthly tickets - \$100

SWH: Sai Wan Ho

Tourist tickets - \$20

WS: Whitty Street

10dillat tickets — \$20

### Journey time

63.5 minutes

### Causeway Bay to Kennedy Town

### Route-7.3 km

Causeway Bay to Kennedy Town: via Yee Wo Street, Hennessy Road, Johnston Road, Hennessy Road, Queensway, Des Voeux Road Central, Morrison Street, Connaught Road West, Des Voeux Road West, Kennedy Town Praya, Catchick Street, Davis Street, Belcher's Street and Cadogan Street.

Kennedy Town to Causeway Bay: via Cadogan Street, Catchick Street, Kennedy Town Praya, Des Voeux Road West, Connaught Road West, Connaught Road Central, Cleverly Street, Des Voeux Road Central, Queensway, Hennessy Road, Johnston Road, Hennessy Road and Yee Wo Street.

### Timetable

From Causeway Bay	From Kennedy Town	Frequency minutes
	Saturdays only	
7.10 a.m. – 7.46 a.m. (From SWH) 8.18 a.m. – 5.30 p.m.	7.30 a.m. – 4.34 p.m. 4.42 p.m. – 5.30 p.m. (To SWH)	8
Sundays	and Public Holidays only	
8.22 a.m 8.58 a.m. (From SWH)       8.42 a.m 12.30 a.m.         9.24 a.m 11.42 a.m.       1.42 p.m 2.49 p.m. (From WS)         11.48 a.m 1.18 p.m. (To WS)       2.48 p.m 5.06 p.m.         2.00 p.m 5.54 p.m.       5.12 p.m 5.54 p.m. (To SWH)		6 6 6 6
WS: Whitty Street	SWH: Sai Wan Ho	

### Faretable

\$1.20 per single adult journey (concessionary half fare is given to person of 65 years or more) 60 cents per child under 12 years (other than a child under 3 years accompanied by an adult) Child (accompanied) under 3 years - Free Monthly tickets - \$100

Tourist tickets - \$20

Journey time 54 minutes

### North Point to Kennedy Town

### Route-9.6 km

North Point to Kennedy Town: via Tong Shui Road, King's Road, Causeway Road, Yee Wo Street, Hennessy Road, Johnston Road, Hennessy Road, Queensway, Des Voeux Road Central, Morrison Street, Connaught Road West, Des Voeux Road West, Kennedy Town Praya, Catchick Street, Davis Street, Belcher's Street and Cadogan Street.

Kennedy Town to North Point: via Cadogan Street, Catchick Street, Kennedy Town Praya, Des Voeux Road West, Connaught Road West, Connaught Road Central, Cleverly Street, Des Voeux Road Central, Queensway, Hennessy Road, Johnston Road, Hennessy Road, Yee Wo Street, Causeway Road, King's Road, North Point Road, Chun Yeung Street and Tong Shui Road.

#### Timetable

From North Point From Kennedy Town		Frequency minutes
Sun		
1.09 p.m. – 6.57 p.m. 7.09 p.m. – 8.57 p.m. (To WS)	12.16 p.m. – 2.04 p.m. (From WS) 2.09 p.m. – 7.57 p.m.	12 12

WS: Whitty Street

### Faretable

\$1.20 per single adult journey (concessionary half fare is given to person of 65 years or more) 60 cents per child under 12 years (other than a child under 3 years accompanied by an adult) Child (accompanied) under 3 years - Free Monthly tickets - \$100
Tourist tickets - \$20

Journey time 65 minutes

### PEAK TRAMWAYS COMPANY LIMITED SERVICES

Route-1.30 km

Central (Garden Road) to The Peak: stopping at Kennedy Road, Macdonnell Road, May Road and Barker Road Stations on request.

The Peak to Central (Garden Road): stopping at Barker Road, May Road, Macdonnell Road and Kennedy Road Stations on request.

Timetable

From Central (Garden Road)

From The Peak

Frequency minutes

Mondays at Saturdays

7.00 a.m. - 12.00 midnight

7.00 a.m. - 12.00 midnight

10/15

Sundays and Public Holidays

7.00 a.m. - 12.00 midnight

7.00 a.m. - 12.00 midnight

Toll for each journey

15

A more frequent service may be operated to meet traffic requirements, especially on Sundays and Public Holidays

Faretable

Single Journey Tolls:— Adult Senior Citizen of 65 years or more Child under the age of 12 years Student under the age of 16 years proceeding to or from school and wearing school uniform, on Mondays to Saturdays between 7.00 a.m. and 7.00 p.m.	(from Upper or Lower Terminal, any distance) \$14.00 \$6.00 \$4.00 \$4.00	(from intermediate stations) \$10.00 \$6.00 \$3.00 \$3.00
Return Journey Tolls (Valid on same day only):—		Toll for two single journeys (any distance)
Adult Child under the age of 12 years Student under the age of 16 years proceeding to or from school and wearing school uniform, on Mondays to Saturdays between 7.00 a.m. and 7.00 p.m. (Return journey tickets are on sale at the Upper and Lower Terminals only.)	•	\$21.00 \$7.00 \$7.00

Multiple Journey Tolls:-

Toll per month (unlimited journeys)

\$300 \$75

16....

Student under the age of 16 years

Journey time

7 minutes

### MASS TRANSIT RAILWAY CORPORATION SERVICES

\*For fares on different lines, please refer to faretable

### Island Line

### Route-12.5 km

Chai Wan to Sheung Wan: stopping at Heng Fa Chuen, Shau Kei Wan, Sai Wan Ho, Tai Koo, Quarry Bay, North Point, Fortress Hill, Tin Hau, Causeway Bay, Wan Chai, Admiralty, Central Stations.

Sheung Wan to Chai Wan: Stopping at Central, Admiralty, Wan Chai, Causeway Bay, Tin Hau, Fortress Hill, North Point, Quarry Bay, Tai Koo, Sai Wan Ho, Shau Kei Wan, Heng Fa Chuen Stations.

### Timetable

From Chai Wan	Frequency minutes	From Sheung Wan	Frequency minutes
Mondays to Fridays		Mondays to Fridays	
5.55 a.m. – 0.35 a.m.	2/4	6.05 a.m. – 0.56 a.m.	2/4
Saturdays		Saturdays	
5.55 a.m. – 0.35 a.m.	$2\frac{1}{2}/3$	6.05 a.m. – 0.56 a.m.	$2\frac{1}{2}/3$
Sundays		Sundays	
5.55 a.m 0.35 a.m.	4/5	6.05 a.m 0.56 a.m.	4/5

Journey time 23 minutes

### Tsuen Wan Line

### Route-15.6 km

Tsuen Wan to Central: stopping at Tai Wo Hau, Kwai Hing, Kwai Fong, Lai King, Mei Foo, Lai Chi Kok, Cheung Sha Wan, Sham Shui Po, Prince Edward, Mong Kok, Yau Ma Tei, Jordan, Tsim Sha Tsui, Admiralty Stations.

Central to Tsuen Wan: stopping at Admiralty, Tsim Sha Tsui, Jordan, Yau Ma Tei, Mong Kok, Prince Edward, Sham Shui Po, Cheung Sha Wan, Lai Chi Kok, Mei Foo, Lai King, Kwai Fong, Kwai Hing, Tai Wo Hau Stations.

### Timetable

From Tsuen Wan	Frequency minutes	From Central	Frequency minutes
Mondays to Fridays		Mondays to Fridays	
6.00 a.m 0.30 a.m.	1.8/4	6.07 a.m. – 0.57 a.m.	1.8/4
Saturdays		Saturdays	
6.00  a.m. - 0.30  a.m.	2/3	6.07 a.m. – 0.57 a.m.	2/3
Sundays		Sundays	
6.00 a.m 0.30 a.m.	3/4	6.07 a.m 0.57 a.m.	3/4

Journey time 28 minutes

### Kwun Tong Line

### Route---15.1 km

Quarry Bay to Yau Ma Tel: stopping at Lam Tin, Kwun Tong, Ngau Tau Kok, Kowloon Bay, Choi Hung, Diamond Hill, Wong Tai Sin, Lok Fu, Kowloon Tong, Shek Kip Mei, Prince Edward, Mong Kok Stations.

Yau Ma Tei to Quarry Bay: stopping at Mong Kok, Prince Edward, Shek Kip Mei, Kowloon Tong, Lok Fu, Wong Tai Sin, Diamond Hill, Choi Hung, Kowloon Bay, Ngau Tau Kok, Kwun Tong, Lam Tin Stations.

### Timetable

From Quarry Bay	Frequency minutes	From Yau Ma Tei	Frequency minutes
Mondays to Fridays		Mondays to Fridays	
6.04 a.m. – 0.44 a.m.	2.4/4	6.01 a.m 0.50 a.m.	2.4/4
Saturdays		Saturdays	
6.04 a.m. – 0.44 a.m.	2 <del>1</del> /3	6.01 a.m 0.50 a.m.	$2\frac{1}{4}/3$
Sundays		Sundays	
6.04 a.m 0.44 a.m.	4/5	6.01 a.m 0.50 a.m.	4/5

Journey time 25 minutes

# VDALL SINCLE JOURNEY FARES-FROM I MAY 1995

0.11 0.11 0.11 0.11	0.11 0.11 0.11 0.11 0.11 0.11 0.11 2.9 2.9	0.11 0.11 0.11 0.11	0.11 0.11 11.0	0.11 0.11	0.11 0.11	0.11	0.11 0.11	0,11 0,11 0,11 0,11 2,6 2,6 2,6	6,6 0,11 0,11 0,11	0.11 0.11 0.11 0.11 2.9 2.9	5.6	2.6 0.11 0.11 0.11 0.11 0.11 0.11	0.11 0.11 0.11 0.11 0.11	Shek Kip Mei Kowloon Tong Lok Fu Wong Tai Sin Diamond Hill Choi Hung Kowloon Bay Vgau Tau Kok Vgau Tan Kok	KWUN HOXG LHXE
0.11 0.11 0.11 0.11 0.11 0.11 0.11 0.11	0.11 0.11 0.11 0.11 0.11 0.11 0.11 0.11	0.11 0.11 0.11 0.11 0.11 0.11 0.11 0.11	0.11 0.11 0.11 0.11 0.11 0.11 0.11 0.11	0.11 0.11 0.11 0.11 0.11 0.11 0.11 0.11	2.6 2.6 2.11 0.11 0.11 0.11 0.11 0.11 0.11	0.11 0.11 0.11 0.11 0.11 0.11 0.11 0.11	0.11 0.11 0.11 0.11 0.11 0.11 0.11	0,11 0,11 0,11 0,11 0,11 0,11 0,11	0.11 0.11 0.11 0.11 0.11 0.11	0.11 0.11 0.11 0.11 0.11	0.11 0.11 0.11 0.11 0.11	0.11 0.11 0.11 0.11 0.11	0.11 0.11 0.11 0.11 0.11	Teim Sha Tsui Jordan Yau Ma Tei Mong Kok Prince Edward Sham Shui Po Chenng Sha Wan Lai Chi Kok Mei Foo Lai King Kwai Hing Kwai Hing Kwai Hing	TOUGH WAN LINE
074 074 074 575 575 579 579 579 579 579	Paner P. Church Colors	0.4 0.4 0.4 0.4 0.4 0.4 0.4 0.4 0.4 0.4	on the control of the	147 6.5 6.5 6.5 6.5 6.5 6.5 6.5 6.5 6.5 6.5	quinty quinty quip quip quip quip quip quip quip quip	高	2.5 cm (2.4 cm) (2.5	merrane mark and a second of the second of t	A.5. A.5. A.5. A.5. A.5. A.5. A.5. A.5.	400 400 400 400 400 400 400 400 400 400	0.4 0.4 0.4 0.4 0.4 0.4 0.4 0.4 0.5 0.5 0.5 0.6 0.4 0.4 0.4 0.4 0.4 0.4 0.4 0.5 0.5 0.5 0.5 0.5 0.5 0.5 0.5 0.5 0.5	0.4 0.4 0.4 0.4 0.4 0.4 0.4 0.4 0.4	\$'9 \$'9 \$'9 \$'9 \$'9 \$'9 \$'9 \$'5 \$'5 \$'5 \$'5 \$'7 \$'7 \$'7 \$'7 \$'7 \$'7 \$'7 \$'7 \$'7 \$'7	Destination  In Station Station Station Sheung Wan Central Admiralty Wan Chai Tin Hau Houth Point Ouarry Bay Tai Koo Ouarry Bay Tai Koo Sai Wan Ho	Ξ'nΟ

## ADULT SINGLE JOURNEY FARES—FROM 1 MAY 1995 (Continued)

Tsue	en Wan Line														
~	Destination	Tsim		Yau				Cheung	Lai					Tai	
Orig S	tation Station	Sha Tsui	Jordan	Ma Tei		Prince Edward	Shqj Po	Sha Wan	Chai Kok	Mei Foe	Lai King	Kwai Fong	Kwai Hing	Wo Hau	Tsues Wan
ī	SheungWan	7.5	7.5	9.5	9.5	9.5	9.5	0.5	11.0	11.0	11 0	110	110	11.0	11.0
I S L A N D	Central	7.5	7.5	9.5	9.5	9.5	9.5		11.0						
Ļ	Admiralty	7.5	7.5	9.5	9.5	9.5	9.5		11.0						
Ñ	Wan Chai	7.5	7.5	9.5	9.5	9.5	9.5		11.0						
Ď	Causeway Bay	9.5	9.5	9.5	9.5	9.5	9.5		11.0						
Ţ	Tin Hau	9.5	9.5	9.5	9.5	9.5		11.0	11.0	11.0	11.0	11.0	11.0	11.0	11.0
L N E	Fortress Hill	9.5	9.5	9.5	9.5				11.0						
Ñ	North Point	9.5	9.5	9.5		11.0									
E	Quarry Bay	9.5	9.5	9.5		11.0									
	Tai Koo	11.0	11.0	11.0											
	Sai Wan Ho			11.0											
	Shau Kei Wan			11.0											
	Heng Fa Chuen			11.0											
	Chai Wan			11.0											
т	Tsim Sha Tsui		4.0	4.0	4.5	4.5	5.5	5.5	6.5	6.5	8.0	8.0	8.0	8.0	8.0
TSUEN	Jordan	4.0		4.0	4.0	4.5	4.5	5.5		6.5	6.5	8.0	8.0	8.0	8.0
Ä	Yau Ma Tei	4.0	4.0		4.0		4.5	4.5	5.5	5.5	6.5	6.5	8.0	8.0	8.0
Ñ	Mong Kok	4.5	4.0	4.0	•••	4.0	4.0	4.5	4.5	5.5	5.5	6.5	6.5	6.5	6.5
	Prince Edward	4.5	4.5	4.0	4.0		4.0	4.0	4.5	4.5	-	5.5	6.5	6.5	6.5
W	Sham Shui Po	5.5	4.5	4.5	4.0	4.0		4.0	4.0	4.5		5.5	5.5	6.5	6.5
A N	Cheung Sha Wan	5.5	5.5	4.5	4.5	4.0	4.0		4.0	4.0	4.5	4.5	5.5	5.5	6.5
т	Lai Chi Kok	6.5	5.5	5.5	4.5	4.5	4.0	4.0		4.0	4.0	4.5	4.5	5.5	5.5
Ĭ	Mei Foo	6.5	6.5	5.5	5.5	4.5	4.5	4.0	4.0		4.0		4.5	4.5	5,5
L I N E	Lai King	8.0	6.5	6.5	5.5	5.5	4.5	4.5	4.0	4.0		4.0	4.0	4.5	4.5
Ε.	Kwai Fong	8.0	8.0	6.5	6.5	5.5	5.5	4.5	4.5	4.0	4.0		4.0	4.0	4.5
	Kwai Hing	8.0	8.0	8.0	6.5	6.5	5.5	5.5	4.5	4.5	4.0	4.0		4.0	4.0
	Tai Wo Hau	8.0	8.0	8.0	6.5	6.5	6.5	5.5	5.5	4.5	4.5	4.0	4.0		4.0
	Tsuen Wan	8.0	8.0	8.0	6.5	6.5	6.5	6.5	5.5	5.5	4.5	4.5	4.0	4.0	
K W	Shek Kip Mei	5.5	4.5	4.5	4.0	4.0	4.0								6.5
W	Kowloon Tong	5.5	5.5	4.5	4.5			4.5							6.5
Ü	Lok Fu	6.5	5.5	5.5	4.5		4.5								8.0
т	Wong Tai Sin	6.5	6.5	5.5	5.5		4.5			6.5					8.0
T O N G	Diamond Hill	6.5	6.5	6.5	5.5										8.0
Ň	Choi Hung	6.5		6.5	6.5										
G	Kowloon Bay	6.5	6.5	6.5	6.5	6.5	6.5			8.0					8.0
L	Ngau Tau Kok	6.5	6.5	6.5	6.5								-		8.0
L I N E	Kwun Tong	6.5	6.5	6.5	6.5		6.5						-	_	8.0
Ë	Lam Tin	6.5	6.5	6.5	6.5	6.5	6.5	6.5	6.5	8.0	8.0	8.0	8.0	8.0	8.0

# ADULT SINGLE JOURNEY FARES—FROM 1 MAY 1995

(Continued)

Kwun	Tong	Line
17 45 1111	1 Ditt	THE

Kwi	in Tong Line										
~	Destination	Shelc			Woog				Ngau	_	
Orig	tation Station	Kip Mei	Kawinan Tong	Lok Fu	Tai Sin	Diamond Hill	Choi Hung	Kowloon Bay	Tau Kok	Kwun Tong	Lem Tin
~			-				_			_	
Ĭ	SheungWan	9.5	9.5	11.0	11.0	11.0	11.0	11.0	11.0	11.0	11.0
Ş	Central	9.5	9.5	11.0	11.0	11.0	11.0	11.0	11.0	11.0	11.0
Ă	Admiralty	9.5	9.5	11.0	11.0	11.0	11.0	11.0	11.0	11.0	11.0
ISLAND	Wan Chai	9.5	9.5	11.0	11.0	11.0	11.0	11,0	9.5	9.5	9.5
D	Causeway Bay	9.5	9.5	11.0	11.0	11.0	11.0	9.5	9.5	9.5	9.5
Ĺ	Tin Hau	9.5	11.0	11.0	11.0	11.0	9.5	9.5	9.5	9.5	9.5
L N E	Fortress Hill	11.0	11.0	11.0	11.0	9.5	9.5	9.5	7.5	7.5	7.5
E	North Point	11.0	11.0	11.0	9.5	9.5	9.5	9.5	7.5	7.5	7.5
_	Quarry Bay .	11.0	11.0	11.0	9.5	9.5	9.5	9.5	7.5	7.5	7.5
	Tai Koo	11.0	11.0	11.0	9.5	9.5	9.5	9.5	7.5	7.5	7.5
	Sai Wan Ho	11.0	11.0	11.0	11.0	9.5	9.5	9.5	7.5	7.5	7.5
	Shau Kei Wan	11.0	11.0	11.0	11.0	11.0	9.5	9.5	9.5	9.5	9.5
	Heng Fa Chuen	11.0	11.0	11.0	11.0	11.0	11.0	9.5	9.5	9.5	9.5
	Chai Wan	11.0	11.0	11.0	11.0	11.0	11.0	11.0	9.5	9.5	9.5
	Tsim Sha Tsuí	5.5	5.5	6.5	6.5	6.5	6.5	6.5	6.5	6.5	6.5
TSUEN	Jordan	4.5	5.5	5. <i>5</i>	6.5	6.5	6.5	6.5	6.5	6.5	6.5
Ŭ			3.3 4.5	5.5	5.5	6.5	6.5	6.5	6.5	6.5	6.5
Ę	Yau Ma Tei	4.5 4.0	4.5	3.5 4.5	5.5	5.5	6.5	6.5	6.5	6.5	6.5
	Mong Kok Prince Edward	4.0	4.0	4.5 4.5	3.3 4.5	5.5	5.5	6.5	6.5	6.5	6.5
W	Sham Shui Po		4.0	4.5	4.5	5.5	5.5	6.5	6.5	6.5	•
A N		4.0			-						6.5
	Cheung Sha Wan	4.0	4.5	4.5	5.5	5.5	6.5	6.5	6.5	6.5	6.5
L I N E	Lai Chì Kok	4.5	4.5	5.5	5.5	6.5	6.5	6.5	6.5	6.5	6.5
N	Mei Foo	4.5	5.5	5.5	6.5	6.5	6.5	8.0	8.0	8.0	8.0
Ë	Lai King	5.5	5.5	6.5	6.5	6.5	8.0	8.0	8.0	8.0	8.0
	Kwai Fong	5.5	6.5	6.5	6.5	8.0	8.0	8.0	8.0	8.0	8.0
	Kwai Hing	6.5	6.5	6.5	8.0	8.0	8.0	8.0	8.0	8.0	8.0
	Tai Wo Hau	6.5	6.5	8.0	8.0	8.0	8.0	8,0	8.0	8.0	8.0
	Tsuen Wan	6.5	6.5	8.0	8.0	8.0	8.0	8.0	8.0	8.0	8.0
K	Shek Kip Mei		4.0	4.0	4,5	4.5	5.5	5.5	6.5	6.5	6.5
K W U N	Kowloon Tong	4.0		4.0	4.0	4.5	4.5	5.5	5.5	5.5	6,5
Ň	Lok Fu	4.0	4.0		4.0	4.0	4.5	4.5	5.5	5.5	5.5
	Wong Tai Sin	4.5	4.0	4.0		4.0	4.0	4.5	4.5	5.5	5.5
T O N G	Diamond Hill	4.5	4.5	4.0	4.0		4.0	4.0	4.5	4.5	5.5
Ň	Choi Hung	5.5	4.5	4.5	4.0	4.0		4.0	4.0	4.0	4.5
G	Kowloon Bay	5.5	5.5	4.5	4.5	4.0	4.0		4.0	4.0	4.0
T.	Ngau Tau Kok	6.5		5.5	4.5		4.0	4.0		4.0	4.0
L	Kwun Tong	6.5	5.5	5.5	5.5		4.0	4.0	4.0		4.0
N E	Lam Tin	6.5	6.5	5.5	5.5		4.5	4.0	4.0	4.0	
£			-								

## ADULT STORED VALUE NORMAL FARES-FROM I MAY 1995

Isla	nd Line														
Oris	Destination Station	Sheung		Admir-	Wan	Couse- way	Tin	Fortress	Noeth	Ouarry	Tei	Sait Wan	Shau	Heng	Chat
\$	gin Station Station	Wan	Central	alty	Chai	Bay	Hau	Hill	Point	Bay	Koo	Ho	Kei Wan	Fa Chuen	Chai Wan
Ī	SheungWan		3.6	3.6	4.3	4.3	4.3	5.3	5.3	5.3	6.4	6.4	6.4	6.4	6.4
I S L A N D	Central	3.6		3.6	3.6	4.3	4.3	4.3	5.3	5.3	5.3	6.4	6.4	6.4	6.4
Ã	Admiralty	3.6	3.6		3.6	3.6	4.3	4.3	5.3	5.3	5.3	6.4	6.4	6.4	6.4
Ŋ	Wan Chai	4.3	3.6	3.6		3.6	3.6	4.3	4.3	5.3	5.3	6.4	6.4	6.4	6.4
	Causeway Bay	4.3	4.3	3.6	3.6	2.0	3.6	3.6	4.3	4.3	5.3	5.3	6,4	6.4	6.4
L N E	Tin Hau	4.3		4.3	3.6	3.6	2.5	3.6	3.6	4.3	4.3	5.3	5.3	6.4	6.4
Ń	Fortress Hill North Point	5.3 5.3	4.3 5.3	4.3 5.3	4.3 4.3	3.6	3.6	3.6	3.6	3.6 3.6	4.3 3.6	4.3	5.3	5.3	5.3
E	Ouarry Bay	5.3		5.3	5.3	4.3 4.3	3.6 4.3	3.6	3.6	٥.٥	3.6	4.3 3.6	4.3 4.3	5.3 4.3	5.3 5.3
	Tai Koo	6.4		5.3	5.3	5.3	4.3	4.3	3.6	3.6	3.0	3.6	3.6	4.3	4.3
	Sai Wan Ho	6.4		6.4	6.4	5.3	5.3	4.3	4.3	3.6	3.6	3.0	3.6	3.6	3.6
	Shau Kei Wan	6.4	6.4	6.4	6.4	6.4	5.3	5.3	4.3	4.3	3.6	3.6	3.0	3.6	3.6
	Heng Fa Chuen	6.4		6.4	6.4	6.4	6.4	5.3	5.3	4.3	4.3	3.6	3.6	5.0	3.6
	Chai Wan	6.4		6.4	6.4	6.4	6.4	5.3	5.3	5.3	4.3	3.6	3.6	3.6	J. <b>Q</b>
		•••	•••	•,	• • •	• • •							-10	310	
τ	Tsim Sha Tsui	7.5	7.5	7.5	7.5	9.5	9.5	9.5	9.5	9.5	10.9	10.9	10.9	10.9	10.9
Š	Jordan	7.5	7.5	7.5	7.5	9.5	9.5	9.5	9.5			10.9			
TSUEN	Yau Ma Tei	9.5	9.5	9.5	9.5	9.5	9.5	9.5	9.5			10.9			
Ñ	Mong Kok	9.5	9.5	9.5	9.5	9.5	9.5	9.5	9.5	10.9	10.9	10.9	10.9	10.9	10.9
W	Prince Edward	9.5	9.5	9.5	9.5	9.5	9.5	9.5	10.9	10.9	10.9	10.9	10.9	10.9	10.9
Ä	Sham Shui Po	9.5	9.5	9.5	9.5	9.5	9.5	10.9	10.9	10.9	10.9	10.9	10.9	10.9	10.9
A N	Cheung Sha Wan	9.5	9.5	9.5	9.5	9.5	10.9	10.9	10.9	10.9	10.9	10.9	10.9	10.9	10.9
L	Lai Chi Kok	10.9	10.9	10.9	10.9	10.9	10.9	10.9	10.9	10.9	10.9	10.9	10.9	10.9	10.9
Ţ	Mei Foo	10.9	10.9	10.9	10.9	10.9	10.9	10.9	10.9	10.9	10.9	10.9	10.9	10.9	10.9
Ñ E	Lai King	10.9	10.9	10.9	10.9	10.9	10.9	10.9	10.9	10.9	10.9	10.9	10.9	10.9	10.9
	Kwai Fong			10.9											
	Kwai Hing			10.9											
	Tai Wo Hau			10.9											
	Tsuen Wan	10.9	10.9	10.9	10.9	10.9	9.5	10.9	10.9	10.9	10.9	10.9	10.9	10.9	10.9
1/	Chale Vie Nee:	0.5	0.5	9.5	9.5	9.5	0.5	10.0	10.0	10.0	100	10.9	100	10.0	10.0
K W U N	Shek Kip Mei	9.5 9.5		9.5	9.5							10.9	-		
ü	Kowloon Tong			10.9											
N	Lok Fu			10.9						9.5		10.9			
T	Wong Tai Sin Diamond Hill			10.9				9.5	9.5	9.5	9.5				10.9
Q				10.9			9.5	9.5	9.5	9.5	9.5	9.5		10.9	
T O N G	Choi Hung Kowloon Bay			10.9		9.5	9.5	9.5	9.5	9.5	9.5	9.5	9.5		10.9
	Ngau Tau Kok		10.9		9.5	9.5	9.5	7.5	7.5	7.5	7.5	7.5	9.5	9.5	9.5
L	Kwun Tong		10.9		9.5	9.5	9.5	7.5	7.5	7.5	7.5	7.5	9.5	9.5	9.5
Ņ E	Lam Tin		10.9		9.5	9.5	9.5	7.5	7.5	7.5	7.5	7.5	9.5	9.5	9.5
E	will lill	10.3	14.7	, y. y	۷	2.0	7.5			,	,,,		,	٠	

# ADULT STORED VALUE NORMAL FARES—FROM 1 MAY 1995 (Continued)

Tsue	ın Wan Line														
<u></u>	Destination	Tşim		Yau				Cheung	Lai					Tai	
Orig S	tation Station	Sta Tau	Jordan	Ma Tei		Prince Edward	Shui Po	Sha Wap	Chai Kok	Mei Foo	Lar King	Kwai Fung	Kwai Hing	Wo Hau	Tauen Wap
		7.5	7.5	9.5	9.5	9.5	9.5	0.5	10.0	10.9	10.0	14 n	10.0	100	100
I S L A N D	Sheung Wan	7.5	7.5	9.5	9.5	9.5	9.5			10.9					
Ľ	Central	7.5 7.5	7.5 7.5	9.5	9.5	9.5	9.5			10.9					
Ą	Admiralty Wan Chai	7.5	7.5 7.5	9.5	9.5	9.5	9.5			10.9					
D		9.5	9.5	9.5	9.5	9.5	9.5			10.9					
_	Causeway Bay	9.5	9.5	9.5	9.5	9.5				10.9					
L I N E	Tin Hau	9.5	9.5	9.5	9.5					10.9					
Ñ	Fortress Hill North Point	9.5	9.5	9.5						10.9			-		
Ε	Quarry Bay .	9.5	9.5							10.9					
										10.9					
	Tai Koo									10.9					
	Sai Wan Ho Shau Kei Wan									10.9					
					_					10.9					
	Heng Fa Chuen									10.9					
	Chai Wan	10.9	10.9	10.9	10.9	10.9	10.9	10.9	10.9	10.9	10.9	10.9	IU.9	10.9	10.9
T	Tsim Sha Tsui		3.6	3.6	4.3	4.3	5.3	5.3	6.4	6.4	7.6	7.6	7.6	7.6	7.6
Ş	Jordan	3.6		3.6	3.6	4.3	4.3	5.3	5.3	6.4	6.4	7.6	7.6	7.6	7.6
ፕ S D B N	Yau Ma Tei	3.6	3.6		3.6	3.6	4.3	4.3	5.3	5.3	6.4	6.4	7.6	7.6	7.6
Ñ	Mong Kok	4.3	3.6	3.6		3.6	3.6	4.3	4.3	5.3	5.3	6.4	6.4	6.4	6.4
w	Prince Edward	4.3	4,3	3.6	3.6		3.6	3.6	4.3	4.3	5.3	5.3	6.4	6.4	6.4
Ä N	Sham Shui Po	5.3	4.3	4.3	3.6	3.6		3.6	3.6	4.3	4.3	5.3	5.3	6.4	6.4
N	Cheung Sha Wan	5.3	5.3	4.3	4.3	3.6	3.6		3.6	3.6	4.3	4.3	5.3	5.3	6.4
L	Lai Chi Kok	6.4	5.3	5.3	4.3	4.3	3.6	3.6		3.6	3.6	4.3	4.3	5.3	5.3
L I N E	Mei Foo	6.4	6.4	5.3	5.3	4,3	4.3	3.6	3.6		3.6	3.6	4.3	4.3	5.3
Ä	Lai King	7.6	6.4	6.4	5.3	5.3	4.3	4.3	3.6	3.6		3.6	3.6	4.3	4.3
Ļ	Kwai Fong	7.6	7.6	6.4	6.4	5.3	5.3	4.3	4.3	3.6	3.6		3.6	3.6	4.3
	Kwai Hing	7.6	7.6	7.6	6.4	6.4	5.3	5.3	4.3	4.3	3.6	3.6		3.6	3.6
	Tai Wo Hau	7.6	7.6	7.6	6.4	6.4	6.4	5.3	5.3	4.3	4.3	3.6	3.6		3.6
	Tsuen Wan	7.6	7.6	7.6	6.4	6.4	6.4	6,4	5.3	5.3	4.3	4,3	3.6	3.6	
K	Shek Kip Mei	5.3	4.3	4.3	3.6	3.6	3.6	3.6	4.3	4.3	5.3	5.3	6.4	6.4	6.4
ŵ	Kowloon Tong	5.3	5.3		4.3	3.6			4.3	5.3	5.3	6.4	6.4	6.4	6.4
W U N	Lok Fu	6.4				4.3			5.3		6.4	6.4	6.4	7.6	7.6
IN	Wong Tai Sin	6.4			5.3	4.3			5.3	6.4	6.4	6.4	7.6	7.6	7.6
Ţ	Diamond Hill	6.4				5.3			6.4		6.4	7.6	7.6	7.6	7.6
T O N G	Choi Hung	6.4									7.6	7.6	7.6	7.6	7.6
Ğ	Kowloon Bay	6.4			•				6.4		7.6	7.6	7.6	7.6	7.6
т	Ngau Tau Kok	6.4							6.4		7.6		7.6	7.6	7.6
L I	Kwun Tong	6.4						•••	6.4	7.6	7.6	7.6	7.6	7.6	7.6
Ñ E	Lam Tin	6.4				•							7.6	7.6	7.6
Е	~	0.4	U.4	v. <del>4</del>	V.4	0.4	0.4	U.4	0.4	7.0	7.0	7.0	7.0	7.0	7.0

# ADULT STORED VALUE NORMAL FARES—FROM 1 MAY 1995 (Continued)

Kwun Tong Line

Orio	Destination Station	Shek Kip Mei	Kowloon Tong	Lok Fu	Wong Tai Sig	Diamond Hill	Choi Hung	Kowkoon Bay	Ngau Tau Kok	Kwan Toog	Lam Tin
7	SheungWan	9.5	9.5	10.9	10.9	10.9	10.9	10.9	10.9	10.9	10.9
I S L A N D	Central	9.5	9.5	10.9	10.9	10.9	10.9	10.9	10.9	10.9	10.9
Ļ	Admiralty	9.5	9.5	10.9	10.9	10.9	10.9	10.9	10.9	10.9	10.9
Ñ	Wan Chai	9.5	9.5	10.9	10.9	10.9	10.9	10.9	9.5	9.5	9.5
D	Causeway Bay	9.5	9.5	10.9	10.9	10.9	10.9	9.5	9.5	9.5	9.5
L	Tin Hau	9.5	10.9	10.9	10.9	10.9	9.5	9.5	9.5	9.5	9.5
L N E	Fortress Hill	10.9	10.9	10.9	10.9	9.5	9.5	9.5	7.5	7.5	7.5
Ë	North Point	10.9	10.9	10.9	9.5	9.5	9.5	9.5	7.5	7.5	7.5
-	Quarry Bay	10.9	10.9	10.9	9.5	9.5	9.5	9.5	7.5	7.5	7.5
	Tai Koo	10.9	10. <del>9</del>	10.9	9.5	9.5	9.5	9.5	7.5	7.5	7.5
	Sai Wan Ho	10.9	10.9	10.9	10,9	9.5	9.5	9.5	7.5	7.5	7.5
	Shau Kei Wan	10.9	10.9	10.9	10.9	10.9	9.5	9.5	9.5	9.5	9.5
	Heng Fa Chuen	10.9	10.9	10.9	10.9	10.9	10.9	9.5	9.5	9.5	9.5
	Chai Wan	10.9	10.9	10.9	10.9	10.9	10.9	10.9	9.5	9.5	9.5
т	Tsim Sha Tsui	5.3	5.3	6.4	6.4	6.4	6.4	6.4	6.4	6.4	6.4
Ş	Jordan	4.3	5.3	5.3	6.4	6.4	6.4	6.4	6.4	6.4	6.4
TSUEN	Yau Ma Tei	4.3	4.3	5.3	5.3	6.4	6.4	6.4	6.4	6.4	6.4
Ñ	Mong Kok	3.6	4,3	4.3	5.3	5.3	6.4	6.4	6.4	6.4	6.4
W	Prince Edward	3.6	3.6	4.3	4.3	5.3	5.3	6.4	6.4	6.4	6.4
Ä N	Sham Shui Po	3.6	3.6	4.3	4.3	5.3	5.3	6.4	6.4	6.4	6.4
N	Cheung Sha Wan	3.6	4.3	4.3	5.3	5.3	6.4	6.4	6.4	6.4	6.4
L	Lai Chi Kok	4.3	4.3	5.3	5.3	6.4	6.4	6.4	6.4		6.4
L I N E	Mei Foo	4.3	5.3	5.3	6.4	6.4	6.4	7.6	7.6	7.6	7.6
Ē	Lai King	5.3	5.3	6.4	6.4	6.4	7.6	7.6	7.6	7.6	7.6
	Kwai Fong	5.3	6.4	6.4	6.4	7.6	7.6	7.6	7.6	7.6	7.6
	Kwai Hing	6.4	6.4	6.4	7.6	7.6	7.6	7.6	7.6	7.6	7.6
	Tai Wo Hau	6.4	6.4	7.6	7.6	7.6	7.6	7.6	7.6	7.6	7.6 7.6
	Tsuen Wan	6.4	6.4	7.6	7.6	7.6	7.6	7.6	7.6	7.6	7.0
Ķ	Shek Kip Mei		3.6	3.6	4.3	4.3	5.3	5.3	6.4	6.4	6.4
K W U N	Kowloon Tong	3.6		3.6	3.6	4.3	4.3	5.3	5.3	5.3	6.3
Ň	Lok Fu	3.6	3.6		3.6	3.6	4.3	4.3	5.3	5.3	5.3
	Wong Tai Sin	4.3	3.6	3.6		3.6	3.6	4.3	4.3	5.3	5.3
FOZG	Diamond Hill	4.3	4.3	3.6	3.6		3.6	3.6	4.3	4.3	5.3
Ň	Choi Hung	5.3	4.3	4.3	3.6	3.6		3.6	3.6	3.6	4.3
G	Kowloon Bay	5.3	5.3	4.3	4.3	3.6	3.6		3.6	3.6	3.6
L	Ngau Tau Kok	6.4	5.3	5.3	4.3	4.3	3.6	3.6		3.6	3.6
L I N E	Kwun Tong	6.4	5.3	5.3	5.3	4.3	3.6	3.6	3.6		3.6
Ē	Lam Tin	6.4	6.4	5.3	5.3	5.3	4.3	3.6	3.6	3.6	

# SENIOR CITIZEN/CHILD AND STUDENT SINGLE JOURNEY FARES—FROM I MAY 1995

Islan	Island Line  Destination Cruse Sai Shau Heag														
Orig	in Destination Station	Shoung		Admir-	$w_{an}$	way		ortress	North (		Tai	Wan	Kei	Heng Fu	Chai
S	tation	Wan (	Central	asty	Chai	Bay	Hau	Hill	Point	Bay	Kee	Ha	Wan	Chues	Wan
Ī	SheungWan		3.0	3.0	3.0	3.0	3.0	3.0	3.0	3.0	3.5	3.5	3.5	3.5	3.5
I S L A N D	Central	3.0		3.0	3.0	3.0	3.0	3.0	3.0	3.0	3.0	3.5	3.5	3.5	3.5
Ã	Admiralty	3.0	3.0		3.0	3.0	3.0	3.0	3.0	3.0	3.0	3.5	3.5	3.5	3.5
Й	Wan Chai	3.0	3.0	3.0		3.0	3.0	3.0	3.0	3.0	3.0	3.5	3.5	3.5	3.5
	Causeway Bay	3.0	3.0	3.0	3.0		3.0	3.0	3.0	3.0	3.0	3.0	3.5	3.5	3.5
Ĺ	Tin Hau	3.0	3.0	3.0	3.0	3.0		3.0	3.0	3.0	3.0	3.0	3.0	3.5	3.5
N	Fortress Hill	3.0	3.0	3.0	3.0	3.0	3.0		3.0	3.0	3.0	3.0	3.0	3.0	3.0
N E	North Point	3.0	3.0	3.0	3.0	3.0	3.0	3.0	2.0	3.0	3.0	3.0	3.0	3.0	3.0
	Quarry Bay	3.0	3.0	3.0	3.0	3.0	3.0	3.0	3.0	- ^	3.0	3.0	3.0	3.0	3.0
	Tai Koo	3.5	3.0	3.0	3.0	3.0	3.0	3.0	3.0	3.0	- 0	3.0	3.0	3.0	3.0
	Sai Wan Ho	3.5	3.5	3.5	3.5	3.0	3.0	3.0	3.0	3.0	3.0	2.0	3.0	3.0	3.0
	Shau Kei Wan	3.5	3.5	3.5	3.5	3.5	3.0	3.0	3.0	3.0	3.0	3.0	2.0	3.0	3.0
	Heng Fa Chuen	3.5	3.5	3.5	3.5	3.5	3.5	3.0	3.0	3.0	3.0	3.0	3.0	2.0	3.0
	Chai Wan	3.5	3.5	3.5	3.5	3.5	3.5	3.0	3.0	3.0	3.0	3.0	3.0	3.0	
т	Tsim Sha Tsui	4.0	4.0	4.0	4.0	5.0	5.0	5.0	5.0	5.0	5.0	5.0	5.0	5.0	5.0
Š	Jordan	4.0	4.0	4.0	4.0	5.0	5.0	5.0	5.0	5.0	5.0	5.0	5.0	5.0	5.0
Ŭ	Yau Ma Tei	5.0	5.0	5.0	5.0	5.0	5.0	5.0	5.0	5.0	5.0	5.0	5.0	5.0	5.0
T SUE N	Mong Kok	5.0	5.0	5.0	5.0	5.0	5.0	5.0	5.0	5.0	5.0	5.0	5.0	5.0	5.0
	Prince Edward	5.0	5.0	5.0	5.0	5.0	5.0	5.0	5.0	5.0	5.0	5.0	5.0	5.0	5.0
W	Sham Shui Po	5.0	5.0	5.0	5.0	5.0	5.0	5.0	5.0	5.0	5.0	5.0	5.0	5.0	5.0
A N	Cheung Sha Wan	5.0	5.0	5.0	5.0	5.0	5.0	5.0	5.0	5.0	5.0	5.0	5.0	5.0	5.0
Y	Lai Chi Kok	5.0	5.0	5.0	5.0	5.0	5.0	5.0	5.0	5.0	5.0	5.0	5.0	5.0	5.0
L I N E	Mei Foo	5.0	5.0	5.0	5.0	5.0	5.0	5.0	5.0	5.0	5.0	5.0	5.0	5.0	5.0
N	Lai King	5.0	5.0	5.0	5.0	5.0	5.0	5.0	5.0	5.0	5.0	5.0	5.0	5.0	5.0
E	Kwai Fong	5.0	5.0	5.0	5.0	5.0	5.0	5.0	5.0	5.0	5.0	5.0	5.0	5.0	5.0
	Kwai Hing	5.0	5.0	5.0	5.0	5.0	5.0	5.0	5.0	5.0	5.0	5.0	5.0	5.0	5.0
	Tai Wo Hau	5.0	5.0	5.0	5.0	5.0	5.0	5.0	5.0	5.0	5.0	5.0	5.0	5.0	5.0
	Tsuen Wan	5.0	5.0	5.0	5.0	5.0	5.0	5.0	5.0	5.0	5.0	5.0	5.0	5.0	5.0
	Object and										<u>.</u> -				
K.	Shek Kip Mei	5.0	5.0	5.0	5.0	5.0	5.0	5.0	5.0	5.0	5.0	5.0	5.0	5.0	5.0
K. W U N	Kowloon Tong	5.0	5.0	5.0	5.0	5.0	5.0	5.0	5.0	5.0	5.0	5.0	5.0	5.0	5.0
Ŋ	Lok Fu	5.0	5.0	5.0	5.0	5.0	5.0	5.0	5.0	5.0	5.0	5.0	5.0	5.0	5.0
Υ	Wong Tai Sin	5.0	5.0	5.0	5.0	5.0	5.0	5.0	5.0	5.0	5.0	5.0	5.0	5.0	5.0
Q	Diamond Hill	5.0	5.0	5.0	5.0	5.0	5.0	5.0	5.0	5.0	5.0	5.0	5.0	5.0	5.0
T O N G	Choi Hung	5.0	5.0	5.0	5.0	5.0	5.0	5.0	5.0	5.0	5.0	5.0	5.0	5.0	5.0
	Kowloon Bay	5.0	5.0	5.0	5.0	5.0	5.0	5.0	5.0	5.0	5.0	5.0	5.0	5.0	5.0
L I N E	Ngau Tau Kok	5.0	5.0	5.0	5.0	5.0	5.0	4.0	4.0	4.0	4.0	4.0	5.0	5.0	5.0
Ņ	Kwun Tong	5.0	5.0	5.0	5.0	5.0	5.0	4.0	4.0	4.0	4.0	4.0	5.0	5.0	5.0
Ê	Lam Tin	5.0	5.0	5.0	5.0	5.0	5.0	4.0	4.0	4.0	4.0	4.0	5.0	5.0	5.0

# SENIOR CITIZEN/CHILD AND STUDENT SINGLE JOURNEY FARES—FROM 1 MAY 1995

(Continued)

Tsu	Tsuen Wan Line Destination Tsiro You Sham Chaung Lei Tai														
Orig	Destination Station	Tsim Sha		Yau Ma	Mana	Prince	Sham (		Lai Chai						
5	Station		Jordan	Tei		Edward	Po	Sha Wan	Kok	Mei Foo	Lat King	Kwai Fong	Kwai Hing	Wo Hau	Tauen Wan
ĭ	SheungWan	4.0	4.0	5.0	5.0	5.0	5.0	5.0	5.0	5.0	5.0	5.0	5.0	5.0	5.0
YSLAND	Central	4.0	4.0	5.0	5.0	5.0	5.0	5.0	5.0	5.0	5.0	5.0	5.0	5.0	5.0
L	Admiralty	4.0	4.0	5.0	5.0	5.0	5.0	5.0	5.0	5.0	5.0	5.0	5.0	5.0	5.0
Ñ	Wan Chai	4.0	4.0	5.0	5.0	5.0	5.0	5.0	5.0	5.0	5.0	5.0	5.0	5.0	5.0
D	Causeway Bay	5.0	5.0	5.0	5.0	5.0	5.0	5.0	5.0	5.0	5.0	5.0	5.0	5.0	5.0
L	Tin Hau	5.0	5.0	5.0	5.0	5.0	5.0	5.0	5.0	5.0	5.0	5.0	5.0	5.0	5.0
L I N E	Fortress Hill	5.0	5.0	5.0	5.0	5.0	5.0	5.0	5.0	5.0	5.0	5.0	5.0	5.0	5.0
E	North Point	5.0	5.0	5.0	5.0	5.0	5.0	5.0	5.0	5.0	5.0	5.0	5.0	5.0	5.0
-	Quarry Bay	5.0	5.0	5.0	5.0	5.0	5.0	5.0	5.0	5.0	5.0	5.0	5.0	5.0	5.0
	Tai Koo	5.0	5.0	5.0	5.0	5.0	5.0	5.0	5.0	5.0	5.0	5.0	5.0	5.0	5.0
	Sai Wan Ho	5.0	5.0	5.0	5.0	5.0	5.0	5.0	5.0	5.0	5.0	5.0	5.0	5.0	5.0
	Shau Kei Wan	5.0	5.0	5.0	5.0	5.0	5.0	5.0	5.0	5.0	5.0	5.0	5.0	5.0	5.0
	Heng Fa Chuen	5.0	5.0	5.0	5.0	5.0	5.0	5.0	5.0	5.0	5.0	5.0	5.0	5.0	5.0
	Chai Wan	5.0	5.0	5.0	5.0	5.0	5.0	5.0	5.0	5.0	5.0	5.0	5.0	5.0	5.0
Ť	Tsim Sha Tsui		3.0	3.0	3.0	3.0	3.0	3.0	3.5	3.5	3.5	3.5	3.5	3.5	3.5
T S U E N	Jordan	3.0		3.0	3.0	3.0	3.0	3.0	3.0	3.5	3.5	3.5	3.5	3.5	3.5
Ĕ	Yau Ma Tei	3.0	3.0		3.0	3.0	3.0	3.0	3.0	3.0	3.5	3.5	3.5	3.5	3.5
N	Mong Kok	3.0	3.0	3.0		3.0	3.0	3.0	3.0	3.0	3.0	3.5	3.5	3.5	3.5
W	Prince Edward	3.0	3.0	3.0	3.0		3.0	3.0	3.0	3.0	3.0	3.0	3.5	3.5	3.5
Ä	Sham Shui Po	3.0	3.0	3.0	3.0	3.0		3.0	3.0	3.0	3.0	3.0	3.0	3.5	3.5
N	Cheung Sha Wan	3.0	3.0	3.0	3.0	3.0	3.0		3.0	3.0	3.0	3.0	3,0	3.0	3.5
Ĺ	Lai Chi Kok	3.5	3.0	3.0	3.0	3.0	3.0	3.0		3.0	3.0	3.0	3.0	3.0	3.0
L I N E	Mei Foo	3.5	3.5	3.0	3.0	3.0	3.0	3.0	3.0		3.0	3.0	3.0	3.0	3.0
Ë	Lai King	3.5	3.5	3.5	3.0	3.0	3.0	3.0	3.0	3.0		3.0	3.0	3.0	3.0
	Kwai Fong	3.5	3.5	3.5	3.5	3.0	3.0	3.0	3.0	3.0	3.0		3.0	3.0	3.0
	Kwai Hing	3.5	3.5	3.5	3.5	3.5	3.0	3.0	3.0	3.0	3.0	3.0		3.0	3.0
	Tai Wo Hau	3.5	3.5	3.5	3.5	3.5	3.5	3.0	3.0	3.0	3.0	3.0	3.0	- ^	3.0
	Tsuen Wan	3.5	3.5	3.5	3.5	3.5	3.5	3,5	3.0	3.0	3.0	3.0	3.0	3.0	
ĸ	Shek Kip Mei	3.0	3.0	3.0	3.0	3.0	3.0	3.0	3.0	3.0	3.0	3.0	3.5	3.5	3.5
K W U N	Kowloon Tong	3.0	3.0	3.0	3.0	3.0	3.0	3.0	3.0	3.0	3.0	3.5	3.5	3.5	3.5
Ň	Lok Fu	3.5	3.0	3.0	3.0	3.0	3.0	3.0	3.0	3.0	3.5	3.5	3.5	3.5	3.5
т	Wong Tai Sin	3.5	3.5	3.0	3.0	3.0	3.0	3.0	3.0	3.5	3.5	3.5	3.5	3.5	3.5
T O N	Diamond Hill	3.5	3.5	3.5	3.0	3.0	3.0	3.0	3.5	3.5	3.5	3.5	3.5	3.5	3.5
Ň	Choi Hung	3.5	3.5	3.5	3.5	3.0	3.0	3.5	3.5	3.5	3.5	3.5	3.5	3.5	3.5
G	Kowloon Bay	3.5	3.5	3.5	3.5	3.5	3.5	3.5	3.5	3.5	3.5	3.5	3.5	3.5	3.5
L I	Ngau Tau Kok	3.5	3.5	3.5	3.5	3.5	3.5	3.5	3.5	3.5	3.5	3.5	3.5	3.5	3.5
I	Kwun Tong	3.5	3.5	3.5	3.5	3.5	3.5	3.5	3.5	3.5	3.5	3.5	3.5	3.5	3.5
N F	Lam Tin	3.5	3.5	3.5	3.5	3.5	3.5	3.5	3.5	3.5	3.5	3.5	3.5	3.5	3.5

# SENIOR CITIZEN/CHILD AND STUDENT SINGLE JOURNEY FARES—FROM 1 MAY 1995

(Continued)

Kwun	Tong	Line
------	------	------

Orig	Destination Station	Shek Kip Mei	Kowlana Tong	Lok Pu	Wong Tai Sin	Diamond Hill	Choi Hang	Kowloon Bay	Ngau Tau Kok	Kwun Tong	Løm Tiu
ĭ	SheungWan	5.0	5.0	5.0	5.0	5.0	5.0	5.0	5.0	5.0	5.0
Ŝ	Central	5.0	5.0	5.0	5.0	5.0	5.0	5.0	5.0	5.0	5.0
Ļ	Admiralty	5.0	5.0	5.0	5.0	5.0	5.0	5.0	5.0	5.0	5.0
ISLAND	Wan Chai	5.0	5.0	5.0	5.0	5.0	5.0	5.0	5.0	5.0	5.0
D	Causeway Bay	5.0	5.0	5.0	5.0	5.0	5.0	5.0	5.0	5.0	5.0
ĭ.	Tin Hau	5.0	5.0	5.0	5.0	5.0	5.0	5.0	5.0	5.0	5.0
Ī	Fortress Hill	5.0	5.0	5.0	5.0	5.0	5.0	5.0	4.0	4.0	4.0
L N E	North Point	5.0	5.0	5.0	5.0	5.0	5.0	5.0	4.0	4.0	4.0
_	Quarry Bay	5.0	5.0	5.0	5.0	5.0	5.0	5.0	4.0	4.0	4.0
	Tai Koo	5.0	5.0	5.0	5.0	5.0	5.0	5.0	4.0	4.0	4.0
	Sai Wan Ho	5.0	5.0	5.0	5.0	5.0	5.0	5.0	4.0	4.0	4.0
	Shau Kei Wan	5.0	5.0	5.0	5.0	5.0	5.0	5.0	5.0	5.0	5.0
	Heng Fa Chuen	5.0	5.0	5.0	5.0	5.0	5.0	5.0	5.0	5.0	5.0
	Chai Wan	5.0	5.0	5.0	5.0	5.0	5.0	5.0	5.0	5.0	5.0
Ŧ	Tsim Sha Tsui	3.0	3.0	3.5	3.5	3.5	3.5	3.5	3.5	3.5	3.5
Š	Jordan	3.0	3.0	3.0	3.5	3.5	3.5	3.5	3.5	3.5	3.5
T SUEN	Yau Ma Tei	3.0	3.0	3.0	3.0	3.5	3.5	3.5	3.5	3.5	3.5
Ñ	Mong Kok	3.0	3.0	3.0	3.0	3.0	3.5	3.5	3.5	3.5	3.5
W	Prince Edward	3.0	3.0	3.0	3.0	3.0	3.0	3.5	3.5	3.5	3.5
A N	Sham Shui Po	3.0	3.0	3.0	3.0	3.0	3.0	3.5	3.5	3.5	3.5
N	Cheung Sha Wan	3.0	3.0	3.0	3.0	3.0	3.5	3.5	3.5	3.5	3.5
Ĺ	Lai Chi Kok	3.0	3.0	3.0	3.0	3.5	3.5	3.5	3.5	3.5	3.5
Ĺ	Mei Foo	3.0	3.0	3.0	3.5	3.5	3.5	3.5	3.5	3.5	3.5
N E	Lai King	3.0	3.0	3.5	3.5	3.5	3.5	3.5	3.5	3.5	3.5
	Kwai Fong	3.0	3.5	3.5	3.5	3.5	3.5	3.5	3.5	3.5	3.5
	Kwai Hing	3.5	3.5	3.5	3.5	3.5	3.5	3.5	3.5	3.5	3.5
	Tai Wo Hau	3.5	3.5	3.5	3.5	3.5	3.5	3.5	3.5	3.5	3.5
	Tsuen Wan	3.5	3.5	3.5	3,5	3.5	3.5	3.5	3.5	3.5	3.5
K	Shek Kip Mei		3.0	3.0	3.0	3.0	3.0	3.0	3.5	3.5	3.5
K W U N	Kewloon Tong	3.0		3.0	3.0		3.0	3.0	3.0	3.0	3.5
Ň	Lok Fu	3.0	3.0		3.0	3.0	3.0	3.0	3.0	3.0	3.0
	Wong Tai Sin	3.0	3.0	3.0		3.0	3.0	3.0	3.0	3.0	3.0
Ÿ	Diamond Hill	3.0	3.0	3.0	3.0		3.0	3.0	3.0	3.0	3.0
T ON G	Choi Hung	3.0		3.0	3.0			3.0	3.0	3.0	3.0
G	Kowloon Bay	3.0	3.0	3.0	3.0	3.0	3.0		3.0	3.0	3.0
L	Ngau Tau Kok	3.5		3.0	3.0	3.0	3.0	3.0		3.0	3.0
I	Kwun Tong	3.5	3.0	3.0	3.0	3.0	3.0	3.0	3.0		3.0
L N E	Lam Tin	3.5	3.5	3.0	3.0	3.0	3.0	3.0	3.0	3.0	

# SENIOR CITIZEN/CHILD AND STUDENT SINGLE JOURNEY FARES—FROM 1 MAY 1995

Isla	nd Line														
Orig	Destination Station	Sheung		Admir-	Watu	Cause- way	Tio F	ortress	North	Quarry	Tai	Şai Wan	Shau Kei	Heng Fa	Chai
Š	tation		Central	alty	Chai	Bay	Hau	Hill	Point	Bay	Koo	Ho	Wan	Chuen	Wan
I	SheungWan		2.5	2.5	2.5	2.5	2.5	2.8	2.8	2.8	3.2	3.2	3.2	3.2	3.2
I S L A N D	Central	2.5		2.5	2.5	2.5	2.5	2.5	2.8	2.8	2.8	3.2	3.2	3.2	3.2
Ä	Admiralty	2.5	2.5		2.5	2.5	2.5	2.5	2.8	2,8	2.8	3.2	3.2	3.2	3.2
Ñ	Wan Chai	2.5	2.5	2.5		2.5	2.5	2.5	2.5	2,8	2.8	3.2	3.2	3.2	3.2
D	Causeway Bay	2.5	2.5	2.5	2.5		2.5	2.5	2.5	2.5	2.8	2.8	3.2	3.2	3.2
L	Tin Hau	2.5	2.5	2.5	2.5	2.5		2.5	2.5	2.5	2.5	2.8	2.8	3.2	3.2
L I N E	Fortress Hill	2.8	2.5	2.5	2.5	2.5	2.5		2.5	2.5	2.5	2.5	2.8	2.8	2.8
Ē	North Point	2.8	2.8	2.8	2.5	2.5	2.5	2.5		2.5	2.5	2.5	2.5	2.8	2.8
_	<b>Quarry Вау</b>	2.8	2.8	2.8	2.8	2.5	2.5	2.5	2.5		2.5	2.5	2.5	2.5	2.8
	Tai Koo	3.2	2.8	2.8	2.8	2.8	2.5	2.5	2.5	2.5		2.5	2.5	2.5	2.5
	Sai Wan Ho	3.2	3.2	3.2	3.2	2.8	2.8	2.5	2.5	2,5	2.5		2.5	2.5	2.5
	Shau Kei Wan	3.2	3.2	3.2	3.2	3.2	2.8	2.8	2.5	2.5	2.5	2.5		2.5	2.5
	Heng Fa Chuen	3.2	3.2	3.2	3.2	3.2	3.2	2.8	2.8	2.5	2.5	2.5	2.5		2.5
	Chai Wan	3.2	3.2	3.2	3.2	3.2	3.2	2.8	2.8	2.8	2.5	2.5	2.5	2.5	
Ţ	Tsim Sha Tsui	3.8	3.8	3.8	3.8	4.7	4.7	4.7	4.7	4.7	4.9	4.9	4.9	4.9	4.9
S	Jordan	3.8	3.8	3.8	3.8	4.7	4.7	4.7	4.7	4.7	4.9	4.9	4.9	4.9	4.9
T S U E	Yau Ma Tei	4.7	4.7	4.7	4.7	4.7	4.7	4.7	4.7	4.7	4.9	4.9	4.9	4.9	4.9
Ñ	Mong Kok	4.7	4.7	4.7	4.7	4.7	4.7	4.7	4.7	4.9	4.9	4.9	4.9	4.9	4.9
w	Prince Edward	4.7	4.7	4.7	4.7	4.7	4.7	4.7	4.9	4.9	4.9	4.9	4.9	4.9	4.9
Ä N	Sham Shui Po	4.7	4.7	4.7	4.7	4.7	4.7	4.9	4.9	4.9	4.9	4.9	4.9	4.9	4.9
N	Cheung Sha Wan	4.7	4.7	4.7	4.7	4.7	4.9	4,9	4,9	4.9	4.9	4.9	4.9	4.9	4.9
L.	Lai Chi Kok	4.9	4.9	4.9	4.9	4.9	4.9	4.9	4.9	4.9	4.9	4.9	4.9	4.9	4.9
Ĩ	Mei Foo	4.9	4.9	4.9	4.9	4,9	4.9	4.9	4.9	4.9	4.9	4.9	4.9	4.9	4.9
L I N E	Lai King	4.9	4.9	4.9	4.9	4.9	4.9	4.9	4.9	4.9	4.9	4.9	4.9	4.9	4.9
L	Kwai Fong	4.9	4.9	4.9	4.9	4.9	4.9	4.9	4.9	4.9	4.9	4.9	4.9	4.9	4.9
	Kwai Hing	4.9	4.9	4.9	4.9	4.9	4.9	4.9	4.9	4.9	4.9	4.9	4.9	4.9	4.9
	Tai Wo Hau	4.9	4.9	4.9	4.9	4.9	4.9	4.9	4.9	4.9	4.9	4.9	4.9	4.9	4.9
	Tsuen Wan	4.9	4.9	4.9	4.9	4.9	4.9	4.9	4.9	4.9	4.9	4.9	4.9	4.9	4.9
K	Shek Kip Mei	4.7	4.7	4.7	4.7	4.7	4.7	4.9	4.9	4.9	4.9	4.9	4.9	4.9	4.9
W	Kowloon Tong	4.7	4.7	4.7	4.7	4.7	4.9	4.9	4.9	4.9	4.9	4.9	4.9	4.9	4.9
K W U N	Lok Fu	4.9	4.9	4.9	4.9	4.9	4.9	4.9	4,9	4.9	4.9	4.9	4.9	4.9	4.9
	Wong Tai Sin	4.9	4.9	4.9	4.9	4.9	4.9	4.9	4.7	4.7	4.7	4.9	4.9	4.9	4.9
Ţ	Diamond Hill	4.9	4.9	4.9	4.9	4.9	4.9	4.7	4.7	4.7	4.7	4.7	4.9	4.9	4,9
T O N G	Choi Hung	4.9	4.9	4.9	4.9	4.9	4.7	4.7	4.7	4.7	4.7	4.7	4.7	4.9	4.9
G	Kowloon Bay	4.9	4.9	4.9	4.9	4.7	4.7	4.7	4.7	4.7	4.7	4.7	4.7	4.7	4.9
L	Ngau Tau Kok	4.9	4.9	4.9	4.7	4,7	4.7	3.8	3.8	3.8	3.8	3.8	4.7	4.7	4.7
L I	Kwun Tong	4.9	4.9	4.9	4.7	4.7	4.7	3.8	3.8	3.8	3.8	3.8	4.7	4.7	4.7
N E	Lam Tin	4.9	4.9	4.9	4.7	4.7	4.7	3.8	3.8	3.8	3.8	3.8	4.7	4.7	4.7
-		_													

Notes: The corresponding adult fares will be deducted from passengers making journeys listed in the black bordered block between 8.00 a.m.-9.00 a.m. on Mondays to Friday (expect Public Holidays).

### SENIOR CITIZEN/CHILD AND STUDENT STORED VALUE FARES— FROM 1 JULY 1995

(Continued)

Tsuen Wan Line	Tsuen	Wan	Line
----------------	-------	-----	------

	Destination	Tsim		Yau			Sham C	heone	Lui					Tai	
Orig	in Station	Sha		Ma	Mong		Shui	Sha	Chai	Mei	Lai	Kwai	Kwal	₩ø	Isuen
S	tation	Teul	Jordan	Tel	Kek E	dward	Po	Wan	Kok	Foo	King	Fong	Hing	Hau	Wan
1	SheungWan	3.8	3.8	4.7	4.7	4.7	4.7	4.7	4.9	4.9	4.9	4.9	4.9	4.9	4.9
I S L A N D	Central	3.8	3.8	4.7	4.7	4.7	4.7	4,7	4.9	4.9	4.9	4.9	4.9	4.9	4.9
ř	Admiralty	3.8	3.8	4.7	4.7	4.7	4.7	4.7	4.9	4.9	4.9	4.9	4,9	4.9	4.9
Ñ	Wan Chai	3.8	3.8	4.7	4.7	4.7	4.7	4.7	4.9	4.9	4.9	4.9	4.9	4.9	4.9
D	Causeway Bay	4.7	4.7	4.7	4.7	4.7	4.7	4.7	4.9	4.9	4.9	4.9	4.9	4.9	4.9
L	Tin Hau	4.7	4.7	4.7	4.7	4.7	4.7	4.9	4.9	4.9	4.9	4.9	4.9	4.9	4.9
Ī	Fortress Hill	4.7	4.7	4.7	4.7	4.7	4.9	4.9	4.9	4.9	4.9	4.9	4.9	4.9	4.9
L N E	North Point	4.7	4.7	4.7	4.7	4.9	4.9	4.9	4.9	4.9	4.9	4.9	4.9	4,9	4.9
ъ	Quarry Bay	4.7	4.7	4.7	4.9	4.9	4.9	4.9	4.9	4.9	4.9	4.9	4.9	4.9	4.9
	Tai Koo	4.9	4.9	4.9	4.9	4.9	4.9	4.9	4.9	4.9	4.9	4.9	4.9	4.9	4.9
	Sai Wan Ho	4.9	4.9	4.9	4.9	4.9	4.9	4.9	4.9	4.9	4.9	4.9	4.9	4.9	4.9
	Shau Kei Wan	4.9	4.9	4.9	4.9	4.9	4.9	4.9	4.9	4.9	4.9	4.9	4.9	4.9	4.9
	Heng Fa Chuen	4.9	4.9	4.9	4.9	4.9	4.9	4.9	4.9	4.9	4.9	4.9	4.9	4.9	4.9
	Chai Wan	4.9	4.9	4.9	4.9	4.9	4.9	4.9	4.9	4.9	4.9	4.9	4.9	4.9	4.9
т	Tsim Sha Tsui		2.5	2.5	2.5	2.5	2.8	2.8	3.2	3.2	3.2	3.2	3.2	3.2	3.2
T S U E N	Jordan	2.5	2.2	2.5	2.5	2.5	2.5	2.8	2.8	3.2	3.2	3.2	3.2	3.2	3.2
Ũ	Yau Ma Tei	2.5	2.5	الديك إ	2.5	2.5	2.5	2.5	2.8	2.8	3.2	3.2	3.2	3.2	3.2
ที	Mong Kok	2.5	2.5	2.5		2.5	2.5	2.5	2.5	2.8	2.8	3.2	3.2	3.2	3.2
	Prince Edward	2.5	2.5	2.5	2.5		2.5	2.5	2.5	2.5	2.8	2.8	3.2	3.2	3.2
W	Sham Shui Po	2.8	2.5	2.5	2.5	2.5	2.0	2.5	2.5	2.5	2.5	2.8	2.8	3.2	3.2
A N	Cheung Sha Wan	2.8	2.8	2.5	2.5	2.5	2.5		2.5	2.5	2.5	2.5	2.8	2.8	3.2
	Lai Chi Kok	3.2	2.8	2.8	2.5	2.5	2.5	2.5		2.5	2.5	2.5	2.5	2.8	2.8
L N E	Mei Foo	3.2	3.2	2.8	2.8	2.5	2.5	2.5	2.5		2.5	2.5	2.5	2.5	2.8
Ň	Lai King	3.2	3.2	3.2	2.8	2.8	2.5	2.5	2.5	2.5	2.0	2.5	2.5	2.5	2.5
E	Kwai Fong	3.2	3.2	3.2	3.2	2.8	2.8	2.5	2,5	2.5	2.5		2.5	2.5	2.5
	Kwai Hing	3.2	3.2	3.2	3.2	3.2	2.8	2.8	2.5	2.5	2.5	2.5	_,_	2.5	2.5
	Tai Wo Hau	3.2	3.2	3,2	3.2	3.2	3.2	2.8	2.8	2.5	2.5	2.5	2.5	2.0	2.5
	Tsuen Wan	3.2	3.2	3.2	3.2	3.2	3.2	3.2	2.8	2.8	2.5	2.5	2.5	2.5	2.0
				,							_ \_				
¥2*	Shek Kip Mei	2.8	2.5	2.5	2.5	2.5	2.5	2.5	2.5	2.5	2.0	2.8	3.2	3.2	3.2
K W U N	Kowloon Tong	2.8	2.8	2.5	2.5	2.5	2.5	2.5	2.5	2.8	2.8 2.8	3.2	3.2	3.2	3.2
Ü	Lok Fu	3.2	2.8				2.5	2.5							
N				2.8	2.5	2.5			2.8	2.8	3.2	3.2	3.2	3.2	3,2
T	Wong Tai Sin	3.2	3.2	2.8	2.8	2.5	2.5	2.8	2.8	3.2	3.2	3.2	3.2	3.2	3.2
Õ	Diamond Hill	3.2	3.2 3.2	3.2 3.2	2.8	2.8	2.8	2.8	3.2	3.2	3.2	3.2	3.2	3.2	3.2
T O N G	Choi Hung				3.2	2.8	2.8	3.2	3.2	3.2	3.2	3.2	3.2	3.2	3.2
_	Kowloon Bay	3.2	3.2	3.2	3.2	3.2	3.2	3.2	3.2	3.2	3.2	3.2	3.2	3.2	3.2
Ļ	Ngau Tau Kok	3.2	3.2	3.2	3.2	3.2	3.2	3.2	3.2	3.2	3.2	3.2	3.2	3.2	3.2
Ň	Kwun Tong	3.2	3.2	3.2	3.2	3.2	3.2	3.2	3.2	3.2	3.2	3.2	3.2	3.2	3.2
N E	Lam Tin	3.2	3.2	3.2	3.2	3.2	3.2	3.2	3.2	3.2	3.2	3.2	3.2	3.2	3.2

Notes: The corresponding adult fares will be deducted from passengers making journeys listed in the black bordered block between 8.00 a.m.-9.00 a.m. on Mondays to Fridays (expect public holidays).

# SENIOR CITIZEN/CHILD AND STUDENT STORED VALUE FARES— FROM 1 MAY 1995 (Continued)

Kwun	Tong	Line
------	------	------

Kwi	un Tong Line										
Oris	Destination Station	Shek Kip	Kewloon	Lak	Wong Tai	Diamond	Choi	Kowloon	Ngan Tau	Kwan	Lam
3	Station	Mçi	Tong	Fu	Sin	Hill	Hung	Bay	Kok	Tong	Tin
I	SheungWan	4,7	4.7	4.9	4.9	4.9	4.9	4.9	4.9	4.9	4.9
ISLAND	Central	4.7	4.7	4.9	4.9	4.9	4.9	4.9	4.9	4.9	4.9
Ä	Admiralty	4.7	4.7	4.9	4.9	4.9	4.9	4.9	4.9	4.9	4.9
Ñ	Wan Chai	4.7	4.7	4.9	4.9	4.9	4.9	4.9	4.7	4.7	4.7
D	Causeway Bay	4.7	4.7	4.9	4.9	4.9	4.9	4.7	4.7	4.7	4.7
L	Tin Hau	4.7	4.9	4.9	4.9	4.9	4.7	4.7	4.7	4.7	4.7
L N E	Fortress Hill	4.9	4.9	4.9	4.9	4.7	4.7	4.7	3.8	3.8	3.8
Ë	North Point	4.9	4.9	4.9	4.7	4.7	4.7	4.7	3.8	3.8	3.8
_	Quarry Bay	4.9	4.9	4.9	4.7	4.7	4.7	4.7	3.8	3.8	3.8
	Tai Koo	4.9	4.9	·4.9	4.7	4.7	4.7	4.7	3.8	3.8	3.8
	Sai Wan Ho	4,9	4.9	4.9	4.9	4.7	4.7	4.7	3.8	3.8	3.8
	Shau Kei Wan	4.9	4.9	4.9	4.9	4.9	. 4.7	4.7	4.7	4.7	4.7
	Heng Fa Chuen	4.9	4.9	4.9	4.9	4.9	4.9	4.7	4.7	4.7	4.7
	Chai Wan	4.9	4.9	4.9	4.9	4.9	4.9	4.9	4.7	4.7	4.7
T	Tsim Sha Tsui	2.8	2.8	3.2	3.2	3.2	3.2	3.2	3.2	3.2	3.2
Ş	Jordan	2.5	2.8	2.8	3.2	3.2	3.2	3.2	3.2	3.2	3.2
T S U E N	Yau Ma Tei	2.5	2.5	2.8	2.8	3.2	3.2	3.2	3.2	3.2	3.2
Ñ	Mong Kok	2.5	2.5	2.5	2.8	2.8	3.2	3.2	3.2	3.2	3.2
W	Prince Edward	2.5	2.5	2.5	2.5	2.8	2.8	3.2	3.2	3.2	3.2
Ä N	Sham Shui Po	2.5	2.5	2.5	2.5	2.8	2.8	3.2	3.2	3.2	3.2
N	Cheung Sha Wan	2.5	2.5	2.5	2.8	2.8	3.2	3.2	3.2	3.2	3.2
L	Lai Chi Kok	2.5	2.5	2.8	2.8	3.2	3.2	3.2	3.2	3.2	3.2
Ī	Mei Foo	2.5	2.8	2.8	3.2	3.2	3.2	3.2	3.2	3.2	3.2
L N E	Lai King	2.8	2.8	3.2	3.2	3.2	3.2	3.2	3.2	3.2	3.2
_	Kwai Fong	2.8	3.2	3.2	3,2	3.2	3.2	3.2	3.2	3.2	3.2
	Kwai Hing	3.2	3.2	3.2	3.2	3.2	3.2	3.2	3.2	3.2	3.2
	Tai Wo Hau	3.2	3.2	3.2	3.2	<b>-3.2</b>	3.2	3.2	3.2	3.2	3.2
	Tsuen Wan	3.2	3.2	3.2	3.2	3.2	3.2	3.2	3.2	3.2	3.2
K.	Shek Kip Mei		2.5	2.5	2.5	2.5	2.8	2.8	3.2	3.2	3.2
K W	Kowloon Tong	2.5		2.5	2.5	2.5	2.5	2.8	2.8	2.8	3.2
Ü	Lok Fu	2.5	2.5		2.5	2.5	2.5	2,5	2.8	2.8	2.8
	Wong Tai Sin	2.5	2.5	2.5		2.5	2.5	2.5	2.5	2.8	2.8
T O	Diamond Hill	-2.5	2.5	2.5	2.5		2.5	2.5	2.5	2.5	2.8
TONG	Choi Hung	2.8	2.5	2.5	2.5	2.5		2.5	2.5	2.5	2.5
G	Kowloon Bay	2.8	2.8	2.5	2.5	2.5	2,5		2.5	2.5.	2.5
L	Ngau Tau Kok	3.2	2.8	2.8	2.5	2.5	2.5	2.5		2.5	2.5
Ĩ	Kwun Tong	3.2	2.8	2.8	2.8	2.5	2.5	2.5	2.5		2.5
L N E	Lam Tin	3.2	3.2	2.8	2.8	2.8	2.5	2.5	2.5	2.5	

### KOWLOON-CANTON RAILWAY CORPORATION-HEAVY RAIL SERVICES

\*For fares on different lines, please refer to faretable

### Tai Po Market Line

Route-21.3 km

Kowloon to Tai Po: stopping at Mong Kok, Kowloon Tong, Tai Wai, Sha Tin, Fo Tan and University Stations.

Tai Po to Kowloon: stopping at University, Fo Tan, Sha Tin, Tai Wai, Kowloon Tong and Mong Kok Stations.

Timetable

From Kowloon

From Tai Po

Frequency minutes

5.35 a.m. - 12.25 a.m.

5.54 a.m. - 12.22 a.m.

4/6

On racedays, certain trips will be diverted to observe Racecourse Station instead of Fo Tan Station.

Journey time

25 minutes

### Sheung Shui Line

Route-30.2 km.

Kowloon to Sheung Shui: stopping at Mong Kok, Kowloon Tong, Tai Wai, Sha Tin, Fo Tan, University, Tai Po Market, Tai Wo and Fanling Stations.

Sheung Shui to Kowloon: stopping at Fanling, Tai Wo, Tai Po Market, Unversity, Fo Tan, Sha Tin, Tai Wai, Kowloon Tong and Mong Kok Stations.

Timetable

From Kowloon

From Sheung Shui

Frequency minutes

5,35 a.m. - 12,25 a.m.

5.44 a.m. - 12.12 a.m.

4/6

Notes

- (i) On Sundays and Public Holidays, there will be some adjustments to services.
- (ii) On racedays, certain trips will be diverted to observe Racecouse Station instead of Fo Tan Station. Journey time

35 minutes

### Lo Wu Line

Route-34 km

Kowloon to Lo Wu: stopping at Mong Kok, Kowloon Tong, Tai Wai, Sha Tin, Fo Tan, University, Tai Po Market, Tai Wo and Fanling and Sheung Shui Stations.

Lo Wu to Kowloon: stopping at Sheung Shui, Fanling, Tai Wo, Tai Po Market, Unversity, Fo Tan, Sha Tin, Tai Wai, Kowloon Tong and Mong Kok Stations.

Timetable

From Kowloon

From Lo Wu

Frequency minutes

6.08 a.m. - 9.48 p.m.

6.01 a.m. - 12.08 a.m.

6/10

On racedays, certain trips wil be diverted to observe Racecourse Station instead of Fo Tan Station.

Journey time

39 minutes

### Racecourse Service

### \* Remark

Service is available on racedays only.

## Local Travel Faretable (excluding Lo Wu)

Effective May 1, 1995

Ordinary Class Single Journey Ticket Faretable (\$)

Kowloon	1.50	1.50	2.50	2.50	3.00	3.00	3.50	3.50	4.00	4.00
3.00	Mong Kok	1.50	2.50	2.50	2.50	3.00	3.50	3.50	4.00	4.00
3.00	3.00	Kowloon Tong	2.50	2.50	2.50	3.00	3.50	3.50	4.00	4.00
5.00	5.00	5.00	Tai Wai	1.50	1.50	1.50	2.50	2.50	2.50	2.50
6.00	5.00	5.00	3.00	Sha Tin	1.50	1.50	2.50	2.50	2.50	2.50
6.00	5.50	5.50	3.00	3.00	Fo Tan	1.50	2.00	2.00	2.50	2.50
6.00	6.00	6.00	3.50	3.50	3.00	University	1.50	1.50	2.50	2.50
7.00	7.00	7.00	5.00	5.00	4.50	3.50	Tai Po Market	1.50	1.50	1.50
7.00	7.00	7.00	5.00	5.00	4.50	3.50	3.00	Tal Wo	1.50	1.50
8.00	8.00	8.00	5.50	5.50	5.50	5.00	3.50	3.50	Fauling	1.50
8.00	8.00	8.00	5.50	550	5.50	5.00	3.50	3.50	3.00	Sheung Shui

### Lo Wu Travel Faretable

### Effective May 1, 1995

Station			Ordinary	Class Single Fare (\$)
Station			Adult (	Child/Senior Citizen
Kowloon	<b>→</b>	Lo Wu	29.00	14.50
Mong kok	$\rightarrow$	Lo Wu	29.00	14.50
Kowloon Tong	$\rightarrow$	Lo Wu	29.00	14.50
Tai Wai	<b>&gt;</b>	Lo Wu	23.00	11.50
Sha Tin	$\rightarrow$	Lo Wu	23.00	11.50
Fo Tan	$\rightarrow$	Lo Wu	21.50	10.50
University	~ <del>-&gt;</del> }	Lo Wu	21.00	10.50
Tai Po Market	<b>→</b>	Lo Wu	20.00	10.00
Tai Wo	$\rightarrow$	Lo Wu	20.00	10.00
Fanling	<b>→</b>	Lo Wu	17.50	8.50
Sheung Shui	$\rightarrow$	Lo Wu	17.50	8.50

### Sunrise Savings Faretable

The following fares will be deduced for Common Stored Value Ticket users travelling from the New Territories Stations (except Lo Wu) to the urban Kowloon stations before 7.45 a.m.

			Ordi	nary Class Fares (\$)
Station			Adult	Child/Senior Citizen
Tai Wai	<b>→</b>	Urban Kowloon stations	3.90	2.00
Sha Tin	<u>→</u>	Urban Kowloon stations	3.90	2.00
Fo Tan	<b>→</b>	Mong Kok and Kowloon Tong	3.90	2.00
	$\rightarrow$	Kowloon	4.40	2.20
University	$\rightarrow$	Urban Kowloon stations	4.40	2.20
Tai Po Market	<del>-</del> →	Urban Kowloon stations	5.40	2.70
Tai Wo	<b>→</b>	Urban Kowloon stations	5.40	2.70
Fanling	$\rightarrow$	Urban Kowloon stations	6.20	3.10
Sheung Shui	<del></del>	Urban Kowloon stations	3.20	3.10

### Through train between Kowloon and Changping/Guangzhou

Route-91 km/182 km

Kowloon to Changping/Guangzhou: non-stop Changping/Guangzhou to Kowloon: non-stop

### Timetable

From	Arrive	Arrive	Form	From	Arrive
Kowloon	Changping	Guangzhou	Guangzhou	Changping	Kowloon
7.50 a.m.	9.19 a.m.	10.38 a.m.	8.15 a.m.		10.53 a.m.
9.50 a.m.*		11.49 a.m.	10.10 a.m.	11.26 a.m.	12.58 p.m.
12.23 p.m.		3.01 p.m.	4.50 p.m.*		6.49 p.m.
2.22 р.т.		5.00 p.m.	6.15 p.m.		8.53 p.m.

<sup>\*</sup> Semi High Speed Train

# Through train between Kowloon and Fo Shan/Zhaoqing

Route-203 km/290 km

Kowłoon - Fo Shan/Zhaoqing: non-stop

Fo Shan/Zhaoqing: non-stop

Timetable

From	Arrive	Arrive	Form	From	Arrive
Kowloon	Foshan	Zhaoqing	Zhaoqing	Foshan	Kowloon
8.35 a.m.	11.52 a.m.	1.33 p.m.	2.50 p.m.	4.31 p.m.	7.48 p.m.

### Fares for Through Train (single journey)

	;		gh Speed th Train	Standard Through Train		
		First class	Standard class	Normal fare	Peak season	
Kowlcon← →Changping	Adult			\$128.00		
	Child	····		\$64.00	:	
Kowloon←→Guangzhou	Adult	\$250.00	\$220.00	\$200.00	\$240.00	
· · · ·	Child	\$125.00	\$110.00	\$100.00	\$120.00	
Kowloon←→Foshan	Adult			\$225.00		
	Child	• • •		\$112.50		
Kowloon← →Zhaoqing	Adult			\$290.00		
	Child			\$145.00		

### KOWLOON-CANTON RAILWAY CORPORATION— HEAVY RAIL FEEDER SERVICES

### KCR Feeder Service Route No. K11

Route

City One Sha Tin to Lok Shun Path: (via Fo Tan Station), Po Shing Street, Siu Lek Yuen Road, Tai Chung Kiu Road, Fo Tan Road and Lok King Street.

Jubilee Garden to City One Sha Tin: via Lok King Street, Fo Tan Road, Tai Chung Kiu Road, Siu Lek Yuen Road, Ngan Shing street and Pak Tak Street.

Timetable

From City One Sha Tin From Jubilee Garden Frequency minutes

Mondays to Saturdays only

7.00 a.m. ~ 8.00 p.m. 7.15 a.m. ~ 8.03 p.m. 7/15

No service on Sundays and Public Holidays.

### KCR Feeder Service Route No. K12

Route

Tai Po Eightland Garden to Tai Po KCR Station: via On Chee Road, Ting Kok Road, Tai Po Tai Wo Road, Nam Wan Road and Tat Wan Road.

Tai Po KCR Station to Tai Po Eightland Garden: via Tat Wan Road, Nam Wan Road, Tai Po Tai Wo Road, On Cheung Road and On Chee Road.

Timetable

From Eightland Garden From Tai Po KCR Station Frequency minutes

Mondays to Saturdays only

7.00 a.m. – 9.05 p.m. 7.13 a.m. – 9.08 p.m. 5/10

No service on Sundays and Public Holidays.

### KCR Feeder Service Route No. K14

Route

Tai Po Centre to Tai Po KCR Station: via Tai Po Tai Wo Road, Nam Wan Road and Tat Wan Road.

N.B.: K14 buses operate in one direction only and do not pick up any passenger on journeys from Tai Po KCR Station to Tai Po Centre.

Timetable

From Tai Po Centre Frequency minutes

Mondays to Saturdays only

7.00 a.m. – 10.00 a.m.

No service on Sundays and Public Holidays.

### KCR Feeder Service Route No. K15

### Route

Mong Kok KCR Station to China Hong Kong City: via Luen Wan Street, Sai Yee Street, Argyle Street, Ferry Street and Canton Road.

China Hong Kong City to Mong Kok KCR Station: via Canton Road, Ferry Street, Jordan Road, Gascoigne Road, Wylie Road, Yim Po Fong Street and Luen Wan Street.

### Timatahla

From Mong Kok KCR Station	From China Hong Kong City	Frequency minutes
,	Daily	minutes
7.00 a.m 7.40 p.m.	7.20 a.m. – 8.00 p.m.	20

### KCR Feeder Service Route No. K16

### Route

KCR Kowloon Station to Tsim Sha Tsui: via Kowloon Station podium, Cheong Wan Road, Chatham Road South, Salisbury Road, Nathan Road and Middle Road.

Tsim Sha Tsui to KCR Kowloon Station: via Middle Road, Kowloon Park Drive, Salisbury Road, Chatham Road South, Cheong Wan Road and Kowloon Station podium.

### Timetable

From KCR Kowloon Station	From Tsim Sha Tsuî	Frequency minutes
	Mondays to Saturdays only	1111111111
7.00 a.m 10.00 a.m.	7.15 a.m 10.00 a.m. 4.15 p.m 8.00 p.m.	7/8 8/10
4.00 p.m. — 8.00 p.m.	4.15 p.m 6.00 p.m.	8/10

No service on Sundays and Public Holidays.

### KCR Feeder Service Route No. K17

### Route

Fu Shin to Tai Po KCR Station: via On Po Road, Nam Wan Road and Tat Wan Road. Tai Po KCR Station to Fu Shin: via Tat Wan Road. Nam Wan Road and On Po Road.

7	ĭm	et	al	)į	ć

Timetable From Fu Shin	From Tai Po KCR Station	Frequency minutes
	Mondays to Saturdays only	niinaicu
6.00 a.m 12.48 a.m.	6.10 a.m 1.00 a.m.	4/12

No service on Sundays and Public Holidays.

### KCR Feeder Service Route No. K18

### Route

Kwong Fuk to Tai Po KCR Station: via Estate Road L4, L5, Nam Wan Road and Tat Wan Road. Tai Po KCR Station to Kwong Fuk: via Tat Wan Road, Nam Wan Road, Tai Po Road Yuen Chau Tsai, Kwong Wang Street and Estate Road L4.

Timetable

From Kwong Fuk	From Tai Po KCR Station	Frequency
	Mondays to Saturdays only	minutes
6.00 a.m 12.48 a.m.	6.10 a.m. – 1.00 a.m.	5/12

No service on Sundays and Public Holidays.

Frequence

### KOWLOON-CANTON RAILWAY CORPORATION— LIGHT RAIL TRANSIT SERVICES

### Light Rail Transit Route No. 505

### Route-5.89 km

Sam Shing Terminus to Siu Hong: Stopping at Siu Lun, On Ting, Town Centre, San Fat, Kin On, Shan King (South), Shan King (North), Shek Pai, San Wai, Leung King, Tin King, Kin Sang, Ching Chung, Kei Lun Stations.

Siu Hong to Sam Shing Terminus: Stopping at Ching Chung, Kin Sang, Tin King, Leung King, San Wai, Shek Pai, Ming Kum, Kin On, San Fat, Town Centre, On Ting Siu Lun Stations.

### Timetable

From Sam Shing	From Siu Hong	Frequnecy minutes
	Mondays to Saturdays	
5.35 a.m. – 12.30 a.m.	5.30 a.m 12.22 a.m.	6/13
	Sundays and Public Holidays	
5.35 a.m 12.30 a.m.	5.30 a.m. – 12.22 a.m.	7/13
Journey time		
24 minutes (peak)		

### Light Rail Transit Route No. 506

### Route-5.0 km

20 minutes (off peak)

Yau Oi to Ferry Pier: Stopping at On Ting, Town Centre, San Fat, Kin On, Technical Institute, Tsing Shan Tsuen, San Shek Wan, LRT Depot, Butterfly, Melody Garden Stations.

Ferry Pier to Yau Oi: Stopping at Melody Garden, Butterfly, LRT Depot, San Shek Wan, Tsing Shan Tsuen. Technical Institute. Kin On. San Fat, Town Centre Stations.

Timet	able	
Even	Van	Ω÷

Tront Ida Or	110111 10119 1101	minutes
5.38 a.m 12.21 a.m.	5.32 a.m. — 12.28 a.m.	8/12

From Form Pior

### Journey time

17 minutes (peak)

15 minutes (off peak)

### Light Rail Transit Route No. 507

### Route-6.58 km

Ferry Pier Terminus to Tin King: Stopping at Siu Hei, Tuen Mun Swimming Pool, Goodview Garden, Siu Lun, On Ting, Town Centre, San Fat, Ho Tin, Choy Yee Bridge, Ngan Wai, Tai Hing (South), Tai Hing (North), San Wai, Leung King Stations.

Tin King to Ferry Pier Terminus: Stopping at Leung King, San Wai, Tai Hing (North), Tai Hing (South), Ngan Wai, Choy Yee Bridge, Ho Tin, San Fat, Town Centre, On Ting, Siu Lun, Goodview Garden, Tuen Mun Swimming Pool, Siu Hei Stations.

Timetable From Ferry Pier	From Tin King	Frequnecy minutes
5.30 a.m. – 12.26 a.m.	5.37 a.m. – 12.21 a.m.	6/13

Journey time 24 minutes (peak) 22 minutes (off peak)

# Light Rail Transit Route No. 610

#### Route-14.04 km

Ferry Pier Terminus to Yuen Long Terminus: Stopping at Melody Garden, Butterfly, LRT Depot, San Shek Wan, Tsing Shan Tsuen, Technical Institute, Ming Kum, Shek Pai, Tai Hing (North), Tai Hing (South), Ngan Wai, Affluence, Tuen Mun Hospital, Siu Hong, Lam Tei, Nai Wai, Chung Uk Tsuen, Hung Shui Kiu, Tong Fong, Ping Shan, Shui Pin Wai, Fung Nin Road, Hong Lok Road, Tai Tong Road Stations.

Yuen Long Terminus to Ferry Pier Terminus: Stopping at Tai Tong Road, Hong Lok Road, Fung Nin Road, Shui Pin Wai, Ping Shan, Tong Fong, Hung Shui Kiu, Chung Uk Tsuen, Nai Wai, Lam Tei, Siu Hong, Tuen Mun Hospital, Affluence, Ngan Wai, Tai Hing (South), Tai Hing (North), Shek Pai, Ming Kum, Technical Institute, Tsing Shan Tsuen, San Shek Wan, LRT Depot, Butterfly, Melody Garden Stations.

## Timetable

From Ferry Pier	From Yuen Long Terminus	Frequnecy minutes
	Mondays to Saturdays	
5.35 a.m. – 12.21 a.m.	5.42 a.m 12.25 a.m.	6/14
Sundays and Public Holidays		
5.35 a.m. – 12.21 a.m.	5.42 a.m. – 12.25 a.m.	8/14

Journey time

41 minutes (peak)

35 minutes (off peak)

# Light Rail Transit Route No. 614

#### Route-13.23 km

Ferry Pier Terminus to Yuen Long Terminus: Stopping at Siu Hei, Tuen Mun Swimming Pool, Goodview Garden, Siu Lun, On Ting, Town Centre, Pui To, Hoh Fuk Tong, San Hui, Prime View, Fung Tei, Siu Hong, Lam Tei, Nai Wai, Chung Uk Tsuen, Hung Shui Kiu, Tong Fong, Ping Shan, Shui Pin Wai, Fung Nin Road, Hong Lok Road, Tai Tong Road Stations.

Yuen Long Terminus to Ferry Pier Terminus: Stopping at Tai Tong Road, Hong Lok Road, Fung Nin Road, Shui Pin Wai, Ping Shan, Tong Fong, Hung Shui Kiu, Chung Uk Tsuen, Nai Wai, Lam Tei, Siu Hong, Fung Tei, Prime View, San Hui, Hoh Fuk Tong, Pui To, Town Centre, On Ting, Siu Lun, Goodview Garden, Tuen Mun Swimming Pool, Siu Hei Stations.

Timetable From Ferry Pier	From Yuen Long Terminus	Frequnecy
	Mondays to Saturdays	minutes
5.39 a.m 12.23 a.m.	5.34 a.m 12.30 a.m.	5/14
	Sundays and Public Holidays	
5.39 a.m 12.23 a.m.	5.34 a.m 12.30 a.m.	7/14

## Journey time

40 minutes (peak)

35 minutes (off peak)

# Light Rail Transit Route No. 615

Route-14.22 km

Ferry Pier Terminus to Yuen Long Terminus: Stopping at Melody Garden, Butterfly, LRT Depot, San Shek Wan, Tsing Shan Tsuen, Technical Institute, Ming Kum, Shek Pai, San Wai, Leung King, Tin King, Kin Sang, Ching Chung, Siu Hong, Lam Tei, Nai Wai, Chung Uk Tsuen, Hung Shui Kiu, Tong Fong, Ping Shan, Shui Pin Wai, Fung Nin Road, Hong Lok Road, Tai Tong Road Stations.

Yuen Long Terminus to Ferry Pier Terminus: Stopping at Tai Tong Road, Hong Lok Road, Fung Nin Road, Shui Pin Wai, Ping Shan, Tong Fong, Hung Shui Kiu, Chung Uk Tsuen, Nai Wai, Lam Tei, Siu Hong, Kei Lun, Ching Chung, Kin Sang, Tin King, Leung King, San Wai, Shek Pai, Ming Kum, Technical Institute, Tsing Shan Tsuen, San Shek Wan, LRT Depot, Butterfly, Melody Garden Stations.

#### Timetable

From Ferry Pier	From Yuen Long Terminus	Frequnecy minutes
	Mondays to Saturdays	midus
5.40 a.m 12.20 a.m.	5.44 a.m. – 12.20 a.m.	8/13
	Sundays and Public Holidays	
5.40 a.m. – 12.20 a.m.	5.44 a.m 12.20 a.m.	11/13

Journey time

42 minutes (peak)

36 minutes (off peak)

# Light Rail Transit Route No. 720

## Route-10.97 km

Yau Oi to Tin Shui Wai: Stopping at On Ting, Town Centre, San Fat, Ho Tin, Choy Yee Bridge, Affluence, Tuen Mun Hospital, Siu Hong, Lam Tei, Nai Wai, Chung Uk Tsuen, Hung Shui Kiu, Hang Mei Tsuen, Tin Yiu, Locwood, Tin Shui, Chestwood, Tin Shui Wai Terminus.

Tin Shui Wai to Yau Oi: Stopping at Tin Shui Wai Terminus, Chestwood, Tin Shui, Locwood, Tin Yiu, Hang Mei Tsuen, Hung Shui Kiu, Chung Uk Tsuen, Nai Wai, Lam Tei, Siu Hong, Tuen Mun Hospital, Affluence, Choy Yee Bridge, Ho Tin, San Fat, Town Centre, On Ting, Yau Oi.

Timetable From Yau Oi	From Tin Shui Wai Terminus	Frequnecy minutes
	Mondays to Saturdays	<b></b>
5.33 a.m. – 12.27 a.m.	5.39 a.m 12.08 a.m.	6/12
	Sundays and Public Holidays	
5.33 a.m. – 12.27 a.m.	5.39 a.m 12.08 a.m.	8/12
r		

## Journey time

31 minutes (peak)

27 minutes (off peak)

# Light Rail Transit Route No. 721

## Route--6.75 km

Tin Shui Wai Terminus to Yuen Long Terminus: Stopping at Tin Shui Wai Terminus, Chestwood, Locwood, Tin Yiu, Hang Mei Tsuen, Ping Shan, Shui Pin Wai, Fung Nin Road, Hong Lok Road, Tai Tong Road Station.

Yuen Long Terminus to Tin Shui Wai Terminus: Stopping at Tai Tong Road, Hong Lok Road, Fung Nin Road, Shui Pin Wai, Pin Shan, Tong Fong, Hang Mei Tsuen, Tin Yiu, Locwood, Chestwood, Tin Shui Wai Terminus.

Timetable From Tin Shui Wai Terminus	From Yuen Long Terminus	Frequnecy minutes
	Mondays to Saturdays	mmowy
5,42 a.m. – 12.08 a.m.	5.47 a.m 12.14 a.m.	6/13
	Sundays and Public Holidays	
5.42 a.m. – 12.08 a.m.	5.47 a.m. – 12.14 a.m.	7/13

# Journey time

22 minutes (peak)

17 minutes (off peak)

# Faretable

	Single	e journey		7	o fare zone		
1	tick	et fare	1	2	3	4	5
П		Audit	\$3.2	\$3.2	\$3.8	\$4.7	\$4.7
	1	Child	\$1.6	\$1.6	\$1.9	\$2,4	\$2,4
		Audlt	\$3.2	\$3.2	\$3.2	\$3.8	\$4.7
zone	2	Child	\$1.6	\$1.6	\$1.6	\$1.9	\$2.4
fare z		Audlt	\$3.8	\$3.2	\$3.2	\$3.2	\$3.8
	3	Child	\$1.9	\$1.6	\$1.6	\$1.6	\$1.9
From		Audlt	\$4.7	\$3.8	\$3.2	\$3.2	\$3.2
-	4	Child	\$2.4	\$1.9	\$1.6	\$1.6	\$1.6
		Audlt	\$4.7	\$4.7	\$3.8	\$3.2	\$3.2
	5	Child	\$2.4	\$2.4	\$1.9	\$1.6	\$1.6

Monthly Pass fare	Tuen Mun Pass (Zones 1–3)	Central Pass (Zones 2-4)	Yuen Long Pass (Zones 3-5)	All Zone Pass (Zones 1-5)
Adult Monthly Pass	\$162	\$162	\$162	\$235
Student Season Pass (3 month basis)	\$370	\$370	\$370	\$540
Child Monthly Pass				\$85
Senior Citizen Monthly Pass	_			\$85
Weekly Pass (1 week basis)				
Adult	\$45	\$45	\$45	\$60
Child/Senior Citizen	-	_	_	\$25
Student	\$45	\$45	\$45	\$60
Weekly Pass (4 week basis)		<del>- "</del>		
Adult	\$155	\$155	\$155	\$225
Child/Senior Citizen	[	****	_	\$80
Student	\$145	\$145	\$145	\$210

- \* Student Season Pass for full-time Students aged 12-15 is available on a three monthly basis.
- \* Child Monthly Pass is an all-zone pass for users under the age of twelve years.
- \* Senior Citizen Monthly Pass is an all-zone pass for users over the age of sixty-five years.
- \* The three-zone Adult Monthly and Student Season Passes, (the Tuen Mun Pass, Central Pass or Yuen Long Pass), can be used as All-Zone Passes on Sundays and Public Holidays.

## Note:

Zone I stations: Ferry Pier Terminus, Melody Garden, Butterfly, LRT Depot, San Shek Wan,

Siu Hei, Tuen Mun Swimming Pool, Goodview Garden, Siu Lun, Sam Shing

Terminus.

Zone 2 stations: Tsing Shan Tsuen, Technical Institute, Shan King (South), Shan King (North), Ming Kum, Shek Pai, Tai Hing (North), Tai Hing (South), Ngan Wai,

Ming Kum, Shek Pai, Tai Hing (North), Tai Hing (South), Ngan Wai, Affluence, Choy Yee Bridge, Ho Tin, Kin On, San Fat, Town Centre, On Ting,

Yau Oi, Pui To, Hoh Fuk Tong, San Hui, Prime View.

Zone 3 stations: San Wai, Leung King, Tin King, Kin Sang, Ching Chung, Kei Lun, Tuen Mun

Hospital, Siu Hong, Fung Tei, Lam Tei, Nai Wai, Chung Uk Tsuen.

Zone 4 stations: Hung Shui Kiu, Tong Fong, Ping Shan, Hang Mei Tsuen, Tin Yiu, Locwood, Tin Shui. Chestwood, Tin Shui Wai Terminus.

Zone 5 stations: Shui Pin Wai, Fung Nin Road, Hong Lok Road, Tai Tong Road, Yuen Long

Terminus.

# KOWLOON-CANTON RAILWAY CORPORATION— LIGHT RAIL TRANSIT BUS SERVICES

# Light Rail Transit Feeder Bus Route No. 520

## Route-7.7 km

Tuen Mun Ferry Pier to Lung Kwu Tan: via Wu Chui Road, Wu King Road, Wu Shan Road, Lung Mun Road and Lung Kwu Tan Road.

Lung Kwu Tan to Tuen Mun Ferry Pier: via Lung Kwu Tan Road, Lung Mun Road and Wu Chui Road.

Timetable

Daily

From Tuen Mun Pier

From Lung Kwu Tan

Frequency minutes

6.00 a.m. - 10.00 p.m.

6.00 a.m. - 10.20 p.m.

20

Faretable

\$3.20 per single journey

Journey time

17 minutes

# Light Rail Transit Feeder Bus Route No. 521

## Route-9.5 km

Tseng Choi Street to Tai Lam: via Tseng Choi Street, Castle Peak Road, Tuen Mun Heung Sze Wui Road, Tuen Mun Town Centre Bus Terminus, Tuen Mun Heung Sze Wui Road, Tuen Hing Road and Castle Peak Road.

Tai Lam to Tseng Choi Street: via Castle Peak Road, Sam Shing Street, Castle Peak Road, Tuen Hing Road, Tuen Mun Heung Sze Wui Road, Castle Peak Road and Tseng Choi Street.

Timetable

Daily

From Tseng Choi Street

From Tai Lam

Frequency minutes

6.00 a.m. - 11,24 p.m.

6.00 a.m. - 11.30 p.m.

12

Faretable

\$3.20 per single journey

Journey time

35 minutes

## Light Rail Transit Feeder Bus Route No. 655

#### Route-7.7 km

Yuen Loug (East) to Lau Fau Shau: via Long Yat Road, Castle Peak Road, Ping Ha Road, Lau Fau Shan Road and Deep Bay Road.

Lau Fau Shan to Yuen Long (East): via Deep Bay Road, Lau Fau Shan Road, Ping Ha Road, Castle Peak Road and Long Yat Road.

Timetable

From Yuen Long (East)

Daily

From Lau Fau Shan

Frequency minutes

6.00 a.m. - 11.00 p.m.

6.00 a.m. - 11.00 p.m.

15

Faretable

\$2.70 per single journey

Journey time

25 minutes

# Light Rail Transit Feeder Bus Route No. 656

Route-8.8 km

Tai Tong to Industrial Estate: via Kiu Hing Road, Tai Tong Road, Kau Yuk Road, Tai Yuk Road, Ma Miu Road, Wang Tat Road, Fung Chi Road, Long Ping Road, Fuk Hi Street, Wang Lok Street. Wang Fu Street and Wang Lee Street.

\* Route during off-peak hours (from 9.04 a.m. to 4.30 p.m. and 7.12 p.m. to 10.30 p.m.): via Kiu Hing Road, Tai Tong Road, Kau Yuk Road, Tai Yuk Road, Ma Miu Road, Wang Tat Road, Fung Chi Road, Long Ping Road, Fuk Hi Street, Fuk Yan Street, Fuk Wang Street and Wang Lee Street.

Industrial Estate to Tai Tong: via Fuk Wang Street, Wang Lee Street, Wang Fu Street, Wang Lok Street, Fuk Hi Street, Long Ping Road, Long Ping Bus Terminus, Long Ping Road, Fung Chi Road, Ping Wui Road, Yuen Long On Ling Road, Ma Miu Road, Tai Yuk Road, Kau Yuk Road, Tai Tong Road and Kiu Hing Road.

\* Route during off-peak hours (from 9.00 a.m. to 4.30 p.m. and 7.06 p.m. to 10.40 p.m.): via Fuk Wang Street, Fuk Yan Street, Fuk Hi Street, Long Ping Road, Long Ping Bus Terminus, Fung Chi Road, Ping Wui Street, Yuen Long On Ling Road, Ma Miu Road, Tai Yuk Road, Kau Yuk Road, Tai Tong Road and Kiu Hing Road.

Timetable

Daily

From Tai Tong

From Industrial Estate

Frequency minutes

6.24 a.m. - 10.30 p.m.

6.54 a.m. – 10.40 p.m.

14/20

Faretable

\$2.70 per single journey

Journey time

26 minutes

# Light Rail Transit Feeder Bus Route No. 657

Route-4.8 km

Hung Shui Kiu to Ha Tsueu (circular): via Hung Tin Road, Ping Ha Road, Tin Ha Road, Castle Peak Road and Hung Tin Road.

Timetable

Daily

From Hung Shui Kiu

Frequency minutes

6.00 a.m. - 11.30 p.m.

10/15

Faretable \$2.70 per single journey Journey time 15 minutes

# Light Rail Transit Feeder Bus Route No. 670

## Route-24 km

Long Ping Estate to Yuen Long (Fook Hong Street): via Long Ping Road, Fuk Hi Street, Wang Lok Street, Ma Wang Road, Ping Wui Street, Yuen Long On Ning Road, Sau Fu Street, Tung Lok Street and Fook Tak Street.

Yuen Long (Fook Hong Street) to Long Ping Estate: via Sau Fu Street, Yuen Long On Ning Road, Ma Miu Road, Wang Tat Road, Wang Lok Street, Fuk Hi Street and Long Ping Road.

Timetable	Mondays to Saturdays	
	monauys to Dutar unys	
From Long Ping	From Yuen Long	Frequency minutes
6.00 a.m. – 11.12 p.m.	6.15 a.m. – 11.02 p.m.	7/10
	Sundays and Public Holidays	
From Long Ping	From Yuen Long	Frequency minutes
6.00 a.m. – 11.10 p.m.	6.15 a,m. – 11.00 p.m.	7/10

Faretable

\$3,00 per single journey

Journey time

12 minutes

## Light Rail Transit Auxilliary Bus Route No. A51

## Route-5.9 km

Tuen Mun Ferry Pier to Tap Shek Kok: via Wu Chui Road, Wu King Road, Wu Shan Road, Lung Mun Road and Lung Fai Street.

Tap Shek Kok to Tuen Mun Ferry Pier: via Lung Fai Street, Lung Mun Road, Mong Fat Street, Pillar Point Bus Terminus, Mong Fat Street, Lung Mun Road, Wu Shan Road, Wu King Road and Wu Chui Road.

Timelable	Timetable	9
-----------	-----------	---

## Mondays to Saturdays

From Tuen Mun Ferry Pier	From Tap Shek Kok	Frequency minutes
6.30 a.m 9.00 a.m.	6.45 a.m 9.15 a.m.	15
4.30 p.m 7.00 p.m.	4.45 p.m 7.15 p.m.	15

No services on Sundays and Public Holidays

## Faretable

\$3.20 per single journey

Journey time

15 minutes

# Light Rail Transit Auxiliary Bus Route No. A59

#### Route-6.5 km

Leung King to Castle Peak Bay: via Tin King Road, Ming Kum Road, Shek Pai Tau Road, Tsing Yeung Circuit, Kin Fat Street, Kin Wing Street, Tsun Wen Road, Pui To Road, Ho Pong Street, Yan Ching Street, Tuen Mun Heung Sze Wui Road, Tuen Hing Road and Castle Peak Road.

Castle Peak Bay to Leung King: via Castle Peak Road, Sam Shing Street, Castle Peak Road, Tuen Hing Road, Tuen Mun Heung Sze Wui Road, Ho Pong Street, Yan Ching Street, Tuen Mun Heung Sze Wui Road, Pui To Road, Tsun Wen Road, Kin Wing Street, Kin Fat Street, Tsing Yeung Circuti, Shek Pai Tau Road, Wong Yin Street, Shek Pai Tau Road, Ming Kum Road and Tin King Road.

## Timetable

	Daily	
From Tuen Castle Peak Bay	From Leung King	Frequency minutes
6.00 a.m 8.05 p.m.	6.10 a.m 8.00 p.m.	15

Faretable

\$3.20 per single journey

Journey time
30 minutes

# Light Rail Transit Auxiliary Bus Route No. A71

#### Route-12 km

Tin Shui Estate to Yuen Long (circular): via Tin Shui Road, Tin Wu Road, Tin Yiu Road, Tin Fuk Road, Long Tin Road, Long Ping Road, Long Ping Bus Terminus, Long Ping Road, Fung Chi Road, Ping Wui Road, Yuen Long On Ning Road, Ma Miu Road, Castle Peak Road (Yuen Long), Yuen Long On Lok Road, Wang Lok Street, Fuk Hi Street, Long Ping Road, Long Ping Bus Terminus, Long Ping Road, Long Tin Road, Tin Fuk Road, Tin Yiu Road, Tin Wu Road and Tin Shui Road.

## Timetable

	Mondays to Saturdays
From Tin Shui Estate	Frequency minutes
6.00 a.m 9.00 a.m. 3.30 p.m 7.30 p.m.	10 10

No service on Sundays and Public Holidays.

Faretable

\$3.20 per single journey

Journey time

33 minutes

## KCRC Express Bus Route No. K1X

#### Route-15 km

Long Ping Estate (Yuen Long) to Tuen Mun Ferry Pier: via estate access road to Long Ping Estate, Long Ping Road, Shui Pin Wai Interchange, Long Tin Road, Tong Yan San Tsuen Interchange, Yuen Long Highway, Lam Tei Interchange, Tsing Lun Road, Tsun Wen Road, Ming Kum Road, Tin King Road, Ming Kum Road, Tsing Wun Road, Lung Mun Road and Wu Chui Road.

Tuen Mun Ferry Pier to Long Ping Estate (Yuen Long): via Wu Tsui Road, Lung Mun Road, Tsing Wun Road, Ming Kum Raod, Tin King Road, Ming Kum Road, Tsun Wen Road, Tsing Lun Road. Lam Tei Interchange, Yuen Long Highway, Tong Yan San Tsuen Interchange, Long Tin Road, Shui Pin Wai Interchange, Long Ping Road and estate access road to Long Ping Estate.

Timetalble	ble
------------	-----

	Mondays to Saturdays	
From Long Ping Estate	From Tuen Mun Ferry Pier	Frequency minutes
6.30 a.m. – 8.00 p.m.	6.45 a.m. – 8.00 p.m.	5/18
	Sundays and Public Holidays	
From Long Ping Estate	From Tuen Mun Ferry Pier	Frequency minutes
6.30 a.m. – 8.00 p.m.	6.45 a.m. + 8.00 p.m.	15
Faretable		
Long Ping	Tuen Mun Ferry Pier	
\$5.0 Siu Hong	\$3.9 Siu Hong	

Journey time 28 minutes

\$3.9

\* Fare Paid on boarding

Tuen Mun Ferry Pier

\$5.0

## KCRC Express Bus Route No. K2X

\$5.0

\$5.0

\* Fare paid on alighting

Long Ping

## Route-15 km

Tin Shui Estate to Tuen Mun Ferry Pier: via Tin Shui Road, Tin Wu Road, Tin Yiu Road, Tin Fuk Road, Long Tin Road, Tong Yan San Tsuen Interchange, Yuen Long Highway, Castle Peak Road (San Hui), Tuen Mun Road, Tuen Fat Road, Tuen Mun Road, Wong Chu Road, Hoi Wong Road, Wu King Road and Wu Chui Road.

Tuen Mun Ferrry Pier to Tin Shul Estate: via Wu Chui Road, Wu King Road, Hoi Wong Road, Wong Chu Road, Tuen Mun Road, Tuen Hi Road, Tuen Mun Road, Castle Peak Road (San Hui), Lam Tei Interchange, Yuen Long Highway, Tong Yan San Tsuen Interchange, Long Tin Road, Tin Fuk Road, Tin Yiu Road, Tin Wu Road and Tin Shui Road.

Timetable

30 minutes

	Mondays to Saturdays	
From Tin Shui Estate	From Tuen Mun Ferry Pier	Frequency minutes
6.30 a.m. – 8.00 p.m.	6.40 a.m. – 8.00 p.m.	10/15

No service on Sundays and Public Holidays

Faretable Tin Shui \$5.00 Tuen Mun San Hui \$5.00 \$3.90 Tuen Mun Ferry Pier Journey time

# (i) Citybus Hong Kong Local Routes

## CITY BUS LIMITED

## Mid-levels Route No. 1

Route-5.9 km

Central (Rumsey Street) to Happy Valley (Upper): via Pier Road, Gilman Street, Connaught Road Central, Harcourt Road, Cotton Tree Drive slip road, Queensway, Hennessy Road, Fleming Road, Wan Chai Road, Morrison Hill Road, Sports Road, Wong Nai Chung Road, Sing Woo Road, Blue Pool Road, Green Lane and Broom Road.

Happy Valley (Upper) to Central (Rumsey Street): via Blue Pool Road, Sing Woo Road, King Kwong Street, Shan Kwong Road, Wong Nai Chung Road, Morrison Hill Road, Wan Chai Road, Fleming Road, Hennessy Road, Queensway, Des Voeux Road Central, Wing Wo Street, Connaught Road Central and Rumsey Street.

#### Timetable

From Central (Rumsey Street)	From Happy Valley (Upper)	Frequency minutes
	Mondays to Saturdays	
6.30 a.m 11.30 p.m.	7.00 a.m. – 11.00 p.m.	12/20
	Sundays and Public Holidays	
6.30 a.m 11.30 p.m.	7.00 a.m 11.00 p.m.	15/20

#### Faretable

Air-conditioned

Outward	Inward
Central (Rumsey Street)	Happy Valley (Upper)
\$2.90 Wong Nai Chung Road	\$2.90 King Kwong Street
\$4.40 \$2.90 Happy Valley (Upper)	\$4.40 \$2.90 Central (Rumsey Street)

Journey time 24 minutes

#### Recreation Route No. 1M

Route-3.6 km

Admiralty MTR Station (East) to Happy Valley Race Course: via Drake Street, Tamar Street, Queensway, Arsenal Street, flyover, Gloucester Road, Canal Road flyover, Canal Road Bast, Leighton Road and Wong Nai Chung Road.

Happy Valley Race Course to Admiralty MTR Station (East): via Morrison Hill Road, Canal Road flyover, Gloucester Road, Harcourt Road and Rodney Street.

Timetable

Operated on the occasion of Race Days at Happy Valley only From Admiralty MTR Station (East)

Frequency minutes

Service will commence two hours before the first race until approximately 10 minutes before the first race.

From Happy Valley

Buses will stand-by at the Race Course from the fourth race until approximately one hour after the last race and depart from the Race Course when fully loaded.

15

Service may be cancelled at short notice

Frequency may be adjusted to suit traffic requirements.

Faretable

Air-conditioned: \$6.50 per single journey

Journey time 20 minutes

## Urban Route No. 5

## Route--7.2 km

Causeway Bay (Whitfield Road) to Sai Ying Poon: via Whitfield Road, Hing Fat Street, Gordon Road, Electric Road, Yacht Street, Ngan Mok Street, Lau Li Street, King's Road, Tung Lo Wan Road, Moreton Terrace, Causeway Road, Leighton Road, Wong Nai Chung Road, Sing Woo Road, King Kwong Street, Shan Kwong Road, Wong Nai Chung Road, Queen's Road East, Queensway, Des Voeux Road Central, Queen Victoria Street, Queen's Road Central, Queen's Road West and Centre Street.

Sai Ying Poon to Causeway Bay (Whitfield Road): via Centre Street, Des Voeux Road West, Connaught Road West, Connaught Road Central, Cleverly Street, Des Voeux Road Central, Chater Road, Murray Road, Queensway, Queen's Road East, Morrison Hill Road, Leighton Road, Pennington Street, Yee Wo Street, Causeway Road, Hing Fat Street, Gordon Road, Electric Road and Whitfield Road.

#### Timetable

From Causeway Bay (Whitfield Road) From Sai Ying Poon Frequency minutes

Mondays to Fridays

6.07 a.m. - 7.00 p.m. 6.45 a.m. - 7.41 p.m.

8/10

Saturdays

(No service on Sundays and Public Holidays)

6.07 a.m. - 7.00 p.m.

6.45 a.m. - 7.45 p.m.

8/10

Faretable

Air-conditioned: \$2.90 per single journey Non-air-conditioned: \$2.40 per single journey

Journey time 48 minutes

#### Urban Route No. 5A

#### Route--10.4 km

Happy Valley (Lower) to Kennedy Town: via Sing Woo Road, King Kwong Street, Shan Kwong Road, Wong Nai Chung Road, Queen's Road East, Queensway, Des Voeux Road Central, Hillier Street, Connaught Road Central, Connaught Road West, Des Voeux Road West, Queen's Road West, Belcher's Street and Victoria Road.

Kennedy Town to Happy Valley (Lower): via Victoria Road, Belcher's Street, Queen's Road West, Hill Road, Des Voeux Road West, Connaught Road West, Connaught Road Central, Cleverly Street, Des Voeux Road Central, Chater Road, Murray Road, Queensway, Queen's Road East, Morrison Hill Road, Leighton Road and Wong Nai Chung Road.

Timetable

From Happy Valley (Lower)

From Kennedy Town

Frequency minutes

Mondays to Saturdays only
(No service on Sundays and Public Holidays)

6.20 a.m. - 6.45 p.m.

6.59 a.m. - 7.00 p.m.

12/15

## Faretable

Air-conditioned: \$2.90 per single journey Non-air-conditioned: \$2.40 per single journey

Journey time 48 minutes

## Urban Route No. 5B

## Route-19.5 km

Felix Villas to Causeway Bay (Circular): via Victoria Road, Belcher's Street, Queen's Road West, Hill Road, Des Voeux Road West, Connaught Road West, Connaught Road Central, Cleverly Street, Des Voeux Road Central, Chater Road, Murray Road, Queensway, Hennessy Road, Yee Wo Street, Causeway Road, Tung Lo Wan Road, Eastern Hospital Road, Caroline Hill Road, Leighton Road, Pennington Street, Yee Wo Street, Hennessy Road, Queensway, Des Voeux Road Central, Hillier Street, Connaught Road Central, Connaught Road West, Des Voeux Road West, Oueen's Road West, Belcher's Street and Victoria Road.

## Timetable

From Causeway Bay (Eastern Hospital Road)	From Kennedy Town	From Felix Villas	Frequency minutes
	Mondays to Saturdays		
6.12 a.m 12.00 midnight	6.53 a.m 11.35 p.m.	6.47 a.m 8.20 p.m.	12/20
	Sundays and Public Holide	ays	
6.12 a.m 12.00 midnight	6.48 a.m 11.35 p.m.	_	12/20

## Faretable

Air-conditioned: \$2.90 per single journey Non-air-conditioned: \$2.40 per single journey

Journey time
96 minutes

## Urban Route No. 5M

## Route-5.7 km

Kennedy Town to Admiralty MTR Station (East): via Victoria Road, Belcher's Street, Queen's Road West, Hill Road, Des Voeux Road West, Connaught Road West, Connaught Road Central, Cleverly Street, Des Voeux Road Central, Chater Road, Murray Road, Queensway and Rodney Street.

Admiralty MTR Station (East) to Kennedy Town: via Tamar Street, Harcourt Road, Cotton Tree Drive, Queensway, Des Voeux Road Central, Hillier Street, Connaught Road Central, Connaught Road West, Des Voeux Road West, Queen's Road West, Belcher's Street and Victoria Road.

Timetable From Kennedy Town	From Admiralty MTR Station (East)	Frequency minutes
	Mondays to Fridays (No service on Sundays and Public Holidays)	
6.05 a.m. – 9.50 a.m. —	4.30 p.m. – 7.30 p.m.	15 15/20
	Saturdavs	

6.05 a.m. - 9.50 a.m.

15

Additional journeys may be operated by air-conditioned double deck buses

## Faretable

Air-conditioned: \$2.90 per single journey Non-air-conditioned: \$2.40 per single journey

Journey time 30 minutes

#### Urban Route No. 6

#### Route-15.4 km

Central (Bus Station) to Stanley Prison: via Connaught Road Central, Harcourt Road, Cotton Tree Drive slip road, Queensway, Queen's Road East, Stubbs Road, Wong Nai Chung Gap Road, Repulse Bay Road, Stanley Gap Road, \*(Chung Hom Kok Road, Cape Road, Chung Hom Kok Road), Stanley Gap Road, Stanley Village Road and Tung Tau Wan Road.

Stanley Prison to Central (Bus Station): via Tung Tau Wan Road, Stanley Village Road, Stanley Gap Road, \*\*(Chung Hom Kok Road, Cape Road, Chung Hom Kok Road), Stanley Gap Road, Repulse Bay Road, Wong Nai Chung Gap Road, Stubbs Road, Queen's Road East, Queensway, Queen's Road Central, Pedder Street, Connaught Place and Harbour View Street.

## Timetable

From Central (Bus Station)

From Stanley Prison

Frequency minutes

## Mondays to Saturdays

6.00 a.m. - 12.00 midnight

6.00 a.m. - 12.00 midnight

10/30

- \* Journeys will be operated at 8.00 p.m., 9.00 p.m., 10,00 p.m. and 11.00 p.m. from Central to Stanley via Chung Hom Kok daily.
- \*\* Journeys will be operated at 8.00 p.m., 9.00 p.m., 10.00 p.m. and 11.00 p.m. from Stanley to Central via Chung Hom Kok daily.
- \* Journeys from Central to Stanley at 11.00 p.m. and 12.00 midnight are routed via Ma Hang and Chung Hom Kok daily.
- \*\* Journeys from Stanley to Central at 6.10 a.m. are routed via Ma Hang and Chung Hom Kok daily.

## Faretable 1 4 1

#### Air-conditioned:

Queen's Road East to Central \$2.90 Between Central and Stubbs Road Roundabout \$4.00 Between Central and Repulse Bay \$4.60 Between Central and Stanley Prison \$6.80 Between Repulse Bay and Stanley Prison \$4.00 Stanley Village to Stanley Priosn \$2.40

Journey time

Minimum 55 minutes

#### Urban Route No. 6A

Route-18.5 km

Central (Bus Station) to Stanley Fort: via Connaught Road Central, Harcourt Road, Cotton Tree Drive slip road, Queesway, Queen's Road East, Wong Nai Chung Road, Aberdeen Tunnel. Wong Chuk Hang Road, Island Road, Repulse Bay Road, Stanley Gap Road, Stanley Village Road and Wong Ma Kok Road.

Stanley Fort to Central (Bus Station): via Wong Ma Kok Road, Stanley Village Road, Stanley Gap Road, Repulse Bay Road, Island Road, Wong Chuk Hang Road, Aberdeen Tunnel, Wang Nai Chung Road, Queen's Road East, Queensway, Queen's Road Central, Pedder Street, Connaught Place and Harbour View Street.

Timetable

From Central (Bus Station)

From Stanley Fort

Frequency minutes

7.00 a.m. - 7.00 p.m.

Daily 7.30 a.m. - 8.00 p.m.

30

Faretable

Air-conditioned:

Oueen's Road East to Central \$2.90 Deep Water Bay to Central \$4.00 Between Central and Repulse Bay \$4.60 Between Central and Stanley Fort \$7.30 Between Repulse Bay and Stanley Fort \$4.00 Between Stanley Village and Stanley Fort \$2.40

Journey time 52 minutes

## Urhan Route No. 6X

Route-15.3 km

Central (Exchange Square) to Stanley Prison: via connaught Road Central, Harcourt Road, Cotton Tree Drive slip road, Queensway, Queen's Road East, Wong Nai Chung Road, Aberdeen Tunnel, Wong Chuk Hang Road, Island Road, Repulse Bay Road, Stanley Gap Road, Stanley Village Road and Tung Tau Wan Road.

Stanley Prison to Central (Exchange Square): via Tung Tau Wan Road, Stanley Village Road, Stanley Gap Road, Repulse Bay Road, Island Road, Wong Chuk Hang Road, Aberdeen Tunnel, Wong Nai Chung Road, Queen's Road East, Queensway, Queen's Road Central, Pedder Street, Connaught Place and Harbour View Street.

Timetable

From Central (Exchange Square) From Stanley

Frequency minutes

Saturdays, Sundays and Public Holidays only

7.15 a.m. - 6.15 p.m.

8.00 a.m. - 7.00 p.m.

60

## Air-conditioned bus

Queen's Road East to Central	\$2.90
Deep Water Bay to Central	\$4.00
Between Central and Repulse Bay	\$4.60
Between Central and Stanley Prison	\$7,30
Between Repulse Bay and Stanley Prison	\$4.00
Stanley Village to Stanley Prison	\$2.40

On Journeys towards Stanley, passengers boarding after Repulse Bay must collect a ticket from the driver in order to entitle them to pay a section fare on alighting at Stanley.

On Journys towards Central, passengers may be issued with a ticket on boarding.

Journey time

40 minutes

#### Urban Route No. 7

#### Route-11.8 km

Central (HYF Central Ferry Piers) to Shek Pai Wan: via Road D3, Road D5, Harbour View Street, Connaught Road Central, Jubilee Street, Queen's Road Central, Queen's Road West, Pok Fu Lam Road, Claymore Avenue, Chi Fu Road, Pok Fu Lam Road, Shek Pai Wan Road, Aberdeen Praya Road, Aberdeen Main Road, Aberdeen Reservoir Road and Yue Kwong Road.

Shek Pai Wan to Central (HYF Central Ferry Piers): via Yue Kwong Road, Aberdeen Reservoir Road, Aberdeen Main Road, flyover, Aberdeen Praya Road, Shek Pai Wan Road, Pok Fu Lam Road, flyover, Chi Fu Road, Claymore Avenue, flyover, Pok Fu Lam Road, Second Street, Water Street, Des Voeux Road West, Connaught Road West, Connaught Road Central, Harbour View Street and Road D5.

#### Timetable

From Central (HYF Central Ferry Piers)	From Shek Pai Wan	Frequency
		minutes

Daily

5.45 a.m. - 1.00 a.m.

5.15 a.m. - 12.30 a.m.

12/15

\*From 5.15 a.m. to 5.45 a.m. buses departing from Shek Paj Wan will be diverted via Wah Fu Estate but will not travel via Chi Fu Fa Yuen.

## Faretable

## Air-conditioned

Outward	Inward
Central (HYF Central Ferry Piers)	Shek Pai Wan
\$4.60 Queen Mary Hospital	\$4.60 Queen Mary Hospital
\$4.60 \$3.70 Tin Wan	\$4.60 \$3.70 Des Voeus Road West
\$4.60 \$3.70 \$2.40 Shek Pai Wan	\$4.60 \$3.70 \$2.40 Central (HYF
	Central Ferry Piers)

Journey time

54 minutes

#### Urban Route No. 10X

#### Route-5.4 km

Kennedy Town to Admiralty MTR Station (West): via Sai Ning Street, Victoria Road, Belcher's Street, Queen's Road West, Hill Road, Des Voeux Road West, Water Street, Connaught Road West, Connaught Road Central, Harcourt Road, Cotton Tree Drive slip road, Queensway and Tamar Street.

## Timetable

From Kennedy Town	Frequency minutes	
Mondays to Fridays		
7.15 a.m. – 9.30 a.m.		12/15

Saturdays
(No service on Sundays and Public Holidays)
7.30 a.m. – 9.30 a.m.

7.30 a.m. – 9.30 a.m. 15

#### Faretable

Air-conditioned: \$3.30 per single journey

Journey time
30 minutes

## Mid-levels Route No. 11

#### Route---8.2 km

Central (HYF Central Ferry Piers) to Jardine's Lookout (Circular): via Road D3, Road D5, Harbour View Street, Connaught Road Central, Queen Victoria Street, Des Voeux Road Central, Queensway, Hennessy Road, Yee Wo Street, Tung Lo Wan Road, flyover, Tai Hang Road, Perkins Road, Henderson Road, Mount Butler Road, Tai Hang Road, Tung Lo Wan Road, Moreton Terrace, Causeway Road, Irving Street, Pennington Street, Yee Wo Street, Hennessy Road, Queen's Road Central, Pedder Street, Connaught Place and Road D5.

## Timetable

From Central (HYF Central Ferry Piers)	Frequency minutes
Mondays to Saturdays	
6.30 a.m. – 11.00 p.m. •11.00 p.m. – 11.40 p.m.	9/15 12/13
Sundays and Public Holidays	
6.30 a.m. – † 1.00 p.m. *11.00 p.m. – 11.30 p.m.	12/20 12

<sup>\*</sup>Operated from Central (HYF Central Ferry Piers) to Jardines' Lookout and Causeway Bay only

# Faretable

Outward	Inward
Central (Bus Station)	Moorsom Road
\$3.40 Steward Road	\$3.40 Moreton Terrace
\$3.40 \$2.30 Tai Hang Road (Garden	\$3.40 \$2.30 Central (Bus Station)
Mansion)	

Journey time 62 minutes

#### Mid-levels Route No. 12

#### Route-4.7 km

Central (Exchange Square) to Robinson Road (Circular): via Connaught Road Central, Harcourt Road, Cotton Tree Drive, Kennedy Road, Upper Albert Road, Caine Road, Seymour Road, Robinson Road, Garden Road, Queen's Road Central, Pedder Street, Connaught Place and Harbour View Street.

#### Timetable

From Central (Exchange Square)	Frequency minutes
Mondays to Fridays	
6.45 a.m. – 11.30 p.m.	7/15
Saturdays	
6,45 a.m 11.30 p.m.	7/15
Sundays and Public Holidays	
6.45 a.m 11.30 p.m.	10/15

**Faretable** 

Air-conditioned: \$3.70 per single journey

Journey time 25 minutes

#### Air-Conditioned Urban Route No. 12A

#### Route-4.7 km

Admiralty (Tamar Street) to MacDonnell Road (Circular): via Tamar Street, Harcourt Road, Cotton Tree Drive, Garden Road, MacDonnell Road, Kennedy Road, Garden Road, Queen's Road Central, Pedder Street, Chater Road, Murray Road, Queensway and Tamar Street.

\*During Sundays and Public Holidays, the route will be diverted via Pedder Street, Connaught Road Central, Harcourt Road, Cotton Tree Drive slip road, Queensway and Tamar Street.

#### Timetable

From Admiralty (Tamar Street)	Frequency minutes
6.55 a.m. – 11.00 p.m.	10/15
Sundays and Public Holidays	
6.55 a.m 11.00 p.m.	10/15

#### Faretable

#### Adult

# \$3.70 per single journey

An off-peak concessionery fare of \$3.40 is charged between 9.00 a.m. and 4.30 p.m. and 7.30 p.m. and 11.00 p.m. during Mondays to Friday except public holidays. A concessionary fare of \$3.40 is charged whole day during Saturdays, Sundays and public holidays.

Children/Full Time Students/Senior Citizens \$1.90 per single journey

Journey time
30 minutes

#### Mid-levels Route No. 12M

Route-4.8 km

Admiralty MTR Station (West) to Park Road (Circular): via Drake Street, Cotton Tree Drive slip road, Cotton Tree Drive, flyover, Queensway, Queen's Road Central, D'Aguilar Street, Weilington Street, Lyndhurst Terace, Hollywood Road, Arbuthnot Road, Caine Road, Bonham Road, Park Road, Robinson Road, Garden Road, flyover, Cotton Tree Drive, Lambeth Walk, Murray Road, Queensway and Rodney Street.

Timetable

From Admiralty MTR Station (West)

Frequency minutes

Mondays to Saturdays
(No service on Sundays and Public Holidays)

7.00 a.m. - 7.35 p.m.

15/20

Faretable

Air-conditioned: \$3.70 per single journey

(Admiralty MTR Station (West) to Robinson Road \$3.70) (Caine Road to Admiralty MTR Station (West) \$3.70)

Journey time 35 minutes

#### Urban Route No. 37

Route-8.3 km

Chi Fu Fa Yuen to Central (HYF Central Ferry Piers): via Chi Fu Road, Chi Fu Fa Yuen Interchange, Pok Fu Lam Road, Second Street, Water Street, Des Voeux Road West, Connaught Road West and Connaught Road Central, Harbour View Street and Road D5.

Central (HYF Central Ferry Piers) to Chi Fu Fa Yuen: via Road D3, Road D5, Harbour View Street, Connaught Place, Connaught Road Central, Queen Victoria Street, Queen's Road Central, Queen's Road West, Pok Fu Lam Road and Chi Fu Road.

Timetable

From Chi Fu Fa Yuen	From Central (Harbour View Street)	Frequency minutes
	Mondays to Fridays	
6.00 a.m. – 9.00 a.m. 4.30 p.m. – 6.30 p.m.	6.30 a.m. – 9.00 a.m. 4.00 p.m. – 7.00 p.m.	15
	Satur days	
6.00 a.m 9.00 a.m.	6.30 a.m 9.00 a.m.	12/20

(No service on Sundays and Public Holidays)

Outward

Inward

Chi Fu Fa Yuen Central (HYF Central Ferry Piers)
\$3.40 Queen Mary Hospital \$3.40 Queen Mary Hospital
\$3.40 \$3.10 Des Voeux Road West \$3.40 \$3.10 Chi Fu Fa Yuen
\$3.40 \$3.10 \$2.40 Central
(HYF Central Ferry Piers)

Journey time 30 minutes

## Urban Route No. 37M

Route-10.9 km

Chi Fu Fa Yuen to Admiralty (Rodney Street): via Chi Fu Road, Ciaymore Avenue, Pok Fu Lam Road, Shek Pai Wan Road, Aberdeen Praya Road, Aberdeen Bus Terminus, Aberdeen Main Road, Wong Chuk Hang Road, Aberdeen Tunnel, Wong Nai Chung Road, Morrison Hill Road, Tin Lok Lane, Hennessy Road, Luard Road, Gloucester Road, Harcourt Road and Rodney Street.

Admiralty (Rodney Street) to Chi Fu Fa Yuen: via Rodney Street, Admiralty MTR Station (East), Drake Street, Tamar Street, Queensway, Hennessy Road, Fleming Road, Wan Chai Road, Morrison Hill Road, Wong Nai Chung Road, Aberdeen Tunnel, Wong Chuk Hang Road, Aberdeen Praya Road, Shek Pai Wan Road, Pok Fu Lam Road and Chi Fu Road.

Timetable

From Chi Fu Fa Yuen

From Admiralty (Rodney Street)

Frequency minutes

Mondays to Saturdays
(No service on Sundays and Public Holidays)

6.45 a.m. - 6.45 p.m.

8.38 a.m. - 7.30 p.m.

12/15

#### Faretable

Outward

Inward

Chi Fu Fa Yuen Admiralty (Rodney Street)
\$4.60 Aberdeen Bus Terminus \$4.60 After Aberdeen Terminus
\$4.60 \$4.10 After Aberdeen Terminus \$4.60 \$2.90 Chi Fu Fa Yuen
\$4.60 \$4.10 \$2.90 Admiralty (Rodney Street)

Journey time 45 minutes

## Urban Route No. 40

#### Route-11.8 km

Wah Fu (North) to Wan Chai Ferry: via Wah Fu Road, Shek Pai Wan Road, Pok Fu Lam Road, flyover, Chi Fu Road, Claymore Avenue, flyover, Pok Fu Lam Road, flyover, Bonham Road, Park Road, Robinson Road, Garden Road, flyover, Queensway, Hennessy Road, Fleming Road, flyover and Wan Chai Ferry Bus Terminus access road.

Wan Chai Ferry to Wah Fu (North): via Wan Chai Ferry Bus Terminus access road, flyover, Fieming Road, Hennessy Road, Queesway, Cotton Tree Drive, Kennedy Road, Upper Albert Road, Caine Road, Bonham Road, Pok Fu Lam Road, Claymore Avenue, Chi Fu Road, Pok Fu Lam Road, Shek Pai Wan Road and Wah Fu Road.

<sup>\*</sup>Additional departure will be departed from Admiralty on 7.20 a.m. from Mondays to Fridays.

Timetable

From Wah Fu (North)

From Wan Chai Ferry

Frequency minutes

Daily

6.00 a.m. - 10.50 p.m.

6.35 a.m. - 11.30 p.m.

12/20

Faretable

Air-conditioned

Outward

Inward

Inward

Wah Fu (North) \$4.60 Queen Mary Hospital \$4.60 \$4.10 Queensway Wan Chai Ferry \$4.60 Queen Mary Hospital \$4.60 \$3.60 Wah Fu (North)

\$4.60 \$4.10 \$2.90 Wan Chai Ferry

Journey time 30 minutes

#### Urban Route No. 40M

## Route-11.8 km

Wah Fu (North) to Wan Chai Ferry: via Wah Fu Road, Shek Pai Wan Road, Po Fu Lam Road, flyover, Bonham Road, Caine Road, Upper Albert Road, Garden Road, Queen's Road Central, \*(Des Voeux Road Central, Ice House Street, Chater Road, Murray Road), Queensway, Hennessy Road, Fleming Road and Wan Chai Ferry.

\* Journeys to Queensway will be diverted via Queen's Road Central, Pedder Street, Connaught Road Central, Cotton Tree Drive slip road on Sundays and public holidays.

Wan Chai Ferry to Wah Fu (North): via Wan Chai Ferry Bus Terminus access road, flyover, Fleming Road, Hennessy Road, Queensway, Queen's Road Central, D'Aguilar Street, Wellington Street, Lyndhurst Terrace, Hollywood Road, Arbuthnot Road, Caine Road, Bonham Road, Pok Fu Lam Road, Shek Pai Wan Road and Wah Fu Road.

## Timetable

From Wah Fu (North)	From Wan Chai Ferry	Frequency minutes
	Mondays to Saturdays	
6.06 a.m. – 10.42 p.m.	6.45 a.m. – 11.20 p.m.	12/15
	Sundays and Public Holidays	
6.10 a.m. – 10.50 p.m.	6.45 a.m. – 11.45 p.m.	20

#### Faretable

## Air-conditioned

Outward

 Wah Fu (North)
 Wan Chai Ferry

 \$4.60 Queen Mary Hospital
 \$4.60 Queen Mary Hospital

 \$4.60 \$4.10 Queen's Road Central
 \$4.60 \$3.60 Wah Fu (North)

 \$4.60 \$4.10 \$2.90 Wan Chai Ferry

Journey time

33 minutes

## Urban Route No. 48

Route-5.3 km

Wah Fu (North) to Wong Chuk Hang/Ocean Park: via Wah Fu Road, Shek Pai Wan Road, Aberdeen Praya Road, Aberdeen Main Road, Aberdeen Praya Road, Wong Chuk Hang Road, Nam Long Shan Road, Wong Chuk Hang Estate Bus Terminus, \*(Nam Long Shan Road, Wong Chuk Hang Road and Ocean Park Road).

Ocean Park/Wong Chuk Hang to Wah Fu (North): via \*(Ocean Park Road, Wong Chuk Hang Road, Nam Long Shan Road), Wong Chuk Hang Estate Bus Terminus, Nam Long Shan Road, Wong Chuk Hang Road, Aberdeen Praya Road, Shek Pai Wan Road and Wah Fu Road.

#### Timetable

From Wah Fu (North)*	From Ocean Park	From Wong Chuk Hang Estate	Frequency minutes
	Mondays to Saturda	nys	
6.00 a.m 12.00 midnight	_	5.40 a.m. – 11.45 p.m.	10/15
	Sundays and Public Ho	lidays	
6.00 a.m 12.00 midnight	8.00 a.m 7.05 p.m.	5.40 a.m 11.45 p.m.	10/15

\*Journeys departing from Wah Fu (North) at 7.05 a.m., 7.30 a.m. 8.40 a.m. from Mondays to Saturdays and between 7.30 a.m. and 6.30 p.m. on Sundays and Public Holidays are extended to Ocean Park via Wong Chuk Hang Estate, An additional trip is operated from Ocean Park to Wah Fu (North) at 6.15 p.m. from Mondays to Saturdays.

#### Faretable

Non-air-conditioned: \$2.40 per single journey

Journey distance

5.3 km Wah Fu (North) to Wong Chuk Hang

6.9 km Wah Fu (North) to Ocean Park

# Jorney time

Minimum 25 minutes (Wah Fu North to Wong Chuk Hang) Minimum 30 minutes (Wah Fu North to Ocean Park)

# Urban Route No. 61

## Route-10.6 km

Central (Bus Station) to Repulse Bay: via Connaught Road Central, Harcourt Road, Cotton Tree Drive slip road, Queensway, Queen's Road Bast, Stubbs Road, Wong Nai Chung Gap Road, Repulse Bay Road, \*(Stanley Grap Road, Chung Hom Kok Road, Cape Road), South Bay Road and Repulse Bay Road.

Repulse Bay to Central (Bus Station): via \*(Cape Road, Chung Hom Kok Road, Stanley Gap Road), Repulse Bay Road, Wong Nai Chung Gap Road, Stubbs Road, Queen's Road East, Queensway, Queen's Road Central, Pedder Street, Connaught Place and Harbour View Street.

#### Timetable

From Central (Exchange Square)		re) From Repulse Bay	From Ma Hang*	Frequency minutes
		Mondays to Saturdays		
	2.15 p.m 5.55 p.m.	7.00 a.m 11.25 p.m.	6.45 a.m. – 7.05 p.m.	20/30
	*8.00 p.m. – 10.30 p.m.	_	8.50 p.m. –11 20 p.m	

From Central (Exchange Square)	From Repulse Bay	From Ma Hang*	Frequency minutes
S	undays and Public Holida	tys	1111114103
	a.m. — 7.35 p.m. p.m. — 11.25 p.m.	8.50 a.m. – 11.20 p.m.	20/30
* Journeys operating via Ma Hang ** Weather Permitting	Chung Hom Kok		
Faretable			
Air-conditioned			
Between Central and Ma Hang	\$6.80		
Between Central and Chung Hom K	ok \$6.30		
Between Central and Repulse Bay	\$4.60		
Between Central and Stubbs Road I	Roundabout \$4.00		
South Bay Road to Repulse Bay	\$2.90		
Queen's Road East to Central	\$2.90		
Non-air-conditioned			
Between Central and Repulse Bay	\$4.00		
Between Central and Stubbs Road I	Roundabout \$3.50		
South Bay Road to Repulse Bay	\$2.40		
Queen's Road East to Central	\$2.40		
Journey time			

Note:

40 minutes

(a) Additional Journeys may be operated (weather permitting) to meet traffic requirements.

## Recreation Route No. 61M

Route-9.6 km

Central (Exchange Square) to Repulse Bay: via Connaught Road Central, Harcourt Road, Cotton Tree Drive Slip Road, Queensway, Admiralty East Bus Terminus, Queen's Road East, Wong Nai Chung Road, Aberdeen Tunnel, Wong Chuk Hang Road, Island Road, Repulse Bay Road, South Bay Road and Repulse Bay Road.

Repulse Bay to Admiralty MTR Staion (East): via Repulse Bay Road, Island Road, Wong Chuk Hang Road, Aberdeen Tunnel, Wong Nai Chung Road, Queen's Road East, Queensway, Queen's Road Central, Pedder Street, Connaught Place and Harbour View Street.

Timetable

From Central (Exchange Square)\* From Repulse Bay Frequency minutes

Sundays and Public Holidays April to August only (weather permitting)

10.00 a.m. - 7.00 p.m. 10.40 a.m. - 6.40 p.m.

30

Frequency and hours of operation may be adjusted to suit traffic requirements.

Faretable

Air-conditioned bus

Outward

\$5.50 per single journey

Journey time

Minimum 40 minutes

Note

Special Journeys may be operated in other months and on other days to meet traffic demands.

#### Urban Route No. 70

Route-9.6 km

Central (Exchange Square) to Aberdeen: via Connaught Road Central, Harcourt Road, Cotton Tree Drive slip road, Queensway, Rodney Street, Admiralty MTR Station (East), Drake Street, Tamar Street, Queensway, Hennessy Road, Fenwick Street, Lockhart Road, Arsenal Street, flyover, Gloucester Road, flyover, Aberdeen Tunnel, Wong Chuk Hang Road, Aberdeen Praya Road, flyover, Aberdeen Main Road, Aberdeen Praya Road and Wu Nam Street.

Aberdeen to Central (Exchange Square): via Aberdeen Main Road, Aberdeen Praya Road, Wong Chuk Hang Road, Aberdeen Tunnel, \*(flyover, Wong Nai Chung Road, Morrison Hill Road, Leighton Road, Canal Road West, flyover), Gloucester Road, Harcourt Road, flyover, Connaught Road Central, Pedder Street, Connaught Place and Harbour View Street.

\*Journeys from Aberdeen to Central will be diverted during periods of traffic congestion.

## Timetable

From Central (Exchange Square)	From Aberdeen	Frequency minutes
	Daily	
5.50 a.m 12.10 a.m	5,30 a.m 11,40 p.m.	6/10

Faretable

Air-conditioned

\$4.10 per single journey

(\$2.60 after passing through the Aberdeen Tunnel to Aberdeen)

(\$2.40 after passing through the Aberdeen Tunnel to Central)

Journey time

25 minutes

#### Urban Route No. 70M

## Route-8.8 km

Aberdeen to Admiralty MTR Station (East)\*: via Aberdeen Main Road, Aberdeen Praya Road, Wong Chuk Hang Road, Aberdeen Tunnel, (flyover, Wong Nai Chung Road, Morriosn Hill Road, Leighton Road, Canal Road West, flyover) Gloucester Road, Harcourt Road and Rodney Street.

Admiralty MTR Station (East) to Aberdeen: Via Drake Street, Tamar Street, Queensway, Arsenal Street, flyover, Gloucester Road, flyover, Aberdeen Tunnel, Wong Chuk Hang Road, Aberdeen Praya Road, flyover, Aberdeen Main Road, Lok Yeung Street and Chengtu Road.

\*Journeys towards Admiralty MTR Station (East) will be diverted during periods of traffic congestion.

Timetable

From Aberdeen From Admiralty MTR Station (East)

Frequency minutes

Mondays to Saturdays
(No service on Sundays and Public Holidays)

7.28 a.m. - 8.58 a.m.

7.53 a.m. - 8.23 a.m.

Air-conditioned

\$4.10 per single journey

(\$2,60 after passing through the Aberdeen Tunnel to Aberdeen)

(\$2.90 after passing through the Aberdeen Tunnel to Admiralty)

Non-air-conditioned

\$3.50 per single journey

(\$2.00 after passing through the Aberdeen Tunnel to Aberdeen)

(\$2.40 after passing through the Aberdeen Tunnel to Admiralty)

Journey time

20 minutes

Note

Additional air-conditioned buses will be deployed to supplement the scheduled buses.

## Urban Route No. 71

Route-11.7 km

Central (HYF Central Ferry Piers) to Wong Chuk Hang Estate: via Road D3, Road D5, Harbour View Street, Connaught Road Central, Jubilee Street, Queen's Road Central, Queen's Road West, Pok Fu Lam Road, Shek Pai Wan Road, Aberdeen Praya Road, Aberdeen Main Road, Aberdeen Praya Road, Wong Chuk Hang Road and Nam Long Shan Road.

Wong Chuk Hang to Central (HYF Central Ferry Piers): via Nam Long Shan Road, Wong Chuk Hang Road, Aberdeen Praya Road, Shek Pai Wan Road, Pok Fu Lam Road, Second Street, Water Street, Des Voeux Road West, Connaught Road West, Connaught Road Central, Harbour View Street and Road D5.

## Timetable

From Central (HYF Central Ferry Piers)		From Wong Chuk Hang	Frequency minutes
		Daily	
*6.20 a.m 9.40 a.m. 9.40 a.m 12.10 a.m.		.m. – 9.35 a.m. m. – 11.30 p.m.	15 20/30
	Sundays	and Public Holidays	
6.20 a.m 12.10 a.m	5.35 a	.m 11.30 a.m.	20/30

<sup>\*</sup>Journey departing from Central (HYF Central Ferry Piers) between 6.20 a.m. and 8.50 a.m. on Mondays to Saturdays are operated via Heung Yip Road, Ocean Park Interchange, Ocean Park Road, Wong Chuk Hang Road and Nam Long Shun Road to Wong Chuk Hang Estate.

## Faretable

Air-conditioned

Outward Inward

Central (HYF Central Ferry Piers)

\$4.60 Queen Mary Hospital

\$4.60 \$3.70 Tin Wan

\$4.60 \$3.70 Des Voeux Road West

\$4.60 \$3.70 Search All (HYF Central Ferry Piers)

\$4.60 \$3.70 Des Voeux Road West

\$4.60 \$3.70 Search All (HYF Central Ferry Piers)

## Non-air-conditioned

		Qui	vara			171774274	
Centra	(HYF	Central l	Ferry Piers)	Wong	Chuk Ha	ang Estai	te
\$3.40 Queen Mary Hospital			\$3.40	Queen	Mary H	ospital	
\$3.40	\$3.10	Tin W	an _	\$3.40	\$3.10	Des Ve	oeux Road West
-	\$3.10	\$2.40	Wong Chuk Hang Estate	\$3.40	\$3.10	\$2.40	Central (HYF
-							Central Ferry
							Piers)

Smiller

## Journey time

45 minute (AM) 50 minute (PM)

#### Urban Route No. 72

#### Route-10 km

Wah Kwai to Causeway Bay (Moreton Terrace): via Tin Wan Praya Road, Tin Wan Hill Road, Shek Pai Wan Road, Aberdeen Praya Road, Wong Chuk Hang Road, Aberdeen Tunnel, Wong Nai Chung Road, Morrison Hill Road, Tin Lok Lane, Hennessy Road, Yee Wo Street and Tung Lo Wan Road.

Causeway Bay (Moreton Terrace) to Wah Kwai: via Tung Lo Wan Road, Moreton Terrace, Causeway Road, Irving Street, Permington Street, Yee Wo Street, Hennessy Road, Canal Road bus only road, Canal Road East, Morrison Hill Road, Wong Nai Chung Road, Aberdeen Tunnel, Wong Chuk Hang Road, Aberdeen Praya Road and Tin Wan Praya Road.

## Timetable

From Wah Kwai	From Causeway Bay	Frequency minutes
	Mondays to Saturdays	
5.45 a.m 12.00 midnight	6.25 a.m. – 12.30 a.m.	10/20
·	undays and Public Holidays	
6.00 a.m 12.00 midnight	6.30 a.m 12.30 a.m.	15/20

## Faretable

#### Air-conditioned

\$4.10 per single journey

(\$2.60 after passing through the Aberdeen Tunnel to Wah Kwai)

(\$2.90 after passing through the Aberdeen Tunnel to Causeway Bay)

#### Non-air-conditioned

\$3.50 per single journey

(\$2.00 after passing through the Aberdeen Tunnel to Wah Kwai)

(\$2.40 after passing through the Aberdeen Tunnel to Causeway Bay)

## Journey time

35 minutes

## Urban Route No. 72A

## Route-6.9 km

Wong Chuk Hang to Causeway Bay (Moreton Terrace): via Nam Long Shan Road, Wong Chuk Hang Road, (Ocean Park Road, Ocean Park Bus Terminus, Ocean Park Road, Wong Chuk Hang Road)\*, Aberdeen Tunnel, Wong Nai Chung Road, Morrison Hill Road, Tin Lok Lane, Hennessy Road, Yee Wo Street and Tung Lo Wan Road.

Causeway Bay (Moreton Terrace) to Wong Chuk Haug: via Tung Lo Wan Road, Moreton Terrace, Causeway Road, Irving Street, Pennington Street, Yee Wo Street, Hennessy Road, Canal Road bus only road, Canal Road East, Morrison Hill Road, Wong Nai Chung Road, Aberdeen Tuunel, Wong Chuk Hang Road (Ocean Park Road, Ocean Park Bus Terminus, Ocean Park Road, Wong Chuk Hang Road)\* and Nam Long Shan Road.

Tim	nta	Ы	6

From Wong Chuk Hang	From Causeway Bay	Frequency minutes
	Mondays to Saturdays	
6.00 a.m 11.30 p.m.	6.24 a.m. – 12.20 a.m.	10/15
	Sundays and Public Holidays	
6.50 a.m 11.20 p.m.	7.20 a.m 12.10 a.m.	15/20

#### Faretable

#### Air-conditioned

\$3.90 per single journey

(\$2.60 after passing through the Aberdeen Tunnel to Wong Chuk Hang)

(\$2.90 after passing through the Aberdeen Tunnel to Causeway Bay)

## Non-air-conditioned bus

\$3.30 per single journey

(\$2.00 after passing through the Aberdeen Tunnel to Wong Chuk Hang)

(\$2.40 after passing through the Aberdeen Tunnel to Causeway Bay)

## Journey time

Minimum 30 minutes

#### Note

- (a) Journeys to Causeway Bay are divereted via Ocean Park between 1.00 p.m. and 7.00 p.m. on Saturdays, Sundays and Public Holidays only.
- (b) Journeys to Wong Chuk Hang are diverted via Ocean Park between 1.00 p.m. and 5.00 p.m. on Saturdays and between 9.00 a.m. and 5.00 p.m. on Sundays and Public Holidays only.

Additional air-conditioned buses may be deployed to supplement the scheduled buses.

## Urban Route No. 72B

## Route-9 km

Aberdeen to Causeway Bay (Moreton Terrace): via Aberdeen Main Road, Aberdeen Praya Road, Wong Chuk Hang Road, Aberdeen Tunnel, Wong Nai Chung Road, Morrison Hill Road, Tin Lok Lane, Hennessy Road, Yee Wo Street and Tung Lo Wan Road.

Causeway Bay (Moreton Terrace) to Aberdeen: via Tung Lo Wan Road, Moreton Terrace, Causeway Road, Irving Street, Pennington Street, Yee Wo Street, Hennessy Road, Canal Road Bus only road, Canal Road East, Morrison Hill Road, Wong Nai Chung Road, Aberdeen Tunnel, Wong Chuk Hang Road, Aberdeen Praya Road, flyover, Aberdeen Main Road, Lok Yeung Street and Chengtu Road.

#### Timetable

From Aberdeen From Causeway Bay Frequency minutes

Mondays to Saturdays (No service on Sundays and Public Holidays)

7.00 a.m. - 9.10 a.m.

5.00 p.m. - 7.10 p.m.

20

Non-air-conditioned

Outward	Inwara

Causey	way Bay	Aberdeen
\$3.50	after Aberdeen Tunnel	\$3.50 Wong Chuk Hang
\$3.50	\$2.00 Aberdeen	\$3.50 \$3.30 after Aberdeen Tunnel
		\$3.50 \$3.30 \$2.40 Causeway Bay

Journey time

Minimum 35 minutes

## Urban Route No. 73

## Route-14.3 km

Wah Fu (North) to Stanley Prison: via Wah Fu Road, Shek Pai Wan Road, Aberdeen Praya Road, Aberdeen Main Road, Aberdeen Praya Road, Wong Chuk Hang Road, Island Road, Repulse Bay Road, Stanley Gap Road, Stanley Village Road and Tung Tau Wan Road.

Stanley Prison to Wah Fu (North): via Tung Tau Wan Road, Stanley Village Road, Stanley Gap Road, Repulse Bay Road, Island Road, Wong Chuk Hang Road, Aberdeen Praya Road, Shek Pai Wan Road and Wah Fu Road.

#### Timetable

From Wah Fu (North)	From Stanley Prison	Frequency* minutes
	Mondays to Saturdays	
6.30 a.m 11,00 p.m.	6.30 a.m 11.30 p.m.	15/30
	Sundays and Public Holidays	
6.30 a.m 11.00 p.m.	6.45 a.m 11.30 p.m.	15/20/30

- \* From Mondays to Saturdays except Public Holidays at 6.30 a.m. only.
- \*\* The frequency on Saturday afernoons, Sundays and Public Holidays during summer swimming season will be increased to approximately 10/15 minutes and special short working trips will also be operated between Aberdeen and Repulse Bay to meet passenger demand.

## Faretable

		Outw	ard				Inward			
Wah Fu	ı (North	)			Stanley	Prison				
\$4.70	Shouso	n Hill R	oad		\$4.70	Repulse	Bay			
\$4.70	\$3.40	Repulse	e Bay		\$4.70	\$3.40	Shouse	n Hill R	toad	
\$4.70	\$3.40	\$3.10	Stanley	Village	\$4.70	\$3.40	\$3.10	Wong	Chuk Hang	
\$4.70	\$3.40	\$3.10	\$2.00	Stanley Prison				Road	_	
								(West	of Nam	
				•				Long R		
				•	\$4.70	\$3.40	\$3.10	\$2.40	Wah Fu	
									(North)	

Journey time 52 minutes

#### Recreation Route No. 74

#### Route-12.0 km

Central (Star Ferry) to Tai Shue Wan: via Edinburgh Place, Connaught Road Central, Harcourt Road, Cotton Tree Drive slip-road, Queensway, Rodney Street, Drake Street, Tamar Street, Queensway, Hennessy Road, Arsenal Street, flyover, Gloucester Road, flyover, Aberdeen Tunnel, Wong Chuk Hang Road, Ocean Park Road, Ocean Park Main Entrance, Ocean Park Road, Wong Chuk Hang Road, Nam Long Shan Road and Shum Wan Road.

Tai Shue Wan to Central (Star Ferry): via Shum Wan Road, Nam Shan Road, Wong Chuk Hang Road, Ocean Park Road, Ocean Park Main Entrance, Ocean Park Road, Wong Chuk Hang Road, Aberdeen Tunnel, Gloucester Road, Harcourt Road, Rodney Street, Drake Street, Tamar Street, Harcourt Road, Cotton Tree Drive slip-road, Lambeth Walk, Chater Road, Jackson Road, Connaught Road Central Connaught Place, Connaught Road Central and Edinburgh Place,

#### Timetable

# April to September

From Central (Star Ferry)	From Tai Shue Wan	Frequency minutes
	Saturdays and School Holidays only	
10.00 a.m. – 2.30 p.m.	12.00 noon - 3.00 p.m.	30
	Sundays and Public Holidays only	
8.30 a.m 3.00 p.m.	12.00 noon 8.00 p.m.	30

Frequency and hours of operation may be adjusted according to demand.

This service may operation on certain days during other months of the year subject to demand.

Faretable

\$6.80 per single journey

Journey time

Minimum 25 minutes

#### Urban Route No. 75

# Route-8.5 km

Central (Exchange Square) to Wong Chuk Hang: via Connaught Road Central, Harcourt Road, Cotton Tree Drive slip road, Queenseway, Rodney Street, Admiralty MTR Station (East), Drake Street, Tamar Street, Queensway, Hennessy Road, Fleming Road, Wan Chai Road, Morrison Hill Road, Wong Nai Chung Road, Aberdeen Tunnel, Wong Chuk Hang Road and Nam Long Shan Road.

Wong Chuk Hang to Central (Exchange Square): via Nam Long Shan Road, Wong Chuk Hang Road, Aberdeen Tunnel, Wong Nai Chung Road, Morrison Hill Road, Wan Chai Road, Fleming Road, Hennessy Road, Queensway, Queen's Road Central, Pedder Street, Connaught Place and Harbour View Street.

Timetable From Central (Bus Station)	From Wong Chuk Hang	Frequency minutes
	Mondays to Saturdays	- 1
5.45 a.m. – 11.50 p.m.	5.15 a.m. – 11.30 p.m.	9/15
	Sundays and Public Holidays	
5.45 a.m. – 11.50 p.m.	5.15 a.m. – 11.30 p.m.	12/15

Air-conditioned

\$4.10 per single journey

(\$2.60 after passing through the Aberdeen Tunnel to Wong Chuk Hang)

(\$2.90 after passing through the Aberdeen Tunnel to Central)

## Non-air-conditioned

\$3.50 per single journey

(\$2.00 after passing through the Aberdeen Tunnel to Wong Chuk Hang)

(\$2.40 after passing through the Aberdeen Tunnel to Central)

Journey time

40 minutes

#### Urban Route No. 76

#### Route-12.5 km

Shek Pai Wan to Causeway Bay (Moreton Terrace): via Yue Kwong Road, Aberdeen Reservoir Road, Aberdeen Main Road, Aberdeen Praya Road, Wong Chuk Hang Road, Nam Fung Road, Deep Water Bay Road, Wong Nai Chung Gap Road, Stubbs Road, Queen's Road East, Morrison Hill Road, Tin Lok Lane, Hennessy Road, Yee Wo Street and Tung Lo Wan Road.

Causeway Bay (Moreton Terrace) to Shek Pai Wan: via Tung Lo Wan Road, Moreton Terrace, Causeway Road, Irving Street, Pennington Street, Yee Wo Street, Hennessy Road, Canai Road bus only road, Cannal Road East, Morrison Hill Road, Queen's Road East, Stubbs Road, Wong Nai Chung Gap Road, Deep Water Bay Road, Nam Fung Road, Wong Chuk Hang Road, Aberdeen Praya Road, flyover, Aberdeen Main Road, Aberdeen Reservoir Road and Yue Kwong Road.

#### Timetable

From Shek Pai Wan	From Causeway Bay	Frequency
		minutes

Dailv

6.00 a.m. - 7.00 p.m. 6.45 a.m. - 7.45 p.m. 30

Faretable

Air-conditioned

Outward	Inward
---------	--------

Shek Pai Wan

\$4.30 Stubbs Road Roundabout

\$4.30 Stubbs Road Roundabout

\$4.30 S4.00 Morrison Hill Road

\$4.30 \$4.00 \$2.80 Causeway Bay

(Moreton Terrace)

\$4.30 Nam Fung Road/Wong Chuk Hang

Road

\$4.30 \$2.40 Shek Pai Wan

Journey time

30 minutes

## Urban Route No. 85

## Route-11.4 km

Siu Sai Wan to North Point Ferry: via Siu Sai Wan Road, Chai Wan Road, Wing Tai Road, Shun Tai Road, Shing Tai Road, Island Eastern Corridor Slip road, Island Eastern Corridor, Tung Hei Road, A Kung Ngam Koad, A Kung Ngam Road, Chai Wan Road, Shau Kei Wan Road, Tai Hong Street, Lei King Road, Tai On Street, Sai Wan Ho Ferry Concourse access road, Tai On Street, Shau Kei Wan Road, King's Road, Kornhill Road, King's Road, Kam Hong Street, Tsat Tsz Mui Road, Shu Kuk Street and Harbour Parade.

North Point Ferry to Siu Sai Wan: via Kam Hong Street, King's Road, Shau Kei Wan Road, Tai Hong Street, Lei King Wan Road, Tai On Street, Sai Wan Ho Ferry Concourse access road, Tai On Street, Shau Kei Wan Road, Chai Wan Road, A Kung Ngam Road, A Kung Ngam Village Road, Tung Hei Road, Island Eastern Corridor, Shing Tai Road, Heng Fa Chuen Bus Terminus, Shing Tai Road, Wing Tai Road, Ka Yip Street, Sheung On Street, Chai Wan Road and Siu Sai Wan Road.

Tim	1 7

From Siu Sai Wan	From North Point Ferry	Frequency minutes
	Mondays to Saturdays	
6.30 a.m 11.30 p.m.	7.00 a.m. – 12.00 a.m.	15/20
	Sundays and Public Holidays	
6.30 a.m 11.30 p.m.	7.00 a.m 12.00 a.m.	15/20

Faretable

\$2.30 per single journey Air conditioned fare \$3.20

Journey time 45 minutes

#### Urban Route No. 90

#### Route-10.7 km

Ap Lei Chau Estate to Central (Exchange Square): via Ap Lei Chau Bridge Road, Wong Chuk Hang Road, \*(Ocean Park Road, Ocean Park Bus Terminus, Ocean Park Road, Wong Chuk Hang Road), Aberdeen Tunuel, Wong Nai Chung Road, Morrison Hill Road, Wan Chai Road, Fleming Road, Hennessy Road, Queensway, Queen's Road Central, Pedder Street, Connaught Place and Harbour View Street.

Central (Exchange Square) to Ap Lei Chau Estate: via Connaught Road Central, Harcourt Road, Cotton Tree Drive slip road, Queensway, Rodney Street, Admiralty MTR Station (East), Drake Street, Tamar Street, Queensway, Hennessy Road, Fleming Road, Wan Chai Road, Morrison Hill Road, Wong Nai Chung Road, Aberdeen Tunnel, Wong Chuk Hang Road, \*(Ocean Park Road, Ocean Park Bus Terminus, Ocean Park Road, Wong Chuk Hang Road) and Ap Lei Chau Bridge Road.

7	'nω	eta	Ъ.	12

From Ap Lei Chau Estate	From Central (Exchange Square)	Frequency minutes
	Mondays to Saturdays	
5.48 a.m 11.55 p.m.	6.30 a.m. – 12.25 a.m.	7/10
	Sundays and Public Holidays	
6.00 a.m 11.55 p.m.	6.30 a.m. – 12.25 a.m.	10/15

<sup>\*</sup>Journeys to Central are diverted via Ocean Park between 1.00 p.m. and 7.00 p.m. on Saturdays, Sundays and Public Holidays only.

Journeys to Ap Lei Chau are diverted via Ocean Park between 1.00 p.m. and 5.00 p.m. on Saturdays, and between 9.00 a.m. and 5.00 p.m. on Sundays and Public Holidays only.

Air-conditioned

\$4.10 per single journey

(\$2.60 after passing through the Aberdeen Tunnel to Ap Lei Chau Estate)

(\$2.90 after passing through the Aberdeen Tunnel to Central)

Journey time

37 minutes

## Air-conditioned Urban Route No. 90A

Route-10.2 km

Ap Lei Chau (Citybus Depot) to Central (Exchange Square): via Lee Chi Road, Ap Lei Chau Bridge Road, Wong Chuk Hang Road, Aberdeen Tunnel, Wong Nai Chung Road Morrison Hill Road, Wan Chai Road, Fleming Road, Hennessy Road, Queensway, Queen's Road Central, Pedder Street, Connaught Place, Harbour View Street and Exchange Square.

Timetable

From Ap Lei Chau

Frequency minutes

Mondays to Saturdays only
(No service on Sundays and Public Holidays)

7.40 a.m. - 8.00 a.m.

20

Faretable

\$4.10 per single journey (\$2.90 after Aberdeen Tunnel)

Journey time

44 minutes

## Urban Route No. 90B

#### Route-14 km

South Horizons to Admiralty MTR Station (East): via Yi Nam Road, South Horizons Drive, Ap Lei Chau Bridge Road, Aberdeen Praya Road, Shek Pai Wan Road, Pok Fu Lam Road, Hill Road flyover, Connaught Road West, Connaught Road Central, Harcourt Road, Cotton Tree Drive slip road, Queensway and Rodney Street.

Admiralty MTR Station (East) to South Horizons: via Drake Street, Tamar Street, Harcourt Road, Cotton Tree Drive, Queensway, Des Voeux Road Central, Queen Victoria Street, Queen's Road Central, Queen's Road West, Pok Fu Lam Road, Shek Pai Wan Road, Aberdeen Praya Road, Aberdeen Main Road, Ap Lei Chau Bridge Road, Yi Nam Road, South Horizons Drive and Yi Nam Road.

Timetable

From South Horizons

From Admiralty MTR Station (East)

Frequency minutes

Daily

6.30 a.m. - 10.40 p.m.

9.00 a.m. - 11.40 p.m.

15/20

Air-conditioned

Outward Inward

South :	Horizons	Admiralty MTR Station (East)
\$5.00	Shun Tak Centre,	\$5.00 Queen Mary Hospital
	Connaught Road Central	\$5.00 \$3.70 Shek Pai Wan
\$5.00	\$2.90 Admiralty MTR Station (East)	\$5.00 \$3.70 \$2.60 South Horizons

Journey time 50 minutes

#### Urban Route No. 92

#### Route--8 km

Ap Lei Chau Estate to Causeway Bay (Moreton Terrace): via Ap Lei Chau Bridge Road, Wong Chuk Hang Road, Aberdeen Tunnel, Wong Nai Chung Road, Morrison Hill Road, Tin Lok Lane, Hennessy Road, Yee Wo Street and Tung Lo Wan Road.

Causeway Bay (Moreton Terrace) to Ap Lei Chau Estate: via Tung Lo Wan Road, Moreton Terrace, Causeway Road, Irving Street, Pennington Street, Yee Wo Street, Hennessy Road, Canal Road bus only road, Canal Road East, Morrison Hill Road, Wong Nai Chung Road, Aberdeen Tunnel, Wong Chuk Hang Road and Ap Lei Chau Bridge Road.

#### Timetable

From Ap Lei Chau Estate	From Causeway Bay	Frequency minutes

## Daily

6.00 a.m. – 11.30 p.m.	6.30 a.m 12.00 midnight	10/15
------------------------	-------------------------	-------

#### Faretable

Air-conditioned

\$3.90 per single journey

(\$2.60 after passing through the Aberdeen Tunnel to Ap Lei Chau Estate)

(\$2.90 after passing through the Aberdeen Tunnel to Causeway Bay)

Non-air-conditioned

\$3.30 per single journey

(\$2.00 after passing through the Aberdeen Tunnel to Ap Lei Chau Estate)

(\$2.40 after passing through the Aberdeen Tunnel to Causeway Bay)

Journey time

23 minutes

Note

Additional air-conditioned buses may be deployed to supplement the scheduled buses.

#### Urban Route No. 96

#### Route---8.2 km

Ap Lei Chau (Lei Tung Estate) to Causeway Bay (Moreton Terrace): via Lei Tung Estate Road, Ap Lei Chau Drive, Ap Lei Chau Bridge Road, Wong Chuk Hang Road, Aberdeen Tunnel, Wong Nai Chung Road, Morrison Hill Road, Tin Lok Lane, Hennessy Road, Yee Wo Street and Tung Lo Wan Road.

Causeway Bay (Moreton Terrace) to Ap Lei Chau (Lei Tung Estate): via Tung Lo Wan Road, Moreton Terrace, Causeway Road, Irving Street, Pennington Street, Yee Wo Street, Hennessy Road, Canal Road bus only road, Canal Road East, Morrison Hill Road, Wong Nai Chung Road, Aberdeen Tunnel, Wong Chuk Hang Road, Ap Lei Chau Bridge Road, Ap Lei Chau Drive and Lei Tung Estate Road.

Timetable

From Lei Tung Estate From Causeway Bay Frequency minutes

Daily

5.54 a.m. - 12.00 midnight 6.24 a.m. - 12.30 a.m.

9/15

Faretable

Air-conditioned

\$4.10 per single journey

(\$2.60 after passing through the Aberdeen Tunnel to Lei Tung Estate)

(\$2.90 after passing through the Aberdeen Tunnel to Causeway Bay)

Non-air-conditioned

\$3.50 per single journey

(\$2.00 after passing through the Aberdeen Tunnel to Lei Tung Estate) (\$2.40 after passing through the Aberdeen Tunnel to Causeway Bay)

(#2.40 arter passing through the received runner to

Journey time

25 minutes

Note

Additional air-conditioned buses may be used to supplement this service.

#### Urban Route No. 97

## Route-10.5 km

Ap Lei Chau (Lei Tung Estate) to Central (Exchange Square): via Lei Tung Estate Road, Ap Lei Chau Drive, Ap Lei Chau Bridge Road, Wong Chuk Hang Road, Aberdeen Tunnel, Wong Nai Chung Road, Morrison Hill Road, Wan Chai Road, Fleming Road, Hennessy Road, Queensway, Queen's Road Central, Pedder Street, Connaught Place and Harbour View Street.

Central (Exchange Square) to Ap Lei Chau (Lei Tung Estate): via Connaught Road Central, Harcourt Road, Cotton Tree Drive slip road, Queensway, Rodney Street, Admiralty MTR Station (East), Drake Street, Tamar Street, Queensway, Hennessy Road, Fleming Road, Wan Chai Road, Morrison Hill Road, Wong Nai Chung Road, Aberdeen Tunnel, Wong Chuk Hang Road, Ap Lei Chau Bridge Road, Ap Lei Chau Drive and Lei Tung Estate Road.

#### Timetable

From Lei Tung Estate	From Central (Exchange Square)	r	Frequency minutes
	Mondays to Saturdays		
5.55 a.m 12.00 midnight	6.30 a.m 12,30 a.m.		5/10
	Sundays and Public Holidays		
5.48 a.m 12.00 midnight	6.24 a.m 12.30 a.m.		12

Air-conditioned

\$4.10 per single journey

(\$2.60 after passing through the Aberdeen Tunnel to Lei Tung Estate)

(\$2.90 after passing through the Aberdeen Tunnel to Central)

Journey time

30 minutes

#### Urban Route No. 97A

Route-2.7 km

Lei Tung Estate to Wong Chuk Hang: via Lei Tung Estate Road, Ap Lei Chau Drive, Ap Lei Chau Bridge Road, Wong Chuk Hang Road, \*(Ocean Park Road, Police School Road, Nam Long Shan Road, Wong Chuk Hang Road, Ap Lei Chau Bridge Road, Ap Lei Chau Drive and Lei Tung Estate Road).

\*Departures from Lei Tung Estate from 7.00 a.m. to 8.30 a.m. will detour via Wong Chuk Hang Estate.

Timetable

From Lei Tung Estate

Frequency minutes

Mondays to Saturdays
(No service on Sundays and Public Holidays)

7.00 a.m. - 9.00 a.m.

15

Faretable

Non-air-conditioned \$2.00 per single journey

Journey time

12 minutes

#### Urban Route No. 98

Route-2.9 km

Ap Lei Chau (Lei Tung Estate) to Aberdeen (Chengtu Road): via Lei Tung Estate Road, Ap Lei Chau Drive, Ap Lei Chau Bridge Road, Aberdeen Praya Road, flyover, Aberdeen Main Road, Lok Yeung Street and Chengtu Road.

Aberdeen (Chengtu Road) to Ap Lei Chau (Lei Tung Estate): via Chengtu Road, Aberdeen Bus Terminus, Aberdeen Main Road, Aberdeen Praya Road, Ap Lei Chau Bridge Road, Ap Lei Chau Drive and Lei Tung Estate Road.

Timetable

From Lei Tung Estate

From Aberdeen

Frequency minutes

Daily

5.00 a.m. - 11.30 a.m.

5.15 a.m. - 11.45 p.m.

5/8

Air-conditioned

\$2.50 per single journey

Non-air-conditioned

\$2.00 per single journey

Journey time

13 minutes

#### Urban Route No. 99

## Route-16.3 km

South Horizons to Sai Wan Ho Ferry: via Yi Nam Road, South Horizons Drive, Ap Lei Chau Bridge Road, Ap Lei Chau Drive, Lei Tung Estate Road, Ap Lei Chau Drive, Ap Lei Chau Bridge Road, Wong Chuk Hang Road, Aberdeen Tunnel, Wong Nai Chung Road, Morrison Hill Road, Leighton Road, Pennington Street, Yee Wo Street, Causeway Road, King's Road, Shau Kei Wan Road, Tai Hong Street, Lei King Road, Tai On Street and Sai Wan Ho Ferry Concourse access road.

Sai Wan Ho Ferry to South Horizons: via Sai Wan Ho Ferry Concourse access road, Tai On Street, Shau Kei Wan Road, King's Road, Kornhill Road, King's Road, Causeway Road, Irving Street, Pennington Street, Yee Wo Street, Hennessy Road, Canal Road bus only road, Canal Road East, Morrison Hill Road, Wong Nai Chung Road, Aberdeen Tunnel, Wong Chuk Hang Road, Ap Lei Chau Bridge Road, Ap Lei Chau Drive, Lei Tung Estate Road, Ap Lei Chau Drive, Ap Lei Chau Bridge Road, Yi Nam Road, South Horizons Drive and Yi Nam Road.

Timetable

From South Horizons

From Sai Wan Ho Ferry

Frequency

minutes

Mondays to Saturdays only (No service on Sundays and Public Holidays)

7.00 a.m. - 7.00 p.m.

8.00 a.m. - 7.00 p.m.

20

Faretable

Air-conditioned

Outward

Inward

Sai Wan Ho Ferry

\$6.00 King's Road under

South Horizons

\$6.00 After Aberdeen Tunnel

\$6.00 \$3.50 Sai Wan Ho Ferry

Tsing Fung Street flyover \$6.00 \$4.60 After Aberdeen Tunnel

\$6.00 \$4.60 \$2.60 South Horizons

Journey time 70 minutes

## Express Coach Route No. 260

#### Route—15.9 km

Central (Exchange Square) to Stanley Prison: via Conpaught Road Central, Edinburgh Place, Connaught Road Central, Harcourt Road, Cotton Tree Drive slip road, Queensway, Queen's Road East, Wong Nai Chung Road, Aberdeen Tunnel, Wong Chuk Hang Road, Island Road, Repulse Bay Road, Stanley Gap Road, Stanley Village Road and Tung Tau Wan Road.

Stanley Prison to Central (Exchange Square): via Tung Tau Wan Road, Stanley Village Road, Stanley Gap Road, Repulse Bay Road, Island Road, Wong Chuk Hang Road, Aberdeen Tunnel, Wong Nai Chung Road, Queen's Road East, Queensway, Queen's Road Central, Pedder Street, Connaught Road Central, Connaught Place, and Harbour View Street.

Time	ta	h	le

From Central (Bus Station)	From Stanley Prison	Frequency minutes
	Mondays to Saturdays	
7.15 a.m. – 7.33 p.m.	6.45 a.m. – 7.30 p.m.	12/15/18
	Sundays and Public Holidays	
8.10 a.m 7.30 p.m.	8.10 a.m 7.15 p.m.	20

## Faretable

Outward	Inward	
Stanley Prison	Central (Exchange Square)	
\$9.10 Repulse Bay	\$5.60 Repulse Bay	
\$9,10 \$5.60 Queen's Road East	\$9.10 \$9.10 Stanley Prison	
\$9.10 \$5.60 \$2.90 Central (Exchange Square)	-	

Journey time 48 minutes

#### Air-conditioned Bus Route No. 511

## Route-7.6 km

Central (HYF Central Ferry Piers) to Jardine's Lookout (Circular): via Road D3, Road D5, Harbour View Street, Connaught Road Central, Queen Victoria Street, Des Voeux Road Central, Queensway, Hennessy Road, Yee Wo Street, Tung Lo Wan Road, flyover, Tai Hang Road, Tai Hang Drive, Chun Fai Road, Moorsom Road, Perkins Road, Henderson Road, Mount Butler Road, Tai Hang Road, flyover, Gloucester Road, Harcourt Road, Cotton Tree Drive slip road, Lambeth Walk, Chater Road, Jackson Road, Connaught Road Central, Pedder Street, Connaught Place and Road D5.

#### Timetable

From Tai Hang Drive	From Central (Exchange Square)
Mondays to Saturd	lays
7.30 a.m.	9.30 а.т.
8.00 a.m.	10.45 a.m.
8.30 a.m.	12.00 noon
	2.30 p.m.
	3.45 p.m.
	5.15 p.m.
	6.30 p.m.

## Faretable

Outwara	Inwara
Central (HYF Central Ferry Piers)	Tai Hang Drive
\$5.30 Stewart Road	\$5.30 Gloucester Road
\$5.30 \$3.30 Tai Hang Drive	\$5.30 \$3.30 Central (HYF Central
	Ferry Piers)

Immand

Journey time 86 minutes

#### Urban Route No. 592

#### Route-93 km

Ap Lei Chau (South Horizons) to Causeway Bay: via Yi Nam Road, South Horizons Drive, Ap Lei Chau Bridge Road, Wong Chuk Hang Road, Aberdeen Tunnel, Wong Nai Chung Road, Morrison Hill Road, Tin Lok Lane, Hennessy Road, Yee Wo Street and Tung Lo Wan Road.

Causeway Bay to Ap Lei Chau (South Horizons): via Tung Lo Wan Road, Moreton Terrace, Causeway Road, Irving Street, Pennington Street, Yee Wo Street, Hennessy Road, Canal Road bus only lane, Canal Road East, Morrison Hill Road, Wong Nai Chung Road, Aberdeen Tunnel, Wong Chuk Hang Road, Ap Lei Chau Bridge Road, Yi Nam Road, South Horizons Drive and Yi Nam Road.

#### Timetable

From South Horizons	From Causeway Bay	Frequency minutes
	Mondays to Saturdays	
6.00 a.m 12.15 a.m.	7.40 a.m. – 12.40 p.m.	12/20
	Sundays and Public Holidays	
6.40 a.m 12.00 midnight	7.15 a.m. – 12.30 p.m.	15/20

#### Faretable

Air-conditioned bus

\$4.10 per single journey

(\$2.90 after passing through the Aberdeen Tunnel to Causeway Bay)

(\$2.60 after passing through the Aberdeen Tunnel to South Horizons)

Journey time

42 minutes

# Urban Route No. N72

#### Route-9.3 km

Wah Kwai to Causeway Bay (Hennessy Centre): via Tin Wan Praya Road, flyover, Shek Pai Wan Road, Aberdeen Praya Road, Wong Chuk Hang Road, Nam Long Shan Road, Wong Chuk Hang Bus Terminus, Nam Long Shan Road, Wong Chuk Hang Road, Aberdeen Tunnel, Wong Nai Chung Road, Morrison Hill Road, Tin Lok Lane, Hennessy Road, Yee Wo Street, Causeway Road, Irving Street, Pennington Street, Yee Wo Street and Hennessy Road.

Causeway Bay (Hennessy Centre) to Wah Kwai: via Hennessy Road, Canal Road bus only road, Canal Road East, Leighton Road, Morrison Hill Road, Wong Nai Chung Road, Aberdeen Tunnel, Wong Chuk Hang Road, Ocean Park Road, Police School Road, Nam Long Shan Road, Wong Chuk Hang Road, Aberdeen Praya Road, flyover, Aberdeen Main Road, Lok Yeung Street, Tung Sing Road, Aberdeen Main Road, Aberdeen Praya Road and Tin Wan Praya Road.

#### Timetable

From Wah Kwai	From Causeway Bay (Hennessy Centre) Datly	Frequency minutes
12.15 a.m 5.15 a.m.	12.53 a.m 5.23 a.m.	30

Faretable
Air-conditioned
\$6.10 per single journey

Journey time 24 minutes

#### Urban Route No. N90

Route-12.5 km

South Horizons to Central (Exchange Square): via South Horizons Drive, Ap Lei Chau Bridge Road, Ap Lei Chau Drive, Lei Tung Estate Road, Ap Lei Chau Drive, Ap Lei Chau Bridge Road, Wong Chuk Hang Road, Aberdeen Tunnel, Wong Nai Chung Road, Morrison Hill Road, Wan Chai Road, Fleming Road, Hennessy Road, Queensway, Queen's Road Central, Pedder Street, Connaught Place and Harbour View Street.

Central (Exchange Square) to South Horizons: via Connaught Road Central, Harcourt Road, Cotton Tree Drive slip road, Queensway, Rodney Street, Admiralty MTR Station (East), Drake Street, Tamer Street, Queensway, Hennessy Road, Fleming Road, Wan Chai Road, Morrison Hill Road, Wong Nai Chung Road, Aberdeen Tunnel, Wong Chuk Hang Road, Ap Lai Chau Bridge Road, Ap Lei Chau Drive, Lei Tung Estate Road, Ap Lei Chau Drive, Ap Lei Chau Bridge Road and South Horizons Drive.

Timetable

From South Harizons From Central Frequency (Exchange Square) minutes Daily

12.15 a.m. - 5.15 a.m. 12.30 a.m. - 5.15 a.m. 30

Faretable

Air-conditioned \$6.00 per single journey

Journey time

# (ii) CMB Hong Kong Local Routes

## CHINA MOTOR BUS COMPANY LIMITED SERVICES

## Urban Route No. 2

Route-11.1 km

Central (Macau Ferry) to Shau Kei Wan: via Macau Ferry Pier access road, Connaught Road Central, Harcourt Road, Cotton Tree Drive slip road, Queensway, Hennessy Road, Yee Wo Street, Causeway Road, King's Road, Shau Kei Wan Road, Aldrich Street and Nam On Street.

Shau Kei Wan to Central (Macau Ferry): via unnamed road, Name On Lane, Shau Kei Wan Road, King's Road, Kornhill Road, King's Road, Tung Lo Wan Road, Moreton Terrace, Causeway Road, Irving Street, Pennington Street, Yee Wo Street, Hennessy Road, Queensway, Des Voeux Road Central, Hillier Street, Connaught Road Central and Macau Ferry Pier access road.

Timetable

From Central (Macau Ferry)

From Shau Kei Wan

Frequency minutes

Daily

6.50 a.m. - 1.00 a.m.

6.00 a.m. - 12 midnight

10/15

Faretable

\$2.30 per single journey

Journey time 48 minutes

## Urban Route No. 2A

# Route-8.7 km

Yiu Tung Estate to Wan Chai Ferry: via Yiu Hing Road, Sun Sing Street, Sai Wan Ho Street, Holy Cross Path, Shau Kei Wan Road, King's Road, Kornhill Road, King's Road, Causeway Road, Irving Street, Pennington Street, Yee Wo Street, Hennessy Road, Fleming Road, flyover, Wan Chai Ferry Bus Terminus access road.

Wan Chai Ferry to Yiu Tung Estate: via Wan Chai Ferry Bus Terminus access road, flyover, Fleming Road, Hennessy Road, Yee Wo Street, Causeway Road, King's Road, Kornhill Road, King's Road, Shau Kei Wan Road, Tai Hong Street, Lei King Road, Tai On Street, Shau Kei Wan Road, Holy Cross Path, Hing Man Street, Hoi An Street, Sun Sing Street and Yiu Hing Road.

Timetable

 From Yiu Tung Estate
 From Wan Chai Ferry
 Frequency minutes

 Daily
 6.00 a.m. - 12.24 a.m.
 6.35 a.m. - 1.05 a.m.
 12/15

Faretable

\$2.20 per single journey

Journey time

## Urban Route No. 2M

Route-2.6 km

Yiu Tung Estate to Shau Kei Wan (Circular): via Yiu Hing Road, Nam Hong Street, Shau Kei Wan Road, Aldrich Street, Nam On Street, Shau Kei Wan bus terminus, unnamed road, Nam On Lane, Shau Kei Wan Road, Sun Sing Street and Yiu Hing Road.

Timetable

From Yiu Tung Estate

Frequency minutes

Daily

6.15 a.m. - 7.50 p.m.

7/10

Faretable

\$2.20 per single journey (Yiu Tung Estate to Shau Kei Wan \$2.20) (Shau Kei Wan to Yiu Tung Estate \$2.20)

Journey time
15 minutes

#### Mid-levels Route No. 3

# Route-5.7 km

Central (Rumsey Street) to Pokfield Road: via Pier Road, Gilman Street, Connaught Road Central, Harcourt Road, Cotton Tree Drive, Kennedy Road, Upper Albert Road, Caine Road, Bonham Road and Pok Fu Lam Road.

Pokfield Road to Central (Rumsey Street): via Pok Fu Lam Road, flyover, Bonham Road, Park Road, Robinson Road, Garden Road, Des Voeux Road Central, Wing Wo Street, Connaught Road Central and Rumsey Street.

Timetable

From Central (Rumsey Street)	From Pokfield Road	Frequency minutes
	Mondays to Saturdays	
6.30 a.m. – 11.42 p.m.	*6.57 a.m. – 11.15 p.m.	9/20
	Sundays and Public Holidays	
6.30 a.m 11.42 p.m.	7.00 a.m. + 11.15 p.m.	5/20

\*Additional departure will be operated from Pokfield Road Terminus at around 8.00 a.m. daily (except Sundays and Public Holidays)

## Faretable

\$3.40 per single journey

(From Park Road to Central (Rumsey Street): \$2.80)

Journey time

#### Mid-levels Route No. 3A

## Route--6.4 km

Central (HYF Central Ferry Piers) to Felix Villas: via Road D3, Road D5, Harbour View Street, Connaught Road Central, Jubilee Street, Queen's Road Central, Queen's Road West, Pok Fu Lam Road and Mount Davis Road.

Felix Villas to Central (HYF Cental Ferry Piers): via Mount Davis Road, Pok Fu Lam Road, Second Street, Water Street, Des Voeux Road West, Connaught Road West, Connaught Road Central, Harbour View Street and Road D5.

#### Timetable

From Central (HYF Central Ferry Piers)	From Felix Villas	Frequency minutes
M	ondays to Fridays	
7.15 a.m. – 7.45 a.m. 5.45 p.m. – 6.45 p.m.	7.15 a.m. – 9.15 a.m. 3.15 p.m. – 5.15 p.m.	30/60 30/60
	Saturdays	
7.15 a.m. – 7.45 a.m.	7.15 a.m. – 9.15 a.m.	30/60
7.25 a.m.	School days only	
(No Service on	Sundays and Public Holidays)	

Faretable

\$3.40 per single journey

(From Pok Fu Lam Road to Central: \$3.10) (From Des Voeux Road West to Central: \$2.30)

Journey time 25 minutes

#### Southern Route No. 4

## Route-9.3 km

Central (HYF Central Ferry Piers) to Wah Fu (South): via Road D3, Road D5, Harbour View Street, Connaught Road Central, Jubilee Street, Queen's Road Central, Queen's Road West, Pok Fu Lam Road, Shek Pai Wan Road, Wah Fu Road, Waterfall Bay Road\* and Wah Fu Road.

Wah Fu (South) to Central (HYF Central Ferry Piers): via Wah Fu Road, Shek Pai Wan Road, Pok Fu Lam Road, Second Street, Water Street, Des Voeux Road West, Connaught Road West, Connaught Road Central, Connaught Place and Road D5.

# Timetable

From Central (HYF Central Ferry Pa	iers) From Wah Fu (South)	Frequency minutes
	Daily	
6.00 a.m. – 12.30 a.m.	5.30 a.m 11.45 p.m.	5/10

<sup>\*</sup>Journeys from Central between 5.55 a.m. and 9.00 a.m. do not operate via Waterfall Bay Road

Outward Inward

Central (HYF Central Ferry Piers) Wah Fu (South) \$3.40 Queen Mary Hospital \$3.40 \$3.10 Wah Fu (South) \$3.40 Queen Mary Hospital \$3.40 \$3.10 Des Voeux Ro \$3.10 Des Voeux Road West \$3.40 \$3.10 \$2.30 Central (HYF Central Ferry Piers)

Journey time 30 minutes

# Urban Route No. 8

## Route—12 km

Siu Sai Wan to Wan Chai Ferry Pier: via Siu Sau Wan Road, Chai Wan Road, Island Eastern Corridor slip road, Ning Foo Street, Lee Chung Street, Hong Man Street, Chai Wan Road, Shau Kei Wan Road, King's Road, Kornhill Road, King's Road, Causeway Road, Irving Street, Pennington Street, Yee Wo Street, Hennessy Road, Fleming Road, flyover and Wan Chai Ferry Bus Terminus access road.

Wan Chai Ferry Pier to Siu Sai Wan: via Wan Chai Ferry Bus Terminus access Road, flyover, Fleming Road, Hennessy Road, Yee Wo Street, Causeway Road, King's Road, Kornhill Road, King's Road, Shau Kei Wan Road, Chai Wan Road, Island Eastern Corridor slip road, Ning Foo Street, Chai Wan MTR Bus Station, Kut Shing Street, Chai Wan Road, Wing Tai Road, Ka Yip Street, Sheung On Street, Chai Wan Road and Siu Sai Wan Road.

#### Timetable

From Siu Sai Wan From Wan Chai Ferry Frequency minutes

Daily

5.30 a.m. -- 12.00 midnight 6.15 a.m. - 12.45 a.m. 6/10

Faretable

(Fare to be charged on air-conditioned buses are shown in brackets)

Inward Outward

Siu Sai Wan Wan Chai Ferry \$2.70 Shau Kei Wan (Aldrich Street) \$2.70 North Point (Shu Kuk Street) (\$3.50)(\$3.50)\$2.70 \$2.20 Wan Chai Ferry \$2..70 \$2.20 Siu Sai Wan (\$3.50) (\$3.10)

(\$3.50) (\$3.10)

Journey time 55 minutes

#### Southern Route No. 9

## Route-11.6 km

Shau Kei Wan to Shek O: via unnamed road, Nam On Lane, Shau Kei Wan Road, Chai Wan Road, Tai Tam Road and Shek O Road (terminating at the Public Car Park on Saturday afternoons, Sundays and Public Holidays only --- May to September).

Shek O to Shau Kei Wan; via Shek O Road, Tai Tam Road, Chai Wan Road, Shau Kei Wan Road, Aldrich Street and Nam On Street.

Timetable

From Shau Kei Wan From Shek O Frequency minutes

Mondays to Saturdays

6.00 a.m. – 11.00 p.m. 6.30 a.m. – 11

6,30 a.m. – 11.30 p.m.

15/30

Sundays and Public Holidays

(terminating at the Public Car Park - May to September only)

6,00 a.m. - 11.30 p.m.

6.30 a.m. - 12.00 midnight

30/60

Special service to and from Big Wave Bay via Big Wave Bay Road throughtout the year:-

Mondays to Saturdays only

From Shau Kei Wan 7.00 a.m., 8.00 a.m. and 6.30 p.m.

From Shek O

3.42 p.m.

Additional journeys may be operated on Sundays and Public Holidays to meet traffic requirements (weather permitting)

Faretable

| Outward | Inward | Inward | Shau Kei Wan | Shek O | Shek O | Road | Shek O | Shek

Journey time 30 minutes

## Urban Route No. 10

## Route-11.1 km

North Point Ferry to Kennedy Town: via Kam Hong Street, King's Road, Causeway Road, Leighton Road, Morrison Hill Road, Queen's Road East, Queensway, Des Voeux Road Central, Queen Victoria Street Queen's Road Central, Queen's Road West, Belcher's Street and Victoria Road.

Kennedy Town to North Point Ferry: via Victoria Road, Belcher's Street, Queen's Road West, Hill Road, Des Voeux Road West, Connaught Road West, Connaught Road Central, Cleverly Street, Des Voeux Road Central, Chater Road, Murray Road, Queensway, Queen's Road East, Morrison Hill Road, Leighton Road, Pennington Street, Yee Wo Street, Causeway Road, King's Road, Shu Kuk Street and Harbour Parade.

#### Timetable

From North Point Ferry	From Kennedy Town	Frequency minutes
	Mondays to Saturdays	
5.30 a.m. – 12.00 midnight	6.25 a.m. – 12.50 a.m.	6/10
	Sundays and Public Holidays	
5.30 a.m 12.00 midnight	6.25 a.m 12.50 a.m.	6/10

#### Faretable

\$2.30 per single journey

Journey time

# Urban Limited Stop Route No. 10A

#### Route-6.3 km

City Garden to Central (Gilman Street): via Electric Road, Java Road, Kam Hong Street, King's Road, Tsing Fung Street flyover, Victoria Park Road, Gloucester Road, Harcourt Road, Cotton Tree Drive slip road, Lambeth Walk, Murray Road, Chater Road, Jackson Road, Connaught Road Central and Gilman Street.

Central (Gilman Street) to North Point Ferry: via Gilman Street, Des Voeux Road Central, Chater Road, Murray Road, Queensway, Rodney Street, Admiralty MTR Station (East), Drake Street, Tamar Street, Queensway, Hennessy Road, Fenwick Street, Lockhart Road, Arsenal Street, flyover, Gloucester Road, Fleming Road, Convention Avenue, Hung Hing Road, Hung Hing Road flyover, Victoria Park Road, Wing Hing Street, King's Road, Shu Kuk Street and Harbour Parade.

Timetable		
From City Garden	From Central	Frequency minutes
	Mondays to Fridays	
6.48 a.m 9.26 a.m.	<del></del>	8/16
_	4.30 p.m. – 7.00 p.m.	12/15
-	Saturdays only (No Service on Sundays and Public Holidays)	
6.48 a.m 9.26 a.m.	<del></del>	8/16
<del></del>	12.50 p.m 2.42 p.m.	12/15

#### Faretable

Ouiwara	Inwara
City Garden	Central (Gilman Street)
\$3.00 Excelsior Hotel	\$3.00 North Point (Wing Hing Street)
\$3.00 \$2.50 Central (Gilman Street)	\$3.00 \$2.30 North Point Ferry
No half fare for children	

Journey time 23 minutes

## Mid-levels Route No. 11A

# Route-3.4 km

Lai Tak Tsuen to Wan Chai Ferry: via Lai Tak Tsuen Road, Tai Hang Road, Tung Lo Wan Road, Moreton Terrace, Causeway Road, Leighton Road, Pennington Street, Yee Wo Street, Hennessy Road, Fleming Road, flyover and Wan Chai Ferry Bus Terminus access road.

Wan Chai Ferry to Lai Tak Tsuen: via Wan Chai Ferry Bus Terminus access road, flyover, Fleming Road, Hennessy Road, Yee Wo Street, Tung Lo Wan Road, flyover, Tai Hang Road and Lai Tak Tsuen Road.

-				
77.	me	tri.	h/	0

From Lai Tak Tsuen	From Wan Chai Ferry	Frequency minutes
	Mondays to Saturdays	
6.30 a.m 12.00 midnight.	6.50 a.m. – 12.20 a.m.	10/20
	Sundays and Public Holidays	
6.30 a.m. – 12.00 midnight	6.50 a.m 12.20 a.m.	15/20

\$2.20 per single journey

Journey time

17 minutes

#### Mid-levels Route No. 13

#### Route-5.3 km

Central (Star Ferry) to Kotewall Road: via Edinburgh Place, Connaught Road Central, Harcourt Road, Cotton Tree Drive, flyover, Queensway, Queen's Road Central, D'Aguilar Street, Wellington Street, Lyndhurst Terrace, Hollywood Road, Arbuthnot Road, Caine Road, Bonham Road, Park Road, Lyttelton Road, Oakland Avenue and Kotewall Road.

Kotewall Road to Central (Star Ferry): via Kotewall Road, Oakland Avenue, Lyttelton Road, Park Road, Robinson Road, Castle Road, Caine Road, Arbuthnot Road, Wyndham Street, Lower Albert Road, Ice House Street, Queen's Road Central, Pedder Street, Connaught Road Central and Edinburgh Place.

## Timetable

From Central (Star Ferry)	From Kotewall Road	Frequency minutes
	Mondays to Saturdays	
6.40 a.m. – 11.05 p.m.	7.05 a.m. – 11.32 p.m.	8/20
	Sundays and Public Holidays	
7.00 a.m 11.07 p.m.	7.25 a.m 11.32 p.m.	12/20

#### Faretable

\$2.80 per single journey (From Park Road to Kotewall Road: \$2.20)

Journey time

25 minutes

#### Southern Route No. 14

#### Route-14.1 km

Sai Wan Ho Ferry to Stanley Fort: via Sai Wan Ho Ferry Concourse access road, Tai On Street, Shau Kei Wan Road, Chai Wan Road, Tai Tam Road, Stanley Village Road and Wong Ma Kok Road.

Stanley Fort to Sai Wan Ho Ferry: via Wong Ma Kok Road, Stanley Village Road, Tai Tam Road, Chai Wan Road, Shau Kei Wan Road, Tai Hong Street, Lei King Road, Tai On Street and Sai Wan Ho Ferry Concourse access road.

## Timetable

From Sai Wan Ho Ferry	From Stanley Fort	Frequency minutes
	Mondays to Saturdays	
6.00 a.m 11.30 p.m.	6.45 a.m 12.15 a.m.	20/30
	Sundays and Public Holidays	
6.00 a.m 11.30 p.m.	6.45 a.m. – 12.15 a.m.	20

On school days only, departures from Sai Wan Ho Ferry at 6.50 a.m. and 7.50 a.m. operate via Tung Wan Road and observe the bus stops along the road.

Additional journeys may be operated form May to October betwen Shau Kei Wan and Turtle Cove only to meet passenger traffic demand (weather permitting).

#### Faretable

Outward	Inward
Sai Wan Ho Ferry	Stanley Fort
\$3.40 Tai Tam Reservoir/Turtle Cover	\$3.40 Tai Tam Reservoir/Turtle Cover
\$5.00 \$3.40 Stanley Fort	\$5.00 \$3.40 Tai Tam Road/Chai Wan
	Road
	\$5.00 \$3.40 \$2.20 Sai Wan Ho Ferry

\$2.00 for journeys between Stanley Village and Stanley Fort

Journey time

37 minutes

#### Mid-levels Route No. 15

## Route-13.1 km

Central (Exchange Square) to The Peak: via Connaught Road Central, Edinburgh Place, Connaught Road Central, Harcourt Road, Cotton Tree Drive slip road, Queensway, Queen's Road East, Stubbs Road, \*(Peak Road, Guildford Road, Mansfield Road, Guildford Road) and Peak Road.

The Peak to Central (Exchange Square): via Peak Road, \*(Guildford Road, Mansfield Road, Guildford Road, Peak Road,) Stubbs Road, Queen's Road East, Queensway, Queen's Road Central, Pedder Street, Connaught Place and Harbour View Street.

## Timetable

From Central (Exchange square)		From The Peak	Frequency
	•		minutes

# Daily

6.15 a.m 6.30 p.m.	7.00  a.m. - 7.15  p.m.	13/20
*6.30 p.m 11.00 p.m.	*7.15 p.m. – 11.45 p.m.	30

\*Not operated via Guildford Road and Mansfield Road during these periods and on Sundays and Public Holidays.

Additional journeys may be operated on Sundays and Public Holidays to meet traffic requirements (weather permitting).

## Faretable

Non Air-conditioned bus service

Outward	In	ward
Central (Exchange Square) \$4.00 Wan Chai Gap \$5.50 \$4.00 The Peak	The Peak \$4.00 Wan Chai \$5.50 \$4.00 Sn \$5.50 \$4.00 \$3 \$5.50 \$4.00 \$3	ubbs Road .40 Queen's Road East

#### Air-conditioned bus service

Outward	Inward
Central (Exchange Square) \$5.50 Wan Chai Gap \$7.50 \$5.50 The Peak	The Peak \$5.50 Wan Chai Gap \$7.50 \$5.50 Stubbs Road \$7.50 \$5.50 \$4.00 Queen's Road East \$7.50 \$5.50 \$4.00 \$2.60 Central (Exchange Square)

Journey time
33 minutes

## Recreation Route No. 15A

Route-12.7 km

North Point Ferry to The Peak: via Kam Hong Street, King's Road, Causeway Road, Leighton Road, Irving Street, Pennington Street, Yee Wo Street, Hennessy Road, Canal Road bus only road, Canal Road East, Leighton Road, Morrison Hill Road, Queen's Road East, Stubbs Road and Peak road.

The Peak to North Point Ferry: via Peak Road, Stubbs Road, Queen's Road East, Morrison Hill Road, Tin Lok Lane, Hennessy Road, Yee Wo street, Causeway Road, King's Road, Shu Kuk Street and Harbour Parade.

Timetable

From North Point Ferry From The Peak Frequency

Mid-Autumn Festival only

8.00 p.m. – 4.00 a.m. 8.50 p.m. – 4.50 a.m.

10/20

Frequency and hours of operation may be adjusted to suit traffic requirements

Faretable

\$7.00 per single journey \$8.00 per single journey after 12.00 midnight (From Morrison Hill Road to North Point Ferry: \$2.30) No half fare for children

Journey time 38 minutes

# Recreation Route No. 15B

## Route-10.3 km

Tin Hau MTR Station to The Peak: via Ngan Mok Street, Lau Li Street, King's Road, Causeway Road, Leighton Road, Irving Street, Pennington Street, Yee Wo Street, Hennessy Road, Canal Road bus only road, Canal Road East, Leighton Road, Morrison Hill Road, Queen's Road East, Stubbs Road and Peak Road.

The Peak to Tin Hau MTR Station: via Peak Road, Stubbs Road, Queen's Road East, Morrison Hill Road, Tin Lok Lane, Hennessy Road, Yee Wo Street, Causeway Road and Hing Fat Street.

Timetable

From Tin Hau MTR Station

From The Peak

Frequency minutes

Sundays and Public Holidays only (weather permitting)

10.00 a.m. - 7.00 p.m.

10.40 a.m. - 7.40 p.m.

20

Frequency and hours of operation may be adjusted to suit traffic requirements

Faretable

\$6.60 per single journey

(From Wan Chai Gap to The Peak: \$4.00)

(From Stubbs Road to Tin Hau MTR Station: \$2.30)

No half fare for children

Journey time

35 minutes

#### Recreation Route No. 15M

Route-10.5 km

Admiralty MTR Station (East) to The Peak: via Drake Street, Tamar Street, Queensway, Queen's Road East, Stubbs Road and Peak Road.

The Peak to Admiralty MTR Station (East): via Peak Road, Stubbs Road, Queen's Road East, Morrison Hill Road, Leighton Road, Canal Road West, Canal Road flyover, Gloucester Road, Harcourt Road and Rodney Street.

Timetable

From Admiralty MTR Station (East)

From The Peak

Frequency minutes

Chung Yeung Festival only

8.00 a.m. - 6.15 p.m.

8.45 a.m. - 7.00 p.m.

15/20

Frequency and hours of operation may be adjusted to suit traffic requirements

Faretable

\$7.00 per single journey

(Gloucester Road outside Wan Chai Police Station to Admiralty MTR Station (East): \$2.30)

No half fare for children

Journey time

38 minutes

# Urban Limited Stop Route No. 18

Route-10.1 km

North Point (Healthy Street Central) to West Point (Holland Street): via Healthy Street Central, King's Road, Tsing Fung Street flyover, Victoria Park Road, Gloucester Road, Tonnochy Road flyover, Harbour Road, Fenwick Pier street, flyover, Harcourt Road, Cotton Tree Drive Slip Road, Cotton Tree Drive, Queensway, Des Voeux Road Central, Hillier Street, Connaught Road Central, Connaught Road West, Des Voeux Road West, Queen's Road West, Belcher's Street and Holland Street.

West Point (Holland Street) to North Point (Healthy Street Central): via Holland Street, Kennedy Town Praya, Sands Street, Belcher's Street, Queen's Road West, Hill Road, Des Voeux Road West, Connaught Road West, Connaught Road Central, Cleverly Street, Des Voeux Road Central, Pedder Street, Connaught Road Central, Harcourt Road, Gloucester Road, Convention Avenue, Hung Hing Road, flyover, Gloucester Road, Victoria Park Road, Wing Hing Street, King's Road, Tin Chiu Street, Java Road, Man Hong Street, Healthy Street West, Pak Fuk Road and Healthy Street Central.

## Timetable

From West Point (Holland Street)	Frequency minutes
Mondays to Fridays	
7.10 a.m 7.00 p.m.	10/13
Saturdays only	
7.00 a.m. – 2.30 p.m.	10/15
	(Holland Street) Mondays to Fridays 7.10 a.m. – 7.00 p.m. Saturdays only

(No services on Sundays and Public Holidays)

## Faretable

		Outward			Inward
\$3.40	Glouce	ealthy Street Central) ester Road o/s Excelsior Hotel Des Voeux Road Central o/s Hong Kong Bank HQs	\$3.40	Wing I	olland Street) Hing Street North Point (Healthy Street Central)
\$3.40	\$3.00	\$2.30 West Point (Holland Street)			

No half fare for children

Journey time

48 minutes

# Mid-levels Route No. 19

# Route-6.1 km

North Point Ferry to Tai Hang Road: via Kam Hong Street, King's Road, Tung Lo Wan Road, Moreton Terrace, Causeway Road, Leighton Road, Wong Nai Chung Road, Sing Woo Road, Blue Pool Road and Tai Hang Road.

Tai Hang Road to North Point Ferry: via Tai Hang Road, Blue Pool Road, Sing Woo Road, King Kwong Street, Shan Kwong Road, Wong Nai Chung Road, Morrison Hill Road, Tin Lok Lane, Hennessy Road, Yee Wo Street, Causeway Road, King's Road, Shu Kuk Street and Harbour Parade.

## Timetable

From North Point Ferry	From Tai Hang Road	Frequency minutes
	Mondays to Saturdays	
6.30 a.m. – 12.00 midnight	7.00 a.m 12.30 a.m.	10/20
	Sundays and Public Holidays	
6.30 a.m 11.50 p.m.	7.00 a.m 12.20 a.m.	15/20

Outward

Inward

North Point Ferry \$3.40 Wong Nai Chung Road \$3.40 \$2.30 Tai Hang Road Tai Hang Road \$3.40 King Kwong Street \$3.40 \$2.30 North Point Ferry

Journey time
33 minutes

# Urban Limited Stop Route No. 20

## Route---11.25 km

Shau Kei Wan to Central (Wing Wo Street): via unnamed road, Nam On Lane, Shau Kei Wan Road, King's Road, Kornhill Road, King's Road, Tsing Fung Street flyover, Victoria Park Road, Gloucester Road, Harcourt Road, Cotton Tree Drive Slip road, Cotton Tree Drive, Queensway, Des Voeux Road Central and Wing Wo Street.

Central (Wing Wo Street) to Shau Kei Wan: via Wong Wo Street, Connaught Road Central, Rumsey Street, Des Voeux Road Central, Chater Road, Murray Road, Queensway, Rodney Street, Admiralty MTR Station (East), Drake Street, Tamar Street, Queensway, Hennessy Road, Fenwick Street, Lockhart Road, Arsenal Street, flyover, Gloucester Road, Fleming Road, Convention Aveune, Hung Hing Road, Hung Hing Road flyover, Victoria Park Road, Wing Hing Street, King's Road, Shau Kei Wan Road, Aldrich Street and Nam On Street.

#### Timetable

From Shau Kei Wan	From Central (Wing Wo Street)	Frequency minutes
	Mondays to Saturdays	
7.00 a.m. – 11.00 p.m.	7.35 a.m. – 11.45 p.m.	15/20
	Sundays and Public Holidays	
7.00 a.m 11.00 p.m.	7.45 a.m. – 11.45 p.m.	15

# Faretable

Outward	Inward
Shau Kei Wan	Central (Wing Wo Street)
\$3.40 North Point (Kam Hong Street)	\$3.40 North Point (Wing Hing Street)
\$3.40 \$3.00 Excelsior Hotel	\$3.40 \$2.30 Shau Kei Wan
\$3.40 \$3.00 \$2.50 Central (Wing Wo Street)	

No half fare for children

Journey time 35 minutes

# Urban Limited Stop Route No. 21

# Route-20 km

Central (Exchange Square) to Taikoo Shing (Circular): via Connaught Road Central, Queen Victoria Street, Des Voeux Road Central, Charter Road, Murray Road, Queensway, Rodney Street, Admiralty MTR Station (East), Drake Street, Tamar Street, Queensway, Hennessy Road, Fenwick Street, Lockhart Road, Arsenal Street, flyover, Gloucester Road, Fleming Road, Convention Avenue, Hung Hing Road, Hung Hing Road flyover, Victoria Park Road, Wing Hing Street, King's Road, Kornhill Road, King's Road, Taikoo Shing Road, Tai Mou Avenue, Taikoo Wan Road, Tai Wing Avenue, Taikoo Shing Road, Kornhill Road, King's Road, Tsing Fung Street flyover, Victoria Park Road, Gloucester Road, Harcourt Road, Cotton Tree Drive, flyover, Queensway, Queen's Road Central, Pedder Street, Connaught Place and Harbour View Street.

Orre	1	7
TIMO		

From Taikoo Shing	From Central (Exchange Square)	Frequency minutes
	Mondays to Saturdays	
6.30 a.m. ~ 7.42 a.m.	7.12 a.m. – 10.30 p.m. *11.30 p.m. – 11.30 p.m.	12/20 15
	Sundays and Public Holidays	
6.30 a.m. – 7.42 a.m.	7.12 a.m 10.50 p.m. *10.50 p.m 11.30 p.m.	12/20 20

<sup>\*</sup>Journeys operated from Central to Taikoo Shing only

Outward	Inward
Taikoo Shing	Central (Exchange Square)
\$3.40 North Point (Kam Hong Street)	\$3.40 North Point (Wing Hing Street)
\$3.40 \$3.00 Excelsior Hotel	\$3,40 \$2.30 Taikoo Shing
\$3.40 \$3.00 \$2.50 Central (Exchange Square)	_
No half fare for children	

No half fare for children

Journey time 80 minutes

# Urban Limited Stop Route No. 22

#### Route-12.5 km

Yiu Tung Estate to Central (Rumsey Street): via Yiu Hing Road, Wai Hang Street, Tai Cheong Street, Shaukeiwan Road, King's Road, Kornhill Road, King's Road, Tsing Fung Street flyover, Victoria Park Road, Gloucester Road, Harcourt Road, Cotton Tree Drive slip road, Lambeth Walk, Chater Road, Jackson Road, Connaught Road Central, Connaught Place, Road D5, Road D3, Road D5, Harbour View Street, Connaught Road Central and Rumsey Street.

Central (Rumsey Street) to Ylu Tung Estate: via Pier Road, Gilman Street, Connaught Road Central, Harbour View Street, Road D5, Road D3, Road D5, Harbour View Street, Connaught Road Central, Queen Victoria Street, Des Voeux Road Central, Chater Road, Murray Road, Queensway, Rodney Street, Admiralty MTR Station (East), Drake Street, Tamar Street, Queensway, Hennessy Road, Fenwick Street, Lockhart Road, Arsenal Street, flyover, Gloucester Road, Fleming Road, Convention Avenue, Hung Hang Road, Hung Hing Road flyover, Victoria Park Road, Wing Hing Street, King's Road, Shaukeiwan Road, Tai Hong Street, Lei King Road, Tai On Street, Shing On Street and Yiu Hing Road.

Timetable

From Yiu Tung Estate From Central (Rumsey Street) Frequency minutes

Mondays to Saturdays

6.10 a.m. - 6.15 p.m. 7.00 a.m. - 7.05 p.m. 15/20

(No Service on Sundays and Public Holidays)

Frequency

#### **Foretable**

Outward Inword

Yiu Tung Estate Central (Rumsey Street) \$3.40 North Point (Kam Hong Street)

North Point (Wing Hing Street) \$3.00 Excelsior Hotel \$3.40 \$3.40 S2.30 Yiu Tung Estate

\$3.40 \$3.00 \$2.50 Central (Rumsey Street)

No half fare for children

Journey time

55 minutes

#### Mid-levels Route No. 23

#### Route-9.8 km

North Point Ferry to Pokfield Road; via Kam Hong Street, King's Road, Causeway Road, Irving Road, Pennington Street, Yee Wo Street, Hennessy Road, Queensway, Cotton Tree Drive. Kennedy Road, Upper Albert Road, Caine Road, Bonham Road and Pok Fu Lam Road.

Pokfield Road to North Point Ferry: via Pok Fu Lam Road, flyover, Bonham Road, Park Road, Robinson Road, Garden Road, flyover, Queensway, Hennessy Road, Yee Wo Street, Causeway Road, King's Road, Shu Kuk Street and Harbour Parade.

From Pokfield Road

#### Timetable

From North Point Ferry

	minu	ites
Мо	ondays to Saturdays	
6.25 a.m. – 12.00 midnight	7.15 a.m. – 12.45 a.m.	/14
Sunda	ys and Public Holidays	
6.25 a.m 12.00 midnight	7.15 a.m. – 12.45 a.m.	/15
Faretable		
Outward	Inward	
Air-conditioned bus services		
North Point Ferry	Pokfield Road	
\$5.40 Causeway Bay (Yee Wo Street)		m)
\$5.40 \$4.60 Pokfield Road	\$5.40 \$3.10 North Point Ferry	
Non air-conditioned bus services		
North Point Ferry	Pokfield Road	

North Point Ferry \$3.90 Causeway Bay (Yee Wo Street)

\$3.90 Queensway (Admiralty MTR Station)

\$3.90 \$3.40 Pokfield Road \$3.90 \$2.30 North Point Ferry

Journey time 48 minutes

# Mid-levels Route No. 23A

# Route-14.6 km

Lai Tak Tsuen to Seymour Road (Circular): via Lai Tak Tsuen Road, Tai Hang Road, Tung Lo Wan Road, Moreton Terrace, Causeway Road, Leighton Road, Irving Street, Pennington Street, Yee Wo Street, Hennessy Road, Queensway, Queen's Road Central, D'Aguilar Street, Wellington Street, Lyndhurst Terrace, Hollywood Road, Arbuthnot Road, Caine Road, Seymour Road, Robinson Road, Garden Road, Lower Albert Road, Ice House Street, (Chater Road, Murray Road)\*, Queensway, Hennessy Road, Yee Wo Street, Tung Lo Wan Road, flyover, Tai Hang Road and Lai Tak Tsuen Road.

<sup>\*</sup>Journeys to Queensway will be diverated via Des Voeux Road Central on Sundays and Public Holidays

# Timetable

From Lat Tak Isuen	minutes
Mondays to Saturdays	
6.24 a.m 7.32 p.m.	14/20
Sundays and Public Holidays	
6.30 a.m 7.35 p.m.	15/20

27....

# Faretable

Lai Tak Tsuen

\$2.80 Caine Road (Caritas Centre)

\$2.80 \$2.80 Robinson Road/Garden Road

— \$2.80 \$2.80 Stewart Road

\$2.80 \$2.80 \$2.30 Lai Tak Tsuen

## Journey time

78 minutes

# Mid-levels Route No. 23B

# Route-9.3 km

Lai Tak Tsuen to Park Road (Circular): via Lai Tak Tsuen Road, Tai Hang Road, Moreton Terrace, Causeway Road, Irving Street, Pennington Street, Yee Wo Street, Hennessy Road, Queensway, Cotton Tree Drive, Kennedy Road Upper Albert Road, Caine Road, Bonham Road, Park Road, Robinson Road, Castle Road, Caine Road, Upper Albert Road, Garden Road, flyover, Cotton Tree Drive, Lambeth Walk, Murray Road, Queensway, Hennessy Road, Yee Wo Street, Tung Lo Wan Road, flyover, Tai Hang Road and Lai Tak Tsuen Road.

## Timetable

From Lai Tak Tsuen	Frequency minutes
Daily	
*6.37 a.m 7.17 a.m. 7.35 a.m 11.20 p.m.	8 12/20

<sup>\*</sup>Journeys will be operated from North Point Ferry Bus Terminus via Kam Hong Street, King's Road, Causeway Road and Irving Street on their journeys to Mid-levels on Mondays to Saturdays except Sundays and Public Holidays.

# Faretable

North 1	Point Fe	тту					
_	Lai Tai	k Tşuen					
\$3.90	\$3.90	Yee W	o Street				
\$3.90	\$3.90	\$3.40	Bonhar	n Road/	Netherso	ole Hosp	ital
\$3.90	\$3.90		\$3.90				
_	_	\$3.90	\$3.90	Caine l	Road opp	posite C	aritas
_			\$3.90	\$3.90	\$3,40	Stewar	t Road
	_	_	\$3.90	\$3.90	\$3.40	\$2.30	Lai Tak Tsuen

# Journey time

1 70 minutes

## Mid-levels Route No. 25

Route-8.6 km

Central (HYF Central Ferry Piers) to Tin Hau Temple Road (Circular): via Road D3, Road D5, Harbour View Street, Connaunght Road Central, Queen Victoria Street, Des Voeux Road Central, Queensway, Hennessy Road, Yee Wo Street, Causeway Road, Hing Fat Street, Tin Hau MTR bus station, King's Road, Ngan Mok Street, Lau Li Street, King's Road, Tin Hau Temple Road, Braemar Hill Road, Hau Yuen Path, Braemar Hill Bus Terminus, Braemar Hill Road, Cloud View Road, Tin Hau Temple Road, Tung Lo Wan Road, Moreton Terrace, Causeway Road, Irving Street, Pennington Street, Yee Wo Street, Hennessy Road, Queensway, Queen's Road Central, Pedder Street, Connaught Place and Road D5.

#### Timetable

From Central (HYF Central Ferry Piers)	Frequency minutes
Mondays to Saturdays	
6.30 a.m. – 11.00 p.m. *11.00 p.m. – 11.30 p.m.	8/15 15
Sundays and Public Holidays	
6.30 a.m. – 11.00 p.m. *11.15 p.m. – 11.30 p.m.	15/20 15

<sup>\*</sup>Journeys operated from Central to Tin Hau Temple Road only

#### Faretable

Central (HYF Central Ferry Piers) \$3.40 Stewart Road

\$3.40 \$2.30 Tin Hau Temple Road

\$3.40 \$3.40 Tung Lo Wan Road

- \$2.50 \$3.40 \$2.30 Central (HYF Central Ferry Piers)

Journey time

57 minutes

#### Mid-levels Route No. 25M

# Route-5.3 km

Causeway Bay (Tin Hau) to Braemar Hill (Circular): via King's Road, Ngan Mok Street, Lau Li Street, King's Road, Tin Hau Temple Road, Braemar Hill Road, Hau Yuen Path, Braemar Hill Bus Terminus, Braemar Hill Road, Cloud View Road, Tin Hau Temple Road, Causeway Road and Hing Fat Street.

Timetable

From Causeway Bay (Tin Hau)	Frequency minutes
Mondays to Saturdays only (No Service on Sundays and Public Holidays)	
7.00 a.m 930 a.m.	15

Faretable

\$2.20 per single journey

Journey time

## Mid-levels Route No. 26

## Route-6.7 km

Lai Tak Tsuen to Hollywood Road (Circular): via Lai Tak Tsuen Road, Tai Hang Road, Tung Lo Wan Road, Moreton Terrace, Causeway Road, Leighton Road, Pennington Street, Yee Wo Street, Hennessy Road, Queensway, Des Voeux Road Central, Hillier Street, Connaught Road Central, Connaught Road West, Des Voeux Road West, Queen Street, Queen's Road West, Hollywood Road, Wyndham Street, Lower Albert Road, Ice House Street, (Chater Road, Murray Road)\*, Queensway, Hennessy Road, Yee Wo Street, Tung Lo Wan Road, flyover, Tai Hang Road and Lai Tak Tsuen Road.

\*Journeys to Queensway will be diverted via Des Voeux Central on Sundays and Public Holidays.

#### Timetable

From Lai Tak Tsuen	Frequency minutes
Mondays to Saturdays	
6.30 a.m. – 6.42 p.m.	14/16
Sundays and Public Holidays	
7.54 a.m 6.42 p.m.	14/18

## Faretable

Lai Tak Tsuen

\$2.80 Moreton Terrace \$2.80 \$2.30 Queen Street

\$2.80 \$2.30 \$2.80 Hollywood Road
- \$2.80 \$2.80 Stewart Road

- \$2.80 \$2.80 Stewart Road - \$2.80 \$2.80 \$2.30 Lai Tak Tsuen

Journey time

70 minutes

## Mid-levels Route No. 27

## Route-4.2 km

North Point Ferry to Braemar Hill (Circular): via Kam Hong Street, King's Road, Fortress Hill Road, Tin Hau Temple Road, Cloud View Road, Braemar Hill Road, Tin Hau Temple Road, Fortress Hill Road, King's Road, Shu Kuk Street and Harbour Parade.

## Timetable

From North Point Ferry	Frequency minutes
Mondays to Saturdays	
7.00 a.m. – 10.30 p.m.	15/30
Additional Journeys on Schoool Days only	
7.07 a.m 8.19 a.m.	12
Sundays and Public Holidays	
10.00 а.m. — 9.30 р.т.	30

\$2.80 per single journey (North Point Ferry to Tin Hau Temple Road \$2.80) (Cloud View Road to North Point Ferry \$2.80)

Journey time 26 minutes

## Southern Express Route No. 38

Route-12.4 km

Chi Fu Fa Yuen to North Point Ferry: via Chi Fu Road, Pok Fu Lam Road, Shek Pai Wan Road, (Wah Fu Road, Shek Pai Wan Road)\*, Aberdeen Praya Road, Aberdeen Main Road, Aberdeen Praya Road, Wong Chuk Hang Road, Aberdeen Tunnel, Wong Nai Chung Road, Morrison Hill Road, Tin Lok Lane, Hennessy Road, Yee Wo Street, Causeway Road, King's Road, Shu Kuk Street and Harbour Parade.

North Point Ferry to Chi Fu Fa Yuen: via Kam Hong Stree, King's Road, Causeway Road, Irving Street, Pennington Street, Yee Wo Street, Hennessy Road, Canal Road bus only road, Canal Road East, Leighton Road, Morrison Hill Road, Wong Nai Chung Road, Aberdeen Tunnel, Wong Chuk Hang Road, Aberdeen Praya Road, Shek Pai Wan Road, (Wah Fu Road, Shek Pai Wan Road)\*, Pok Fu Lam Road and Chi Fu Road.

## Timetable

From Chi Fu Fa Yuen	From North Point Ferry	Frequency minutes
	Mondays to Saturdays	
6.00 a.m 7.05 p.m. *7.05 p.m 12.30 a.m.	6.00 a.m 7.20 p.m. *7.20 p.m 12.30 a.m.	10/15 10/15
	Sundays and Public Holidays	
6.00 a.m. — 7.10 p.m. *7.10 p.m. — 12.30 a.m.	6.00 a.m 7.30 p.m. *7,30 p.m 12.30 a.m.	10/15 10/15

Inward

Imuned

# Faretable

Air-conditioned bus services

Outward

Outword

OH: 1721 W	13,1741.4
Chi Fu Fa Yuen	North Point Ferry
\$5.40 After Aberdeen Tunnel	\$5.40 After Aberdeen Tunnel
\$5.40 \$3.10 North Point Ferry	\$5.40 \$3.10 Chi Fu Fa Yuen

Non Air-conditioned bus services

Outward	181 18 127 14
Chi Fu Fa Yuen	North Point Ferry
\$4.40 After Aberdeen Tunnel	\$4.40 After Aberdeen Tunnel
\$4.40 \$2.30 North Point Ferry	\$4.40 \$2.50 Chi Fu Fa Yuer

Journey time 34 minutes

<sup>\*</sup>Journeys leaving Chi Fu Fa Yuen and North Point Ferry are operated via Wah Fu (South)

# Southern Express Route No. 38A

#### Route-11 km

Chi Fu Fa Yuen to Causeway Bay (Tin Hau): via Chi Fu Road, Pok Fu Lam Road, Shek Pai Wan Road, Aberdeen Praya Road, Aberdeen Bus Terminus, Aberdeen Main Road, Wong Chuk Hang Road, Aberdeen Tunnel, Wong Nai Chung Road, Morrison Hill Road, Tin Lok Lane, Hennessy Road, Yee Wo Street, Causeway Road and Hing Fat Street.

Causeway Bay (Tin Hau) to Chi Fu Fa Yuen: via King's Road, Ngan Mok Street, Lau Li Street, King's Road, Cuseway Road, Irving street, Pennington Street, Yee Wo street, Hennessy Road, Canal Road bus only Road, Canal Road East, Leighton Road, Morrison Hill Road, Wong Nai Chung Road, Aberdeen Tunnel, Wong Chuk Hang Road, Aberdeen Praya Road, flyover, Aberdeen Main Road, Lok Yeung Street, Chengtu Road, Wu Nam Street, Tung Sing Road, flyover, Aberdeen Praya Road, Shek Pai Wan Road, Pok Fu Lam Road and Chi Fu Road.

# Timetable

From Chi Fu Fa Yuen	From Causeway Bay (Tin Hau)	Frequency minutes
	Mondays to Saturdays	
6.00 a.m 11.10 p.m.	6.40 a.m. – 11.50 p.m.	12/20
	Sundays and Public Holidays	
8.00 a.m 11.05 p.m.	8.00 a.m. – 11.45 p.m.	15/20

#### Faretable

Ou				
	$\sigma w$	TTC	£	

Inward

Tin Hau	Chi Fu Fa Yuen
\$4.40 After Causeway Road	\$4.40 Aberdeen
\$4.40 \$3.30 After Aberdeen Tunnel	\$4.40 \$3.30 After Aberdeen Tunnel
\$4.40 \$3.30 \$2.30 Chi Fu Fa Yuen	\$4.40 \$3.30 \$2.30 Tin Hau

Journey time
32 minutes

# Southern Route No. 41

#### Route-14.8 km

Wah Fu (Central) to North Point Ferry: via Wah Fu Road, Shek Pai Wan Road, Aberdeen Praya Road, Aberdeen Praya Road, Wong Chuk Hang Road, Nam Fung Road, Deep Water Bay Road, Wong Nai Chung Gap Road, Tai Hang Road, Lai Tak Tsuen Road, Yee King Road, Cloud View Road, Tin Hau Temple Road, Fortress Hill Road, King's Road, Shu Kuk Street and Harbour Parade.

North Poitn Ferry to Wah Fu (Central): via Kam Hong Street, King's Road, Fortress Hill Road, Tin Hau Temple Road, Cloud View Road, Yee King Road, Lai Tak Tsuen Road, Tai Hang Road, Wong Nai Chung Gap Road, Deep Water Bay Road, Nam Fung Road, Wong Chuk Hang Road, Aberdeen Praya Road, Shek Pai Wan Road and Wah Fu Road (terminating at Lui Ming Choi Secondary School).

#### Timetable

From Wah Fu (Central) From North Point Ferry Frequency minutes

Mondays to Saturdays

6.30 a.m. -7.00 p.m. 6.45 a.m. -7.12 p.m.

15/30

From Wah Fu (Central) From North Point Ferry Frequency minutes

Sundays and Public Holidays

7.00 a.m. - 7.00 p.m. 7.15 a.m. - 7.15 p.m.30

Faretable

Outward Inward Wah Fu (Central) North Point Ferry \$5.00 Tai Hang Road/Stubbs Road \$5.00 Tai Hang Road/Stubbs Road Junction Junction \$5.00 \$3.40 Lai Tak Tsuen \$5.00 \$3.40 Nam Fung Road/Wong \$3.40 \$2.80 North Point Ferry \$5.00 Chuk Hang Road \$5.00 \$3.40 \$2.30 Wah Fu (Central)

Journey time 41 minutes

# Southern Express Route No. 42

Route-11.8 km

Wah Fu (South) to North Point Ferry: via Wah Fu Road, Shek Pai Wan Road, Aberdeen Praya Road, Aberdeen Main Road, Aberdeen Praya Road, Wong Chuk Hang Road, Aberdeen Tunnel, Wong Nai Chung Road, Morrison Hill Road, Tin Lok Road, Hennessy Road, Yee Wo Street, Causeway Road, King's Road, Shu Kuk Street and Harbour Parade.

North Poitn Ferry to Wah Fu (South): via Kam Hong Street, King's Road, Causeway Road, Irving Street, Pennington Street, Yee Wo Street, Hennessy Road, Canal Road bus only road, Canal Road East, Leighton Road, Morrison Hill Road, Wong Nai Chung Road, Aberdeen Tunnel, Wong Chuk Hang Road, Aberdeen Praya Road, Shek Pai Wan Road and Wah Fu Road.

Timetable

From Wah Fu (South) From North Point Ferry Frequency minutes

Dailv

8/15 6.15 a.m. - 6.55 p.m.6.36 a.m. - 7.35 p.m.

Faretable

Air-conditioned bus services

Inward Outward

North Point Ferry Wah Fu (South) \$5.40 After Aberdeen Tunnel \$5.40 After Aberdeen Tunnel \$5.40 \$3.10 North Point Ferry \$5.40 \$3.10 Wah Fu (South)

Non Air-conditioned bus services

Outward Inward

Wah Fu (South) North Point Ferry \$4.40 After Aberdeen Tunnel \$4.40 After Aberdeen Tunnel \$4.40 \$2.30 Wah Fu (South) \$4.40 \$2.30 North Point Ferry

Journey time 34 minutes

#### Southern Route No. 43

# Route---11.3 km

Wah Kwai to Admiralty MTR Station (West): via Tin Wan Praya Road, flyover, Shek Pai Wan Road, Tin Wan Street, Tin Wan Hill Road, flyover, Aberdeen Praya Road, Shek Pai Wan Road, Pok Fu Lam Road, Queen's Road West, Water Street, Des Voeux Road West, Connaught Road West, Connaught Road Central, Cleverly Street, Des Voeux Road Central, Chater Road, Murray Road, Queensway, Tamar Street and Drake Street.

Admiralty MTR Station (West) to Wah Kwai: via Cotton Tree Drive slip road, Cotton Tree Drive, flyover, Queensway, Des Voeux Road Central, Queen Victoria Street, Queen's Road Central, Queen's Road West, Pok Fu Lam Road, Shek Pai Wan Road, Tin Wan Street, Tin Wan Hill Road, flyoyer and Tin Wan Praya Road.

Timetable

From Wah Kwai From Admiralty MTR Station (West)

Frequency minutes

Mondays to Saturdays
(No Service on Sundays and Public Holidays)

6.00 a.m. + 7.15 p.m.

6.40 a.m. - 7.55 p.m.

15/25

#### Faretable

Outward Inward

 Wah Kwai
 Admiralty MTR Station (West)

 \$3.40
 Queen Mary Hospital

 \$3.40
 \$3.10

 Des Voeux Road West
 \$3.40

 \$3.40
 \$3.10

 \$2.80
 Admiralty MTR

 Station (West)
 \$3.40

 \$3.10
 \$1.90

 Wah Kwai

Journey time 40 minutes

# Southern Express Route No. 43X

# Route-11.7 km

Wah Kwal Estate to Central (Exchange Square): via Tin Wan Praya Road, Tin Wan Hill Road, Shek Pai Wan Road, Aberdeen Praya Road, Aberdeen Bus Terminus, Aberdeen Main Road, Wong Chuk Hang Road, Aberdeen Tunnel, Wong Nai Chung Road, Morrison Hill Road, Canal Road West, Gloucester Road, Harcourt Road, flyover, Connaught Road Central, Pedder Street, Connaught Place and Harbour View Street.

Central (Exchange Square) to Wah Kwai Estate: via Connaught Road Central, Harcourt Road, Cotton Tree Drive slip road, Queensway, Rodney Street, Admiralty MTR Station (East), Drake Street, Tamar Street, Queensway, Hennessy Road, Fenwick Street, Lockhart Road, Arsenal Street, flyover, Gloucester Road, flyover, Morrison Hill Road, Wong Nai Chung Road, Aberdeen Tunnel, Wong Chuk Hang Road, Aberdeen Praya Road, flyover, Aberdeen Main Road, Lok Yeung Street, Chengtu Road, Wu Nam Street, Tung Sing Road, Aberdeen Main Road, flyover, Aberdeen Praya Road and Tin Wan Praya Road.

Timetable

From Wah Kwai Estate From Central Frequency

Mondays to Saturdays

6.45 a.m. - 6.25 p.m. 7.25 a.m. - 7.05 p.m.

14

#### Outward Inward Wah Kwai Central \$4.40 \$4.40 Aberdeen Admiralty MTR \$3.30 After Aberdeen Tunnel \$3.30 After Aberdeen Tunnel \$4.40 \$4.40 \$4.40 \$3.30 \$2.50 Central \$4.40 \$3.30 \$2.30 Wah Kwai

# Journey time

From Wah Kwai Estate to Central 33 minutes From Central to Wah Kwai Estate 39 minutes Average speed 19.4 km/h

# Southern Route No. 45

# Route-8.6 km

Wah Fu (South) to Robinson Road (Circualr): via Wah Fh Road, Shek Pai Wan Road, Pok Fu Lam Road, Chi Fu Road, Claymore Avenue, flyover, Pok Fu Lam Road, flyover, Bonham Road, Seymour Road, Robinson Road, Garden Road, Upper Albert Road, Caine Road, Bonham Road, Pok Fu Lam Road, Claymore Avenue, Chi Fu Road, Pok Fu Lam Road, Shek Pai Wan Road and Wah Fu Road.

## Timetable

From Wah Fu (South)	Frequency minutes
Mondays to Fridays only	
6.30 a.m. – 6.00 p.m.	10/17
Saturdays	

(No service on Sundays, Public Holidays and School Summer Holidays)

10/17

## Faretable

Wah Fu (South)
\$3.40 Queen Mary Hospital
\$3.40 \$3.10 Seymour Road
\$3.40 \$3.10 \$3.40 \$3.40 Queen Mary Hospital
--- \$3.40 \$3.40 \$3.10 Wah Fu (South)

6.30 a.m. - 9.10 a.m.

Journey time 60 minutes

## Southern Route No. 47

## Route-11.7 km

Wah Fu (North) to Admiralty MTR Station (West): via Wah Fu Road, Shek Pai Wan Road, Victoria Road, Belcher's Street, Queen's Road West, Hill Road, Des Voeux Road West, Connaught Road West, Connaught Road Central, Cleverly Street, Des Voeux Road Central, Chater Road, Murray Road, Queensway, Tamar Street and Drake Street.

Admiralty MTR Station (West) to Wah Fu (North): via Cotton Tree Drive slip road, Lambeth Walk, Murray Road, Chater Road, Jakson Road, Connaught Road Central, Connaught Road West, Des Voeux Road West, Queen Street, Queen's Road West, Belcher's Street, Victoria Road, Shek Pai Wan Road and Wah Fu Road.

<b>—</b> :	7 T
	ible

From Wah Fu (North)	From Central	Frequency minutes
	Mondays to Saturdays	
6.15 a.m 11.00 p.m.	7.00 a.m 11.45 p.m.	15/20
	Sundays and Public Holidays	
6.15 a.m 11.00 p.m.	7.00 a.m. – 11.45 p.m.	15/20

Outward

Inward

Wah F	u (North)		Admir	alty MT	R Station (West)
\$3,40	Telegraph B	ay	\$3.40	Telegr	aph Bay
\$3.40	\$3.10 Vict	oria Road/Mount	\$3.40	\$3.00	Wah Fu (North)
	Dav	is Road			
\$3.40	\$3.10 \$2.3	0 Admiralty MTR Station	(West)		

Journey time 47 minutes

# Southern Route No. 63

# Route-21.9 km

North Point Ferry to Stanley Prison: via Kam Hong Street, King's Road, Tsing Fung Street flyover, Victoria Park Road, Gloucester Road, Percival Street, Leighton Road, Pennington Street, Yee Wo Street, Tung Lo Wan Road, flyover, Tai Hang Road, Wong Nai Chung Gap Road, Repulse Bay Road, Stanley Gap Road, Stanley Village Road and Stanley Beach Road, Stanley Village Road and Tung Tau Wan Road.

Stanley Prison to North Point Ferry: via Tung Tau Wan Road, Stanley Village Road, Stanley Gap Road, Chung Hom Kok Road, Cape Road, Chung Hom Kok Road, Chung Hom Kok Bus Terminus, Cheung Hom Kok Road, Stanley Gap Road, Repulse Bay Road, Wong Nai Chung Gap Road, Tai Hang Road, Tung Lo Wan Road, Moreton Terrace, Causeway Road, Leighton Road, Pennington Street, Yee Wo Street, Causeway Road, King's Road, Shu Kuk Street and Harbour Parade.

Timetable

From North Point Ferry

From Stanley Prison

Frequency minutes

Mondays to Saturdays (No Service on Sundays and Public Holidays)

6.30 a.m. - 6.30 p.m.

6.45 a.m. - 7.45 p.m.

30

Faretable

	Out	ward
--	-----	------

ınwuru	ln.	w	a	·d
--------	-----	---	---	----

North :	Point Fe	rry		Stanley	y Prison		•
\$5.00	Repuls	e Bay		\$5.00	Repuls	e Bay	
\$5.00	\$3.10	Stanley	/ Village	\$5.00	\$4.20	Stubbs	Road/Tai Hang
\$5.00	\$3.10	\$2.00	Stanley Prison			Road I	unction
				\$5.00	\$4.20	\$3.40	Causeway Bay
							(Pennington Street)
				\$5.00	\$4,20	\$3.40	\$2.30 North Point
							Ferry

Journey time 62 minutes

#### Recreation Route No. 64

#### Route-14.3 km

Central (Exchange Square) to Ma Hang Estate: via Connaught Road Central, Harcourt Road, Cotton Tree Drive slip road, Queensway, Queen's Road East, Wong Nai Chung Road, Aberdeen Tunnel, Wong Chuk Hang Road, Island Road, Repulse Bay Road, Stanley Gap Road and Chung Hom Kok Road, Chung Hom Kok Bus Terminus, Chung Hom Kok Road and Cape Road.

Ma Hang Estate to Central (Exchange Square): via Cape Road, Chung Hom Kok Road, Chung Hom Kok Bus Terminus, Chung Hom Kok Road, Stanley Gap Road, Repulse Bay Road, Island Road, Wong Chuk Hang Road, Aberdeen Tunnel, Wong Nai Chung Road, Queen's Road East, Queensway, Queen's Road Central, Pedder Street, Connaught Place and Harbour View Street.

Timetable

From Central (Exchange Square)

From Ma Heng Estate

Frequency minutes

Sundays and Public Holidays

7.00 a.m. - 7.00 p.m.

7.50 a.m. - 7.50 p.m.

20/30

Frequency and hours of operation may be adjusted to suit traffic requirements.

Faretable

Outward

Inward

Central (Exchange Square) \$5.00 Repulse Bay \$5.00 \$3.10 Ma Hang Estate

\$5.00 Repulse Bay \$5.00 \$3.40 Queen's Road East \$5.00 \$3.40 \$2.30 Central (Exchange

Ma Hang Estate

 Central (Exchange Square)

Journey time 48 minutes

#### Recreation Route No. 65

# Route-15.7 km

North Point Ferry to Stanley Village: via Kam Hong Street, King's Road, Causeway Road, Leighton Road, Irving Street, Pennington Street, Yee Wo Street, Hennessy Road, Canal Road bus only road, Canal Road East, Leighton Road, Morrison Hill Road, Wong Nai Chung Road, Aberdeen Tunnel, Wong Chuk Hang Road, Island Road, Repulse Bay Road, Stanley Gap Road and Stanley Village Road.

Stanley Village to North Point Ferry: via Stanley Village Road, Stanley Gap Road, Repulse Bay Road, Island Road, Wong Chuk Hang Road, Aberdeen Tunnel, Wong Nai Chung Road, Morrison Hill Road, Tin Lok Lane, Hennessy Road, Yee Wo Street, Causeway Road, King's Road, Shu Kuk Street and Harbour Parade.

Timetable

From North Point Ferry

From Stanley Village

Frequency minutes

Sundays and Public Holidays

7.00 a.m. - 7.00 p.m.

7.50 a.m. - 7.50 p.m.

20/30

Frequency and hours of operation may be adjusted to suit traffic requirements.

Outward

Inward

North Point Ferry \$5.00 Repulse Bay

\$5.00 \$3.10 Stanley Village

Stanley Village \$5.00 Wong Nai Chung Road \$5.00 \$2.30 North Point Ferry

Journey time 50 minutes

# Southern Route No. 66

#### Route-14.5 km

Central (Exchange Square) to Ma Hang Estate: via Connaught Road Central, Harcourt Road, Cotton Tree Drive slip road, Queensway, Queen's Road East, Stubbs Road, Wong Nai Chung Gap Road, Repulse Bay Road, Stanley Gap Road, Chung Hom Kok Road, Chung Hom Kok Bus Terminus, Chung Hom Kok Road and Cape Road.

Ma Hang Estate to Central (Exchange Square): via Cape Road, Chung Hom Kok Road, Chung Hom Kok Bus Terminus, Chung Hom Kok Road, Stanley Gap Road, Repulse Bay Road, Wong Nai Chung Gap Road, Stubbs Road, Queen's Road East, Queensway, Queen's Road Central, Pedder Street, Connaught Place and Harbour View Street.

Timetable

From Central (Exchange Square)

From Ma Heng Estate

Frequency minutes

Mondays to Saturdays only
(No Service on Sundays and Public Holidays)

7.00 a.m. - 7.40 p.m.

6.50 a.m. - 7.30 p.m.

Ma Hang Estate

20

Faretable

Outward

Inward

Central (Exchange Square) \$5.00 Repulse Bay \$5.00 \$3.10 Ma Hang Estate

\$5.00 Repulse Bay Estate \$5.00 \$3.40 Quee

\$5.00 \$3.40 Queen's Road East \$5.00 \$3.40 \$2.30 Central (Exchange

Square)

Journey time 48 minutes

#### Southern Route No. 77

## Route-9.7 km

Aberdeen to West Point: via Aberdeen Main Road, Lok Yeung Street, Tung Sing Road, Aberdeen Main Road, flyover, Aberdeen Praya Road, Shek Pai Wan Road, Victoria Road, Belcher's Street and Holland Street.

West Point to Aberdeen: via Holland Street, Kennedy Town Praya, Sands Street, Belcher's Street, Victoria Road, Shek Pai Wan Road, Aberdeen Praya Road and Wu Nam Street.

Timetable From Aberdeen

From West Point

Frequency minutes

Daily

6.00 a.m. - 10.15 p.m.

\*6.35 a.m. - 8.20 a.m. 8.20 a.m. - 10.50 p.m.

15 15/30

\*Journeys departing from West Point between 6.35 a.m. and 8.20 a.m. on Mondays to Saturdays are extended to operate via Aberdeen Main Road, Wong Chuk Hang Road, Ocean Park Road and Wong Chuk Hang Road.

#### Faretable

Outward

Inward

Aberdeen
\$3.40 Telegraphy Bay
\$3.40 \$3.00 Victoria Road/
Mt. Davis Road
\$3.40 \$3.00 \$2.20 West Point

\$3.40 \$3.00 Tin Wan \$3.40 \$3.00 \$1.90 Aberdeen

West Point (Holland Street)

\$3.40 Telegraph Bay

(Holland Street)

Journey time
32 minutes

# Southern Route No. 78

Route-3.6 km

Wong Chuk Hang Estate to Wah Kwai Estate: via Nam Long Shan Road, Wong Chuk Hang Road, Aberdeen Praya Road, Tin Wan Praya Road, Wah Kwai Estate Bus Terminus.

Wah Kwai Estate to Wong Chuk Hang Estate: via Tin Wan Praya Road, flyover, Shek Pai Wan Road, Aberdeen Praya Road, Aberdeen Main Road, Aberdeen Praya Road, Wong Chuk Hang Road and Nam Long Shan Road.

Timetable

From Wong Chuk Hang Estate

From Wah Kwai Estate

Frequency minutes

Daily

6.30 a.m. - 12.00 midnight

6.30 a.m. - 12.00 midnight

8/20

Faretable

\$1.90 per single journey

Journey time

14 minutes

# Southern Route No. 79

## Route-3.9 km

Wah Kwai Estate to Aberdeen (Circular): via Tin Wan Praya Road, flyover, Shek Pai Wan Road, Aberdeen Praya Road, Aberdeen Main Road, Chengtu Road, Wu Nam Street, Tung Sing Road, Aberdeen Main Road, flyover, Aberdeen Praya Road, flyover, Shek Pai Wan Road, Tin Wan Street, Tin Wan Hill Road, flyover and Tin Wan Praya Road.

Timetable

From Wah Kwai Estate Frequency minutes

Daily

7.04 a.m. - 6.16 p.m.

14/20

Faretable

\$1.90 per single journey

Journey time 25 minutes

# Urban Limited Stop Route No. 80

## Route-14.4 km

Siu Sai Wan to Central (Wing Wo Street): via Siu Sai Wan Road, Chai Wan Road, Wan Tsui Road, Chai Wan Road, Shau Kei Wan Road, King's Road, Kornhill Road, King's Road, Tsing Fung Street flyover, Victoria Park Road, Gloucester Road, Harcourt Road, Cotton Tree Drive, flyover, Queensway, Des Voeux Road Central and Wing Wo Street.

Central (Wing Wo Street) to Siu Sai Wan: via Wing Wo Street, Connaught Road Central, Rumsey Street, Des Voeux Road Central, Pedder Street, Connaught Road Central, Harcourt Road, Gloucester Road, Fleming Road, Convention Avenue, Hung Hing Road, Hung Hing Road flyover, Victoria Park Road, Wing Hing Street, King's Road, Shau Kei Wan Road, Chai Wan Road, Wan Tsui Road and Chai Wan Road, Wing Tai Road, Ka Yip Street, Sheng On Street, Chai Wan Road and Siu Sai Wan Road.

## Timetable

From Siu Sai Wan From Central (Wing Wo Street) Frequency minutes

# Mondays to Saturdays

\*6.00 a.m. - 6.30 a.m. 5 17 7.25 a.m. - 7.36 p.m. 6.30 a.m. -- 6.41 p.m.

(No Service on Sundays and Public Holidays)

\*Journeys extended to Macau Ferry Bus Terminus via Des Voeux Road Central, Hillier Street, Connaught Road Central and Macau Ferry Pier access road.

## Faretable

		Outw	vard					Inwa	rd	
Siu Sai	Wan					Central	Wing	Wo Str	eet)	
\$3.70	Shau K	ei Wan	(Aldrich	(Street)		\$3.70	North	Point (	Wing Hing	(Street)
\$3.70	\$3.40	North I	Point (K	am Hong		\$3.70	\$2.70	North:	Point (Shu	Kuk Street)
		Street)		•		\$3.70	\$2.70	\$2.20	Siu Sai 1	Wan
\$3.70	\$3.40	\$3.00	Excels	ior Hotel						
\$3.70	\$3.40	\$3.00	\$2.50	Central						
				(Wing Wo S	Street)					

No half fare for children

Journey time 50 minutes

## Urban Route No. 81

#### Route-12.5 km

Chai Wan (Hing Wah) to Lai Tak Tsuen: via Hing Wah Estate access road, Fei Tsui Road, Wan Tsui Road, Island Eastern Corridor slip road, Ning Foo Street, Lee Chung Street, Hong Man Street, Chai Wan Road, Shau Kei Wan Road, King's Road, Kornhill Road, King's Road, Causeway Road, Leighton Road, Pennington Street, Yee Wo Street, Tung Lo Wan Road, flyover, Tai Hang Road and Lai Tak Tsuen Road.

Lai Tak Tsuen to Chai Wau (Hing Wah): via Lai Tak Tsuen Road, Tai Hang Road, Tung Lo Wan Road, Moreton Terrace, Causeway Road, Leighton Road, Pennington Street, Yee Wo Street, Causeway Road, King's Road, Shau Kei Wan Road, Chai Wan Road, Hong Man Street, Cheung Lee Street, Kut Shing Street, Chai Wan Road, Wan Tsui Road, Fei Tsui Road, Hing Wah Estate access road, Fung Ha Road and Hing Wah Estate access road.

## Timetable

From Chai Wan (Hing Wah)	From Lai Tak Tsuen	Frequency minutes
	Mondays to Saturdays	
6.00 a.m. – 11.30 p.m.	6.45 a.m., - 12.18 a.m.	12/20
	Sundays and Public Holidays	
6.00 a.m 11.30 p.m.	6.45 a.m 12.10 a.m.	10/20

#### Faretable

## Outward

Inward

Chai Wan (Hing Wah) \$2.70 Shau Kei Wan (Aldrich Street) \$2.70 \$2.20 Lai Tak Tsuen

Lai Tak Tsuen \$2.70 North Point (Shuk Kuk Street) \$2.70 \$2.20 Chai Wan (Hing Wah)

Journey time 52 minutes

#### Urban Route No. 81A

## Route-11.6 km

Chai Wan (Hing Wah) to Lai Tak Tsuen: via Hing Wah Estate access road, Fei Tsui Road, Wan Tsui Road, Chai Wan Road, Shau Kei Wan Road, King's Road, Kornhill Road, King's Road, Fortress Hill Road, Tin Hau Temple Road, Braemar Hill Road, Cloud View Road, Yee King Road and Lai Tak Tsuen Road.

Timetable

From Chai Wan (Hing Wah)

Frequency minutes

Mondays to Saturdays only (No Service on Sundays and School Public Holidays)

7.00 a.m. - 7.15 a.m.

7/8

## Faretable

Chai Wan (Hing Wah) \$2.70 Shau Kei Wan (Aldrich Street) \$2.70 \$2.20 Lai Tak Tsuen Journey time

## Urban Route No. 82

Route-8.3 km

Chai Wan (East) to North Point Ferry: via Sheung On Street, Chai Wan Road, Wan Tsui Road, Chai Wan Road, Shau Kei Wan Road, King's Road, Kornhill Road, King's Road, Kam Hong Street, Tsat Tsz Mui Road Shu Kuk Street and Harbour Parade.

North Point Ferry to Chai Wan (East): via Kam Hong Street, King's Road, Shau Kei Wan Road, Chai Wan Road, Wan Tsui Road, Wan Tsui Road, Chai Wan Road, Wing Tai Road, Ka Yip Street and Sheung On Street.

Timetable
-----------

From Chai Wan (East)	From North Point Ferry	Frequency minutes	
	Mondays to Saturdays		
4.30 a.m. – 8.08 p.m. *8.14 p.m. – 2.00 a.m.	5.00 a.m. – 7.39 p.m. * 7.39 p.m. – 2.30 a.m.	5/15 6/15	
	Sundays and Public Holidays		
4.30 a.m. – 8.30 p.m. *8.36 p.m. – 2.00 a.m.	5.00 a.m 7.34 p.m. * 7.40 p.m 2.30 a.m.	5/15 7/15	

<sup>\*</sup>Journeys extended to Siu Sai Wan via Chai Wan Road and Siu Sai Wan Road.

Faretable

\$2.20 per single journey

Journey time

35 minutes

# Urban Route No. 83

Route—14.6 km

Sin Sai Wan to Taikoo Shing (Circular): via Siu Sai Wan Road, Chai Wan Road, Wan Tsui Road, Chai Wan Road, Shau Kei Wan Road, Tai Hong Street, Lei King Road, Tai On Street, Sai Wan Ho Ferry Concourse access road, Tai On Street, Shau Kei Wan Road, Taikoo Shing Road, Tai Mou Avenue, Taikoo Wan Road, Tai Wing Road, Taikoo Shing Road, Shau Kei Wan Road, Tai Hong Street, Lei King Road, Tai On Street, Sai Wan Ho Ferry Concourse access road, Tai On Street, Shau Kei Wan Road, Chai Wan Road, Wan Tsui Road, Chai Wan Road, Wing Tai Road, Ka Yip Street, Sheung On Street, Chai Wan Road and Siu Sai Wan Road.

Timetable

From Shui Sai Wan
Frequency
minutes

Saturdays, Sundays and Public Holidays

10.00 a.m. - 7.00 p.m. 15/20

Faretable

\$2.20 per single journey (Siu Sai Wan to Taikoo Shing \$2.20) (Taikoo Shing to Siu Sai Wan \$2.20)

Journey time

Frequency

#### Urban Route No. 84

Route-19.5 km

Chai Wan (Heng Fa Chuen) to Yiu Tung Estate (Circular): via Shing Tai Road, Wing Tai Road, Ka Yip Street, Sheung On Street, Fung Yip Street, On Yip Street, Sun Yip Street, Siu Sai Wan Road, Siu Sai Wan Road, Siu Sai Wan Road, Island Eastern Corridor slip road, Ning Foo Street, Kut Shing Street, Chai Wan Road, Wan Tsui Road, Chai Wan Road, Shaukeiwan Road, Sun Shing Street, Yiu Hing Road, Wai Hang Street, Tai Lok Street, Tai Hong Street, Lei King Road, Tai On Street, Shaukeiwan Road, Aldrich Street, Nam On Street, Shaukeiwan Bus Terminus, unnamed road, Nam On Lane, Shaukeiwan Road, Chai Wan Road, WanTsui Road, Chai Wan Road, Island Eastern Corridor slip road, Ning Foo Street, Kut Shing Street, Chai Wan Road, Wing Tai Road, Ka Yip Street, Sheung On Street, Fung Yip Street, On Yip Street, Sun Yip Street, Siu San Wan Road, Siu San Wan Estate Bus Terminus, Siu Sai Wan Road, Chai Wan Road, Wing Tai Road, Tsui Wan Street, Shun Tai Road and Shing Tai Road.

## Timetable

From Chai Wan (Heung Fa Chuen)	Frequency minutes	
Mondays to Saturdays		
7.00 a.m 6.45 p.m.	10/15	
Sundays and Public Holidays		
7.00 a.m. – 7.05 p.m.	10/15	

Short working journeys will be operated from Chai Wan MTR Station to Hang Fa Chuen from Mondays to Saturdays (except Public Holidays) on 7.00 a.m., 7.15 a.m. and 7.30 a.m.

Faretable

\$2.20 per single journey

Journey time

70 minutes

## Urban Route No. 84M

# Route-2.2 km

Siu Sai Wan to Chai Wan MTR Station: via Siu Sai Wan Road, Chai Wan Road, Island Eastern Corridor slip road and Ning Foo Street.

Chai Wan MTR Station to Siu Sai Wan: via Kut Shing Street, Chai Wan Road, Wing Tai Road, Ka Yip Street, Sheung On Street, Chai Wan Road and Siu Sai Wan Road.

From Chai Wan MTR Station

# Timetable

From Siu Sai Wan

		minutes
	Mondays to Saturdays	
5.40 a.m 1.10 a.m.	5.52 a.m. – 1.30 a.m.	4/13
	Sundays and Public Holidays	
5.42 a.m 1.10 a.m.	5.54 a.m 1.30 a.m.	6/13

#### **Faretable**

\$2.20 per single journey

\$(2.60)

(Fare to be charged on air-conditioned buses are shown in brackets)

Journey time
10 minutes

#### Recreation Route No. 86

#### Route-9.2 km

Causeway Bay (Causeway Road) to Chai Wan (East): via Causeway Road, King's Road, Shau Kei Wan Road, Chai Wan Road, Wan Tsui Road, Chai Wan Road and Sheung On Street.

Chai Wan (East) to Causeway Bay (Causeway Road): via Sheung On Street, Chai Wan Road, Wan Tsui Road, Chai Wan Road, Shau Kei Wan Road, King's Road, Kornhill Road, King's Road, Causeway Road, Leighton Road, Irving Street, Pennington Street, Yee Wo Street and Causeway Road.

Timetable

From Chai Wan From Causeway Bay Frequency minutes

Lunar New Year's Eve only

8.00 a.m. - 12.00 midnight

8.40 p.m. - 12.40 a.m.

10

Frequency and period of operation may be adjusted to suit traffic requirements

Faretable

\$7.00 per single journey No half fare for children

Journey time
34 minutes

# Urban Limited Stop Route No. 88

## Route-16.4 km

Hing Wah Estate to Central (Exchange Square): via Hing Wah Bstate access road, Fei Tsui Road, Wan Tsui Road, Chai Wan Road, Wing Tai Road, Shun Tai Road, Shing Tai Road, Heng Fa Chuen Bus Terminus, Shing Tai Road, Island Eastern Corridor slip road, Island Eastern Corridor, Tung Hei Road, Nam On Lane, Shaukeiwan Road, King's Road, Kornhill Road, King's Road, Tsing Fung Street flyover, Victoria Park Road, Gloucester Road, Tonnochy Road flyover, Harbour Road, Fenwick Pier Street, flyover, Harbour Road, flyover, Connaught Road Central, Pedder Street, Connaught Place and Harbour View Street.

Central (Exchange Square) to Hing Wah Estate: via Connaught Road Central, Harcourt Road, Gloucester Road, Fleming Road, Convention Avenue, Hung Hing Road, flyover, Gloucester Road, Victoria Park Road, Wing Hing Street, King's Road, Shaukeiwan Road, Aldrich Street, Nam On Street, Shaukeiwan Bus Terminus, Aldrich Street, Po Man Street, Mong Lung Street, Tung Hei Road, Island Eastern Corridor, Shing Tai Road, Heng Fa Chuen Bus Terminus, Shing Tai Road, Wing Tai Road, Ka Yip Street, Sheung On Street, Chai Wan Road, Wan Tsui Road, Fei Tsui Road, Hing Wah Estate access road, Fung Ha Road and Hing Wah Estate access road.

# Timetable

From Hing Wah Estate	From Central (Exchange Square)	Frequency minutes
	Mondays to Saturdays	
6.30 a.m 6.15 p.m.	7.25 a.m 7.10 p.m.	15/20
	Sundays and Public Holidays	
7.15 a.m 6.15 p.m.	8.10 a.m 7.10 p.m.	18/20

		Outv	vard				Inward	•
Hing Wah Estate \$3.70 Shau Kei Wan (Aldrich Street) \$3.70 \$3.40 North Point (Kam Hong Street)			Central (Exchange Square) \$3.70 North Point (Wing Hing Street) \$3.70 \$2.70 North Point (Shu Kuk Street)					
\$3.70 \$3.70	\$3.40 \$3.40	\$3.00 \$3.00	Excels \$2.50	ior Hotel Central (Exchange Square)	\$3.70	\$2.70		Hing Wah Estate

No half fare for children

Journey time

55 minutes

## Southern Route No. 91

Route-13.0 km

Ap Lei Chau Estate to Central (HYF Central Ferry Piers): via + (Yi Nam Road, South Horizons Drive), Ap Lei Chau Bridge Road, \*(Ap Lei Chau Drive, Lei Tung Estate Road, Ap Lei Chau Drive, Ap Lei Chau Bridge Road), Aberdeen Praya Road, Shek Pai Wan Road, Pok Fu Lam Road, Queen's Road West, Water Street, Des Voeux Road West, Connaught Road West, Connaught Road Central, Harbour View Street and Road D5.

Central (HYF Central Ferry Piers) to Ap Le Chau Estate: via Road D3, Road D5, Harbour View Street, Connaught Road Central, Jubilee Street, Queen's Road Central, Queen's Road West, Pok Fu Lam Road, Shek Pai Wan Road, Aberdeen Praya Road, Aberdeen Main Road, Ap Lei Chau Bridge Road, \*(Ap Lei Chau Drive, Lei Tung Estate Road, Ap Lei Chau Drive and Ap Lei Chau Bridge Road), + (Yi Nam Road, South Horizons Drive and Yi Nam Road).

Timetable

From Ap Lei Chau Estate	From Central (HYF Central Ferry Piers)	Frequency minutes
	Mondays to Saturdays	
5.50 a.m 11.45 p.m.	6.25 a.m. – 11.50 p.m.	10/20
	Sundays and Public Holidays	
6.00 a.m 11.45 p.m.	6.45 a.m. – 12.30 a.m.	15

Faretable

Air-conditioned bus services

Outward			Inward				
Ap Lei Chau Estate \$5.40 Queen Mary Hospital \$5.40 \$4.60 Des Voeux Road West \$5.40 \$4.60 \$3.10 Central (HYF Central Ferry Piers)			\$5.40 \$5.40	Queen	Mary H Tin W		
Non Air-conditioned bus services							
A					Turn and	1	

Outwara	(nwunu				
Ap Lei Chau Estate	Central (HYF Central Ferry Piers)				
\$3.40 Queen Mary Hospital	\$3.40 Queen Mary Hospital				
\$3.40 \$3.10 Des Voeux Road West	\$3.40 \$3.10 Tin Wan				
\$3.40 \$3.10 \$2.30 Central (HYF Central	\$3.40 \$3.10 \$1.90 Ap Lei Chau				
Ferry Piers)	Estate				

Journey time 30 minutes

## Southern Route No. 91A

Route-5.1 km

Ap Lei Chau Estate to Wah Fu (South): via Ap Lei Chau Bridge Road, Aberdeen Praya Road, Shek Pai Wan Road and Wah Fu Road.

Wah Fu (South) to Ap Lei Chau Estate: via Wah Fu Road, Shek Pai Wan Road, Aberdeen Praya Road, Aberdeen Main Road and Ap Lei Chau Bridge Road.

Timetable

From Ap Lei Chau Estate

From Wah Fu (South)

Frequency minutes

Sundays and Public Holidays only

8.00 a.m. - 7.00 p.m.

8.15 a.m. - 7.15 p.m.

20

Faretable

\$1.90 per single journey

Journey time

17 minutes

## Southern Route No. 93

Route-14.8 km

Ap Lei Chau Estate to Robinson Road (Circular): via Ap Lei Chau Bridge Road, Aberdeen Praya Road, Shek Pai Wan Road, Pok Fu Lam Road, flyover, Bonham Road, Park Road, Robinson Road, Garden Road, Upper Albert Road, Caine Road, Bonham Road, Pok Fu Lam Road, Shek Pai Wan Road, Aberdeen Praya Road and Ap Lei Chau Bridge Road.

Timetable

From Ap Lei Chau Estate

Frequency minutes

Mondays to Saturdays only

7.00 a.m. - 7.20 a.m.

20

(No service on Sundays Public and School Holidays )

Faretable

Air-conditioned bus services

Ap Lei Chau/South Horions

\$5.40 Queen Mary Hospital

\$5.40 \$4.60 Robinson Road

<sup>\*</sup>Special journeys will be operated from South Horizons to Robinson Road at 7.00 a.m. and 7.15 a.m. by air-conditioned double deckers

#### Non Air-conditioned bus services

Ap Lei Chau Estate

\$3.40 Queen Mary Hospital

\$3.40 \$3.10 Bonham Road/Park Road junction

-- \$3.40 Queen Mary Hospital

- \$3.40 \$3.10 Tin Wan

— \$3.40 \$3.10 \$1.90 Ap Lei Chau Estate

Journey time

60 minutes

# Southern Route No. 93A

#### Route-15.2 km

Lei Tung Estate to Robinson Road: via Lei Tung Estate Road, Ap Lei Chau Drive, Ap Lei Chau Bridge Road, Aberdeen Main Road, Aberdeen Praya Road, Shek Pai Wan Road, Pok Fu Lam Road, flyover, Bonham Road, Park Road, Robinson Road (Terminates at the last bus stop in Robinson Road junction with Garden Road).

Timetable

From Lei Tung Estate

Frequency minutes

Mondays to Saturdays only
(No Service on Sundays Public and School Holidays)

7.00 a.m. - 7.20 a.m.

20

#### Faretable

Air-conditioned bus services

Lei Tung Estate

\$5.40 Queen Mary Hospital

\$5.40 \$4.60 Robinson Road

Non Air-conditioned bus services

Lei Tung Estate

\$3.40 Queen Mary Hospital

\$3.40 \$3.10 Robinson Road

Journey time

40 minutes

# Southern Route No. 94

## Route-13.0 km

Lei Tung Estate to Central (HYF Central Ferry Piers): via Lei Tung Estate Road, Ap Lei Chau Drive, Ap Lei Chau Bridge Road, Aberdeen Main Road, Aberdeen Praya Road, Shek Pai Wan Road, Pok Fu Lam Road, Queen's Road West, Water Street, Des Voeux Road West, Connaught Road West, Connaught Road Central, Connaught Place and Road D5.

Central (HYF Central Ferry Piers) to Lef Tung Estate: via Road D3, Road D5, Harbour View Street, Connaught Road Central, Jubilee Street, Queen's Road Central, Queen's Road West, Pok Fu Lam Road, Shek Pai Wan Road, Aberdeen Praya Road, Aberdeen Main Road, Ap Lei Chau Bridge Road, Ap Lei Chau Drive and Lei Tung Estate Road.

From Lei Tung Estate

From Central (HYF Central Ferry Piers)

Frequency minutes

Mondays to Saturdays

6.25 a.m. - 7.25 p.m

7.10 a.m. - 8.00 p.m.

10/20

(No Service on Sundays and Public Holidays)

Faretable

Outward

Inward

Lei Tung Estate \$3.40 Queen Mary Hospital \$3.40 \$3.10 Des Voeux Road West \$3.40 \$3.10 \$2.30 Central (HYF

\$3.40 Queen Mary Hospital \$3.40 \$3.10 Tin Wan

\$3.40 \$3.10 \$1.90 Lei Tung Estate

Central (HYF Central Ferry Piers)

Central Ferry Piers)

Journey time
30 minutes

### Southern Route No. 94A

Route-10.1 km

Wah Fu (Central) to Lei Tung Estate (Circular): via Wah Fu Road, Shek Pai Wan Road, Aberdeen Praya Road, Aberdeen Main Road, Chengtu Road, Wu Nam Street, Tung Sing Road, Aberdeen Main Road, Aberdeen Praya Road, Ap Lei Chau Bridge Road, Ap Lei Chau Drive, Lei Tung Estate Road, Ap Lei Chau Drive, Ap Lei Chau Bridge Road, Aberdeen Praya Road, flyover, Aberdeen Main Road, Lok Yeung Street, Tung Sing Road, Aberdeen Main Road, flyover, Aberdeen Praya Road, Shek Pai Wan Road and Wah Fu Road.

Timetable

From Wah Fu (Central)

Frequency minutes

Daily

6.15 a.m. - 7.45 p.m.

7/10

**Faretable** 

\$1.90 per single journey

Journey time

41 minutes

### Southern Route No. 95

# Route-3.7 km

Ap Lei Chau Estate to Shek Pai Wan (Circular): via Ap Lei Chau Bridge Road, Aberdeen Praya Road, flyover, Aberdeen Main Road, Aberdeen Reservoir Road, Yue Kwong Road, Aberdeen Reservoir Road, Aberdeen Main Road, Aberdeen Praya Road and Ap Lei Chau Bridge Road.

From Ap Lei Chau Estate

From Shek Pai Wan

Frequency minutes

Daily

5.05 a.m. -- 5.45 a.m.\* 6.09 a.m. - 11.46 p.m.

6.25 a.m. - 12.00 midnight

20 7/10

\* Operate from Ap Lei Chau to Aberdeen (Lok Yeung Street) from Mondays to Saturdays (except Holidays) only.

#### Faretable

\$1.90 per single journey

(Ap Lei Chau Estate to Yue Kwong Road \$1.90)

(Aberdeen Reservoir Road to Ap Lei Chau Estate \$1.90)

Journey time

25 minutes

# Southern Express Route No. 95A

### Route-4.5 km

Aberdeen to Ap Lei Chau (Lee Nam Road Industrial Area): via Aberdeen Main Road, Lok Yeung Street, Tung Sing Road, Aberdeen Main Road, Aberdeen Praya Road, Ap Lei Chau Bridge Road, Ap Lei Chau Bus Terminus, Ap Lei Chau Bridge Road, Lee Nam Road, Lee Hing Street and Lee King Street.

Ap Lei Chau (Lee Nam Road Industrial Area) to Aberdeen: via Lee King Street, Lee Nam Road, Ap Lei Chau Bridge Road, Ap Lei Chau Bus Terminus, Ap Lei Chau Bridge Road, Aberdeen Praya Road, flyover, Aberdeen Main Road, Aberdeen Praya Road and Wu Nam Street.

Timetable

From Aberdeen

From Lee Nam Industrial Area

Frequency

minutes

Mondays to Saturdays only (No Service on Sundays and Public Holidays)

6.45 a.m. - 6.50 p.m.

11.00 a.m. - 7.05 p.m.

15/30

Faretable

\$1.90 per single journey

Journey time

Inward: 12 minutes

Outward: 14 minutes

### Southern Route No. 95B

# Route-8.9 km

South Horizons to Wong Chuk Hang (Circular): via South Horizons Drive, Ap Lei Chau Bridge Road, #(Ap Lei Chau Drive, Lei Tung Estate Road, Ap Lei Chau Drive, Ap Lei Chau Bridge Road), Wong Chuk Hang Road, Ocean Park Road, Ocean Park roundabout, Heng Yip Road, Police School Road, Nam Long Shan Road, Wong Chuk Hang Road, Ap Lei Chau Bridge Road, \*(Ap Lei Chau Drive, Lei Tung Estate Road, Ap Lei Chau Drive, Ap Lei Chau Bridge Road.) Yi Nam Road and South Horizons Drive.

From South Horizons	Frequency minutes
Mondays to Fridays	
#6.55 a.m 9.10 a.m. *3.15 p.m 7.00 p.m.	15 15
Saturdays	
#6.55 a.m. – 9.10 a.m.	15

(No Service on Sundays and Public Holidays)

#From 6.55 a.m. - 9.10 a.m., journeys towards Wong Chuk Hang only will route via Lei Tung Estate. \*From 3.15 p.m. - 7.00 p.m., journeys towards South Horizons only will route via Lei Tung Estate.

### Faretable

Non air-conditioned bus services

\$1.90 per single journey

(South Horizons to Wong Chuk Hang Estate - \$1.90)

(Wong Chuk Hang Estate to South Horizons - \$1.90)

Air-conditioned bus services

\$2.40 per single journey

(South Horizons to Wong Chuk Hang Estate - \$2.40)

(Wong Chuk Hang Estate to South Horizons - \$2.40)

Journey time

27 minutes

### Special Air-conditioned Route No. 260X

### Route-10.6 km

Central (Exchange Square) to Repulse Bay: via Connaught Road Central, Edinburgh Place, Connaught Road Central, Harcourt Road, Cotton Tree Drive slip road, Queensway, Rodney Street, Drake Street, Tamar Street, Queensway, Queen's Road East, Wong Nai Chung Road, Aberdeen Tunnel, Wong Chuk Hang Road, Island Road, Repulse Bay Road, South Bay Road and Repulse Bay Road.

Repulse Bay to Central (Exchange Square): via Repulse Bay Road, Island Road, Wong Chuk Hang Road, Aberdeen Tunnel, Wong Nai Chung Road, Queen's Road East, Queensway, Queen's Road Central, Pedder Street, Connaught Road Central, Connaught Place and Harbour View Street.

#### Timetable

From Central (Exchange Square) From Repulse Bay Frequency minutes Mid-Autumn Festival only

8.00 p.m. ~ 4.00 a.m. 8.40 p.m. - 4.40 a.m. 20

\* Headway and hours of operation may be adjusted to suit traffic requirements

### Faretable

# Air-conditioned

Central (Exchange Square) to Repulse Bay \$5.50 Queen's Road East to Central (Exchange Square) \$2.60

<sup>\*</sup>Concessionary fares are not applicable

Journey time 35 minutes

# Express Coach Route No. 262

Route-13.4 km

Central (Exchange Square) to Ma Hang Estate: via Connaught Road Central, Edinburgh Place, Connaught Road Central, Harcourt Road, Cotton Tree Drive slip road, Queensway, Queen's Road East, Wong Nai Chung Road, Aberdeen Tunnel, Wong Chuk Hang Road, Island Road, Repulse Bay Road, Stanley Gap Road and Chung Hom Kok Road, Chung Ham Kok Bus Terminus, Chung Hom Kok Road, Cape Road.

Chung Hom Kok to Central (Bus Station): via Cape Road, Chung Hom Kok Road, Chung Hom Kok Bus Terminus, Chung Hom Kok Road, Stanley Gap Road, Repulse Bay Road, Island Road, Wong Chuk Hang Road, Aberdeen Tunnel, Wong Nai Chung Road, Queen's Road East, Queensway, Queen's Road Central, Pedder Street, Connaught Road Central, Connaught Place and Harbour View Street.

Timetable

From Central (Bus Station)

From Chung Hom Kok

Frequency minutes

Mondays to Saturdays only
(No Service on Sundays and Public Holidays)

4,15 p.m. - 7.25 p.m.

7.00 a.m. - 9.05 a.m.

25/30

Faretable

Air-conditioned bus

\$9.10 per single journey Section fare between Repulse Bay and Central \$5.60 No half fare for children Section fare between Queen's Road East and Central \$2.60

Journey time 40 minutes

### Recreation Route No. 304

Route-11.6 km

Causeway Bay to Wah Fu (South): via Causeway Road, King's Road, Ngan Mok Street, Lau Li Street, King's Road, Causeway Road, Irving Street, Pennington Street, Yee Wo Street, Hennessy Road, Canal Road bus only road, Canal Road East, Leighton Road, Morrison Hill Road, Wong Nai Chung Road, Aberdeen Tunnel, Wong Chuk Hang Road, Nam Long Shan Road, Wong Chuk Hang Estate Bus Terminus, Nam Long Shan Road, Wong Chuk Hang Road, Aberdeen Main Road, Aberdeen Praya Road, Shek Pai Wan Road and Wah Fu Road.

Wah Fu (South) to Causeway Bay: via Wah Fu Road, Shek Pai Wan Road, Aberdeen Praya Road, Aberdeen Main Road, Wong Chuk Hang Road, Nam Long Shan Road, Wong Chuk Hang Estate Bus Terminus, Nam Long Shan Road, Wong Chuk Hang Road, Aberdeen Tunnel, Wong Nai Chung Road, Morrison Hill Road, Tin Lok Lane, Hennessy Road, Yee Wo Street and Causeway Road.

Timetable

From Causeway Bay

From Wah Fu (South)

Frequency minutes

Lunar New Year's Day only

12.30 a.m. - 5.10 a.m.

11.55 p.m. - 4.30 a.m.

8

Frequency and period of operation may be adjusted to suit traffic requirements

Faretable

\$7.00 per single journey No half fare for children

Journey time

34 minutes

#### Recreation Route No. 308

#### Route-9.5 km

Cauweway Bay (Causeway Road) to Siu Sai Wan: via Causeway Road, King's Road, Kornhill Road, King's Road, Shau Kei Wan Road, Chai Wan Road, Wan Tsui Road, Chai Wan Road, Wing Tai Road, Ka Yip Street, Sheung On Street, Chai Wan Road and Siu Sai Wan Road.

Siu Sai Wan to Causeway (Causeway Road): via Siu Sai Wan Road, Chai Wan Road, Wan Tsui Road, Chai Wan Road, Shau Kei Wan Road, King's Road, Kornhill Road, King's Road, Causeway Road, Irving Street, Pennington Street, Yee Wo Street and Causeway Road.

### Timetable

From Causeway Bay	From Siu Sai Wan	Frequency minutes
Lunar N	ew Year Eve and Lunar New Year Day only	
11.30 p.m 4.30 a.m.	12.10 a.m. – 5.10 a.m.	10
	New Year Eve and Day only	
8 00 n m = 2 00 a m	8 42 pm = 2 45 am	12

Frequency and peridod of operation may be adjusted to suit traffic requirements

Faretable

\$5.00 per single journey No half fare for children

Journey tîme

35 minutes

# Recreation Route No. 338

# Route-8 km

Chi Fu Fa Yuen to Aberdeen (Circular): via Chi Fu Road, Pok Fu Lam Road, Shek Pai Wan Road, Aberdeen Praya Road, Wu Nam Street, Tung Sing Road, Aberdeen Main Road, flyover, Aberdeen Praya Road, Shek Pai Wan Road, Wah Fu Road, Shek Pai Wan Road, Pok Fu Lam Road and Chi Fu Road.

Timetable

From Chi Fu Fa Yuen

Frequency minutes

Saturdays, Sundays and Public Holidays only

11.00 a.m. - 8.00 p.m.

\$1.90 per single journey (Chi Fu Fa Yuen to Chengtu Road - \$1.90) (Chengtu Road to Chi Fu Fa Yuen - \$1.90)

Journey time 24 minutes

### Recreation Route No. 357

Route-7.2 km

Central (Exchange Square) to Chinese Christian Cemeterty (Circular): via Connaught Road Central, Queen Victoria Street, Queen's Road Central, Queen's Road West, Belcher's Street, Victoria Road, Sassoon Road, Pok Fu Lam Road, Queen's Road West, Water Street, Des Voeux Road West, Connaught Road West, Connaught Road Central and Harbour View Street.

Timetable

From Central (Exchange Square)

Frequency minutes

Operated on the occasion of Ching Ming Festival and Chung Yeung Festival only

7.00 a.m. - 5.52 p.m.

7/10

Frequency and hours of operation may be adjusted to suit traffic requirements

Faretable

\$5.00 per single journey

Journey time

50 minutes

### Recreation Route No. 374

Route-9.2 km

Wah Kwai Estate to Repulse Bay: via Tin Wan Praya Road, Aberdeen Praya Road, Shek Pai Wan Road, Aberdeen Praya Road, Aberdeen Main Road, Aberdeen Praya Road, Wong Chuk Hang Road, Island Road, Repulse Bay Road, South Bay Road and Repulse Bay Road.

Repulse Bay to Wah Kwai Estate: via Repulse Bay Road, Island Road, Wong Chuk Hang Road, Aberdeen Praya Road and Tin Wan Praya Road.

Timetable

From Wah Kwai Estate

From Repulse Bay

Frequency minutes

Sundays and Public Holidays in Summer Swimming Season only (weather permitting)

8.30 a.m. - 7.40 p.m.

9.00 p.m. - 8.10 p.m.

20/30

Faretable

Outward

Inward

\$5.00 per single journey

Repusle Bay \$5.00 Wong Chuk Hang Road o/s Aberdeen Sports Ground \$5.00 \$2.30 Wah Kwai Estate Journey time 25 minutes

### Recreation Route No. 388

Route-3.2 km

Chai Wan MTR Bus Station to Chai Wan Cemetery (Circular): via Ning Foo Street, Chai Wan MTR Station, Kut Shing Street, Chai Wan Road, Wan Tsui Road, Lin Shing Road, Cape Collinson Road, Shek O Road, Tai Tam Road, Chai Wan Road, Island Eastern Corridor slip road and Ning Foo Street.

Timetable

From Chai Wan MTR Bus Station

Frequency minutes

Operated on the occasion of Ching Ming Festival and Chung Yeung Festival only

7.00 a.m. - 5.40 p.m.

5/10

Frequency and hours of operation may be adjusted to suit traffic requirements

Faretable

\$4.00 per single journey No half fare for children

Journey time

40 minutes

#### Recreation Route No. 389

Route-8.9 km

Shau Kei Wan to Chai Wan Cemetery (Circular): via Aldrich Street, Po Man Street, Mong Lung Street, Tung Hei Road, Island Eastern Corridor, Island Eastern Corridor slip road, Chai Wan Road, Wan Tsui Road, Lin Shing Road, Cape Collinson Road, Shek O Road, Tai Tam Road, Chai Wan Road, Shau Kei Wan Road, Aldrich Street and Nam On Street.

Timetable

From Shau Kei Wan

Frequency minutes

Operated on the occasion of Ching Ming Festival and Chung Yeung Festival only

7.00 a.m. - 5.54 p.m.

6/12

Frequency and hours of operation may be adjusted to suit traffic requirements

Faretable

\$5.00 per single journey No half fare for children

Journey time

48 minutes

#### Recreation Route No. 392

Route-10.5 km

Causeway Bay to South Horizons: via Causeway Bay, King's Road, Ngan Mok Street, Lau Li Street, King's Road, Causeway Road, Irving Street, Pennington Street, Yee Wo Street, Hennessy Road, Canal Road bus only road, Canal Road East, Morrison Hill Road, Wong Nai Chung Road, Aberdeen Tunnel, Wong Chuk Hang Road, Ap Lei Chau Bridge Road, Ap Lei Chau Drive, Lei Tung Estate Road, Ap Lei Chau Drive and Ap Lei Chau Bridge Road.

South Horizons to Causeway Bay: via Ap Lei Chau Bridge Road, Ap Lei Chau Drive, Lei Tung Estate Road, Ap Lei Chau Drive, Ap Lei Chau Bridge Road, Wong Chuk Hang Road, Aberdeen Tunnel, Wong Nai Chung Road, Morrison Hill Road, Tin Lok Lane, Hennessy Road, Yee Wo Street and Causeway Bay.

Timetable

From Causeway Bay

From Ap Lei Chau Estate

Frequency minutes

Lunar New Year's Day only

12.30 a.m. - 5.12 a.m.

12.00 midnight -4.42 a.m.

8

Frequency and period of operation may be adjusted to suit traffic requirements

Faretable

\$6.00 per single journey No half fare for children

Journey time 30 minutes

# Recreation Route No. 399

Route-10.2 km

South Horizons to Repulse Bay: via Ap Lei Chau Bridge Road, Ap Lei Chau Drive, Lei Tung Estate Road, Ap Lei Chau Drive, Ap Lei Chau Bridge Road, Wong Chuk Hang Road, Nam Long Shan Road, (Wong Chuk Hang Estate Bus Terminus), Nam Long Shan Road, Wong Chuk Hang Road, Island Road, Repulse Bay Road, South Bay Road and Repulse Bay Road.

Repulse Bay to South Horizons: via Repulse Bay Road, Island Road, Wong Chuk Hang Road, Ap Lei Chau Bridge Road, Ap Lei Chau Drive, Lei Tung Estate Road, Ap Lei Chau Drive, Ap Lei Chau Bridge Road, Lee Nam Road, South Horizons Drive and Ap Lei Chau Bridge Road.

Timetable

From South Horizons

From Repulse Bay

Frequency minutes

Sundays and Public Holidays in Summer Swimming Season only (weather permitting)

9.00 a.m. - 7.00 p.m.

9.40 p.m. - 7.40 p.m.

30

Frequency and hours of operation may be adjusted to suit traffic requirements

Faretable

Outward

Inward

\$5.00 per single journey

Repusle Bay \$5.00 Wong Chuk Hang Road o/s Aberdeen Sports Ground \$5.00 \$2.20 South Horizons

Journey time

35 minutes

### Air-conditioned Bus Urban Route No. 500

Route-2.1 km

Central (HYF Central Ferry Piers) to Admiralty MTR Station (West): via Road D3, Road D5, Harbour View Street, Connaught Road Central, Queen Victoria Street, Des Voeux Road Central, Chater Road, Murray Road, Queensway, Tamar Street and Drake Street.

Timable

From Central (HYF Central Ferry Piers)

Mondays to Saturdays only
(No Service on Sundays and Public Holidays)

8.00 a.m.

8.20 a.m.

8.40 a.m.

9.15 a.m.

The departure time will be adjusted slightly to suit the arrival time of Tuen Mun—Central catamaran service.

Faretable

\$2.60 per single journey

Journey time

13 minutes

#### Air-conditioned Bus Route No. 504

Route--11.8 km

Wah Fu (South) to Wan Chai Ferry: via Wah Fu Road, Shek Pai Wan Road, Pok Fu Lam Road, flyover, Chi Fu Road, Claymore Avenue, Pok Fu Lam Road, Hill Road flyover, Connaught Road West, Connaught Road Central, Harcourt Road, Cotton Tree Drive slip road, Queensway, Hennessy Road, Fleming Road, flyover and Wan Chai Ferry Bus Terminus access road.

Wan Chai Ferry to Wah Fu (South): via Wan Chai Ferry Bus Terminus access road, flyover, Fleming Road, Hennessy Road, Queensway, Des Voeux Road Central, Queen Victoria Street, Queen's Road Central, Queen's Road West, Pok Fu Lam Road, Claymore Avenue, Chi Fu Road, Pok Fu Lam Road, Shek Pai Wan Road and Wah Fu Road.

Timetable

From Wah Fu

From Wan Chai Ferry

Frequency minutes

Mondays to Saturdays

7.20 a.m. - 4.26 p.m.

10.12 a.m. - 7.39 p.m.

12/15

(No Service on Sundays and Public Holidays)

Faretable

Air-conditioned bus

Inward

Outward

 Wah Fu (South)
 Wan Chai Ferry

 \$5.40 Queen Mary Hospital
 \$5.40 Queen Mary Hospital

 \$5.40 \$4.60 Sun Tak Centre
 \$5.40 \$3.60 Chi Fu Fa Yuen

 \$5.40 \$4.60 \$3.10 Wan Chai Ferry
 \$5.40 \$3.60 \$3.10 Wah Fu (South)

Non-air-conditioned Service:

Charge same fare as Route 40 in the event of failure of air-conditioning equipment.

Journey time
33 minutes

### Air-conditioned Bus Route No. 537

Route-7.7 km

Chi Fu Fa Yuen to Admiralty MTR Station (West): via Chi Fu Road, Claymore Avenue, flyover, Pok Fu Lam Road, Hill Road flyover, Connaught Road West, Western Fire Services Street, Connaught Road Central, Harcourt Road, Cotton Drive slip road, Queensway, Tamar Street and Drake Street \*(Cotton Tree Drive slip Road, Harcourt Road, Gloucester Road, Fleming Road, Wan Chai Ferry Pier Bus Terminus access road).

Admiralty MTR Station (West) to Chi Fu Fa Yuen: via Drake Street, Cotton Tree Drive slip road, Cotton Tree Drive, flyover, Queensway, Des Voeux Road Central, Queen Victoria Street, Queen's Road Central, Queen's Road West, Pok Fu Lam Road, Claymore Avenue and Chi Fu Road.

### Timetable

From Chi Fu Fa Yuen

From Admiralty (West)

Frequency minutes

Mondays to Saturdays

7.20 a.m. - 8.40 a.m. \*8.40 a.m. - 9.40 a.m.

12

12

(No service on Sundays and Public Holidays)

\*These journey will be extended to Wan Chai Ferry.

## Faretable

Outward

Inward

Admiralty MTR Station (West) \$5.40 Queen Mary Hospital \$5.40 \$4.60 Chi Fu Fa Yuen Chi Fu Fa Yuen \$5.40 Oueen Mary

\$5.40 Queen Mary Hospital \$5.40 \$4.60 Shun Tak Centre \$5.40 \$4.60 \$3.10 Admiralt

\$3.10 Admiralty MTR Station (West)

Non-air-conditioned: (charge same fare as Route 37 in the event of failure of air-conditioning equipment)

Journey time

24 minutes

### Air-conditioned Bus Route No. 543

Route-10.8 km

Wah Kwai to Central (Exchange Square): via Tin Wan Praya Road, Tin Wan Hill Road, Shek Pai Wan Road, Aberdeen Praya Road, Aberdeen Bus Terminus, Aberdeen Main Road, Wong Chuk Hang Road, Aberdeen Tunnel, Wong Nai Chung Road, Morrison Hill Road, Tin Lok Lane, Hennessy Road, Queensway, Queen's Road Central, Pedder Street, Connaught Place and Harbour View Street.

Central (Exchange Square) to Wah Kwai: via Connaught Road Central, Harcourt Road, Cotton Tree Drive slip road, Queensway, Rodney Street, Admiralty MTR Station (East), Drake Street, Tamar Street, Queensway, Hennessy Road, Fleming Road, Wan Chai Road, Morrison Hill Road, Wong Nai Chung Road, Aberdeen Tunnel, Wong Chuk Hang Road, Aberdeen Praya Road and Tin Wan Praya Road.

1	imetable	

From Wah Kwai	From Central (Exchange Square)	Frequency minutes
	Mondays to Saturdays	
6.45 a.m 6.36 p.m.	7.30 a.m. – 7.25 p.m.	15/18
	Sundays and Public Holidays	
7.30 a.m 6.34 p.m.	8.15  a.m. - 7.19  p.m.	18/20

Air-conditioned bus

\$5.40 per single journey

(\$3.10 after passing through the Aberdeen Tunnel)

Journey time

From Wah Kwai to Central:45 minutes From Central to Wah Kwai: 35 minutes

#### Air-conditioned Bus Route No. 590

# Route-10.8 km

South Horizons to Central (Exchange Square): via Yi Nam Road, South Horizons Drive, Ap Lei Chau Bridge Road, Wong Chuk Hang Road, Aberdeen Tunnel, Wong Nai Chung Road, Morrison Hill Road, Tin Lok Lane, Hennessy Road, Tonnochy Road, Gloucester Road, Harcourt Road, Cotton Tree Drive slip road, Lambeth Walk, Chater Road, Jackson Road, Connaught Road Central, Connaught Place and Harbour View Street.

Central (Exchange Square) to South Horizons: via Connaught Road Central, Harcourt Road, Cotton Tree Drive slip road, Queensway, Rodney Street, Admiralty MTR Station (East). Drake Street, Tamar Street, Queensway, Arsenal Streeet, Gloucester Road, Fleming Road, Wan Chai Ferry Pier Bus Terminus, Fleming Road, Wan Chai Road, Morrison Hill Road, Wong Nai Chung Road, Aberdeen Tunnel, Wong Chuk Hang Road, Ap Lei Chau Bridge Road, Yi Nam Road, South Horizons Drive and Vi Nam Road

monzous Difve and 11 Nam Ko	au.	
Timetable From South Horizons	From Central	Frequency
	1 / 5/10 <b>(33/10/10</b>	minutes
	Mondays to Saturdays	
6.00 a.m 11.40 p.m.	9.15 a.m. – 12.20 a.m.	5/15
	Sundays and Public Holidays	
6.10 a.m 11.40 p.m.	6.50 a.m. – 12.20 a.m.	10

- # Journeys departing from South Horizons at 7.30 a.m., 7.40 a.m., 7.50 a.m., 8.00 a.m., 8.10 a.m., 8.20 a.m. and 8.30 a.m. on Mondays to Saturdays will be operated via Canal Road West, Canal Road flyover and Gloucester Road in lieu of Tin Lok Lane, Hennessy Road and Tonnochy Road.
- ## Journeys departing from Central at 5.38 p.m., 5.51p.m., 6.09.p.m., 6.27 p.m. and 6.45 p.m. on Mondays to Fridays will be operated via Harcourt Road, Gloucester Road, Canal Road flyover to Aberdeeen Tunnel. Then as normal Route 590 to South Horizons.

Air-conditioned bus

\$5.40 per single journey

(\$3.10 after passing through the Aberdeen Tunnel)

Journey time

35 minutes

# Air-conditioned Bus Route No. 595

Route-3.7 km

Ap Lei Chau (South Horizons) to Aberdeen (Circular): via Ap Lei Chau Bridge Road, Aberdeen Praya Road, flyover, Aberdeen Main Road, Lok Yeung Street, Chengtu Road, Aberdeen Main Road, Ap Lei Chau Bridge Road, Lee Nam Road, South Horizons Drive and Ap Lei Chau Bridge Road.

Timetable

From South Horizons	Frequency minutes
Daily	
6.15 a.m 11.45 p.m.	10

Faretable

Air-conditioned bus

\$2.40 per single journey

Journey time

18 minutes

# Island Eastern Corridor Express Route No. 720

Route-10.6 km

Shau Kei Wan to Central (Gilman Street): via unnamed road, Nam On Lane, Shau Kei Wan Road, Tai Hong Street, Island Eastern Corridor, Victoria Park Road, Gloucester Road, Harcourt Road, Cotton Tree Drive slip road, Lambeth Walk, Murray Road, Chater Road, Jackson Road. Connaught Road and Central and Gilman Street.

Central (Gilman Street) to Shau Kei Wan: via Gilman Street, Des Voeux Road Central, Pedder Street, Connaught Road Central, Harcourt Road, Cotton Tree Drive slip road, Queensway, Rodney Street, Admiralty MTR Station (East), Drake Street, Tamar Street, Queensway, Hennessy Road, Fenwick Street, Lockhart Road, Arsenal Street, flyover, Gloucester Road, Fleming Road, Convention Avenus, Hung Hing Road, Hung Hing Road flyover, Victoria Park Road, Island Eastern Corridor, Tai On Street, Shau Kei Wan Road, Aldrich Street and Nam On Street.

Timetable From Shau Kei Wan	From Central (Gilman Street)	Frequency minutes
	Mondays to Fridays	
6.30 a.m 9.30 a.m. 4.00 p.m 6.36 p.m.	7.06 a.m. – 10.06 a.m. 4.36 p.m. – 7.12 p.m. *	6 6

From Shau Kei Wan	From Central (Gilman Street) F.	requency minutes
(No Service or	Saturdays only 1 Sundays and Public Holidays)	
6.30 a.m 9.30 a.m. 12.00 noon - 6.36 p.m.	7.06 a.m. – 10.06 a.m. 12.36 p.m. – 7.12 p.m.	6 6
Faretable		
Outward	Inward	
Shau Kei Wan \$3.70 Gloucester Road (Wan Chai Police Station)	Central (Gilman Street) \$3.70 Shau Kei Wan Road \$3.70 \$2.20 Shau Kei Wan	

\$3.70 \$2.50 Central (Gilman Street)
No half fare for children

Journey time

30 minutes

# Island Eastern Corridor Express Route No. 721

Route-8.8 km

Taikoo Shing to Central (Exchange Square): via Taikoo Shing Road, Tai Mou Avenue, Taikoo Wan Road, Island Eastern Corridor, Victoria Park Road, Gloucester Road, Harcourt Road, Cotton Tree Drive slip road, Lambeth Walk, Chater Road, Jackson Road, Connaught Road Central, Pedder Street, Connaught Place and Harbour View Street.

Central (Exchange Square) to Taikoo Shing: via Connaught Road Central, Harcourt Road, Cotton Tree Drive slip road, Queensway, Rodney Street, Admiralty MTR Station (East), Drake Street, Tamar Street, Queensway, Hennessy Road, Fenwick Street, Lockhart Road, Arsenal Street, flyover, Gloucester Road, Fleming Road, Convention Avenue, Hung Hing Road, Hung Hing Road flyover, Victoria Park Road, Island Eastern Corridor, Taikoo Wan Road, Tai Fung Avenue and Taikoo Shing Road.

Imeranie

From Taikoo Shing	From Central (Exchange Square)	Frequency minutes
	Mondays to Fridays	
6.35 a.m. – 9.30 a.m. —	4.55 p.m. – 6.55 p.m.	7/10 · 10
	Saturdays only (No Service on Sundays and Public Holidays)	
6.30 a.m 9.30 a.m.	<del>-</del>	7/10

### Faretable

Outward Inward

Taikoo Shing \$3.70 per single journey
\$3.70 Excelsior Hotel
\$3.70 \$2.5 Central (Exchange Square)

No half fare for children

Journey time

94 --- 1----

24 minutes

### Island Eastern Corridor Express Route No. 722

### Route-11.6 km

Yiu Tung Estate to Central (Rumsey Street): via Yiu Hing Road, Wai Hang Street, Tai Cheong Street, Shaukeiwan Road, King's Road, Kornhill Road, King's Road, flyover, Island Eastern Corridor, Victoria Park Road, Gloucester Road, Harcourt Road, Cotton Tree Drive, flyover, Queensway, Des Voeux Road Central, Wing Wo Street, Connaught Road Central and Rumsey Street.

Central (Rumsey Street) to Yiu Tung Estate: via Pier Road, Gilman Street, Connaught Road Central, Queen Victoria Street, Des Voeux Road Central, Chater Road, Murray Road, Queensway, Rodney Street, Admiralty MTR Station (East), Drake Street, Tamar Street, Queensway, Hennessy Road, Fenwick Street, Lockhart Road, Arsenal Street, flyover, Gloucester Road, Fleming Road, Convention Avenue, Hung Hing Road, Hung Hing Road flyover, Victoria Park Road, Island Eastern Corridor, Java Road, King's Road, Shaukeiwan Road, Tai Hong Street, Lei King Road, Tai On Street, Shing On Street and Yiu Hing Road.

### Timetable

From Yiu Tung Estate	From Central (Rumsey Street)	Frequency minutes
	Mondays to Fridays	
6.37 a.m. – 9.26 a.m. –	4.40 p.m. – 7.03 p.m.	13 13
	Saturdays (No Service on Sundays and Public Holidays)	
6.37 a.m. – 9.26 a.m.	_	13

### Faretable

Outward

Central (Rumsey Street) \$3.70 Java Road

\$3.70 \$2.30 Yiu Tung Estate

No half fare for children

Journey time
35 minutes

Inward

Yiu Tung Estate

\$3.70 Excelsior Hotel

\$3.70 \$2.50 Central (Rumsey Street)

# Island Eastern Corridor Express Route No. 780

Route-14.3 km

Siu Sai Wan to Central (Wing Wo Street): via Siu Sai Wan Road, Chai Wan Road, Wan Tsui Road, Chai Wan Road, Island Eastern Corridor, Victoria Park Road, Gloucester Road, Harcourt Road, Cotton Tree Drive, flyover, Queensway, Des Voeux Road Central and Wing Wo Street.

Central (Wing Wo Street) to Siu Sai Wan: via Wing Wo Street, Connaught Road Central, Rumsey Street, Des Voeux Road Central, Pedder Street, Connaught Road Central, Harcourt Road, Gloucester Road, Fleming Road, Convention Avenue, Hung Hing Road, Hung Hing Road flyover, Victoria Park Road, Island Eastern Corridor, Chai Wan Road, Wan Tsui Road, Chai Wan Road, Wing Tai Road, Ka Yip Street, Sheung On Street, Chai Wan Road and Siu Sai Wan Road.

Timetable

From Siu Sai Wan

From Central (Wing Wo Street)

Frequency minutes

Mondays to Saturdays

6.30 a.m. -- 11.08 p.m.

7.05 a.m. - 11.53 p.m.

8/13

From Siu Sai Wan	From Central (Wing Wo Street)	Frequency minutes
	Sundays and Public Holidays	
6.30 a.m. – 11.15 p.m.	7.15 a.m. – 12 midnight	12/15
Faretable		

Insuged

(Fare to be charged on air-conditioned buses are shown in brackets)

inwara
Central (Wing Wo Street)
\$4.50 Chai Wan Road (\$5.40)
\$4.50 \$2.20 Siu Sai Wan (\$5.40) (\$2.60)

No half fare for children

Journey time 43 minutes

### Island Eastern Corridor Express Route No. 781

#### Route—13.3 km

Chai Wan (Hing Wah) to Central (Exchange Square): via Hing Wah Estate access road, Fei Tsui Road, Wan Tsui Road, Chai Wan Road, Island Eastern Corridor slip road, Ning Foo Street, Lee Chung Street, Hong Man Street, Chai Wan Road, Island Eastern Corridor, Victoria Park Road, Gloucester Road, Harcourt Road, flyover, Connaught Road Central, Pedder Street, Connaught Place and Harbour View Street.

Central (Exchange Square) to Chai Wan (Hing Wah): via Connaught Road Cenatral, Queen Victoria Street, Des Voeux Road Central, Chater Road, Murray Road, Queensway, Hennessy Road, Fenwick Street, Lockhart Road, Arsenal Street, flyover, Gloucester Road, Fleming Road, Convention Avenue, Hung Hing Road, Hung Hing Road flyover, Victoria Park Road, Island Eastern Corridor, Chai Wan Road, Hong Man Street, Cheung Lee Street, Kut Shing Street, Chai Wan Road, Wan Tsui Road, Fei Tsui Road and Hing Wah Estate access road.

### Timetable

From Chai Wan (Hing Wah)	From Central (Exchange Square)	Frequency minutes
	Mondays to Fridays	
7.15 a.m. – 9.15 a.m. 4.30 p.m. – 6.45 p.m.	7.45 a.m 9.45 a.m. 5.00 p.m 7.15 p.m.	15 15
(1	Saturdays only No Service on Sundays and Public Holidays)	
7.15 a.m. – 9.15 a.m.	7.45  a.m. - 9.45  a.m.	15

Faretable

Outward Inward Chai Wan (Hing Wah) Central (Exchange Square) \$4.50 Excelsior Hotel \$4.50 Chai Wan Road \$4.50 \$2.20 Central (Exchange Square) \$4.50 \$2.50 Chai Wan (Hing Wah)

No half fare for children

Journey time 30 minutes

### Island Eastern Corridor Express Route No. 788

Route-13.8 km

Siu Sai Wan to Central (Wing Wo street): via Siu Sai Wan Road, Chai Wan Road, Wing Tai Road, Island Eastern Corridor, Victoria Park Road, Gloucester Road, Harcourt Road, Cotton Tree Drive, flyover, Queensway, Des Voeux Road Central and Wing Wo Street.

Central (Wing Wo Street) to Siu Sai Wan: via Wing Wo Street, Connaught Road Central, Rumsey Street, Des Voeux Road Central, Pedder Street, Connaught Road Central, Harcourt Road, Gloucester Road, Fleming Road, Convention Avenue, Hung Hing Road, Hung Hing Road flyover, Victoria Park Road, Island Eastern Corridor, Wing Tai Road, Chai Wan Road, Ka Yip Street, Sheung On Street, Chai Wan Road and Siu Sai Wan Road.

#### Timetable

From Siu Sai Wan	From Central (Wing Wo Street)	Frequency minutes
	Mondays to Fridays (No Service on Sundays and Public Holidays)	
6.42 a.m. – 9.30 a.m.	4.30 p.m. – 7.18 p.m.	6/18 10/12

Saturdays

6.42 a.m. - 9.30 a.m. 6/1812.42 p.m. - 2.30 p.m. 12

Note: Additional journeys may be operated by air-conditioned buses.

### Faretable

		Outward		In	ward
Central (	Wing Wo	Street)	Siu Sai	Wan	
\$4.50	Wing Ta	i Road	\$4.50	Glouces	ter Road
(\$5.40)	_		(\$5.40)	(Wan Cl	nai Police Station)
\$4.50 ´	\$2.20	Siu Sai Wan	\$4.50	\$2.50	Central
(\$5.40)	(\$2.60)		(\$5.40)	(\$2.60)	(Wing Wo Street)

Fares to be charged on air-conditioned service are shown in brackets. No half fare for children

Journey time

28 minutes

### (iii) KMB Kowloon Local Routes

# KOWLOON MOTOR BUS COMPANY (1933) LIMITED SERVICES

#### Kowloon Urban Route No. 1

Route-9.1 km

Star Ferry to Chuk Yuen Estate: via Salisbury Road, Nathan Road, Argyle Street, Reclamation Street, Mong Kok Road, Sai Yee Street, Prince Edward Road West, Tung Choi Street, Boundary Street, Grampian Road, Dumbarton Road, Junction Road, Tung Tau Tsuen Road, Fung Mo Street, flyover. Ma Chai Hang Road and Chuk Yuen Road.

Chuk Yuen Estate to Star Ferry: via Chuk Yuen Road, Ma Chai Hang Road, flyover, Fung Mo Street, Tung Tau Tsuen Road, Junction Road, Prince Edward Road West, Nathan Road and Salisbury Road.

### Timetable

From Chuk Yuen Estate	Frequency minutes
Mondays to Saturdays	
5.45 a.m. – 11.40 p.m.	5/10
Sundays and Public Holidays	
5.45 a.m. – 11.40 p.m.	5/10
	Mondays to Saturdays 5.45 a.m. – 11.40 p.m. Sundays and Public Holidays

Faretable

Non air-conditional bus services

\$3.20 per single journey

(From Fung Mo Street to Chuk Yuen Estate \$2.70)

Air-conditional bus services

\$4.30 per single journey

(From Nathan Road to Star Ferry - \$3.80)

(From Mongkok Road to Chuk Yuen Estate \$4.00)

Below scale fare authorized under section 13(4)(b), Public Bus Services Ordinance

Journey time

46 minutes

### Kowloon Urban Route No. 1A

Route-14.8 km

Star Ferry to Sau Mau Ping (Central): via Salisbury Road, Nathan Road, Argyle Street, Reclamation Street, Mong Kok Road, Sai Yee Street, Prince Edward Road West, Tung Choi Street, Boundary Street, Prince Edward Road West, Prince Edward Road East, Kwun Tong Road, Hip Wo Street, Hiu Kwong Street and Sau Ming Road.

Sau Mau Ping (Central) to Star Ferry: via Sau Ming Road, Hiu Kwong Street, Hip Wo Street, Tung Yan Street, Yue Man Square, Hong Ning Road, Kwun Tong Road, Prince Edward Road East, Prince Edward Road West, Nathan Road and Salisbury Road.

Timetable

Non air-conditioned but services

From Star Ferry	From Sau Mau Ping	Frequency minutes
	Mondays to Saturdays	
6.27 a.m 12.43 a.m.	5.30 a.m 11.37 p.m.	7/15

É

From Star Ferry	From Sau Mau Ping Sundays and Public Holidays	Frequency minutes
6.27 a.m. – 12.40 a.m.	5.30 a.m. – 11.40 p.m.	7/15
Faretable \$3.80 per single journey (From Kwun Tong Road near Yu (From Nathan Road to Star Ferry	ne Man Square to Sau Mau Ping — \$2.70) y — \$3.20)	
Air-conditioned bus services		
From Star Ferry	From Sau Mau Ping	Frequency minutes
	Mondays to Saturdays	
7.35 a.m 12.30 a.m.	6.30 a.m 11.30 p.m.	14/25
	Sundays and Public Holidays	
7.30 a.m. – 12.30 a.m.	6.30 a.m 11.30 p.m.	12/20
(From Nathan Road to Star Ferry (From Mongkok Road to San Ma	(San Po Kong) to Star Ferry — \$4.30) y — \$3.80)	ntral) — \$4.30)

## Kowloon Urban Route No. 2

# Route-7.1 km

66 minutes

Star Ferry to So Uk: via Salisbury Road, Nathan Road, Lai Chi Kok Road, Wong Chuk Street, Yu Chau Street, Yen Chow Street, Cheung Sha Wan Road, Tonkin Street, Po On Road and Cheung Fat Street.

So Uk to Star Ferry: via Kwong Lee Road, Tonkin Street, Castle Peak Road, Yen Chow Street, Lai Chi Kok Road, Nathan Road and Salisbury Road.

# Timetable

From So Uk	From Star Ferry	Frequency minutes
5.30 a.m I1.50 p.m.	6.15 a.m 12.35 a.m.	5/10

### Faretable

\$2.70 per single journey for non air-conditioned bus service
\$4.30 per single journey for air-conditioned coach service
(From Nathan Road/Bute Street Junction to Star Ferry — \$3.80)
(From Lai Chi Kok Road/Nathan Road Junction to So Uk — \$3.80)
Below scale fare authorized under section 13(4)(b), Public Bus Services Ordinance

# Journey time

45 minutes

#### Kowloon Urban Route No. 2A

Route-11.2 km

Lok Wah to So Uk: via Lok Wah Estate access road, Chun Wah Road, Ngau Tau Kok Bus Terminus, Jordan Valley North Road, Ngau Tau Kok Road, flyover, Kwun Tong Road, Prince Edward Road East, Prince Edward Road West, Argyle Street, Nathan Road, Lai Chi Kok Road, Tonkin Street, Po On Road and Cheung Fat Street.

So Uk to Lok Wah: via Kwong Lee Road, Tonkin Street, Lai Chi Kok Road, Nathan Road, Mong Kok Road, Sai Yeung Choi Street South, Argyle Street, Prince Edward Road West, Prince Edward Road East, Kwun Tong Road, Ngau Tau Kok Road, Chun Wah Road and Lok Wah Estate access road.

T'n	neta	ble

From So Uk	From Łok Wah	Frequency minutes
	Mondays to Saturdays	
5.50 a.m. – 12.40 a.m.	5.30 a.m 12.00 midnight	6/10
	Sundays and Public Holidays	
5.50 a.m 12.40 a.m.	5.30 a.m 12.00 midnight	6/10

#### Faretable.

Non air-conditioned bus services

\$3.20 per single journey

(From Ngau Tau Kok Road to Lok Wah - \$2.70)

Air-conditioned bus services

\$4.30 per single journey

(From Lai Chi Kok Road/Nathan Road junction to So Uk - \$3.80)

(From Ngau Tau Kok Road to Lok Wah — \$3.80)

Below scale fare authorized under section 13(4)(b), Public Bus Service Ordinance

Journey time

44 minutes

# Kowloon Urban Route No. 2B

Route-8.0 km

Chuk Yuen Estate to Cheung Sha Wan: via Chuk Yuen Road, Ma Chai Hang Road, flyover, Fung Mo Street, Fu Mei Street, Chuk Yuen Road, Junction Road, Waterloo Road, Cornwall Street, Nam Cheong Street, un Chau Street, Hing Wah Street, Cheung Sha Wan Road, Kom Tsun Street and Cheung Shun Street.

Cheung Sha Wan to Chuk Yuen Estate: via Cheung Shun Street, Tai Nan West Street, Castle Peak Road, Tai Po Road, Pak Tin Street, Woh Chai Street, Nam Cheong Street, Cornwall Street, Waterloo Road, Junction Road, Chuk Yuen Road, Fu Mei Street, Fung Mo Street, flyover, Ma Chai Hang Road and Chuk Yuen Road.

### Timetable

From Chuk Yuen Estate	From Cheung Sha Wan	Frequency minutes

Mondays to Saturdays

5.40 a.m. - 11.30 p.m. 6.15 a.m. - 12.10 a.m.

16/20

From Chuk Yuen Estate

From Cheung Sha Wan

Frequency minutes

Sundays and Public Holidays

5.40 a.m. - 11.30 p.m.

6.17 a.m. - 12.07 a.m.

16/25

Faretable

\$2.70 per single journey

Journey time
35 minutes

### Kowloon Urban Route No. 2C

Route-8.3 km

Yau Yat Tsuen to Star Ferry: via Tat Chee Avenue, To Yuen Street, Lung Chu Street, Tai Hang Tung Road, Nam Shan Chuen Road, Tai Hang Sai Street, Tai Hang Tung Road, Tai Hang Tung Bus Terminus, Tai Hang Tung Road, Boundary Street, Knight Street, Prince Edward Road West, Sai Yee Street, Argyle Street, Yim Po Fong Street, Waterloo Road, Wylie Road, Gascoigne Road, Jordan Road, Cox's Road, Austin Road, Cheong Wan Road, Hong Tai Path, Hong Wing Path, Hong Tat Path, Cheong Wan Road, Chatham Road South and Salisbury Road.

Star Ferry to Yau Yat Tsuen: via Salisbury Road, Chatham Road South, Austin Road, Cox's Road, Jordan Road, Gascoigne Road, Wylie Road, Waterloo Road, Yim Po Fong Street, Luen Wan Street, Bute Street, Sai Yee Street, Prince Edward Road West, Tung Choi Street, Boundary Street, Tai Hang Tung Road, Tong Yam Street, Tai Hang Tung Road, To Yuen Street and Tat Chee Avenue.

Timetable

From Tat Chee Avenue

From Star Ferry

Frequency minutes

5.55 a.m. - 11.20 p.m.

6.30 a.m. - 12.05 a.m.

20/30

Faretable

\$2.70 per single journey

Journey time

45 minutes

### Kowloon Urban Route No. 2D

#### Route-7.2 km

Tung Tau Estate to Chak On Estate: via Tung Lung Road, Tung Tau Tsuen Road, Tung Tsing Road, Sa Po Road, Nga Tsin Wai Road, Lancashire Road, Waterloo Road, Prince Edward Road West, Embankment Road, Boundary Street, Tai Hang Tung Road, Woh Chai Street, Pak Tin Street, Pak Wan Street, Nam Cheong Street and Chak On Estate access road.

Chak On Estate to Tung Tau Estate: via Chak On Estate access road, Nam Cheong Street, Pak Wan Street, Pak Tin Street, Berwick Street, Shek Kip Mei Street, Woh Chai Street, Tai Hang Tung Road, Boundary Street, Earl Street, Prince Edward Road West, La Salle Road, Nga Tsin Wai Road, Tak Ku Ling Road, Carpenter Road, Lok Sin Road and Tung Lung Road.

Timetable

From Tung Tau Estate

From Chak On

Frequency mimutes

5.35 a.m. - 11.10 p.m.

6.05 a.m. - 11.40 a.m.

15/25

\$2.70 per single journey

Journey time

25 minutes

### Kowloon Urban Route No. 2E

#### Route-9 km

Kowloon City Ferry to Pak Tin: via San Ma Tau Street, To Kwa Wan Road, Ma Tau Wai Road, Wuhu Street, Chatham Road North, Chatham Road South, Gascoigne Road, Jordan Road, Ferry Street, Saigon Street, Canton Road, Public Square Street, Reclamation Street, Argyle Street, Cherry Street, Tai Kok Tsui Road, Boundary Street, Hai Tan Street, Nam Cheong Street and Pak Wan Street.

Pak Tin to Kowloon City Ferry: via Pak Wan Street, Nam Cheong Street, Tung Chau Street, Tai Kok Tsui Road, Unnamed Road, Beech Street, Anchor Street, Ash Street, Fuk Tsun Street, Mong Kok Road, Shanghai Street, Jordan Road, Gascoigne Road, Chatham Road South, Chatham Road North, Wuhu Street, Ma Tau Wai Road, To Kwa Wan Road and San Ma Tau Street.

Timetable

From Pak Tin	From Kowloon City Ferry	Frequency minutes
5.50 a.m 11.50 p.m.	5.50 a.m 11.50 a.m.	12/20

Faretable

\$2.70 per single journey

Journey time

55 minutes

### Kowloon Urban Route No. 2F

### Route-9.1 km

Cheung Sha Wan to Tsz Wan Shan (South): via Cheung Shun Street, Tai Nan West Street, Castle Peak Road, Tai Po Road, Pak Tin Street, Woh Chai Street, Nam Cheong Street, Cornwall Street, Waterloo Road, Junction Road, Chuk Yuen Road, Fu Mei Street, Fung Mo Street, Lung Cheung Road and Po Kong Village Road.

Tsz Wan Shan (South) to Cheung Sha Wan: via Yuk Wah Street, Wan Wah Street, Shung Wah Street, Sheung Fung Street, Fung Tak Road, Po Kong Village Road, Lung Cheung Road, Fung Mo Street, Fu Mei Street, Chuk Yuen Road, Junction Road, Waterloo Road, Cornwall Street, Nam Cheong Street, Un Chau Street, Hing Wah Street, Cheung Sha Wan Road, Kom Tsun Street and Cheung Shun Street.

Timetable

From Cheung Sha Wan	From Tsz Wan Shun (South)	Frequency minutes
	Mondays to Saturdays	
6.20 a.m. – 12.15 a.m.	5.40 a.m. – 11.30 p.m.	6/12
	Sundays and Public Holidays	
6.20 a.m 12.15 a.m.	5.40 a.m 11.30 p.m.	8/15

\$3.20 per single journey (From Wong Tai Sin MTR Station to Tsz Wan Shan — \$2.70)
Below scale fare authorized under section 13(4)(b). Public Bus Service Ordinance

Journey time 40 minutes

### Kowloon Urban Route No. 3

Route-8.0 km

Jordan Road Ferry to Diamond Hill MTR Station: via Jordan Road, Nathan Road, Waterloo Road, Boundary Street, Grampian Road, Dumbarton Road, Junction Road, Tung Tau Tsuen Road, Shatin Pass Road, Choi Hung Road, Po Kong Village Road, slip road, Lung Poon Street and Fung Tak Road.

Diamond Hill MTR Station to Jordan Road Ferry: via Fung Tak Road, Po Kong Village Road, Choi Hung Road, Shatin Pass Road, Tung Tau Tsuen Road, Junction Road, Prince Edward Road West, Waterloo Road, Nathan Road and Jordan Road.

### Timetable

From Diamond Hill MTR Station	From Jordan Road Ferry	Frequency minutes
	Mondays to Saturdays	
5.40 a.m 12.00 midnight	6.12 a.m. – 12.39 a.m.	13/20
	Sundays and Public Holidays	
5.40 a.m 12.00 midnight	6.12 a.m 12.32 a.m.	15/20

Faretable

\$2.70 per single journey

Journey time 40 minutes

# Kowloon Urban Route No. 3B

#### Route-9.6 km

Hung Hom Ferry Concourse to Tsz Wan Shan (North): via unnamed access road, Hung Hom South Road, unnamed road, Gillies Avenue South, Wuhu Street, Ma Tau Wai Road, To Kwa Wan Road, Ma Tau Kok Road, Ma Tau Chung Road, Prince Edward Road West, Prince Edward Road East, Choi Hung Road, Hammer Hill Road flyover, Hammer Hill Road, Po Kong Village Road and Tsz Wah Shan Road.

Tsz Wan Shan (North) to Hung Hom Ferry Concourse: via Tsz Wan Shan Road, Po Kong Village Road, Hammer Hill Road, Hammer Hill Road flyover, Choi Hung Road, flyover, Prince Edward Road East, Prince Edward Road West, Ma Tau Chung Road, Mok Cheong Street, To Kwa Wan Road, Ma Tau Wai Road, Wuhu Street, Taku Street, Bulkeley Street, Ming On Street, Baker Street, Gillies Avenue South. Hung Hom South Road and unnmaed access road.

#### Timatahla

From Tsz Wan Shan (North) From Hung Hom Ferry Concourse Frequency			
minutes	From Tsz Wan Shan (North)	From Hung Hom Ferry Concourse	Frequency minutes

5.35 a.m. - 11.40 p.m.

6.30 a.m. - 12.35 a.m.

10/20

\$2.90 per single journey

(From Ming On Street to Hung Hom Ferry Concourse \$2.70)

Below scale fare authorized under section 13(4)(b), Public Bus Service Ordinance

Journey time

46 minutes

### Kowloon Urban Route No. 3C

#### Route-11.1 km

China Ferry Terminal to Tsz Wan Shan (North): via Canton Road, Jordan Road, Nathan Road, Argyle Street, Reclamation Street, Mong Kok Road, Sai Yeung Choi Street South, Argyle Street, Waterloo Road, Dorset Crescent, Devon Road, Cornwall Street, Waterloo Road, Junction Road, Chuk Yuen Road, Fu Mei Street, Fung Mo Street, Lung Cheung Road, Po King Village Road and Tsz Wan Shan Road.

Tsz Wan Shan (North) to China Ferry Terminal: via Tsz Wan Shan Road, Po Kong Village Road, Lung Cheung Road, Fung Mo Street, Fu Mei Street, Chuk Yuen Road, Junction Road, Waterloo Road, Prince Edward Road West, Nathan Road, Jordan Road and Canton Road.

#### Timetable

From China Ferry Terminal	From Tsz Wan Shan (North)	Frequency minutes
	Mondays to Saturdays	
6.15 a.m 12.35 a.m.	5.35 a.m. – 11.55 p.m.	8/15
	Sundays and Public Holidays	
6.15 a.m. – 12.30 a.m.	5.35 a.m 11.50 p.m.	10/15

#### Faretable

\$3.20 per single journey

(From Wong Tai Sin MTR Station to Tsz Wan Shan - \$2.70)

Journey time

46 minutes

#### Kowloon Urban Route No. 3D

#### Route—7.1 km

Kwun Tong (Yuet Wah Street) to Tsz Wan Shan (North): via Yuet Wah Street, Hip Wo Street, Tung Yan Street, Yue Man Square, Hong Ning Road, Kwun Tong Road, Lung Cheung Road, Hammer Hill Road, Choi Hung access road, Choi Hung Bus Terminus, Choi Hing roundabout, Hammer Hill Road flyover, Hammer Hill Road, Po Kong Village Road and Tsz Wan Shan Road.

Tsz Wan Shan (North) to Kwun Tong (Yuet Wah Street): via Tsz Wan Shan Road, Po Kong Village Road, Hammer Hill Road, Hammer Hill Road flyover, Choi Hung roundabout, Choi Hung access road, Prince Edward Road East, Kwun Tong Road, Hong Ning Road and Mut Wah Street.

#### Timetable

From Kwun Tong	From Tsz Wan Shan (North)	Frequency
		minutes

Mondays to Saturdays

5.42 a.m. - 12.05 a.m. 5.50 a.m. - 12.10 a.m.

6/12

From Kwun Tong

From Tsz Wan Shan (North)

Frequency minutes

Sundays and Public Holidays

5.42 a.m. - 12.05 a.m.

5.50 a.m. - 12.10 a.m.

8/15

Faretable

\$2.70 per single journey

Journey time

28 minutes

# Kowloon Urban Route No. 3M

#### Route-3.5 km

Tsz Wan Shan (South) to Choi Wan: via Yuk Wah Street, Tsz Wan Shan Road, Po Kong Village Road, Hammer Hill Road, slip road, Lung Cheung Road, Clear Water Bay Road, New Clear Water Bay Road, Fung Shing Street and Clear Water Bay Road.

Choi Wan to Tsz Wan Shan (South): via Clear Water Bay Road, Lung Cheung Road, Hammer Hill Road, Choi Hung access road, Choi Hung Bus Terminus, Choi Hung roundabout, Hammer Hill Road flyover, Hammer Hill Road and Po Kong Village Road.

### Timetable

From Tsz Wan Shan (South)	From Chol Wan	Frequency minutes
	Mondays to Saturdays	
5.50 a.m 11.50 p.m.	6.05 a.m. – 12.05 a.m.	11/20
	Sundays and Public Holidays	
5.50 a.m 11.50 p.m.	6.05 a.m. – 12.05 a.m.	11/20

### Faretable

\$2.40 per single journey

(Clear Water Bay Road outside Choi Hung MTR Station to Choi Wan - \$2.10)

Journey time

13 minutes

## Kowloon Urban Route No. 3S

### Route-3.8 km

Diamond Hill MTR Station to Diamond Hill Cemetery (Circular): via Lung Poon Street, Fung Tak Road, Po Kong Village Road, Hammer Hill Road, Hammer Hill Road roundabout, Fung Tak Road, Po Kong Village Road, slip road and Lung Poon Street.

Timetable.

From Diamond Hill MTR Station

Frequency minutes

Operated on the occasions of Ching Ming and Chung Yueng Festivals only 8.00 a.m., -6.00 p.m. 5/8

Frequency may be adjusted to suit traffic requirements

\$3.70 per single journey
Below scale fare authorized under section 13(4)(b), Public Bus Service Ordinance

Journey time

18 minutes

#### Kowloon Urban Route No. 4A

### Route-4.9 km

Tai Hang Tung to Jordan Road Ferry: via Tai Hang Tung Road, Boundary Street, Knight Street, Prince Edward Road West, Nathan Road and Jordan Road.

Jordan Road Ferry to Tai Hang Tung: via Jordan Road, Nathan Road, Lai Chi Kok Road, Prince Edward Road West, Tai Nan Street, Cedar Street, Yu Chau Street, Boundary Street, Tai Hang Tung Road, Tong Yam Street and Tai Hang Tung Road.

#### Timetable

From Tai Hang Tung	From Jordan Road Ferry	Frequency minutes
5,40 a.m 11.48 p.m.	6.07 a.m. – 12.15 a.m.	15/30

Faretable

\$2.40 per single journey

Journey time 26 minutes

# Kowloon Urban Route No. 5

### Route-8.1 km

Choi Hung to Star Ferry: via Choi Hung roundabout, Choi Hung Road, flyover, Prince Edward Road East, Prince Edward Road West, Ma Tau Chung Road, Ma Tau Wai Road, Chatham Road North, Chatham Road South and Salisbury Road.

Star Ferry to Choi Hung: via Salisbury Road, Chatham Road South, Cheong Wan Road, Hong Tai Path, Hong Chong Road, flyover, Chatham Road North, Ma Tau Wai Road, ma Tau Chung Road, Prince Edward Road West, Prince Edward Road East, Choi Hung Road, Choi Hung roundabout and Choi Hung access road.

# Timetable

From Choi Hung	From Star Ferry	Frequency minutes
	Mondays to Saturdays	
5.30 a.m. – 11.54 p.m.	6.10 a.m. – 12.34 a.m.	4/9
	Sundays and Public Holidays	
5.40 a.m 11.52 p.m.	6.20 a.m 12.32 a.m.	4/8

#### Faretable

Non air-conditioned bus services \$2.70 per single journey Air-conditioned bus services \$4.00 per single journey Below scale fare authorized under section 13(4)(b), Public Bus Service Ordinance Journey time 45 minutes

### Kowloon Urban Route No. 5A

#### Route-4.8 km

Kowloon City (Shing Tak Street) to Star Ferry: via Shing Tak Street, Fu Ning Street, Ma Tau Chung Road, Ma Tau Wai Road, Chatham Road North, Hong Chong Road and Salisbury Road.

Star Ferry to Kowloon City (Shing Tak Street): via Salisbury Road, Hong Chong Road, flyover, Chatham Road North, Ma Tau Wai Road, Ma Tau Chung Road, Ma Tau Kok Road and Shing Tak Street.

Tr	.4_ L F	
Time	iaou	В

From Kowloon City	From Star Ferry	Frequency minutes
	Mondays to Saturdays	
7.00 a.m. – 10.10 p.m. 3.30 p.m. – 7.00 p.m.	3.55 a.m. – 7.25 p.m.	10/13
	Sundays and Public Holidays	
9.00 a.m. – 6.20 p.m.	9.25 a.m. – 6.45 p.m.	10/25

### Faretable

\$2.40 per single journey

Journey time

19 minutes

### Kowloon Urban Route No. 5C

# Route-9.3 km

Star Ferry to Tsz Wan Shan (South): via Salisbury Road, Chatham Road South, Cheong Wan Road, On Wan Road, Cheong Wan Road, Gillies Avenue South, Wuhu Street, Ma Tau Wai Road, To Kwa Wan Road, Ma Tau Kok Road, Ma Tau Chung Road, Prince Edward Road West, Prince Edward Road East, Choi Hung Road and Po Kong Village Road.

Tsz Wan Shan (South) to Star Ferry: via Yuk Wah Street, Wan Wah Street, Shung Wah Street, Sheung Fung street, Fung Tak Street, Po Kong Village Road, Choi Hung Road, flyover, Prince Edward Road East, Prince Edward Road West, Ma Tau Chung Road, Mok Cheong Street, To Kwa Wan Road, Ma Tau Wai Road, Wuhu Street, Taku Street, Bulkeley Street, Ming On Street, Baker Street, Gillies Avenue South, Cheong Wan Road, Chatham Road South and Salisbury Road.

-				•	•
7	im	pt	a	n	to

From Star Ferry	From Tsz Wan Shan (South)	Frequency minutes
	Mondays to Saturdays	
6.15 a.m. – 12.20 a.m.	5,30 a.m 11,35 p.m.	6/12
	Sundays and Public Holidays	
6.25 a.m. – 12.20 a.m.	5.40 a.m. – 11.35 p.m.	7/15

\$3.20 per single journey (From Choi Hung Road to Tsz Wan Shan - \$2.70)

Journey time 47 minutes

#### Kowloon Urban Route No. 5D

Route-10.2 km

Telford Gardens to Hung Hom Ferry Concourse: via unnamed road, Telford flyover, Wai Yip Street, Kai Cheung Road, Wang Chiu Road, Wang Kwong Road, Kai Shun Road, Kai Shing Street, Cargo Circuit, Eastern Road, Concorde Road, slip road, Prince Edward Road East, Prince Edward Road West, Ma Tau Chung Road, Mok Cheong Street, To Kwa Wan Road, Ma Tau Wai Road, Wuhu Street, Taku Street, Bulkeley Street, Ming On Street, Baker Street, Gillies Avenue South, Hung Hom South Road and unnamed access road.

Hung Hom Ferry Concourse to Telford Gardens: via unnamed access road, Hung Hom South Road, unnamed road, Gillies Avenue South, Wuhu Street, Ma Tau Wai Road, To Kwa Wan Road, Ma Tau Kok Road, Ma Tau Chung Road, Prince Edward Road West, Prince Edward East, flyover. Eastern Road, Cargo Circuit, Kai Shing Street, Kai Wah Street, Wang Kwong Road, Wang Chiu Road, Kai Cheung Road, flyover, Wai Yip Street, Telford flyover and unnamed road.

#### Timetable

From Telford Garfens	From Hung Hom Ferry Concourse	Frequency minutes
	Mondays to Saturdays	
6.00 a.m. – 11.52 p.m.	6.42 a.m. – 12.36 a.m.	8/25
	Sundays and Public Holidays	
6.00 a.m. – 11.52 p.m.	6.42 a.m. – 12.36 a.m.	12/20
Faretable		

\$3.20 per single journey (From Ming On Street to Hung Hom Ferry Concourse - \$2.70)

Journey time

41 minutes

#### Kowloon Urban Route No. 6

#### Route-7.7 km

Star Ferry to Mei Foo: via Salisbury Road, Nathan Road, Cheung Sha Wan Road, Poplar Street, Tai Po Road, Un Chan Street, Hing Wah Street, Cheung Sha Wan Road and Lai Chi Kok Road.

Mei Foo to Star Ferry: via Cheung Sha Wan Road, Tung Chau West Street, Castle Peak Road, Tai Po Road, Poplar Street, Cheung Sha Wan Road, Nathan Road and Salisbury Road.

#### Timetable

From Star Ferry	From Mei Foo	Frequency minutes
	Mondays to Saturdays	
6.41 a.m 12.19 a.m.	5.59 a.m. – 11.37 p.m.	7/15
	Sundays and Public Holidays	
6.41 a.m 12.19 a.m.	5.59 a.m 11.37 p.m.	8/15

\$2.70 per single journey for non-conditioned bus service
\$4.30 per single journey for air-conditioned coach service
(From Nathan Road outside House No.776 to Star Ferry — \$3.80)
(From Nathan Road outside House No.767 to Mei Foo — \$3.80)
Below scale fare authorized under section 13(4)(b), Public Bus Service Ordinance

Journey time

44 minutes

#### Kowloon Lirban Route No. 64

Route-8.2 km

Star Ferry to Lai Chi Kok (Amusement Park): via Salisbury Road, Nathan Road, Cheung Sha Wan Road, Poplar Street, Tai Po Road, Un Chan Street, Hing Wah Street, Cheung Sha Wan Road, Lai Chi Kok Road, unnamed road, Mei Lai Road and Lai Wan Road.

Lai Chi Kok (Amusement Park) to Star Ferry: via Lai Wan Road, Mei Lai Road, Cheung Sha Wan Road, Tung Chau West Street, Castle Peak Road, Tai Po Road, Poplar Street, Cheung Sha Wan Road, Nathan Road and Salisbury Road.

Timetable

From Star Ferry

From Lai Chi Kok

Frequency minutes

6.15 a.m. - 12.35 a.m.

5,30 a.m. - 11.50 p.m.

8/15

Faretable

\$2.70 per single journey

Journey time

45 minutes

#### Kowloon Urban Route No. 6B

Route-9.3 km

Mei Foo to Wong Tai Sin: via Cheung Sha Wan Road, Tung Chau West Street, Castle Peak Road, Yen Chow Street, Cheung Sha Wan Road, Nathan Road, Mong Kok Road, Sai Yeung Choi Street South, Argyle Street, Prince Edward Road West, Prince Edward Road East, Choi Hung Road, Tai Shing Street and Tung Tau Tsuen Road.

Wong Tai Sin to Mei Foo: via Tung Tau Tsuen Road, Shatin Pass Road, Choi Hung Road, flyover, Prince Edward Road East, Prince Edward Road West, Argyle Street, Nathan Road, Cheung Sha Wan Road and lai Chi Kok Road.

Timetable

From Mei Foo

From Wong Tai Sin

Frequency minutes

5.50 a.m. - 12.10 a.m.

5.50 a.m. - 12.10 a.m.

13/20

Faretable

\$3.20 per single journey

Journey time

39 minutes

### Kowloon Urban Route No. 6C

Route-10 km

Mei Foo to Kowloon City Ferry: via Cheung Sha Wan Road, Tung Chau West Street, Castle Peak Road, Tai Po Road, Poplar Street, Cheung Sha Wan Road, Nathan Road, Gascoigne Road, Chatham Road South, Chatham Road North, underpass, Gillies Avenue, Wuhu Street, Ma Tau Wai Road. To Kwa Wan Road and San Ma Tau Street.

Kowloon City Ferry to Mei Foo: via San Ma Tau Street, To Kwa Wan Road, Ma Tau Wai Road, Wuhu Street, Chatham Road North, Chatham Road South, Gascoigne Road, Gascoigne Road flyover, Gascoigne Road, Nathan Road, Cheung Sha Wan Road, Poplar Street, Tai Po Road, Un Chau Street, Hing Wah Street, Cheung Sha Wan Road and Lai Chi Kok Road.

# Timetable

From Mei Foo	From Kowloon City Ferry	Frequency minutes
5,42 a.m 12,10 a.m.	5,42 a.m 12.10 a.m.	5/10

#### Faretable

\$3.20 per single journey for non air-conditioned bus service \$4.30 per single journey for air-conditioned bus service (From Nathan Road outside House No.777 to Mei Foo — \$3.80) (From Wuhu Street to Kowloon City Ferry — \$3.80)

Below scale fare authorized under section 13(4)(b), Public Bus Service Ordinance

Journey time

49 minutes

#### Kowloon Urban Route No. 6D

Route-11.4 km

Cheung Sha Wan to Ngau Tau Kok: via Kom Tsun Street, Cheung Sha Wan Road, Tung Chau West Street, Castle Peak Road, Tai Po Road, Pak Tin Street, Woh Chai Street, Tai Hang Tung Road, Boundary Street, Prince Edward Road West, Prince Edward Road East, Choi Hung Road, Choi Hung Estate access road, Prince Edward Road East, Kwun Tong Road, Ngau Tau Kok Road and Chun Wah Road.

Ngau Tau Kok to Cheung Sha Wan: via Jordan Valley North Road, Ngau Tau Kok Road, flyover, Kwun Tong Road, Lung Cheung Road, Hammer Hill Road, Choi Hung Road, flyover, Prince Edward Road East, Prince Edward Road West, Embankment Road, Boundary Street, Tai Hang Tung Road, Woh Chai Street, Nam Cheong Street, Un Chau Street, Hing Wah Street, Cheung Sha Wan Road, Tung Chau West Street, Castle Peak Road and Kom Tsun Street.

### Timetable

From Cheung Sha Wan	From Ngau Tau Kok	Frequency minutes
	Mondays to Saturdays	
5.40 a.m 12.20 a.m.	5.40 a.m 12.20 a.m.	11/20
	Sundays and Public Holidays	
5.40 a.m. – 12.20 a.m.	5.40 a.m 12.20 a.m.	13/25

Faretable

\$3.20 per single journey

Journey time

46 minutes

### Kowloon Urban Route No. 6F

Route-7.5 km

Lai Kok to Kowloon City Ferry: via Tonkin Street, Lai Chi Kok Road, Nathan Road, Gascoigne Road, Chatham Road South, Chatham Road North, underpass, Gillies Avenue, Wuhu Street, Ma Tau Wai Road, To Kwa Wan Road and San Ma Tau Street.

Kowloon City Ferry to Lai Kok: via San Ma Tau Street, To Kwa Wan Road, Ma Tau Wai Road, Wuhu Street, Chatham Road North, Chatham Road South, Gascoigne Road, Gascoigne Road flyover, Gascoigne Road, Nathan Road, Cheung Sha Wan Road and Tonkin Street.

Timetable

From Lai Kok From Kowloon City Ferry Frequency minutes

6.00 a.m. - 12.00 midnight

6.05 a.m. - 12.05 a.m.

11/20

Faretable

\$2.70 per single journey

Journey time

40 minutes

# Kowloon Urban Special Route No. 6S

(All Night Service)

Route-7.7 km

Star Ferry to Mei Foo: via Salisbury Road, Nathan Road, Cheung Sha Wan Road, Poplar Street, Tai Po Road, Un Chau Street, Hing Wah Street, Cheung Sha Wan Road and Lai Chi Kok Road. Mei Foo to Star Ferry: via Cheung Sha Wan Road, Tung Chau West Street, Castle Peak Road, Tai Po Road, Poplar Street, Cheung Sha Wan Road, Nathan Road and Salisbury Road.

Timetable

From Star Ferry From Mei Foo Frequency minutes

(Christmas Day only)

12.24 a.m. - 6.30 a.m. 12.00 midnight - 5.45 a.m.

12/15

Faretable

\$4.40 per single journey

Journey time

44 minutes

# Kowloon Urban Route No. 7

### Route-8 km

Lok Fu to Star Ferry: via Wang Tau Hom East Road, Fu Mei Street, Fung Mo Street, Heng Lam Street, Junction Road, Waterloo Road, Nathan Road and Salisbury Road.

Star Ferry to Lok Fu: via Salisbury Road, Nathan Road, Waterloo Road, Dorset Crescent, Devon Road, Cornwall Street, Waterloo Road, Junction Road, Wang Tau Hom East Road and Wang Tau Hom South Road.

From Lok Fu

From Star Ferry

Frequency minutes

5.40 a.m. - 11.40 a.m.

6.25 a.m. - 12.30 a.m.

7/15

Faretable

\$2.70 per single journey for non air-conditioned bus service \$4.00 per single journey for air-conditioned bus service

Journey time 40 minutes

## Kowloon Urban Route No. 7B

Route—9.4 km

Hung Hom Ferry Concourse to Lok Fu: via unnamed access road, Hung Hom South Road, unnamed road, Gillies Avenue South, Wuhu Street, Ma Tau Wai Road, Fat Kwong Street, Chung Hau Street, Fat Kwong Street, Sheung Foo Street, Sheung Shing Street, Fat Kwong Street, Pui Ching Road, Waterloo Road, Boundary Street, Grampian Road, Dumbartion Road, Junction Road, Wang Tau Hom East Road and Wang Tau Hom South Road.

Lok Fu to Hung Hom Ferry Concourse: via Wang Tau Hom East Road, Junction Road, Dumbartion Road, Grampian Road, Nga Tsin Wai Road, Lancashire Road, Waterloo Road, Pui Ching Road, Fat Kwong Street, Sheung Shing Street, Sheung Foo Street, Fat Kwong Street, Chung Hau Street, Fat Kwong Street, Ma Tau Wai Road, Wuhu Street, Taku Street, Bulkerly Street, Ming On Street, Baker Street, Gillies Avenue South, Hung Hom South Road and unnamed access road.

Timetable

From Lok Fu

From Hung Hom Ferry Concourse

Frequency minutes

6.00 a.m. - 11.28 p.m.

6.42 a.m. - 12.10 a.m.

13/25

Faretable

\$3.20 per single journey

(From Ming On Street to Hung Hom Ferry Concourse - \$2.70)

Journey time

40 minutes

# Kowloon Urban Route No. 7M

Route-3.3 km

Lok Fu to Chuk Yuen Estate (Circular): via Wang Tau Hom East Road, Fu Mei Street, Fung Mo Street, flyover, Ma Chai Hang Road, Chuk Yuen Road, Chuk Yuen Estate Bus Terminus, Chuk Yuen Road, Nga Chuk Street, Wong Tai Sin Road, Ma Chai Hang Road, flyover, Fung Mo Street, Fu Mei Street, Wang Tau Hom East Road and Wang Tau Hom South Road.

Timetable

From Lok Fu

Frequency minutes

Mondays to Saturdays

5.50 a.m. - 12.00 midnight

7/20

From Lok Fu Frequency minutes

Sundays and Public Holidays

5.50 a.m. - 12.00 midnight

7/20

Faretable

\$2.10 per single journey (From Lok Fu to Chuk Yuen Road — \$2.10) (From Chuk Yuen to Lok Fu Road — \$2.10)

Journey time 15 minutes

### Kowloon Urban Route No. 8

Route-9.7 km

Jordan Road Ferry to Star Ferry: via Jordan Road, Nathan Road, Waterloo Road, Pui Ching Road, Fat Kwong Street, Sheung Shing Street, Sheung Foo Street, Fat Kwong Street, Chung Hau Street, Fat Kwong Street, Ma Tau Wai Road, Wuhu Street, Taku Street, Bulkeley Street, Ming On Street, Baker Street, Gillies Avenue South, Cheong Wan Road, Chatham Road South and Salisbury Street.

Star Ferry to Jordan Road Ferry: via Salisbury Road, Chatham Road South, Cheong Wan Road, On Wan Road, Cheong Wan Road, Gillies Avenue South, Wuhu Street, Ma Tau Wai Road, Fat Kwong Street, Chung Hau Street, Fat Kwong Street, Sheung Foo Street, Sheung Shing Street, Fat Kwong Street, Pui Ching Road, Waterloo Road, Nathan Road and Jordan Road.

Timetable

From Jordan Road Ferry From Star Ferry Frequency minutes

5.50 a.m. — 12.10 a.m. 6.10 a.m. — 12.10 a.m.

10/15

Faretable

\$2.90 per single journey

Below scale fare authorized under section 13(4)(b), Public Bus Services Ordinance

Journey time

48 minutes

# Kowloon Urban Air-conditioned Route No. 8A

Route-7.6 km

Whampoa Garden to Tsim Sha Tsui (Circular): via Tak Hong Street, Hung Hom Road, Hung Hom South Road, Cheong Wan Road, Chatham Road South, Salisbury Road, Nathan Road, Middle Road, Kowloon Park Drive, Salisbury Road, Star Ferry Bus Terminus, Salisbury Road, Chatham Road South, Cheong Wan Road, On Wan Road, Cheong Wan Road, Gillies Avenue South, Wuhu Street, Tak Man Street and Tak On Street.

Timetable

From Whampoa Garden Frequency minutes

Mondays to Saturdays

6.00 a.m. - 11.40 p.m. 10/20

# From Whampoa Garden

Frequency minutes

# Sundays and Public Holidays

6.00 a.m. - 11.40 p.m.

10/20

Faretable

\$3.00 per single journey

Below scale fare authorized under section 13(4)(b), Public Bus Services Ordinance

Journey time

41 minutes

### Kowloon Urban Route No. 9

Route-10.3 km

Star Ferry to Ping Shek: via Salisbury Road, Nathan Road, Argyle Street, Reclamation Street, Mong Kok Road, Sai Yeung Choi Street South, Argyle Street, Prince Edward Road West, Prince Edward Road East, Choi Hung Road, Choi Hung Estate access road, Prince Edward Road East, Kwun Tong Road and Ping Shek Estate access road.

Ping Shek to Star Ferry: via Clear Water Bay Road, Lung Cheung Road, Hammer Hill Road, Choi Hung Road, flyover, Prince Edward Road East, Prince Edward Road West, Argyle Street, Reclamation Street, Mong Kok Road, Nathan Road and Salisbury Road.

Timetable

From Star Ferry

From Ping Shek

Frequency minutes

6.20 a.m. - 12.30 a.m.

5.35 a.m. - 11.45 p.m.

8/18

Faretable

\$3.20 per single journey

(From Nathan Road outside House No.341 to Ping Shek — \$2.70)

(From Hammer Hill Road outside Kam Wan House, Choi Hung Estate to Star Ferry — \$2.70)

Journey time

a.m. 43 minutes

p.m. 47 minutes

#### Kowloon Urban Route No. 10

Route-9.3 km

Choi Wan to Tai Kok Tsui Ferry: via Clear Water Bay Road, Lung Cheung Road, Hammer Hill Road, Choi Hung Road, Shatin Pass Road, Tung Tau Tsuen Road, Junction Road, Dumbarton Road, Grampian Road, Nga Tsin Wai Road, Lancashire Road, Waterloo Road, Argyle Street, Cherry Street Underpass and roundabout.

Tai Kok Tsui Ferry to Choi Wan: via roundabout, Cherry Street Underpass, Tai Kok Tsui Road, unnamed road, Beech Street, Anchor Street, Ash Street, Fuk Tsun Street, Mong Kok Road, Sai Yeung Choi Street South, Argyle Street, Waterloo Road, Boundary Street, Earl Street, Prince Edward Road West, La Salle Road, Nga Tsin Wai Road, Tak Ku Ling Road, Carpenter Road, Lok Sin Road, Choi Hung Access Road, Prince Edward Road East, Clear Water Bay Road, New Clear Water Bay Road, Fung Shing Street and Clear Water Bay Road.

From Choi Wan	From Tai Kok Tsui Ferry	Frequency minutes
	Mondays to Saturdays	
6.00 a.m 11.40 p.m.	6.45 a.m. – 12.25 a.m.	10/20
	Sundays and Public Holidays	
6.00 a.m 11.45 p.m.	6.45 a.m. – 12.30 a.m.	10/20

\$2.70 per single journey

Below scale fare authorized under section 13(4)(b), Public Bus Services Ordinance

Journey time

40 minutes

### Kowloon Urban Route No. 11

#### Route---6.6 km

Wong Tai Sin To Jordan Road Ferry: vai Tung Tau Tsuen Road, Shatin Pass Road, Choi Hung Road, flyover, Prince Edward Road East, Prince Edward Road West, Ma Tau Chung Road, Ma Tau Wai Road, Chatham Road North, Chatham Road South, Gascoigne Road and Jordan Road.

Jordan Road Ferry to Wong Tai Sin: via Jordan Road, Gascoigne Road, Chatham Road South, Chatham Road North, Ma Tau Wai Road, Ma Tau Chung Road, Prince Edward Road West, Prince Edward Road East, Choi Hung Road, Tai Shing Street and Tung Tau Tsuen Road.

7	imeta	ihle

From Wong Tai Sin	From Jordan Road Ferry	Frequency minutes
	Mondays to Saturdays	
5.30 a.m 11.46 p.m.	6.05 a.m. – 12.21 a.m.	5/10
	Sundays and Public Holidays	
5.30 a.m 11.46 p.m.	6.05 a.m 12.21 a.m.	5/10

# Faretable

\$2.70 per single journey for non air-conditioned bus service \$4.00 per single journey for air-conditioned bus service

Below scale fare authorized under section 13(4)(b), Public Bus Services Ordinance

Journey time

30 minutes

### Kowloon Urban Route No. 11B

### Route-8.1 km

Kowloon City Ferry to Kwun Tong (Tsui Ping Road): via San Ma Tau Street, To Kwa Wan Road, Ma Tau Kok Road, Ma Tau Chung Road, Prince Edward Road West, Pricne Edward Road East, Kwun Tong Road and Tsui Ping Road.

Kwun Tong (Tsui Ping Road) to Kowloon City Ferry: via Tsui Ping Road, Lei Yue Mun Road, Wai Fat Road, Cha Kwo Ling Road, Lei Yue Mun Road, Kwun Tong Road, Prince Edward Road East, Prince Edward Road West, Ma Tau Chung Road, Mok Cheong Street, To Kwa Wan Road and San Ma Tau Street.

Timetable

From Kowloon City Ferry From Kwun Tong Frequency minutes

6.30 a.m. - 12.15 a.m. 5.50 a.m. - 11.35 p.m. 8/15

Faretable

\$2.70 per single journey

Journey time

35 minutes

### Kowloon Urban Route No. 11C

Route-12.0 km

Chuk Yuen Estate to Sau Mau Ping (Upper): via Chuk Yuen Road, Ma Chai Hang Road, Lung Cheung Road, slip road, Po Kong Village Road, Fung Tak Road, Hammer Hill Road, Hammer Hill Road flyover, Choi Hung access road, Prince Edward Road East, Kwun Tong Road, Tsui Ping Road, Hip Wo Street, Sau Mau Ping Road, Sau Ming Road and Hiu Kwong Street.

Sau Mau Ping (Upper) To Chuk Yuen Estate: via Hiu Kwong Street, Sau Ming Road, Sau Mau Path, Sau Mau Ping Road, Hip Wo Street, Tsui Ping Road, Lei Yue Mun Road, New Cha Kwo Ling Road, Cha Kwo Ling Road, Lei Yue Mun Road, Kwun Tong Road, flyover, Lung Cheung Road, Hammer Hill Road, Choi Hung roundabout, Hammer Hill Road flyover, Hammer Hill Road, Fung Tak Road, Shatin Pass Road, Wong Tai Sin Road, Ma Chai Hang Road and Chuk Yuen Road.

Timetable

From Chuk Yuen Estate	From Sau Mau Ping (Upper)	Frequency minutes
	Mondays to Saturdays	
5.50 a.m 12.10 a.m.	5.40 a.m. – 11.30 p.m.	11/20
	Sundays and Public Holidays	
5.50 a.m 12.10 a.m.	5.40 a.m 11.30 p.m.	11/20

Faretable

\$3.20 per single journey
(From Kwun Tong Road near Yue Man Square to Sau Mau Ping — \$2.70)

Journey time

48 minutes

### Kewloon Urban Route No. 11D

Route-8.9 km

Lok Fu to Kwun Tong Ferry: via Wang Tau Hom East Road, Junction Road, Prince Edward Road West, Prince Edward Road East, Kwun Tong Road, Hoi Yuen Road and Kwun Tong Ferry Concourse access road.

Kwun Tong Ferry to Lok Fu: via Wai Yip Street, King Yip Street, \*(Cha Kwo Ling Road, Lei Yue Mun Road), Kwun Tong Road, Prince Edward Road East, Prince Edward Road West, Juction Road, Wang Tau Hom East Road and Wang Tau Hom South Road.

\*Journeys may be diverted to operate via shing Yip Street and Hoi Yuen Road during the following periods depending on traffic condition: (i) between 7.00 a.m. and 9.30 a.m., (ii) after 6.00 p.m. and (iii) the whole day on Sundays and public holidays.

Timetable

From Lok Fu From Kwun Tong Ferry Frequency minutes

5.40 a.m. – 12.02 a.m. 6.10 a.m. – 12.32 a.m.

12/20

Faretable

\$2.70 per single journey

Journey time

32 minutes

#### Kowloon Urban Route No. 11K

### Route-7.6 km

Chuk Yuen Estate to Kowloon Station: via Chuk Yuen Road, Ma Chai Hang Road, flyover, Fung Mo Street, Tung Tau Tsuen Road, Junction Road, Prince Edward Road West, roundabout, Ma Tau Chung Road, Mok Cheong Street, To Kwa Wan Road, Ma Tau Wai Road, Wuhu Street, Taku Street, Bulkeley Street, Ming On Street, Baker Street, Gillies Avenue South and Cheong Wan Road.

Kowloon Station to Chuk Yuen Estate: vai Cheong Wan Road, On Wan Road, Cheong Wan Road, Gillies Avenue South, Wuhu Street, Ma Tau Wai Road, To Kwa Wan Road, Ma Tau Kok Road, Ma Tau Chung Road, roundabout, Prince Edward Road West, Junction Road, Tung Tau Tsuen Road, Fung Mo Street, flyover, Ma Chai Hang Road and Chuk Yuen Road.

Timetable

From Chuk Yuen Estate	From Kowloon Station	Frequency minutes
	Mondays to Saturdays	
6.00 a.m. – I 1.30 p.m.	6.45 a.m. – 11.45 p.m.	8/20
	Sundays and Public Holidays	
6.00 a.m 11.30 p.m.	6.45 a.m 11.30 p.m.	10/20

Faretable

\$2.70 per single journey

Journey time

37 minutes

### Kowloon Urban Route No. 12

#### Route-8.1 km

Lai Chi Kok (Amusement Park) to China Ferry Terminal: via Lai Wan Road, Mei Lai Road, Cheung Sha Wan Road, Yen Chow Street, Lai Chi Kok Road, Shanghai Street, Jordan Road and Canton Road. China Ferry Terminal to Lai Chi Kok (Amusement Park): via Canton Road, Jordan Road, Canton Road, Public Square Street, Reclamation Street, Argyle Street, Cherry Street, Tai Kok Tsui Road, Boundary Street, Hai Tan Street, Yen Chow Street, Un Chau Street, Hing Wah Street, Cheung Sha Wan Road, Lai Chi Kok Road, unnamed road, Mei Lai Road and Lai Wan Road.

Timetable

From Lai Chi Kok	From China Ferry Terminal	Frequency minutes
5.50 a.m 11.35 p.m.	6.30 a.m. – 12.15 a.m.	15/25

Faretable

\$2.70 per single journey

Journey time

42 minutes

#### Kowloon Urban Route No. 12A

Route-7.7 km

Sham Shui Po Ferry to Whampoa Garden: via Yen Chow Street, Lai Chi Kok Road, Boundary Street, Prince Edward Road West, Ma Tau Chung Road, Mok Cheong Street, To Kwa Wan Road, Ma Tau Wai Road, Wuhu Street, Tak Man Street and Tak On Street.

Whampoa Garden to Sham Shui Po Ferry: via Tak Hong street, Hung Hom Road, Hung Hom South Road, unnamed road, Gillies Avenue South, Wuhu Street, Ma Tau Wai Road, To Kwa Wan Road, Ma Tau Kok Road, Ma Tau Chung Road, Prince Edward Road West, flyover, Lai Chi Kok Road, Boundary Street, Hai Tan Street and Yen Chow Street.

Timetable

From Sham Shui Po Ferry	From Whampoa Garden	Frequency minutes
5.40 a.m 11.50 p.m.	6.10 a.m 12.20 a.m.	11/20

Faretable

\$2.70 per single journey

Journey time

40 minutes

### Kowloon Urban Route No. 13D

Route-13.0 km

Tai Kok Tsui to Sau Mau Ping (Central): via roundabout, Cherry Street, underpass, Tai Kok Tsui Road, unnamed road, Beech Street, Anchor Street, Ash Street, Fuk Tsun Street, Mong Kok Road, Sai Yeung Choi Street South, Arygle Street, Prince Edward Road West, Prince Edward Road East, Kwun Tong Road, Ngau Tau Kok Road, Hong Ning Road, Mut Wah Street, Hip Wo Street, Sau Mau Ping Road, Hiu Kwong Street and Sau Ming Road.

Sau Mau Ping (Central) to Tai Kok Tsui: via Sau Ming Road, Sau Mau Ping Road, Hip Wo Street, Tung Yan Street, Yue Man Square, Hong Ning Road, Ngau Tau Kok Road, flyover, Kwun Tong Road, Prince Edward Road East, Prince Edward Road West, Arglye Street, Cherry Street, Cherry Street underpass and roundabout.

$\tau$	im			L	L
- 11	m	е	ш	U	IΕ

From Tai Kok Tsui Ferry	From Sau Mau Ping (Central)	Frequency minutes
	Mondays to Saturdays	
6.15 a.m 12.40 a.m.	5.15 a.m 11.40 p.m.	12/20
	Sundays and Public Holidays	
6.15 a.m. – 12.36 a.m.	5.15 a.m 11.36 p.m.	14/20
Faretable		
63 60 simple ignorman		

\$3.80 per single journey

(From Mut Wah Street to Sau Mau Ping - \$2.70)

Journey time

53 minutes

#### Kowloon Urban Route No. 13E

#### Route-9.2 km

Kai Yip to Sau Mau Ping (Upper): via Wang Chiu Road, Wang Kwong Road, Kai Cheung Road, flyover, Wai Yip Street, Kwun Tong Ferry Concourse access road, Kwun Tong Ferry Bus Terminus, Wai Yip Street, King Yip Street, \*(Cha Kwo Ling Road, Lei Yuen Mun Road), Kwun Tong Road, Hip Wo Street, Sau Mau Ping Road and Hiu Kwong Street.

\*Journeys may be diverted to operate via Shing Yip Street and Hoi Yuen Road during the following periods depending on traffic condition: (i) between 7.00 a.m. and 9.30 a.m., (ii) after 6.00 p.m. and (iii) the whole day on Sundays and public holidays.

Sau Mau Ping (Upper) to Kai Yip: via Hiu Kwong Street, Sau Mau Ping Road, Sau Mau Path, Sau Ming Road, Sau Mau Ping Road, Hip Wo Street, Hoi Yuen Road, Kwun Tong Ferry Concourse access road, Kwun Tong Ferry Bus Terminus, Wai Yip Street, Kai Cheung Road, Wang Chiu Road, Kai Lai Road, Wang Kwong Road and Wang Chiu Road.

#### Timetable

From Kai Yip	From Sau Mau Ping (Upper)	Frequency minutes
	Mondays to Saturdays	
6.05 a.m 12.00 midnight	5.50 a.m. – 12.02 a.m.	11/20
	Sundays and Public Holidays	
6.05 a.m 12.00 midnight	5.50 a.m 12.02 a.m.	14/25

Faretable

\$2.70 per single journey (Kwun Tong Ferry Bus Terminus to Sau Mau Ping — \$2.40)

Journey time

35 minutes

# Kowloon Urban Route No. 13K

#### Route-12.6 km

Sau Mau Ping (Upper) to Kowloon Station: via Hiu Kwong Street, Sau Ming Road, Sau Mau Ping Road, Hip Wo Street, Kwun Tong Road, Prince Edward Road East, Prince Edward Road West, Ma Tau Chung Road, Ma Tau Wai Road, Chi Kiang Street, To Kwa Wan Road, Ma Tau Wai Road, Wuhu Street, Taku Street, Bulkeley Street, Ming On Street, Baker Street, Gillies Avenue South and Cheong Wan Road.

Kowloon Station to Sau Mau Ping (Upper): via Cheong Wan Raad, On Wan Road, Cheong Wan Road, Gillies Avenue South, Wuhu Street, Ma Tau Wai Road, San Lau Street, Chatham Road North, Ma Tau Wai Road, Ma Tau Chung Road, Prince Edward Road West, Prince Edward Road East, Kwun Tong Road, Hip Wo Street, Sau Mau Ping Road, Sau Ming Road and Hiu Kwong Street.

Timetable

From Sau Mau Ping (Upper)	From Kowloon Station	Frequency minutes
	Mondays to Saturdays	
5.40 a.m 11.30 p.m.	6.10 a.m 12.30 a.m.	10/18
	Sundays and Public Holidays	
5.40 a.m 11.30 p.m.	6.10 a.m 12.30 a.m.	12/20

Faretable

\$3,60 per single journey

(From Kwun Tong Road near Yue Man Square to Sau Mau Ping (Upper) -- \$2.70)

Journey time

55 minutes

#### Kowloon Urban Route No. 13M

Route-6.9 km

Kwun Tong MTR Station to Sau Mau Ping (Central) (Circular): vai Kwun Tong Road, Tsui Ping Road, Hip Wo Street, Sau Mau Ping Road, Hiu Kwong Street, Sau Ming Road, Sau Mau Ping Road, Hip Wo Street and Kwun Tong Road.

Timetable

From Kwun Tong MTR Station Frequency minutes

Mondays to Saturdays

6.00 a.m. - 12.10 a.m. 6/12

Additioned journeys will be operated from Sau Ming Road outside Sau Mau Ping (Central) Bus Terminus to Kwun Tong MTR Station at 5.45 a.m., 5.55 a.m., 6.05 a.m.

Sundays and Public Holidays

6.05 a.m. – 12.10 a.m. 7/16

Additioned journeys will be operated from Sau Ming Road outside Sau Mau Ping (Central) Bus Terminus to Kwun Tong MTR Station at 5.50 a.m., 6.00 a.m., 6.10 a.m.

Faretable

\$2.40 per single journey
(Kwun Tong MTR Station to Sau Ming Road — \$2.40)

(Sau Ming Road to Kwun Tong MTR Station - \$2.40)

Journey time

# Kowloon Urban Route No. 13X

#### Route-12.6 km

Sau Mau Ping (Central) to Star Ferry: via Sau Ming Road, Hiu Kwong Street, Hip Wo Street, Hong Ning Road, Chun Wah Road, Ngau Tau Kok Bus Terminus, Jordan Valley North Road, Ngau Tau Kok Road, flyover, Kai Cheung Road, Airport Tunnel, East Kowloon Way, Chatham Road North, Gascoigne Road, Jordan Road, Nathan Road and Salisbury Road.

Star Ferry to Sau Mau Ping (Central): via Salisbury Road, Nathan Road, Gascoigne Road, Chatham Road North, East Kowloon Way, Airport Tunnel, Kai Cheung Road, flyover, Ngau Tau Kok Road, Chun Wah Road, Hong Ning Road, Hip Wo Street, Hiu Kwong Street, Sau Mau Ping Road and Sau Ming Road.

Timetable

From Sau Mau Ping (Central) From Star Ferry Frequency minutes

Mondays to Saturdays only (No service on Sundays and Public Holidays)

6.00 a.m 9.50 a.m.	6.40 a.m. – 10.30 a.m.	10/20
3.00 a.m 7.00 p.m.	3.40 a.m 7.40 p.m.	10

Faretable

\$4.30 per single journey (From Ngau Tau Kok Road to Sau Mau Ping — \$2.70)

Journey time 40 minutes

# Kowloon Urban Route No. 14

# Route-13.4 km

Yau Tong (Ko Chiu Road) to China Ferry Terminal: via Ko Long Road, Lei Yue Mun Road, Kwun Tong Road, Prince Edward Road East, Prince Edward Road West, Ma Tau Chung Road, Ma Tau Wai Road, Chatham Road North, Chatham Road South, Gascoigne Road, Jordan Road and Canton Road.

China Ferry Terminal to Yau Tong (Ko Chin Road): vai Canton Road, Jordan Road, Gascoigne Road, Chatham Road South, Chatham Road North, Ma Tau Wai Road, Ma Tau Chung Road, Prince Edward Road West, Prince Edward Road East, Kwun Tong Road, Lei Yue Mun Road, Ko Chiu Road and Ko Long Road.

#### Timetable

From Yau Tong	From China Ferry Terminal	Frequency minutes
	Mondays to Saturdays	
5.35 a.m. – 11.45 p.m.	6.24 a.m. – 12.33 a.m.	9/15
	Sundays and Public Holidays	
5.35 a.m 11.47 p.m.	6.24 a.m 12.33 a.m.	11/20

#### Faretable

Non air-conditioned bus services

\$3.80 per single journey

(From Kwun Tong Road near Yue Man Square to Yau Tong - \$2.70)

Air-conditioned bus services

\$5.00 per single journey

(From Prince Edward Road East (San Po Kong) to China Ferry Terminal — \$4.30) (From Kwun Tong Road (Lower Ngau Tau Kok Estate) to Yau Tong — \$4.30)

Journey time

48 minutes

### Kowloon Urban Route No. 14B

Route-5.9 km

Ngau Tau Kok to Lam Tin (Kwong Tin Estate): via Jordan Valley North Road, Ngau Tau Kok Road, Hong Ning Road, Mut Wah Street, Hip Wo Street, Kwun Tong Road, Lei Yue Mun Road, Ko Chiu Road and Pik Wan Road.

Lam Tin (Kwong Tin Estate) to Ngau Tau Kok: via Pik Wan Road, Ko Chiu Road, Ko Long Road, Lei Yue Mun Road, Kwun Tong Road, Hip Wo Street, Tung Yan Street, Yue Man Square, Hong Ning Road, Ngau Tau Kok Road and Chun Wah Road.

### Timetable

From Ngau Tau Kok	From Lam Tin	Frequency minutes
	Mondays to Saturdays	
5.45 a.m. – 12.35 a.m.	5.45 a.m 12.30 a.m.	7/16
	Sundays and Public Holidays	
5.45 a.m 12.15 a.m.	5.45 a.m. – 12.30 a.m.	9/15

Faretable

\$2.70 per single journey

(From Kwun Tong Ferry to Lam Tin (Kwong Tin Estate) - \$2.40)

Journey time

25 minutes

#### Kowloon Urban Route No. 14C

# Route-4.4 km

Kwun Tong (Yue Muu Square) to Lei Yue Mun (Sam Ka Tsuen Ferry): via Tung Yan Street, Kwun Tong Road, Lei Yue Mun Road, Yau Tong Road, Yan Wing Street, Ko Chiu Road, Cha Kwo Ling Road and Shung Shun Street.

Lei Yue Mun (Sam Ka Tsuen Ferry) to Kwun Tong (Yue Man Square): via Tung Yuen Street, Yan Yue Wai, Shung Shun Street, Cha Kwo Ling Road, Ko Chiu Road, Yan Wing Street, Yau Tong Road, Lei Yue Mun Road, Kwun Tong Road, Hip Wo Street, Tung Yan Street, Yue Man Square, Hong Ning Road, Mut Wah Street and Fu Yan Street.

### Timetable

From Kwun Tong	From Lei Yue Mun	Frequency minutes
5.50 a.m 12.25 a.m.	5.45 a.m 12.05 a.m.	18/35

Faretable

\$2.40 per single journey

5/10

Journey time 15 minutes

# Kowloon Urban Air-conditioned Special Services Route No. 14R

Route-3.4 km

Yau Tong (Ko Chiu Road) to Tseung Kwan O Chinese Permanent Cemetery (Circular): via Ko Long Road, Lei Yuen Mun Road, Ko Chiu Road, Cemetery access road, roundabout, Cemetery access road, Ko Chiu Road and Ko Long Road.

Timetable

From Yau Tong (Ko Chiu Road)
Frequency
minutes

Operated on the occasions of Ching Ming
and Chung Yeung Festivals Only

Faretable

\$3.80 per single journey

7.00 a.m. - 5.25 p.m.

Journey time

15 minutes

# Kowloon Urban Express Route No. 14X

Route-11.1 km

Yau Tong (Ko Chiu Road) to Jordan Road Ferry: via Ko Long Road, Lei Yue Mun Road, Kwun Tong Road, flyover, Kai Fuk Road, Airport Tunnel, East Kowloon Way, Chatham Road North, Chatham Road South, Gascoigne Road and Jordan Road.

Timetable

From Yau Tong
Frequency
minutes

Mondays to Saturdays
(No service on Sundays and Public Holidays)

7.30 a.m. - 8.30 a.m. 15

Faretable

\$4.30 per single journey

Journey time

34 minutes

## Kowloon Urban Route No. 15

# Route-12.3 km

Hung Hom Ferry Concourse to Lam Tin (North): via unnamed access road, Hung Hom South Road, unnamed road, Gillies Avenue, Wuhu Street, Ma Tau Wai Road, San Lau Street, Chatham Road North, Ma Tau Wai Road, Ma Tau Chung Road, Prince Edward Road West, Prince Edward Road East, Kwun Tong Road, Lei Yue Mun Road, Kai Tin Road, Tak Tin Street and On Tin Street.

Lam Tin (North) to Hung Hom Ferry Concourse: via Tak Tin Street, Kai Tin Road, Lei Yue Mun Road, Kwun Tong Road, Prince Edward Road East, Prince Edward Road West, Ma Tau Chung Road, Ma Tau Wai Road, Chi Kiang Street, To Kwa Wan Road, Ma Tau Wai Road, Wuhu Street, Taku Street, Bulkeley Street, Ming On Street, Baker Street, Gillies Avenue, Hung Hom South Road and unnamed access road.

### Timetable

From Hung Hom Ferry Concourse	From Lam Tin (North)	Frequency minutes
	Mondays to Saturdays	
6,10 a.m. – 12.28 a.m.	5.30 a.m 11.42 p.m.	8/16
.St.	ındays and Public Holidays	
6.15 a.m. – 12.30 a.m.	5.35 a.m. – 11.45 p.m.	8/16

#### Faretable

\$3.80 per single journey
(From Kwun Tong Road near Yue Man Square to Lam Tin — \$2.70)
(From Ming On Street to Hung Hom Ferry Concourse — \$2.70)

Journey time 45 minutes

# Kowloon Urban Route No. 15A

### Route-12.2 km

Tsz Wan Shan (North) to Lam Tin (North): via Tsz Wan Shan Road, Yuk Wah Street, Wan Wah Street, Shung Wah Street, Sheung Fung Street, Fung Tak Road, Po Kong Village Road, Choi Hung Road, Choi Hung Estate access road, Prince Edward Road East, Kwun Tong Road, Wai Yip Street, Kai Cheung Road, Wang Chiu Road, Sheung Yuet Road, Wang Kwong Road, Kai Fuk Road, Wai Yip Street, Kwun Tong Ferry Concourse access road, Kwun Tong Ferry Bus Terminus, Wai Yip Street, King Yip Street, \*(Cha Kwo Ling Road, Lei Yue Mau Road), Kwun Tong Road, Lei Yue Mun Road, Kai Tin Road, Tak Tin Street and On Tin Street.

\*Journeys may be diverted to operate via Shing Yip Street and Hoi Yuen Road during the following periods depending on traffic condition; (i) between 7.00 a.m. and 9.30 a.m., (ii) after 6.00 p.m. and (iii) the whole day on Sundays and public holidays,

Lam Tin (North) to Tsz Wan Shan (North): via Tak Tin Street, Kai Tin Road, Lei Yue Mun Road, Kwun Tong Road, Hoi Yuen Road, Kwun Tong Ferry Concourse access road, Kwun Tong Ferry Bus Terminus, Wai Yip Street, Sheung Yee Road, Sheung Yuet Road, Wang Chiu Road, Kai Cheung Road, Wai Yip Street, Kwun Tong Road, Lung Cheung Road, Hammer Hill Road, Choi Hung Road, Po Kong Village Road, Fung Tak Road, Shatin Pass Road, Ming Fung Street, Sheung Fung Street, Wan Wah Street and Tsz Wan Shan Road.

# Timetable

From Lam Tin (North)	From Tsz Wan Shan (North)	Frequency minutes
	Mondays to Saturdays	
5.50 a.m 12.03 a.m.	5.50 a.m 12.13 a.m.	9/20
•	Sundays and Public Holidays	
5.50 a.m 12.05 a.m.	5.50 a.m 12.15 a.m.	9/20

Faretable

\$3.20 per single journey
(From Kwun Tong Ferry to Lam Tin — \$2.40)
(From Choi Hung, Lung Cheung Road to Tsz Wan Shan — \$2.70)

Journey time

50 minutes

# Kowloon Urban Route No. 16

#### Route-14.5 km

Lam Tin (Kwong Tin Estate) to Tai Kok Tsui: via Pik Wan Road, Lin Tak Road, Road LT3, Tseung Kwan O Road, flyover, Cha Kwo Ling Road, Lei Yue Mun Road, Kwun Tong Road, Prince Edward Road East, Prince Edward Road West, Argyle Street, Cherry Street underpass and roundabout.

Tai Kok Tsui to Lam Tin (Kwong Tin Estate): via roundabout, Cherry Street underpass, Tai Kok Tsui Road, unnamed road, Beech Street, Anchor Street, Ash Street, Fuk Tsun Street, Mong Kok Road, Sai Yeung Choi Street, Argyle Street, Prince Edward Road West, Prince Edward Road East, Kwun Tong Road, Lei Yue Mun Road, Tseung Kwan O Road, Sau Mau Ping Road Interchange, Lin Tak Road and Pik Wan Road.

Lam Tin (North) to Tai Kok Tsui (Special Trips): via Tak Tin Street, On Tin Street, Ping Tin Street, Kai Tin Road, Tak Tin Street, Lin Tak Road, Road LT3, Tseung Kwan O Road, flyover, Cha Kwo Ling Road, Lei Yue Mun Road, Kwun Tong Road, Prince Edward Road East, Prince Edward Road West, Argyle Street, Cherry Street, Cherry Street underpass and roundabout.

#### Timetable

From Lam Tin (Kwong Tin Estate)

From Tai Kok Tsui

Frequency minutes

Mondays to Saturdays

5.42 a.m. - 11.44 p.m.

6.23 a.m. - 12.34 a.m.

5/15

Special trips depart from Lam Tin (North) between 6.40 a.m. and 9.20 a.m. at 20 minutes frequency.

Sundays and Public Holidays

5.50 a.m. - 11.48 p.m.

6.28 a.m. - 12.32 a.m.

5/15

Faretable

Non air-conditioned bus services

\$3.80 per single journey

(From Kwun Tong Road near Yue Man Square to Lam Tin - \$2.70)

Air-conditioned bus services

\$5.00 per single journey

(From Prince Edward Road East (San Po Kong) to Tai Kok Tsui — \$4.30)

(From Kwun Tong Road (Lower Ngau Tau Kok Estate) to Kwong Tin Estate -- \$4.30)

Journey time

#### Kowloon Urban Route No. 16M

### Route-6.8 km

Kwun Tong (Yuet Wah Street) to Lam Tin (Hong Wah Court) (Circular): via Yuet Wah Street, Hip Wo Street, Kwun Tong Road, Lei Yuen Mun Road, Tseung Kwan O Road, flyover, Lin Tak Road, Tak Tin Street, On Tin Street, Ping Tin Street, Kai Tin Road, Lei Yue Mun Road, Kwun Tong Road, Hip Wo Street, Tung Yan Street, Yue Man Square, Hong Ning Road and Mut Wah Street.

#### Timetable

From Kwun Tong (Yuet Wah Street)	Frequency minutes
Mondays to Saturdays	
5.35 a.m. – 12.10 a.m.	6/12
Sundays and Public Holidays	
5.35 a.m 12.10 a.m.	6/15

#### Faretable

\$2.40 per single journey
(Kwun Tong (Yuet Wah Street) to Hong Wah Court — \$2.40)
(Hong Wah Court to Kwun Tong (Yuet Wah Street) — \$2.40)

Journey time 32 minutes

#### Kowloon Urban Route No. 17

# Route-9.5 km

Oi Man to Kwun Tong (Yuet Wah Street): via Chung Hau Street, Fat Kwong Street, Sheung Foo Street, Sheung Shing Street, Tin Kwong Road, Ma Tau Wai Road, Ma Tau Chung Road, Prince Edward Road West, Prince Edward Road East, Kwun Tong Road, Hong Ning Road and Mut Wah Street.

Kwun Tong (Yuet Wah Street) to Oi Man: via Yuet Wah Street, Hip Wo Street, Tung Yan Street, Yue Man Square, Hong Ning Road, Kwun Tong Road, Prince Edward Road East, Prince Edward Road West, Ma Tau Chung Road, Ma Tau Wai Road, Tin Kwong Road, Sheung Shing Street, Sheung Foo Street, Fat Kwong Street, Chung Hau Street, Hau Man Street and Chung Hau Street.

#### Timetable

From Oi Man	From Kwun Tong	Frequency minutes
	Mondays to Saturdays	
6.00 a.m. – 12.10 a.m.	6.10 a.m. – 12.10 a.m.	8/20
	Sundays and Public Holidays	
6.00 a.m. – 12.10 a.m.	6.10 a.m. – 12.10 a.m.	10/20

# Faretable

\$3.20 per single journey

Journey time

### Kowloon Urban Route No. 18

#### Route-13.1 km

Sham Shui Po Ferry to Oi Man (Circular): via Yen Chow Street, Lai Chi Kok Road, Nam Cheong Street, Tung Chau Street, Tai Kok Tsui Road, Cherry Street, Argyle Street, Reclamation Street, Mong Kok Road, Sai Yeung Choi Street South, Argyle Street, Waterloo Road, Pui Ching Road, Fat Kwong Street, Sheung Shing Street, Sheung Foo Street, Fat Kwong Street, Chung Hau Street, Hau Man Street, Chung Hau Street, Fat Kwong Street, Sheung Shing Street, Fat Kwong Street, Pui Ching Road, Waterloo Road, Argyle Street, Cherry Street, Tai Kok Tsui Road, Boundary Street, Hai Tan Street and Yen Chow Street.

Timetable

From Sham Shui Po Ferry Frequency minutes
6.00 a.m. – 11.20 p.m. 15/25

Faretable

\$2.70 per single journey (Sham Shui Po Ferry to Oi Man — \$2.70)

(Oi Man to Sham Shui Po Ferry - \$2.70)

Journey time 72 minutes

### Kowloon Urban Route No. 21

# Route-8.5 km

Choi Wan to Kowloon Station: via Clear Water Bay Road, Lung Cheung Road, Hammer Hill Road, Choi Hung Road, flyover, Prince Edward Road East, Prince Edward Road West, Ma Tau Chung Road, Mok Cheong Street, To Kwa Wan Road, Ma Tau Wai Road, Wuhu Street, Taku Street, Bulkeley Street, Ming On Street, Baker Street, Gillies Avenue South and Cheong Wan Road.

Kowloon Station to Chei Wan: via Cheong Wan Road, On Wan Road, Cheong Wan Road, Gillies Avenue South, Wuhu Street, Ma Tau Wai Road, To Kwa Wan Road, Ma Tau Kok Road, Ma Tau Chung Road, Prince Edward Road West, Prince Edward Road East, Choi Hung Road, Hammer Hill Road flyover, Hammer Hill Road, roundabout, Hammer Hill Road, slip road, Lung Cheung Road, Clear Water Bay Road, New Clear Water Bay Road, Fung Shing Street and Clear Water Bay Road.

Timetable

From Oi Man	From Kowloon Tong	Frequency minutes
	Mondays to Saturdays	
5.50 a.m 11.24 p.m.	6.30 a.m. – 12.04 a.m.	8/15
	Sundays and Public Holidays	
5.50 a.m 11.20 p.m.	6.30 a.m 12.00 Midnight	10/15

Faretable

\$2.70 per single journey

Journey time 40 minutes

#### Kowloon Urban Route No. 23

Route-9.8 km

Kwun Tong Ferry to Shun Lee (Circular): via Wai Yip Street, King Yip Street, \*(Cha Kwo Ling Road, Lei Yue Mun Road,) Kwun Tong Road, Hip Wo Street, Sau Mau Ping Road, Shun On Road, Shun Tin Bus Terminus, Lee On Road, New Clear Water Bay Road, Shun Lee Tsuen Road, Hip Wo Street, Hoi Yuen Road and Kwun Tong Ferry Concourse access road.

\*Journeys may be diverted to operate via Shing Yip Street and Hoi Yuen Road during the following periods depending on traffic condition: (i) between 7.00 a.m. and 9.30 a.m., (ii) after 6.00 p.m. and (iii) the whole day on Sundays and public holidays.

Timetable

From Kwun Tong Ferry Frequency minutes

Mondays to Saturdays

6.17 a.m. – 12.25 a.m. 6/16

Additional journey will be operated form Shun On Estate from 6.03 a.m. to 6.23 a.m. every 10 minutes.

Sundays and Public Holidays

6.17 a.m. – 12.25 a.m. 6/16

Faretable

\$2.40 per single journey (Kwun Tong Ferry to Temporary Housing Area — \$2.40) (Shun On Estate to Kwun Tong Ferry — \$2.40)

Journey time 42 minutes

# Kowloon Urban Route No. 23M

Route-12.5 km

Lok Wah to Shun Lee (Circular): via Lok Wah Estate access road, Chun Wah Road, Ngau Tau Kok Bus Terminus, Jordan Valley North Road, Ngau Tau Kok Road, Elegance Road, Kwun Tong Road, Hip Wo Street, Sau Mau Ping Road, Shun On Road, Shun Tin Bus Terminus, Lee On Road, New Clear Water Bay Road, Shun Lee Tsuen Road, Hip Wo Street, Tung Yan Street, Yue Man Square, Hong Ning Road, Ngau Tau Kok Road, Chun Wah Road and Lok Wah Estate access road.

Timetable

From Lok Wah
Frequency
minutes

Mondays to Saturdays

6.00 a.m. - 11.52 p.m. 8/16

Additional journey will be operated form Shun Tin Bus Terminus to Lok Wah at 6.00 a.m. to 6.10 a.m.

Sundays and Public Holidays

6.00 a.m. - 11.51 a.m. 9/12

Faretable

\$2.70 per single journey
(Lok Wah to Shun Lee Temporary Housing Area — \$2.70)
(Shun On Estate to Lok Wah — \$2.70)

Journey time 57 minutes

# Kowloon Urban Route No. 24K

Route-16.0 km

Kai Yip to Mong Kok KCR Station (Circular): via Wang Chiu Road, Wang Kwong Road, Kai Cheung Road, Wai Yip Street, Kwun Tong Road, Prince Edward Road East, Prince Edward Road West, Sai Yee Street, Mong Kok Road, Sai Yeung Choi Street, Argyle Street, Prince Edward Road West, Prince Edward Road East, Kwun Tong Road, Wai Yip Street, flyover, Kai Cheung Road, Wang Chiu Road, Kai Lai Road, Wang Kwong Road and Wang Chiu Road.

#### Timetable

From Kai Yip	Frequency minutes
Mondays to Saturdays	
5.50 a.m. – 11.30 p.m.	12/20
Sundays and Public Holidays	
5.50 a.m. – 11.30 p.m.	12/20

Faretable

\$2.70 per single journey
(Kai Yip to Sai Yee Street — \$2.70)
(Sai Yee Street to Kai Yip — \$2.70)

Journey time
52 minutes

# Kowloon Urban Route No. 26

#### Route---12.5 km

Shun Tin to Tsim Sha Tsui East: via Shun On Road, Lee On Road, New Clear Water Bay Road, Clear Water Bay Road, Prince Edward Road East, Prince Edward Road West, Ma Tau Chung Road, Ma Tau Wai Road, Chatham Road North, Chatham Road South, Gascoigne Road, Jordan Road, Nathan Road, Salisbury Road, Star Ferry Bus Terminus, Salisbury Road, Chatham Road South, Cheong Wan Road, Hong Tai Path, Hong Wong Path and Hong Tat Path.

Kowloon KCR Station to Shun Tin: via Science Museum Road, Cheong Wan Road, Chatham Road South, Slaisbury Road, Nathan Road, Gascoigne Road, Chatham Road North, Ma Tau Wai Road, Ma Tau Chung Road, Prince Edward Road West, Prince Edward Road East, Clear Water Bay Road, New Clear Water Bay Road, Shun Ching Street, Shun King Street, Lee On Road and Shun On Road.

#### Timetable

From Shun Tin	From Tsim Sha Tsui East	Frequency minutes
	Mondays to Saturdays	
5.30 a.m 11.50 p.m.	6.30 a.m 12.54 a.m.	6/15
	Sundays and Public Holidays	
5.30 a.m 11.50 p.m.	6.30 a.m 12.50 a.m.	8/14

#### Faretable

Non air-conditioned bus services

\$3.80 per single journey

(From Ping Shek Home for Aged to Shun Tin - \$2.70)

Air-conditioned bus services

\$5.00 per single journey

(Shun Tin bound: Prince Edward Road East to Shun Tin - \$4.30)

(Kowloon KCR Station bound: Chatham Road North to Kowloon KCR Station - \$4.30)

Journey time

56 minutes

### Kowloon Urban Route No. 26M

#### Route-10.2 km

Kwun Tong (Yuet Wah Street) to Choi Hung MTR Station (Circular): via Yuet Wah Street, Hip Wo Street, Sau Mau Ping Road, Shun On Road, Lee On Road, New Clear Water Bay Road, Clear Water Bay Road, roundabout, Clear Water Bay Road, New Clear Water Bay Road, Shun Ching Street, Shun King Atreet, Lee On Road, Shun On Road, Shun Tin Estate Bus Terminus, Shun On Road, Sau Mau Ping Road, Hip Wo Street and Yuet Wah Street.

#### Timetable

From Kwun Tong	Frequency minutes
Mondays to Saturdays	
6.00 a.m 11.29 p.m.	8/15
Sundays and Public Holidays	
6.00 a.m 11.22 p.m.	8/15

# Faretable

\$2.70 per single journey

(Kwun Tong (Yust Wah Street) to Choi Wan — \$2.70) (Choi Hung MTR Station to Kwun Tong (Yust Wah Street) — \$2.70)

Journey time

35 minutes

# Kowloon Urban Route No. 26S

(All Nighth Service)

# Route-14.0 km

Shun Tin to Kowloon KCR Station: via Shun On Road, Lee On Road, New Clear Water Bay Road, Clear Water Bay Road, Lung Cheung Road, Hammer Hill Road, Choi Hung Road, Prince Edware Road East, Ma Tau Chung Road, Ma Tau Wai Road, Chatham Road North, Chatham Road South, Gascoigne Road, Jordan Road, Nathan Road, Salisbury Road, Star Ferry Bus Terminus, Salisbury Road, Chatham Road South, Cheong Wan Road and On Wan Road.

Kowloon KCR Station to Shun Tin: via Cheong Wan Road, Chatham Road South, Salisbury Road, Nathan Road, Gascoigne Road, Chatham Road South, Chatham Road North, Ma Tau Wai Road, Ma Tau Chung Road, Prince Edward Road East, Choi Hung Road, Choi Hung Estate access road, Clear Water Bay Road, New Clear Water Bay Road, Shun Ching Street, Shun King Street, Lee On Road and Shun On Road.

Timetable

From Shun Tin From Kowloon KCR Station Frequency minutes

(X'mas Day and Lunar New Year Day only)

12.00 midnight - 5.15 a.m. 12.56 a.m. - 5.55 a.m. 7/8 - 5.55 a.m. - 6.15 a.m. 10

Faretable

\$7.10 per single journey

Journey time

52 minutes

#### Kowloon Urban Route No. 27K

# Route-16.8 km

Shun Tin to Mong Kok KCR Station (Circular): via Shun On Road, Lee On Road, New Clear Water Bay Road, Clear Water Bay Road, Prince Edward Road East, Prince Edward Road West, Nathan Road, Mong Kok Road, Sai Yee Street, Argyle Street, Prince Edward Road West, Prince Edward Road East, Clear Water Bay Road, New Clear Water Bay Road, Shun Ching Street, Shun King Street, Lee On Road and Shun On Road.

Timetable

 From Shun Tin
 Frequency minutes

 5.35 a.m. - 11.50 p.m.
 5/10

### Faretable

Non air-conditioned bus services

\$2.70 per single journey

(Shun Tin to Mong Kok Road -- \$2.70)

(Mong Kok Road to Shun Tin - \$2.70)

Air-conditioned bus services

\$4.00 per single journey

(Shun Tin to Mong Kok Road — \$4.00)

(Mong Kok Road to Shun Tin — \$4.00)

Journey time

60 minutes

# Kowloon Urban Route No. 28

#### Route—9.4 km

Lok Wah to Tsim Sha Tsui (Hankow Road): via Lok Wah Estate access road, Chun Wah Road, Ngau Tau Kok Bus Terminus, Jordan Valley North Road, Ngau Tau Kok Road, flyover, Kai Cheung Road, flyover, Airport Tunnel, San Shan Road, To Kwa Wan Road, Ma Tau Wai Road, Gillies Avenue, Hok Yuen Street, Chatham Road North, Chatham Road South, Salisbury Road, Star Ferry Bus Terminus, Salisbury Road and Hankow Road.

Tsim Sha Tsui (Hankow Road) to Lok Wah: via Hankow Road, Middle Road, Kowloon Park Drive, Salisbury Road, Chatham Road South, Cheong Wan Road, Hong Tai Path, Hong Chong Road, Chatham Road North, Ma Tau Wai Road, Ma Tau Chung Road, Prince Edward Road West, Prince Edward Road East, Kwun Tong Road, Ngau Tau Kok Road, Chun Wah Road and Lok Wah Estate access road.

Time at	_1.1.
Timeta	zoie

From Lok Wah	From Tsim Sha Tsui	Frequency minutes
	Mondays to Saturdays	
5.40 a.m 11.40 p.m.	6.24 a.m. – 12.22 a.m.	6/12
	Sundays and Public Holidays	
5.40 a.m 11.40 p.m.	6.24 a.m 12.22 a.m.	7/12

Faretable

\$3.20 per single journey (From Ngau Tau Kok Road to Lok Wah — \$2.70)

Journey time 44 minutes

#### Kowloon Urban Route No. 28A

### Route-2.9 km

Lok Wah to Kwun Tong Ferry: vai Lok Wah Estate access road, Chun Wah Road, Hong Ning Road, Mut Wah Street, Hip Wo Street, Kwun Tong Road, Hoi Yuen Road and Kwun Tong Ferry Concourse access road.

Kwun Tong Ferry to Lok Wah: via Wai Yip Street, King Yip Street, \*(Cha Kwo Ling Road, Lei Yue Mun Road,) Kwun Tong Road, Hip Wo Street, Tung Yan Street, Yue Man Square, Hong Ning Road, \*\*(Kung Lok Road, Hong Ning Road,) Chun Wah Road and Lok Wah Estate access road.

- \* Journeys may be diverted to operate via Shing Yip Street and Hoi Yuen Road during the following periods depending on traffic condition: (i) between 7.00 a.m. and 9.30 a.m., (ii) after 6.00 p.m. and (iii) the whole day on Sundays and public holidays.
- \*\* The 7,25 a.m. and 7,40 a.m. departures will operate via Kung Lok Road on weekdays only

### Tîmetable

From Lok Wah	From Kwun Tong Ferry	Frequency minutes
	Mondays to Saturdays	
6.00 a.m. – 11.56 p.m.	6.15 a.m 12.15 a.m.	7/20
	Sundays and Public Holidays	
6.00 a.m 11.54 p.m.	6.15 a.m 12.12 a.m.	8/20
Faretable		
\$2.40 per single journey		
Journey time		

# Kowloon Urban Route No. 29M

### Route-8.9 km

13 minutes

Shun Lee to San Po Kong (Circular): via Lee On Road, New Clear Water Bay Road, Clear Water Bay Road, Lung Cheung Road, Hammer Hill Road, Choi Hung Road, Tai Yau Street, Tsuek Luk Street, King Fuk Street, King Tai Street, Prince Edward Road East, Clear Water Bay Road, New Clear Water Bay Road, Shun Ching Street, Shun Lee Tsuen Road, Shun King Street and Lee On Road.

#### Timetable

From Shun Lee	Frequency minutes
Mondays to Saturdays	
5.50 a.m. – 11.52 p.m.	4/10
Sundays and Public Holidays	
6.00 a.m 11.52 p.m.	5/10

Faretable

\$2.40 per single journey

Journey time
32 minutes

#### Kowloon Urban Air-conditioned Coach Route No. 203

### Route-16.1 km

Yau Yat Tsuen to Tsim Sha Tsui East (Circular): via Tat Chee Avenue, Tai Hang Tung Road, Boundary Street, Knight Street, Princess Edward Road West, Nathan Road, Salisbury Road, Star Ferry, Salisbury Road, Science Museum Road, Granville Road, Chatham Road South, Salisbury Road, Star Ferry, Salisbury Road, Nathan Road, Mongkok Road, Sai Yee Street, Prince Edward Road West, Tung Choi Street, Boundary Street, Tai Hang Tung Road, Tat Chee Avenue, Peony Road, Begonia Road and Tat Chee Avenue.

# Timetable

From Yau Yat Tsuen	Frequency minutes
Mondays to Saturdays	
7.30 a.m. – 8.35 p.m.	8/15
Sundays and Public Holidays	
7.30  a.m. - 8.35  n.m.	11/13

#### Faretable

\$7.00 per single journey

(From Nathan Road/Soy Street Junction to Tsim Sha Tsui East - \$3.80)

(From Salisbury Road outside Shangrila Hotel to Yau Yat Tsuen - \$7.00)

(From Nathan Road/Gascoigne Road Junction to Yau Yat Tsuen - \$3.80)

A promotional section fare of \$3.00 will be charged for journeys from Prince Edward to Star Ferry or from Star Ferry to PRince Edward of departures during the period stated below from 1 October 1995 to 31 March 1996:

Mondays to Fridays:

9.00 a.m. - 5.00 p.m.

Saturdays, Sundays and Public Holidays: 9.00 a.m. - 8.35 p.m.

Normal fare will be charged for departures from Star Ferry (Nathan Road northbound journeys) from 5.00 p.m. on Mondays to Fridays.

Below scale fare authorized under 13(4)(b), Public Bus Services Ordinance

# Journey time

### Kowloon Urban Air-conditioned Coach Route No. 203E

Route-9.8 km

Jordan Road Ferry to Fu Shan (King Tung Street): via Jordan Road, Nathan Road, Argyle Street, Reclamation Street, Mong Kok Road, Sai Yeung Choi Street South, Argyle Street, Prince Edward Road West, Prince Edward Road East, Choi Hung Road, Po Kong Village Road and King Tung Street.

Fu Shan (King Tung Street) to Jordan Road Ferry: via King Tung Street, Po Kong Village Road, Choi Hung Road, flyover, Prince Edward Road East, Prince Edward Road West, Argyle Street, Shanghai Street and Jordan Road.

Timetable

From Fu Shan From Jordan Road Ferry Frequency minutes

6.00 a.m. - 11.00 p.m.

7.00 a.m. - 12.00 p.m.

8/20

Faretable

\$4.30 per single journey (From Argyle Street to Fu Shan --- \$4.00)

(From Choi Hung Road to Jordan Road Ferry - \$3.80)

Below scale fare authorized under section 13(4)(b), Public bus Services Ordinance

Journey time

45 minutes

### Kowloon Air-conditioned Coach Route No. 208

Route-15.7 km

Broadcast Drive to Tsim Sha Tsui East (Salisbury Road) (Circular): via Broadcast Drive, Junction Road, Renfrew Road, Hereford Road, La Salle Road, Prince Edward Road West, Waterloo Road, Nathan Road, Salisbury Road, Star Ferry Bus Terminus, Salisbury Road, Hong Chong Road, Hong Tat Path, Cheong Wan Road, Chatham Road South, Salisbury Road, Nathan Road, Waterloo Road, Boundary Road, Earl Street, Prince Edward Road West, La Salle Road, Hereford Road, Renfrew, Junction Road and Broadcast Drive.

#### Timetable

From Broadcast Drive Frequency minutes

Mondays to Saturdays

5.50 a.m. - 10.45 p.m. 7/17

\* Special trips are operated from Broadcast Drive to Tsim Sha Tsui East (Salisbury Road outside Holiday Inn) during 6.32 a.m. to 9.23 a.m.

Sundays and Public Holidays

Faretable

\$7.00 per single journey
(Waterloo Road/Argyle Street Junction to Tsim Sha Tsui East — \$3.80)
(Salisbury Road outside Shangrila Hotel to Broadcast Drive — \$7.00)
(Waterloo Road/Soares Avenue Junction to Broadcast — \$3.80)

Journey time

#### Kowloon Urban Air-conditioned Coach Route No. 211

#### Route-5.1 km

Tsui Chuk Garden to Wong Tai Sin MTR Station (Circular): via Chui Chuk Street, Wing Chuk Street, Chuk Yuen Road, Ma Chai Hang Road, Lung Cheung Road, Po Kong Village Road, Fung Tak Road, Shatin Pass Road, Wong Tai Sin Road, Ma Chai Hang Road, Chuk Yuen Road. Wing Chuk Street and Chui Chuk Street.

#### Timetable

From Tsui Chuk Graden	Frequency minutes
Mondays to Saturdays	
6.00 a.m. – 12.20 a.m.	2/4
Sundays and Public Hoildays	
6.00 a.m 12.20 a.m.	2/4

### Faretable

\$2.80 per single journey

(Tsui Chuk Graden to Wong Tai Sin MTR Station - \$2.80)

(Wong Tai Sin MTR Station to Tsui Chuk Garden — \$2.80)

(Chuk Yuen Road eastbound opposite Rainbow Primary School to Tsui Chuk Garden — \$1.70)

Below scale fare authorized under 13(4)(b), Public Bus Services Ordinance

Journey time

20 minutes

# Kowloon Air-conditioned Coach Route No. 212

### Route-6.6 km

Whampoa Garden to Sham Shui Po Ferry: via Tak Hong Street, Hung Hom Road, Hung Hom South Road, Hung Hom Wan Street, unnamed road, Gillies Avenue South, Wuhu Street, Chatham Road North, Gascoigne Road, flyover, Gascoigne Road, Nathan Road, Lai Chi Kok Road, Boundary Street, Hoi Tan Street and Yen Chow Street.

Sham Shui Po Ferry to Whampoa Garden: via Yen Chow Street, Lai Chi Kok Road, Nathan Road, Gascoigne Road, Chatham Road North, Wuhu Underpass, Gillies Avenue South, Wuhu Street, Tak Man Street and Tak On Street.

#### Timetable

From Whampoa Garden	From Sham Shui Po Ferry	Frequency minutes
6.30 a.m. – 11.30 p.m.	6.30 a.m 10.52 p.m.	8/15

# Faretable

\$4.30 per single journey (From Nathan Road o/s No. 676 to Whampoa Garden - \$3.80) (From Lai Chi Kok Road o/s No. 87 to Sham Shui Po Ferry — \$3.80)

Below scale fare authorized under section 13(4)(b), Public Bus Services Ordinance

Journey time

### Kowloon Air-conditioned Coach Route No. 215X

Route-15.3 km

Lam Tin (Kwong Tin Estate) to Jordan Road (Canton Road): via Pik Wan Road, Lin Tak Road, Tak Tin Street, Kai Tin Road, Lei Yue Mun Road, Kwun Tong Road, flyover, Kai Puk Road, Airport Tunnel, East Kowloon Way, Chatham Road North, Chatham Road South, Salisbury Road, Star Ferry Bus Terminus, Salisbury Road, Kowloon Park Drive, Canton Road, Jordan Road and Canton Road.

Jordan Road (Canton Road) to Lam Tin (Kwong Tin Estate): via Canton Road, Kansu Street, Ferry Street, Canton Road, Salisbury Road, Chatham Road South, Cheong Wan Road, Hong Chong Road, flyover, Chatham Road North, East Kwloon Way, Airport Tunnel, Kai Fuk Road, Wai Yip Street, Lai Yip Street, Kwun Tong Road, Lei Yue Mun Road, Lam Tin Public Transport Interchange, Lei Yue Mun Road, Kai Tin Road, Tak Tin Street, Lin Tak Road and Pik Wan Road.

#### Timetable

From Lam Tin (Kwong Tin Estate)	From Jordan Road (Canton Road)	Frequency minutes
	Mondays to Saturdays	
5.55 a.m 11.05 p.m.	6.40 a.m 12.00 midnight	8/18
S	undays and Public Holidays	
5.55 a.m 11.00 p.m.	6.40 a.m 12.00 midnight	11/18

Faretable

\$5.70 per single journey
(From Wai Yip Street to Lam Tin (Kwong Tin Estate) — \$4.30)
(From Fam Tin MTR Station to Lam Tin (Kwong Tin Estate) — \$2.50)

Journey time

Morning peak: 55 minutes Evening peak: 65 minutes

#### Kowloon Urban Air-conditioned Coach Route No. 216M

Route-6.7 km

Lam Tin (Kwong Tin Estate) to Lam Tin MTR Station (Circular): via Pik Wan Road, Lin Tak Road, Tak Tin Street, Kai Tin Road, Tseung Kwan O Road, Lei Yue Mun Road, Kai Tin Road, Tak Tin Street, Lin Tak Road and Pik Wan Road.

Timetable

From Kwong Tin Estate Frequency minutes

6.00 a.m. - 12.00 midnight 4/8

Faretable

\$2.50 per single journey
(Lam Tin (Kwong Tin Estate) to Lam Tin MTR Station — \$2.50)
(Lam Tin MTR Station to Lam Tin (Kwong Tin Estate) — \$2.50)

Journey time 20 minutes

# Kowloon Urban Air-conditioned Special Service Route No. 216S (All Night Service)

Route-17.8 km

Lam Tin (Kwong Tin Estate) to Kowloon KCR Station: via Pik Wan Road, Lin Tak Road, flyover, Sau Mau Ping Road, Hiu Kwong Street, Sau Ming Road, Sau Mau Ping Road, Shun On Road, Lee On Road, New Clear Water Bay Road, Clear Water Bay Road, Prince Edward Road East, Prince Edward Road West, Nathan Road, Salisbury Road, Chatham Road South, Cheong Wan Road and On Wan Road.

Kowloon KCR Station to Lam Tin (Kwong Tin Estate): via Cheong Wan Road, Chatham Road, South, Salisbury Road, Nathan Road, Mong Kok Road, Sai Yeung Choi Street, Argyle Street, Prince Edward Road East, Clear Water Bay Road, New Clear Water Bay Road, Shun Ching Street, Shun King Street, Lee On Road, Shun On Road, Sau Mau Ping Road, Sau Ming Road, Hiu Kwong Street, Sau Mau Ping Road, flyover, Lin Tak Road and Pik Wan Road.

#### Timetable

From Kwong Tin Estate	From Kowloon KCR Station	Frequency minutes
12.30 a.m 5.20 p.m.	12.30 a.m 5,20 a.m.	15/20

Faretable

\$10.90 per single journey (From Argyle Street to Lam Tin — \$9.20) (From Clear Water Bay Road to Lam Tin — \$4.80)

Journey time 40 minutes

#### Kowloon Air-conditioned Coach Route No. 219X

# Route--9.8 km

Laguna City Tsim Sha Tsui (Circular): via Cha Kwo Ling, New Wai Yip Street, Kwun Tong Bypass, Kai Fuk Road, Airport Tunnel, East Kowloon Way, Chatham Road North, Chatham Road South, Salisbury, Nathan Road, Gascoigne Road, Chatham Road South, Chatham Road North, East Kowloon Way, Airport Tunnel, Kai Fuk Road, Kwun Tong Bypass, New Wai Yip Street, Cha Kwo Ling Road and Yau Hong Street.

# Timetable

From Laguna City	Frequency minutes
Mondays to Saturdays	
6.45 a.m. – 11.30 p.m.	11/20
Sundays and Public Holidays	
6.45 a.m. – 11.30 p.m.	10/20

**Faretable** 

\$5.70 per single journey

Journey time

### Kowloon Air-conditioned Coach Route No. 224M

# Route-3.3 km

Telford Gardens to Kowloon Bay (Circular): via unnamed road, Telford flyover, Wai Yip Street, Kai Cheung Road, Wang Kwong Road, Sheung Yuet Road, Wang Chiu Road, Kai Cheung Road, flyover, Wai Yip Street, Telford flyover and unnamed road.

# Timetable

From Telford Gardens	Frequency minutes
Mondays to Saturdays	
6.00 a.m. – 9.00 p.m.	5/15
Sundays and Public Holidays	
7.00 a.m 8.00 p.m.	15

### Faretable

\$2.40 per single journey

(Telford Gardens to Sheung Yuet Road — \$2.40)

(Sheung Yuet Road to Telford Gardens - \$2.40)

Journey time

11 minutes

# Kowloon Urban Air-conditioned Services Route No. 224X

### Route-15.1 km

Kai Yip to Tsim Sha Tsui East (Circular): via Wang Chiu Road, Wang Kwong Road, Kai Cheung Road, flyover, Kai Fuk Road, Airport Tunnel, East Kwoloon Way, Chatham Road North, Chatham Road South, Salisbury Road, Nathan Road, Gescoigne Road, Chatham Road South, Chatham Road North, East Kowloon Way, Airport Tunnel, Kai Fuk Road, Kai Cheung Road, Wang Kwong Road and Wang Chiu Road.

# Tîmetable

From Kai Yip	Frequency minutes
Mondays to Saturdays	
6.15 a.m. – 11.05 p.m.	7/14
Sundays and Public Holidays	
6.15 a.m 11.00 p.m.	7/14

Faretable

\$5.70 per single journey

Journey time

# Kowloon Air-conditioned Coach Route No. A1

Route-12.3 km

Airport to Tsim Sha Tsui (Circular): via Olympic Avenue, Sung Wong Toi Road, slip road, Sung Wong Toi Road, Tam Kung Road, Ma Tau Wai Road, Chatham Road North, Chatham Raod South, Cameron Road, Carnarvon Road, Kimberley Road, Nathan Road, Salisbury Road, Star Ferry Bus Terminus, Salisbury Road, Chatham Road South, Chatham Road North, East Kowloon Way, Airport Tunnel, Sung Wong Toi Road, Olympic Avenue, Concorde Road, Departure Circuit, Concorde Road and Airport Transport Terminus.

Timetable

From Airport	Frequency minutes
7.00 a.m 12.00 midnight	12

Faretable

\$12.00 per single journey

Below scale fare authorized under section 13(4)(b), Public Bus Services Ordinance

Journey time

54 minutes

#### Kowloon Air-conditioned Coach Route No. A7

Route-9.6 km

Airport to Kowloon Tong MTR Station (Circular): via Olympic Avenue, Sung Wong Toi Road, slip road, Sung Wong Toi Road, Ma Tau Chung Road, Kowloon City Roundabout, Prince Edward Road West, Junction Road, Waterloo Road, Cornwall Street, Kent Road, Suffolk Road, Waterloo Road, slip road, Waterloo Road, Junction Road, Chuk Yuen Road, Fu Mei Street, Fu Keung Street, Wang Tau Hom Central Road, Wang Tau Hom East Road, Wang Tau Hom South Road, Lok Fu Bus Terminus, Wang Tau Hom East Road, Junction Road, Prince Edward Road West, Kowloon City Roundabout, Ma Tau Chung Road, Hang Wa Road, Olympic Avenue, Concorde Road. Arrivals Road. Concorde Road and Dakota Drive.

Timetable

From Airport	Frequency minutes
8.00 a.m 11.00 p.m.	10

Faretable

\$6.50 per single journey (Direction to Airport — from Fu Mei Street — \$5.00)
Below scale fare authorized under section 13(4)(b), Public Bus Services Ordinance

Journey time

35 minutes

# Kowloon Urban Air-conditioned Recreation and Special Service Route No. B1

Route-8.3 km

Prince Edward MTR Station to Star Ferry (Circular): via Tung Choi Street, Playing Field Road, Nathan Road, Salisbury Road, Star Ferry, Salisbury Road, Nathan Raod, Mong Kok Road, Sai Yee Street, Prince Edward Road West and Tung Choi Street.

# Timetable

From Prince Edware MTR Station	Frequency minutes
Mondays to Fridays	
9.00 a.m. – 5.00 p.m.	10
Saturdays, Sundays and Public Holidays	
9.00 a.m. – 8.40 p.m.	10

# Faretable

\$5.40 per single journey (A promotioned fare of \$3.00 will be charged between 1 October 1995 and 31 March 1996) Below scale fare authorized under section 13(4)(b), Public Bus Services Ordinance

Journey time

# (iv) KMB New Territories Local Routes

#### New Territories Urban Route No. 30

#### Route-14.2 km

Allway Gardens to Cheung Sha Wan: via Tsuen King Circuit, Castle Peak Road, Tai Chung Road, Sha Tsui Road, Texaco Road, Tsuen Fu Street, Tsuen Wah Street, Castle Peak Road, Kwai Chung Road, Kwai On Road, Hing Fong Road, Kwai Fuk Road, Lai King Hill Road, Joint Street, Lai Cho Road, Lai Yiu Bus Terminus, Lai Cho Road, Joint Street, Lai King Hill Road, King Cho Road, Lai King Hill Road, Lai Wan Road, Mei Lai Road, Mei Lai Road, Cheung Sha Wan Road, Lai Chi Kok Road, Cheung Lai Street and Cheung Shun Street.

Cheung Sha Wan to Allway Gardens: via Cheung Shun Street, Tai Nan West Street, Cheung Yee Street, Cheung Lai Street, Cheung Sha Wan Road, Lai Chi Kok Road, Mei Lai Road, Lai Wan Road, Lai King Hill Road, King Cho Road, Lai King Hill Road, Joint Street, Lai Cho Road, Lai Yiu Bus Terminus, Lai Cho Road, Joint Street Lai King Hill Road, Kwai Fuk Road, roundabout, Kwai Yi Road, Kwai Foo Road, Hing Fong Street, Kwai Hing MTR Station, Kwai Hing Road, Wo Tong Tsui Street, Kwai Chung Road, Castle Peak Road, Texaco Road, Sha Tsui Road, Tai Ho Road, Castle Peak Road, Tsuen King Circuit, On Yin Street and Tsuen King Circuit.

#### Timetable

From Allway Gardens	From Jordan Road Ferry	Frequency minutes
	Mondays to Saturdays	
5.50 a.m 11.44 p.m.	5.50 a.m 12.00 midnight	15/25
	Sundays and Public Holidays	
5.50 a.m 11.40 p.m.	5.50 a.m 12.00 midnight	17/25

### Faretable

Inward	Outward
Allway Gardens	Cheung Sha Wan
\$3.60 Sha Tsui Road	\$3.60 Lai Yiu
\$3.60 \$3.00 Cheung Sha Wan	\$3.60 \$2.70 Allway Gardens

Below scale fare authorized under section 13(4)(b), Public Bus Services Ordinance

Journey time 49 minutes

# New Territories Express Route No. 30X

### Route-17.6 km

Allway Gardens to Whampoa Garden: via Tsuen King Circuit, Castle Peak Road, Sai Lau Kok Road, Tai Ho Road, Sha Tsui Road, Tai Chung Road, Tsuen Wan Road, Kwai Chung Road, Cheung Sha Wan Road, Nathan Road, Gascoigne Road, Chatham Road South, Chatham Road North, underpass, Gillies Avenue, Wuhu Street, Tak Man Street and Tak On Street.

Whampoa Garden to Allway Gardens: via Tak Hong Street, Hung Hom Road, Hung Hom South Road, Hung Hom Wan Street, unnamed road, Gillies Avenue, Wuhu Street, Chatham Road South, Gascoigne Road, Nathan Road, Cheung Sha Wan Road, Lai Chi Kok Road, Kwai Chung Road, Tsuen Wan Road, Tai Chung Road, Sha Tsui Road, Tai Ho Road, Castle Peak Road, Tsuen King Circuit, On Yin Street and Tsuen King Circuit.

Timetable
-----------

From Allway Gardens	From Whampoa Garden	Frequency minutes
	Mondays to Saturdays	
6.00 a.m 11.35 p.m.	6.40 a.m 12.00 midnight	13/20
	Sundays and Public Holidays	
6.00 a,m 11.35 p.m.	6.40 a.m 12.00 midnight	14/20

Faretable.

Allway Gardens

\$4.80 Mei Foo

Non air-conditioned bus service

Outward Whampoa Garden \$4.80 Mei Foo

Air-conditioned bus service

Inward

Outward

Whampoa Garden

\$7.00 Mei Foo

\$4.80 \$3.80 Allway Gardens

\$7.00 \$4.80 Allway Gardens

Allway Gardens \$7.00 Mei Foo \$7.00 \$4.80 Nathan Road

\$4.80 \$3.20 Whampoa Garden

\$7.00 \$4.80 \$3.80 Whampoa Garden

Journey time 65 minutes

New Territories Urban Route No. 31

Route-11.0 km

Tsuen Wan Ferry to Shek Lai (Circular): via Tai Ho Road, Sha Tsui Road, Texaco Road, Tsuen Fu Street, Tsuen Wah Street, Castle Peak Road, Cheung Wing Road Gyratory, Castle Peak Road, Shek Pai Street, Tai Pak Tin Street, Shek Li Street, On Chuk Street, On Yam Bus Terminus, On Chuk Street, Shek Pai Street, Tai Pai Tin Street, Tung Chi Street, Shek Yam Road, Tung Chi Street, Lei Muk Road, Wo Yi Hop Road, Cheung Wing Road, Cheung Wing Road Gyratory, Castle Peak Road, Texaco Road, Sha Tsui Road and Tai Ho Road.

Timetable

From Tsuen Wan Ferry

Frequency minutes

6.00 a.m. - 12.00 midnight

8/20

Faretable

\$2.40 per single journey

Journey time

45 minutes

New Territories Urban Route No. 31B

Route--8.0 km

Sham Shui Po Ferry to Shek Lei: via Yen Chow Street, Cheung Sha Wan Road, Castle Peak Road, Wo Yi Hop Road and Tai Loong Street.

Shek Lei to Sham Shui Po Ferry: via Tai Loong Street, Wo Yi Hop Road, Castle Peak Road, Butterfly Valley Road, Castle Peak Road and Yen Chow Street.

Timetable From Sham Shui Po Ferry	From Shek Lei	Frequency minutes
	Mondays to Saturdays	
5.39 a.m 12.08 a.m.	6.15 a.m. – 12.08 a.m.	7/15
	Sundays and Public Holidays	
5.40 a.m 12.05 a.m.	6.15 a.m. – 12.08 a.m.	9/15

Faretable

\$2.70 per single journey

Journey time 30 minutes

# New Territories Urban Route No. 31M

### Route-4.0 km

Shek Lei (Lei Pui Street) to Kwai Fong MTR Station: via Lei Pui Street, Shek Pai Street, Wai Kek Street, Tai Loong Street, Wo Yip Hop Road, Cheung Wing Road, Cheung Wing Road Gyratory, Castle Peak Road, Kwai Chung Road, Kwai Foo Road, Kwai Yan Road and Kwai Yi Road.

Kwai Fong MTR Station to Shek Lei (Lei Pui Street): via Kwai Yi Road, Kwai Foo Road, Kwai Chung Road, Castle Peak Road, Cheung Wing Road Gyratory, Cheung Wing Road, Wo Yi Hop Road, Tai Loong Street, Wai Kek Street, Shek Pai Street and Lei Pui Street.

Timetable

From Shek Lei (Lei Pui Street)	From Kwai Fong MTR Staiton	Frequency minutes
5.50 a.m 12.00 midnight	6.15 a.m. – 12.20 a.m.	6/12

Faretable

\$2.40 per single journey

Journey time 20 minutes

# New Territories Urban Route No. 32

# Route-13.5 km

Shek Wai Kok to Tai Kok Tsui: via Shek Wai Kok Road, Yi Pei Chun Road, Sam Tung Uk Road, Wo Yi Hop Interchange, Cheung Shan Estate Road West, Cheung Shan Bus Terminus, Cheung Shan Estate Road East, Cheung Shan Estate Road West, Wo Yi Hop Interchange, Wo Yi Hop Road, Tai Loong Street, Wo Yi Hop Road, Castle Peak Road, Butterfly Valley Road, Lai Chi Kok Road, Shanghai Street, Argyle Street, Cherry Street, Cherry Street underpass and roundabout.

Tai Kok Tsui to Shek Wai Kok: via Roundabout, Cherry Street uderpress, Tai Kok Tsui Road, unnamed road, Beech Street, Cherry Street, Argyle Street, Reclamation Street, Mong Kok Road, Nathan Road, Lai Chi Kok Road, Cheung Sha Wan Road, Castle Peak Road, Wo Yi Hop Road, Wo Yi Hop Interchange, Sam Tung Uk Road, Yi Pei Chun Road and Shek Wai Kok Road.

Timetable From Shek Wai Kok	From Tai Kok Tsui	Frequency minutes
	Mondays to Saturdays	
5.50 a.m 11.32 p.m.	6.15 a.m 12.19 a.m.	11/20
	Sundays and Public Holidays	
5.50 a.m 11.30 p.m.	6.15 a.m. – 12.19 a.m.	11/20
Pr		

Faretable

Outward Inward

Tai Kok Tsui \$3.80 per single journey \$3.80 Mei Foo

\$3.80 \$3.20 Shek Wai Kok

Journey time 47 minutes

# New Territories Urban Route No. 32B

#### Route-7.9 km

Cheung Shan to Tsuen Wan Ferry (Circular): via Cheung Shan Estate Road West, Wo Yi Hop Interchange, Sam Tung Uk Road, Yi Pei Chun Road, Shek Wai Kok Road, Wai Tsuen Road, Tsuen Kam Interchange, Texaco Road, Sha Tsui Road, Tai Ho Road, New Tsuen Wan Ferry Bus Terminus, Tai Ho Road, Sha Tsui Road, Texaco Road, Tsuen Fu Street, Tsuen Wah Street, Shing Mun Road, Sai Lau Kok Road, Wai Tsuen Road, Shek Wai Kok Road, Yi Pei Chun Road, Sam Tung Uk Road, Wo Yi Hop Interchange and Cheung Shan Estate Road West.

Timetable

From Cheung Shan Freauency minutes

6.00 a.m. - 11.42 p.m.

15/25

**Faretable** \$2.40 per single journey

Journey time 40 minutes

# New Territories Urban Route No. 32M

### Route-5.8 km

Cheung Shan to Kwai Fong MTR Station: via access road to Cheung Shan Estate Road West, Wo Yi Hop Interchange, Sam Tung Uk Road, Yi Pei Chun Road, Shek Wai Kok Road, Wai Tsuen Road, Tsuen Kam Interchange, Texaco Road North, Kwok Shui Road, Kwai Chung Road, Kwai Foo Road, Kwai Yan Road and Kwai Yi Road.

Kwai Fong MTR Station to Cheung Shan: Kwai Yi Road, Kwai Foo Road, Kwai Chung Road, Castle Peak Road, Texaco Road North, Tsuen Kam Interchange, Wai Tsuen Road, Shek Wai Kok Road, Yi Pei Chun Road, Sam Tung Uk Road, Wo Yi Hop Interchange and access road to Cheung Shan Estate.

Timetable

From Cheung Shan From Kwai Fong MTR Station

Frequency minutes

5.50 a.m. - 11.10 p.m.

6.10 a.m. - 11.30 p.m.

12/20

Faretable

\$2.50 per single journey

Below scale fare authorized under section 13(4)(b), Public Bus Services Ordinance

Journey time

20 minutes

# New Territories Urban Route No. 33A

### Route-13.6 km

Tsuen Wan Ferry to Tai Kok Tsui: via Tai Ho Road, Sha Tsui Road, Texaco Road, Tai Wo Hau Road, Sheung Kok Street, Tai Wo Hau Road, Wo Tong Tsui Street, Kwai Hing Road, Hing Fong Road, Kwai On Road, Kwai Chung Road, Cheung Sha Wan Road, Nathan Road, Mong Kok Road, Sai Yeung Choi Street, Argyle Street, Cherry Street, Cherry Street, Underpass and Roundabout.

Tai Kok Tsui to Tsuen Wan Ferry: via Roundabout, Cherry Street Underprass, Tai Kok Tsui Road, unnamed road, Cherry Street, Argyle Street, Reclamation Street, Mong Kok Road, Nathan Road, Lai Chi Kok Road, Prince Edward Road West, Tai Nan Street, Cedar Street, Yu Chau Street, Yen Chow Street, Cheung Sha Wan Road, Kwai Chung Road, Kwai Foo Road, Hing Fong Road, Kwai Hing MTR Station access road, Kwai Hing Road, Wo Tong Tsui Street, Tai Wo Hau Road, Texaco Road, Sha Tsui Road, Tai Ho Road and Yuen Tun Circuit.

# Timetable

From Tsuen Wan Ferry	From Tai Kok Tsui	Frequency minutes
	Mondays to Saturdays	
5.55 a.m 11.17 p.m.	6.00 a.m. – 12.15 a.m.	9/15
	Sundays and Public Holidays	
5.55 a.m 11.16 p.m.	5.55 a.m 12.11 a.m.	10/20

Faretable

Inward

Outward

\$3.80 per single journey

Tai Kok Tsui \$3.80 Yen Chow Street

\$3.80 \$3.20 Tsuen Wan Ferry

Journey time

54 minutes

# New Territories Urban Route No. 34

# Route-18.6 km

Kwai Shing (East) to Bayview Garden (Circular): via Kwai Luen Road, Kwai Shing Circuit, Tai Wo Hau Road, Texaco Road, Sha Tsui Road, Tai Ho Road, New Tsuen Wan Ferry Bus Terminus, Tai Ho Road, Sha Tsui Road, Tai Chung Road, Castle Peak Road, Bayview Garden Bus Terminus, Castle Peak Road, Tai Chung Road, Sha Tsui Road, Tai Ho Road, New Tsuen Wan Ferry Bus Terminus, Tai Ho Road, Sha Tsui Road, Texaco Road, Tai Wo Hau Road, Sheung Kok Street, Tai Wo Hau Road, Kwai Shing Circuit, Kwai Luen Road, Kwai Shing Circuit, Tai Wo Hau Road, Kwai Shing Circuit and Kwai Luen Road.

Timetable

From Kwai Shing West

Frequency minutes

5.40 a.m. - 11.30 p.m.

14/25

Faretable

\$2.80 per single journey

Below scale fare authorized under section 13(4)(b), Public Bus Services Ordinance

Journey time

68 minutes

# New Territories Urban Route No. 34B

Route-8.4 km

Tsuen Wan Ferry to Sea Crest Villa: via Tai Ho Road, Castle Peak Road, Lai Shun Road, Hoi On Road, Castle Peak Road and Sea Crest Villa access road.

Sea Crest Villa to Tsuen Wan Ferry: via Sea Crest Villa access road, Castle Peak Road, Sai Lau Kok Road, Tai Ho Road, Sha Tsui Road and Yuen Tun Circuit.

Timetable

From Tsuen Wan Ferry

From Sea Crest Villa

Frequency minutes

5.50 a.m. - 10.45 p.m.

6.20 a.m. - 11.15 p.m.

15/25

**Faretable** 

Non-air-conditioned bus services

\$2.70 per single journey

Air-conditioned bus services

Inward

Outward

Sea Crest Villa

\$3.80 Belvedeve Garden \$3.80 \$2.90 Tsuen Wan Ferry

Journey time

27 minutes

\$3.80 per single journey

### New Territories Urban Route No. 34M

Route-4.9 km

Bayview Garden to Tsuen Wan MTR (Circular): via Castle Peak Road, Sai Lau Kok Road, Tai Ho Road and Castle Peak Road.

Timetable

From Bayview Garden

Frequency minutes

5.45 a.m. - 12.00 midnight

12/20

Faretable

\$2.10 per single journey

Journey time

18 minutes

### New Territories Urban Route No. 35A

Route-10.9 km

On Yam to Sham Shui Po Ferry: via On Yam Bus Terminus, On Chuk Street, Shek Pai Street, Tai Pak Tin Street, Tung Chi Street, Shek Yam Road, Shek Yam Bus Terminus, Shek Yam Road, Tung Chi Street, Lei Muk Road, Wo Yi Hop Road, Cheung Wing Road, Cheung Wing Road Gyratory, Castle Peak Road, Kwai Chung Road, Cheung Sha Wan Road, Tung Chau West Street, Castle Peak Road, Tonkin Street, Cheung Sha Wan Road and Yen Chow Street.

Sham Shui Po Ferry to On Yam: via Yen Chow Street, Cheung Sha Wan Road, Kwai Chung Road, Castle Peak Road, Cheung Wing Road Gyratory, Cheung Wing Road, Wo Yi Hop Road, Lei Muk Road, Tung Chi Street, Tai Pak Tin Street, Shek Pai Street, On Chuk Street and On Yam Bus Terminus.

Timetable

 From On Yam
 From Sham Shui Po Ferry
 Frequency minutes

 6.00 a.m. - 11.38 p.m.
 6.40 a.m. - 12.18 p.m.
 13/25

Faretable

\$3.50 per single journey

Journey time

38 minutes

#### New Territories Urban Route No. 36

#### Route-4.8 km

Lei Muk Shue to Tsuen Wan Ferry: via Lei Shu Road, Wo Yi Hop Road, Cheung Wing Road, Cheung Wing Road Gyratory, Kwok Shui Road, Texaco Road, Sha Tsui Road and Yuen Tun Circuit.

Tsuen Wan Ferry to Lei Muk Shue: via Tai Ho Road, Sha Tsui Road, Texaco Road, Tsuen Fu Street, Tsuen Wah Road, Castle Peak Road, Kwok Shui Road, Cheung Wing Road, Wo Yi Hop Road and Ngong Hom Road.

Timetable

From Lei Muk Shue	From Tsuen Wan Ferry	Frequency minutes
	Mondays to Saturdays	
6.00 a.m 12.01 a.m.	6.20 a.m. – 12.22 a.m.	9/20
	Sundays and Public Holidays	
6.00 a.m. – 12.02 a.m.	6.18 a.m. – 12.23 a.m.	9/20

Faretable

\$2.40 per single journey

Journey time

#### New Territories Urban Route No. 36A

### Route-10.1 km

Lei Muk Shue to Sham Shui Po Ferry: via Lei Shu Road, Wo Yi Hop Road, Cheung Wing Road, Cheung Wing Road Gyratory, Kwai Chung Road, Cheung Sha Wan Road, Tung Chau West Street, Castle Peak Road and Yen Chow Street.

Sham Shui Po Ferry to Lei Muk Shue: via Yen Chow Street, Cheung Sha Wan Road, Lai Chi Kok Road, Kwai Chung Road, Cheung Wing Road Gyratory, Castle Peak Road, Cheung Wing Road, Wo Yi Hop Road and Ngong Hom Road.

#### Timetable

From Lei Muk Shue	From Sham Shui Po Ferry	Frequency minutes
	Mondays to Saturdays	
5.50 a.m 11.30 p.m.	6.26 a.m 12.00 midnight	9/20
	Sundays and Public Holidays	
5.50 a.m. – 11.30 p.m.	6.26 a.m 12.00 midnight	13/20

# Faretable

\$3.20 per single journey

Journey time

36 minutes

#### New Territories Urban Route No. 36B

# Route-12.1 km

Lei Muk Shue to Jordan Road Ferry: via Lei Shu Road, Wo Yi Hop Road, Tai Loong Street, Wo Yi Hop Road, Castle Peak Road, Butterfly Valley Road, Cheung Sha Wan Road, Yen Chow Street, Lai Chi Kok Road, Shanghai Street and Jordan Road.

Jordan Road, Ferry to Lei Muk Shue: via Canton Road, Jordan Road, Nathan Road, Lai Chi Kok Road, Boundary Street, Hoi Tan Street, Yen Chow Street, Un Chau Street, Hing Wah Street, Cheung Sha Wan Road, Castle Peak Road, Wo Yi Hop Road and Ngong Hom Road.

#### Timetable

From Lei Muk Shue	From Jordan Road Ferry	Frequency minutes
	Mondays to Saturdays	
5.50 a.m 11.38 p.m.	6.33 a.m. – 12.31 a.m.	8/20
	Sundays and Public Holidays	
5.50 a.m 11.38 p.m.	6.33 a.m. – 12.30 a.m.	8/15

#### Faretable

Inward Outward

\$3.80 per single journey Jordan Road Ferry
\$3.80 Mei Foo
\$3.80 \$3.20 Lei Muk Shue

Journey time

# New Territories Urban Route No. 36M

#### Route-3.6 km

Lei Muk Shue to Kwai Fong MTR Station: via Lei Shu Road, Wo yi Hop Road, Cheung Wing Road, Castle Peak Road, Kwai Chung Road, Kwai Foo Road, Kwai Yan Road and Kwai Yi Road. Kwai Fong MTR Station to Lei Muk Shue: via Kwai Yi Road, Kwai Foo Road, Kwai Chung Road, Castle Peak Road, Cheung Wing Road, Wo Yi Hop Road and Ngaong Hom Road.

Time	etable

From Lei Muk Shue	From Kwai Fong MTR Station	Frequency minutes
	Mondays to Saturdays	
6.00 a.m 12.03 p.m.	6.18 a.m. – 12.21 a.m.	6/9
	Sundays and Public Holidays	
6.00 a.m 12.03 p.m.	6.18 a.m. – 12.21 a.m.	6/12
E-matulia		

Faretable

\$2.40 per single journey

Journey time

15 minutes

# New Territories Urban Route No. 37

#### Route-12.3 km

Kwai Shing (Central) to Tai Kok Tsui: via Kwai Luen Road, Kwai Shing Circuit, Tai Wo Hau Road, Hing Fong Road, Kwai On Road, Kwai Chung Road, Cheung Sha Wan Road, Nathan Road, Mong Kok Road, Sai Yeung Choi Street, Argyle Street, Cherry Street and Road AR1.

Tai Kok Tsui to Kwai Shing (Central): via Road AR1, Pok Man Street, Tai Kok Tsui Road, (new carriageway) Cherry Street, Argyle Street, Reclamation Street, Mong Kok Road, Nathan Road, Lai Chi Kok Road, Wong Chuk Street, Yu Chau Street, Yen Chow Street, Cheung Sha Wan Road, Kwai Chung Road, Kwai Foo Road, Hing Fong Road, Tai Wo Hau Road, Kwai Shing Circuit and Kwai Luen Road.

#### Timetable

From Kwai Shing (Central)	From Tai Kok Tsui Ferry	Frequency minutes
	Mondays to Saturdays	
5.45 a.m. – I 1.54 p.m.	6.25 a.m. – 12.24 a.m.	8/15
	Sundays and Public Holidays	
5.55 a.m. – 11.54 p.m.	6.35 a.m 12.24 a.m.	10/15

Faretable

\$3.20 per single journey

Journey time

### New Territories Urban Route No. 37M

Route-2.0 km

Kwai Hing MTR Station to Kwai Shing (Central) (Circular): via Kwai Hing MTR Station access Road, Kwai Hing Road, Hing Fong Road, Tai Wo Hau Road, Kwai Shing Circuit and Kwai Luen Road, Kwai Shing Circuit, Tai Wo Hau Road, Hing Fong Road and Kwai Hing MTR access road.

Timetable

From Kwai Hing MTR Station

Frequency minutes

Automand.

6.00 a.m. - 12.14 a.m.

6/12

Faretable

\$2.10 per single journey

Journey time

20 minutes

### New Territories Urban Route No. 38

Route-20 km

Kwai Shing (East) to Lam Tin MTR Station: via Kwai Shing Circuit, Tai Wo Hau Road, Hing Fong Road, Kwai Hing Road, Wo Tong Tsui Street, Kwai Chung Road, Cheung Wing Road Gyratyory, Castle Peak Road, Ching Cheung Road, Lung Cheung Road, service road leading from Po Kong Village Road to Lung Cheung Road eastbound, Lung Cheung Road, Kwun Tong Road and Lei Yue Mun Road.

Lam Tin MTR Station to Kwai Shing (East): via Lei Yue Mun Road, Kwun Tong Road, Lung Cheung Road, Ching Cheung Road, Castle Peak Road, Cheung Wing Road Gyratory, Kwai Chung Road, Kwai Foo Road, Hing Fong Road, Tai Wo Han Road, Kwai Shing Circuit and Kwai Luen Road.

Timetable

From Kwai Shing (East)	From Lam Tin MTR Station	Frequency minutes
	Mondays to Saturdays	
5.45 a.m. – 12.07 a.m.	5.45 a.m. – 12.10 a.m.	8/20
•	Sundays and Public Holidays	
5.45 a.m 12.14 a.m.	5.45 a.m. – 12.27 a.m.	12/35

Faretable

Imuard

2/War a	Out war a
Kwai Shing (East)	Lam Tin MTR Station
\$4.80 Lung Cheung Road (Beacon	\$4.80 Butterfly Valley Interchange
Heights)	\$4.80 \$3.20 Kwai Fong (Hing Fong
\$4.80 \$3.80 Lam Tin MTR Station	Road)
	\$4.80 \$3.20 \$2.40 Kwai Shing (East)

Journey time
50 minutes

# New Territories Urban Route No. 38A

# Route-7.9 km

Riviera Gardens to Mei Foo: via Yi Lok Street, Wing Shun Street, Ma Tau Pa Road, Luen Yan Street, Kwu Hang Road, Kwan Mun Hau Street, Tsuen Wah Street, Castle Peak Road, Kwai Chung Road, Cheung Sha Wan Road and Lai Chi Kok Road.

Mei Foo to Riviera Gardens: via Lai Chi Kok Road, Kwai Chung Road, Castle Peak Road, Tsuen Wah Street, Kwan Mun Hau Street, Kwu Hang Road, Luen Yan Street, Ma Tau Pa Road, Wing Shun Street and Yi Lok Street.

#### Timetable

From Riviera Gardens	From Mei Foo	Frequency minutes
	Mondays to Saturdays	
5.45 a.m 11.42 p.m.	6.15 a.m. – 12.16 a.m.	12/24
	Sundays and Public Holidays	
5,45 a.m. – 11.45 p.m.	6.15 a.m 12.16 a.m.	15/20
Faretable		
Inand		0

Inward Outward

\$2.70 per single journey

Mei Foo
\$2.70 Kwan Mun Hau Street
\$2.70 \$2.40 Riviera Gardens

Journey time 26 minutes

# New Territories Urban Route No. 38P

### Route-12.2 km

Riviera Gardens to Mong Kok (Sai Yeung Choi Street): via Yi Lok Street, Wing Shun Street, Ma Tau Pa Road, Luen Yan Street, Kwu Hang Road, Kwan Mun Han Street, Tsuen Wah Street, Castle Peak Road, Kwai Chung Road, Cheung Sha Wan Road, Nathan Road, Mong Kok Road and Sai Yeung Choi Street.

Timetable

From Riviera Gardens Mondays to Saturdays only (No service on Sundays and Public Holidays)

> 7.45 a.m. 8.05 a.m.

Faretable

\$3.80 per single journey

Journey time

45 minutes

#### New Territories Special Route No. 38S

# Route-6.5 km

Kwai Fong MTR Station to Tsuen Wan Chinese Cemetrery (Circular): via Kwai Yi Road, Kwai Foo Road, Hing Fong Road, roundabout, Tsuen Wan Road, Texaco Road Roundabout, Texaco Road, Wing Shun Street, Kwai Hei Street, Wing Kei Road and Kwai Fuk Road.

Timetable

# From Kwai Fong MTR Station

Operated on the occasion of Ching Ming and Chung Yeung Festivals Only minutes

8.00 a.m. - 6.00 p.m. 3/7

Faretable

\$3.30 per single journey

Below scale fare authorized under section 13(4)(b), Public Bus Services Ordinance

Journey time

25 minutes

### New Territories Urban Route No. 39A

Route-6.2 km

Tsuen Wan Ferry to Allway Gardens (Circular): via Tai Ho Road, Castle Peak Road, Tsuen King Circuit, On Yin Street, Tsuen King Circuit, Castle Peak Road, Sai Lau Kok Road and Tai Ho Road.

Timetable

 From Tsuen Wan Ferry
 Frequency minutes

 5.50 a.m. - 12.12 a.m.
 13/25

Faretable

\$2.40 per single journey

Journey time 30 minutes

# New Territories Urban Route No. 39M

Route-2.4 km

Allway Gardens to Tsuen Wan MTR Station: via Tsuen King Circuit, Castle Peak Road, Tai Ho Road and Sai Lau Kok Road.

Tsuen Wan MTR Staion to Allway Gardens: via Sai Lau Kok Road, Castle Peak Road, Tsuen King Circuit, On Yin Street and Tsuen King Circuit.

Timetable

From Allway Gardens From Tsuen Wan MTR Station Frequency minutes

5.45 a.m. - 12.30 a.m. 6.00 a.m. - 12.45 a.m. 6/12

Faretable

\$2.10 per single journey

Journey time 10 minutes

# New Territories Urban Route No. 39R

# Route-2.3 km

Tsuen Wan MTR Station to Tsuen Wan Plaza (Circular): via Sai Lau Kok Road, Tai Ho Road, Sha Tsui Road, Yuen Tun Circuit, Bus Terminus outside Tsuen Wan Town Hall, Tai Ho Road, Castle Peak Road and Sai Lau Kok Road.

# Timetable

#### From Tsune Wan MTR Station

(Saturdays, Sundays and Public Holidays Only)	Frequency minutes
12.00 noon - 8.00 p.m.	20

#### Faretable

\$2.20 per single journey

\*Official coupons will be accepted in lieu of cash fare

Journey time

15 minutes

#### New Territories Urban Route No. 40

# Route-21.2 km

Tsuen Wan Ferry to Kwun Tong Ferry: via Tai Ho Road, Castle Peak Road, Kwai Chung Road, Cheung Sha Wan Road, Tung Chau West Street, Castle Peak Road, Tai Po Road, Pak Tin Street, Woh Chai Street, Tai Hang Tung Road, Boundary Street, Prince Edward Road West, Prince Edward Road East, Kwun Tong Road, Hoi Yuen Road and Kwun Tong Ferry Concourse access road.

Kwun Tong Ferry to Tsuen Wan Ferry: via Wai Yip Street, King Yip Street, \*(Cha Kwo Ling Road, Lei Yun Mun Road), Kwun Tong Road, Prince Edward Road East, Prince Edward Road West, Embankment Road, Boundary Street, Tai Hang Tung Road, Woh Chai Street, Nam Cheong Street, Un Chau Street, Hing Wah Street, Cheung Sha Wan Road, Kwai Chung Road, Castle Peak Road and Tai Ho Road.

\*Journeys may be diverted to operate via Shing Yip Street and Hoi Yuen Road during the following periods depending on traffic condition; (i) between 7.00 a.m. and 9.30 a.m. (ii) after 6.00 p.m. and (iii) the whole day on Sundays and Public Holidays.

#### Timetable

From Tsuen Wan Ferry From Kwun Tong Ferry Frequency minutes

5.46 a.m. - 12.10 a.m.

Inward

5.46 a.m. - 12.10 a.m.

10/20

Outward

#### Faretable

Tsuen Wan Ferry Kwun Tong Ferry
\$4.80 Mei Foo \$4.80 Mei Foo
\$4.80 \$3.80 Tsuen Wan Ferry \$4.80 \$3.80 Kwun Tong Ferry

Journey time

# New Territories Urban Route No. 40X

Route---20.4 km

Lee On to Kwai Hing MTR Station: via Lee On Estate access road, Kam Ying Road, Ma On Shan Road, Sai Sha Road, Hang Hong Street, Ma On Shan Road, slip road, Sai Sha Road, Hang Tak Street, A Kung Kok Street, Shek Mun Interchange, Tai Chung Kiu Road, Fo Tan Road, Yuen Wo Road, Sha Tin Rural Committee Road, Tai Po Road, Shing Mun Tunnel Road, Shing Mun Tunnel, Wo Yi Hop Interchange, Wo Yi Hop Road, Cheung Wing Road, Cheung Wing Road Gyratory, Kwai Chung Road, Kwai On Road, Hing Fong Road and Kwai Hing MTR Station Bus Terminus.

Kwai Hing MTR Staion to Lee On: via Kwai Hing MTR Station Bus Terminus, Kwai Hing Road, Wo Tong Tsui Street, Kwai Chung Road, Cheung Wing Road Gyratory, Cheung Wing Road, Wo Yi Hop Road, Wo Yi Hop Interchange, Shing Mun Tunnel, Shing Mun Tunnel Road, Tai Po Road, Sha Tin Rural Committee Road, Yuen Wo Road, Fo Tan Road, Tai Chung Kiu Road, Shek Mun Interchange, A Kung Kok Street, Hang Shun Street, slip road, Ma On Shan Road, Hang Hong Street, Sai Sha Road, Ma On Shan Road, Kam Ying Road and Lee On Estate access road.

Timetable

From Lee On

From Kwai Hing MTR Station

Frequency minutes

5.30 a.m. - 11.10 p.m.

6.30 a.m. - 12.10 a.m.

9/20

Faretable

\$5.40 per single journey
(After Shing Mun Tunnels Bus Interchange to Kwai Hing MTR Station — \$3.20
After Shing Mun Tunnels to Lee On — \$3.80
Boardings at Shing Mun Tunnels Bus Interchange to Lee On — \$0.60
No charge for boardings at Shing Mun Tunnels Bus Interchange to Kwai Hing MTR Station)

Journey time 60 minutes

### New Territories Urban Route No. 41

# Route-22 km

Cheung Ching to Kowloon City Ferry: via Ching Hong Road, Mayfair Gardens, Roundabout, Ching Hong Road, Chung Mei Road, Tsing Yi Heung Sze Wui Road, Fung Shue Wo Road, Cheung On Bus Terminus, Tam Kon Shan Road, Tam Kon Shan Interchange, Tsing Tsuen Road, Tsing Tsuen Bridge, Tsuen Tsing Interchange, Fung Shue Wo Road, Tam Kon Shan Interchange, Tsing King Road, Tsuen Wan Road, Kwai Chung Road, Cheung Sha Wan Road, Nathan Road, Mong Kok Road, Sai Yee Street, Argyle Street, Waterloo Road, Pui Ching Road, Fat Kwong Street, Chung Hau Street, Fat Kwong Street, Ma Tau Wai Road, To Kwa Wan Road and San Ma Tau Street.

Kowloon City Ferry to Cheung Ching: via San Ma Tau Street, To Kwa Wan Road, Ma Tau Wai Road, Wuhu Street, Taku Street, Bulkeley Street, Ming On Street, Baker Street, Gillies Avenue, Wuhu Street, Ma Tau Wai Road, Fat Kwong Street, Chung Hau Street, Fat Kwong Street, Chung Hau Street, Fat Kwong Street, Pui Ching Road, Waterloo Road, Argyle Street, Nathan Road, Cheung Sha Wan Road, Lai Chi Kok Road, Kwai Chung Road, Tsuen Wan Road, Tsuen Tsing Interchange, Tsing Tsuen Road, Tsuen Bridge, Tam Kon Shan Interchange, Tsing King Road, Cheung On Bus Terminus, Tam Kon Shan Road, Tam Kon Shan Interchange, Fung Shue Wo Road, Fung Shue Wo Road, Fung Shue Wo Road, Chung Mei Road, Ching Hong Road, Mayfair Gardens, Roundabout and Ching Hong Road.

Timetable

From Cheung Ching

From Kowloon City Ferry

Frequency minutes

5.50 a.m. - 12.04 a.m.

5.50 a.m. - 12.04 a.m.

18/25

Faretable

Inward

Outward

Cheung Ching \$4.80 Mei Foo Kowloon City Ferry \$3.80 Mei Foo

\$4.80 \$3.80 Kowloon City Ferry \$3.80 \$3.20 After Tsing Tsuen Bridge \$3.80 \$3.20 \$2.70 Cheung Ching

Journey time

80 minutes

# New Territories Urban Route No. 41A

# Route-16.4 km

Cheung On to Tsim Sha Tsui East: via Tam Kon Shan Road, Tam Kon Shan Interchange, Fung Shue Wo Road, Tsing Yip Street, Tsing Luk Street, Tsing King Road, Fung Shue Wo Roundabout, Fung Shue Wo Road, Tsing Yi Ferry Bus Terminus, Fung Shue Wo Road, Tsing Yi Heung Sze Wui Road, Kwai Tsing Road, Tsing Yi Bridge, Kwai Tsing Road, Tsuen Wan Road, Kwai Chung Road, Cheung Sha Wan Road, Nathan Road, Salisbury Road, Chatham Road South, Cheong Wan Road, Hong Tai Path, Hong Wing Path and Hong Tat Path,

Tsim Sha Tsui East to Cheung On: via Science Museum Road, Cheong Wan Road, Chatham Road South, Sailshury Road, Nathan Road, Cheung Sha Wan Road, Lai Chi Kok Road, Kwai Chung Road, Tsuen Wan Road, Kwai Tsing Road, Tsing Yi Bridge, Kwai Tsing Road, Tsing Yi Heung Sze Wui Road, Fung Shue Wo Roundabout, Fung Shue Wo Road, Tam Kon Shan Interchange and Tsing King Road.

Timetable

From Cheung On

From Tsim Sha Tsui East

Frequency minutes

5.45 a.m. - 10.55 p.m.

6.25 a.m. - 11.35 a.m.

8/30

Faretable

Non air-conditioned bus services

Inward

Outward

Cheung On \$4.30 Mei Foo Tsim Sha Tsui East

\$4.30 Nathan Road After Argyle Street

\$4.30 \$3.80 Tsim Sha Tsui East

\$4.30 \$3.80 Mei Foo \$4.30 \$3.80 \$3.20 \$4.30 \$3.80 \$3.20 Tsing Yi Bridge \$2.70 Cheung On

Air-conditioned bus services

Inward

Outward

Cheung On \$6.00 Mei Foo

Tsim Sha Tsui East

\$6.00 \$4.80 Tsim Sha Tsui East

\$6.00 Nathan Road After Argyle Street \$6.00 \$4.80 Mei Foo \$6.00 \$4.80 \$4.20 Tsing Yi Bridge \$6.00 \$4.80 \$4.20 \$3.20 Cheung C \$3.20 Cheung On

Below scale fare authorized under section 13(4)(b), Public Bus Services Ordinance

Journey time 70 minutes

### New Territories Urban Route No. 41M

#### Route-5.4 km

Tsing Yi Estate to Tsuen Wan MTR Station: via Tsing Luk Street, Tsing Yip Street, Fung Shue Wo Road, Tam Kon Shan Interchange, Tsing King Road, Cheung On Bus Terminus, Tam Kon Shan Road, Tam Kon Shan Interchange, Tsing Tsuen Road, Tsuen Tsing Interchange Texaco Road, Yeung Uk Road, Tai Ho Road and Sai Lau Kok Road.

Tsuen Wan MTR Station to Tsing Yi Estate: via Sai Lau Kok Road, Tai Ho Road, Yeung Uk Road, Texaco Road, Tsuen Tsing Interchange, Tsing Tsuen Road, Tam Kon Shan Interchange, Tsing King Road, Cheung On Bus Terminus, Tam Kon Shan Road, Tam Kon Shan Interchange, Fung Shue Wo Road, Tsing Yip Street and Tsing Luk Street.

Tsing Yi Ferry Pier to Tsuen Wan MTR Station (Special Service): via Fung Shue Wo Road, Fung Shue Wo Roundabout, Fung Shue Wo Road, Tam Kon Shan Interchange, Tsing King Road, Cheung On Bus Terminus, Tam Kon Shan Road, Tam Kon Shan Interchange, Tsing Tsuen Road, Tsuen Tsing Interchange, Texaco Road, Yeung Uk Road, Tai Ho Road and Sai Lau Kok Road.

Tsuen Wan MTR Station to Tsing Yi Ferry Pier (Special Service): via Sai Lau Kok Road, Tai Ho Road, Yeung Uk Road, Texaco Road, Tsuen Tsing Interchange, Tsing Tsuen Road, Tam Kon Shan Interchange, Tsing King Road, Cheung On Bus Terminus, Tam Kon Shan Road, Tam Kon Shan Interchange and Fung Shue Wo Road.

### Timetable

From Tsing Yi Estate

From Tsuen Wan MTR Station

Frequency minutes

5.45 a.m. - 11.45 p.m

6.15 a.m. - 12.15 a.m

5/12

- \*Special journeys numbered as Route No. 41P are operated from Tsing Yi Ferry to Tsuen Wan MTR Station form 7.00 a.m. to 9.00 a.m. by air-conditioned double-deck buses at a frequency of 20 minutes.
- \*Special journeys numbered as Route No. 41P are operated from Tsuen Wan MTR Station to Tsing Yi Ferry Bbetween 7.30 a.m. and 8.30 a.m. by air-conditioned double-deck buses and from 5.40 p.m. to 7.00 p.m. at a frequency of 20 minutes.

### Faretable

Non air-conditioned bus services \$2.70 per single journey

Air-conditioned bus services \$3.80 per single journey

Journey time

22 minutes

#### New Territories Urban Route No. 42

# Route-18.3 km

Cheung Ching to Shun Lee: via Ching Hong Road, Tsing Yi Road, Tsing Yi Bridge, Kwai Tsing Road, Hing Fong Road, Kwai Fuk Road, flyover, Lai King Hill Road, Princess Margaret Hospital Interchange, Kwai Chung Road, Lai Chi Kok Road, Boundary Street, Prince Edward Road West, Prince Edward Road East, Clear Water Bay Road, New Clear Water Bay Road, Shun Ching Street, Shun King Street and Lee On Road.

Shun Lee to Cheung Ching: via Lee On Road, New Clear Water Bay Road, Clear Water Bay Road, Prince Edward Road East, Prince Edward Road West, Portland Street, Yu Chau Street, Yen Chow Street, Cheung Sha Wan Road, Kwai Chung Road, Princess Margaret Hospital Interchange, Lai King Hill Road, flyover, Kwai Fuk Road, Hing Fong Road, Kwai Tsing Road, Tsing Yi Bridge, Tsing Yi Road and Ching Hong Road.

Timetable

From Shun Lee From Cheung Ching Frequency minutes

5.40 a.m. - 12.10 a.m 5.45 a.m. - 12.10 a.m 11/20

Faretable

 Inward
 Outward

 Cheung Ching
 Shun Lee

 \$4.50
 Mei Foo

 \$4.50
 Mei Foo

\$4.50 \$3.80 Ping Shek Home for Aged \$4.50 \$3.20 After Tsing Yi Bridge \$4.50 \$3.80 \$2.70 Shun Lee \$4.50 \$3.20 \$2.70 Cheung Ching

Below scale fare authorized under section 13(4)(b), Public Bus Services Ordinance

Journey time

62 minutes

### New Territories Urban Route No. 42A

#### Route-14.6 km

Cheung Hang to Jordan Road Ferry: via Liu To Road, Tsing Yi Road West, Ching Hong Road, Tsing Yi Road, Tsing Yi Bridge, Kwai Tsing Road, Tsuen Wan Road, Kwai Chung Road, Cheung Sha Wan Road, Nathan Road and Jordan Road.

\*Short workings are operated from Cheung Hang to cheung Sha Wan Post Office between 7.00 a.m. to 8.52 a.m. at a frequency of 14 minutes daily except Sundays are Public Holidays.

Jordan Road Ferry to Cheung Hang: via Jordan Road, Nathan road, Cheung Sha Wan Road, Lai Chi Kok Road, Kwai Chung Road, Tsuen Wan Road, Kwai Tsing Road, Tsing Yi Bridge, Tsing Yi Road, Ching Hong Road, Tsing Yi Road West and Liu To Road.

\*Short workings are operated from Tai Kok Tsui to Cheung Hang between 5.15 p.m. to 8.00 p.m. at a frequency of 15 minutes everyday except Sundays and Public Holidays.

Timetable

From Cheung Hang From Jordan Road Ferry Frequency minutes

5.45 a.m. – 11.15 p.m 6.40 a.m. – 12.15 a.m 7/15

Jordan Road Ferry

Faretable

Inward Outward

\$3.80 Mei Foo \$3.80 \$3.20 After Tsing Yi Bridge

\$3.80 \$3.20 \$2.70 Cheung Hang

Journey time 55 minutes

\$3.80 per single journey

### New Territories Urban Route No. 42C

### Route-26.1 km

Cheung Hang to Lam Tin MTR Station: via Liu To Road, Tsing Yi Road West, Ching Hong Road, Chung Mei Road, Tsing Yi Heung Sze Wui Road, Fung Shue Wo Road, Tam Kon Shan Interchange, Cheung On Bus Terminus, Tam Kon Shan Road, Tam Kon Shan Interchange, Tsing Tsuen Road, Tsuen Tsing Interchange, Texaco Road, Tsuen Fu Street, Kwau Hun Hou Street, Castle Peak Road, Cheung Wing Road Gyratory, Castle Peak Road, Ching Cheung Road, Lung Cheung Road, Po Kong Village Road, Choi Hung Road, Choi Hung access road, Prince Edward Road East, Kwun Tong Road and Lei Yue Mun Road.

Lam Tin MTR Station to Cheung Hang: via Lei Yue Mun Road, Kwun Tong Road, Lung Cheung Road, Ching Cheung Road, Castle Peak Road, Texaco Road, Tsuen Tsing Interchange, Tsing Tsuen Road, Tam Kon Shan Interchange, Cheung On Bus Terminus, Tam Kon Shan Road, Tam Kon Shan Interchange, Fung Shue Wo Road, Tsing Yi Heung Sze Wui Road, Chung Mei Road, Ching Hong Road, Tsing Yi Road West and Liu To Road.

Timetable From Cheung Hang	From Lam Tin MTR Station	Frequency minutes
	Mondays to Saturdays	
5.45 a.m 11.59 p.m.	6.00 a.m 12.08 a.m.	11/25
	Sundays and Public Holidays	
6.00 a.m 11.59 p.m.	6.00 a.m 12.08 a.m.	11/25
Faretable		
Inward	Outward	

Cheung Hang

\$5.40 Tsuen Wan

\$5.40 Lung Cheung Road (Beacon Heights)

\$5.40 \$4.80 \$3.80 Lam Tin MTR Station

Lam Tin MTR Station

Lam Tin MTR Station

\$5.40 Butterfly Valley Interchange

\$5.40 \$3.80 After Tsing Tsuen Bridge

\$5.40 \$3.80 \$2.70 Cheung Hang

Journey time 68 minutes

### New Territories Urban Route No. 42M

# Route-13.0 km

Tsing Yan to Tsuen Wan MTR Station (Circular): via Liu To Road, Tsing Yi Road West, Fung Shue Wo Road, Tam Kon Shan Interchange, Cheung On Bus Terminus, Tam Kon Shan Road, Tam Kon Shan Interchange, Tsing Tsuen Road, Tsing Tsuen Bridge, Tsing Tsuen Road, Tsing Interchange, Texaco Road, Yeung Uk Road, Tai Ho Road, Castle Peak Road, Sai Lau Kok Road, Tai Ho Road, Yeung Uk Road, Texaco Road, Tsuen Tsing Interchange, Tsing Tsuen Road, Tsing Tsuen Bridge, Tsing Tsuen Road, Tam Kon Shan Interchange, Cheung On Bus Teminus, Tam Kon Shan Road, Tam Kon Shan Interchange, Fung Shue Wo Road, Tsing Yi Road West and Liu To Road.

#### Timetable

 From Tsing Yan
 Frequency minutes

 5.45 a.m. - 11,50 p.m.
 9/20

Non air-conditioned bus services

\$2.70 per single journey

Air-conditioned bus services

Inward

Outward

\$3.80 per single journey

Tsuen Wan MTR Station \$3.80 After Tsing Yi Bridge \$3.80 \$3.20 Tsing Yan

Journey time

53 minutes

### New Territories Urban Route No. 43

### Route-8.6 km

Cheung Hong to Tsuen Wan Ferry: via Ching Hong Road, Tsing Yi Road, Tsing Yi Bridge, Kwai Tsing Road, Hing Fong Road, Kwai Hing MTR Station access road, Kwai Hing Road, Wo Tong Tsui Street, Tai Wo Hau Road, Texaco Road, Sha Tsui Road and Tai Ho Road,

Tsuen Wan Ferry to Cheung Hong: via Tai Ho Road, Sha Tsui Road, Texaco Road, Tai Wo Hau Road, Wo Tong Tsui Street, Kwai Hing Road, Hing Fong Road, Kwai Tsing Road, Tsing Yi Bridge, Tsing Yi Road and Ching Hong Road.

#### Timetable

From Cheung Hong

From Tsuen Wan Ferry

Frequency minutes

5.40 a.m. - 11.55 p.m.

6.20 a.m. - 12.05 a.m.

5/10

Faretable

\$2.70 per single journey

Journey time

38 minutes

### New Territories Urban Route No. 43A

### Route-17.8 km

Tsing Yan to Shek Lei (Circular): vai Liu To Road, Tsing Yi Road, West, Ching Hong Road, Tsing Yi Road, Kwai Tsing Road, Tsing Yi Bridge, Hing Fong Road, Kwai Hing MTR Station access road, Kwai Hing Road, Wo Tong Tsui Street, Kwai Chung Road, Cheung Wing Road, Castle Peak Road, Shek Pai Street, Wai Kek Street, Tai Loong Street, Wo Yi Hop Road, Cheung Wing Road, Kwai Chung Road, Kwai Foo Road, Hing Fong Road, Kwai Tsing Road, Tsing Yi Bridge, Tsing Yi Road, Ching Hong Road, Tsing Yi Road West and Liu To Road.

- \* Short-workings are operated from Tsing Yan to Wai Kek Street between 6.40 a.m. and 8.10 a.m. at a frequency of 8/9/12 minutes daily except Sundays and Public Holidays.
- \*\*Two special trips are operated from Shek Lei to Tsing Yan at 6.00 a.m. and 6.15 a.m. daily.

#### Timetable

From Tsing Yan

Frequency minutes

Mondays to Saturdays

6.00 a.m. - 11.28 p.m.

8/15

From Tsing Yan

Frequency minutes

Sundays and Public Holidays

6.00 a.m. - 11.53 p.m.

8/15

Faretable

\$2.70 per single journey

Journey time

65 minutes

### New Territories Urban Route No. 43B

Route-8.5 km

Cheung Ching to Tsuen Wan Ferry: via Ching Hong Road, Chung Mei Road, Tsing Yi Heung Sze Wui Road, Fung Shue Wo Roundabout, Fung Shue Wo Road, Tsing Yi Ferry Bus Terminus, Fung Shue Wo Road, Fung Shue Wo Roundabout, Cheung On Bus Terminus, Tam Kon Shan Road, roundabut, Tsing Tsuen Bridge, Texaco Road, Sha Tsui Road and Tai Ho Road.

Tsuen Wan Ferry to Cheung Ching: via Tai Ho Road, Sha Tsui Road, Kwu Hang Road, Luen Yan Street, Yeung Uk Road, Texaco Road, Tsuen Tsing Interchange, Tsing Tsuen Road, Tsing Tsuen Bridge, Tsing Tsuen Road, Tam Kon Shan Interchange, Tsing King Road, Cheung On Bus Terminus, Tam Kon Shan Road, Tam Kon Shan Interchange, Fung Shue Wo Road, Fung Shue Wo Roundabout, Fung Shue Wo Road, Tsing Yi Ferry Pier, Fung Shue Wo Road, Fung Shue Wo Roundabout, Tsing Yi Heung Sze Wui Road, Chung Mei Road and Ching Hong Road.

Timetable

From Cheung Ching

From Tsuen Wan Ferry

Frequency minutes

5.45 a.m. - 11.47 p.m.

6.15 a.m. - 11.57 a.m.

7/12

Faretable

\$2.70 per single journey

Journey time

36 minutes

### New Territories Urban Route No. 43C

Route-12.6 km

Cheung Hong to Tai Kok Tsui: via Ching Hong Road, Tsing Yi Road, Kwai Tsing Road, Tsing Yi Bridge, Tsuen Wan Road, Kwai Chung Road, Cheung Sha Wan Road, Yen Chow Street, Lai Chi Kok Road, Shanghai Street, Argyle Street, Cherry Street, Cherry Street Underpress and Roundabout.

Tal Kok Tsui to Cheung Hong: via Roundabout, Cherry Street Underpress, Tai Kok Tsui Road, unnamed road, Cherry Street, Argyle Street, Reclamation Street, Mong Kok Road, Nathan Road, Lai Chi Kok Road, Wong Chuk Street, Yu Chau Street, Yen Chow Street, Cheung Sha Wan Road, Lai Chi Kok Road, Kwai Chung Road, Tsuen Wan Road, Kwai Tsing Road, Tsing Yi Bridge, Tsing Yi Road and Ching Hong Road.

Timetable

From Cheung Hong

From Tai Kok Tsui Ferry

Frequency minutes

Mondays to Saturdays

5.40 a.m. - 11.45 p.m.

6.20 a.m. - 12.05 a.m.

6/15

From Cheung Hong From Tai Kok Tsui Ferry Frequency minutes

Sundays and Public Holidays

5.50 a.m. - 11.45 p.m. 6.27 a.m. - 12.05 a.m.6/15

Faretable

Inward Outward

\$3.80 per single journey Tai Kok Tsui \$3.80 Mei Foo \$3.80 \$3.20 After Tsing Yi Bridge \$3.80 \$3.20 \$2.70 Cheung Hong

Journey time 45 minutes

## New Territories Urban Route No. 43M

# Route-8.2 km

Kwai Fong MTR Station to Cheung Ching (Circular): via Kwai Yi Road, Kwai Foo Road, Hing Fong Road, Kwai Tsing Road, Tsing Yi Bridge, Tsing Yi Heung Sze Wui Road, Chung Mei Road, Ching Hong Road, Tsing Yi Road, Tsing Yi Bridge, Kwai Tsing Road, Hing Fong Road, Kwai Fuk Road and Kwai Fong MTR Station access road.

### Timetable

From Kwai Fong MTR Station Frequency minutes 5.45 a.m. - 12.40 a.m. 4/10

### Faretable

Non air-conditioned bus services

\$2.40 per single journey

(Kwai Fong MTR Station to Cheung Ching - \$2.40)

(Cheung Ching to Kwai Fong MTR Station - \$2.40)

Air-conditioned bus services

\$3.20 per single journey

(Kwai Fong MTR Station to Cheung Ching — \$3.20)

(Cheung Ching to Kwai Fong MTR Station — \$3.20)

Journey time

32 minutes

# New Territories Urban Route No. 43S

### Route-9.5 km

Tsuen Wan MTR Station to Mayfair Gardens: via Sai Lau Kok Road, Castle Peak Road, Tai Chung Road, Sha Tsui Road, Texaco Road, Tsuen Tsing Interchange, Tsing Tsuen Road, Tam Kon Shan Interchange, Tsing King Road, Cheung On Bus Terminus, Tam Kon Shan Road, Tam Kon Shan Interchange, Fung Shue Wo Road, Fung Shue Wo Roundabout, Tsing Yi Heung Sze Wui Road, Chung Mei Road, Ching Hong Road and Ching Hong Roundabut.

Timetable

From Tsuen Wan MTR Station

Frequency minutes

Lunar New Year Day Only 12.20 a.m. - 2.30 p.m.

6/7

Faretable
\$5.80 per single journey
Journey time
35 minutes

#### New Territories Urban Route No. 43X

Route-18.1 km

Yiu On to Tsuen Wan Ferry: via Yiu On Estate access road, Hang Hong Street, Ma On Shan Road, slip road, Sai Sha Road, Hang Tak Street, Hang Shun Street, Chevalier Garden Bus Terminus, Hang Shun Street, A Kung Kok Street, Shek Mun Interchange, Tai Chung Kiu Road, Sha Tin Rural Committee Road, Tai Po Road, Shing Mun Tunnel Road, Shing Mun Tunnels, Cheung Pei Shan Road, Tsuen Kam Interchange, Wai Tsuen Road, Miu Kong Street, Shing Mun Road, Castle Peak Road and Tai Ho Road.

Tsuen Wan Ferry to Yiu On: via Tai Ho Road, Castle Peak Road, Shing Mun Road, Sai Lau Kok Road, Wai Tsuen Road, Shek Wai Kok Road, Yi Pei Chun Road, Sam Tung Uk Road, Shing Mun Tunnels, Shing Mun Tunnel Road, Tai Po Road, Sha Tin Rural Committee Road, Tai Chung Kiu Road, Shek Mun Interchange, A Kung Kok Street, Hang Shun Street, Chevalier Garden Bus Terminus, Hang Shun Street, slip road, Ma On Shan Road, Hang Hong Street and Yiu On Estate access road.

Timetable

From Yiu On

From Tsuen Wan Ferry

Frequency minutes

Daily

5,30 a.m. - 11.10 a.m.

6.20 a.m. - 12.05 a.m.

11/20

**Faretable** 

\$5.40 per single journey
(After Shing Mun Tunnels Bus Interchange to Tsuen Wan Ferry — \$3.20
After Shing Mun Tunnels to Yiu On — \$3.80
Chevalier Garden to Yiu On — \$2.70)
Boardings at Shing Mun Tunnels Bus Interchange to Yiu On — \$0.60
No Charge for Boarding at Shing Mun Tunnels Bus Interchange to Tsuen Wan Ferry

Journey time
52 minutes

### New Territories Urban Route No. 44

Route-12.8 km

Tsing Yi Estate to Mong Kok KCR Station: via Tsing Luk Street, Tsing Yip Street, Fung Shue Wo Road, Fung Shue Wo Roundabout, \*(Cheung On Bus Terminus, Tam Kon Shan Road, Tam Kon Shan Interchange,) Tsing Tsuen Bridge, Tsuen Tsing Interchange, Tsuen Wan Road, Kwai Chung Road, Cheung Sha Wan Road, Yen Chow Street, Lai Chi Kok Road, Nathan Road, Mong Kok Road, Sai Yee Street, Argyle Street and Luen Wan Road.

- \*Journey will be re-routed to omit Cheung On Bus Terminus from 7.15 a.m. to 8.30 a.m. on weekdays except Sundays and Public Holidays
- \*\* Special services are operated from Tsing Yi Ferry to Mong Kok KCR Station via Cheung On every 10 minutes between 6.40 a.m. and 9.10 a.m. on weekdays except Sundays and Public Holidays.

Mong Kok KCR Station to Tsing Yi Estate: via Luen Wan Road, Bute Street, Sai Yee Street, Argyle Street, Nathan Road, Lai Chi Kok Road, Wong Chuk Street, Yu Chau Street, Yen Chow Street, Cheung Sha Wan Road, Lai Chi kok Road, Kwai Chung Road, Tsuen Wan Road, Tsing Tsuen Bridge, Tam Kon Shan Interchange, Cheung On Bus Terminus, Tam Kon Shan Road, Tam Kon Shan Interchange, Fung Shue Wo Road, Tsing Yip Street and Tsing Luk Street. \*(Tsing King Road, Fund Shue Wo Road, Fund Shue Wo Road, Fund Shue Wo Road, Fund Shue Wo Roundabout, Tsing Yi Ferry Bus Terminus).

\*\*Special trips numbered as Route No. 44P are operated from Mong Kok KCR Station to Tsing Yi Ferry from 5.04 p.m. to 7.40 p.m. every 12 minutes on weekdays except Sundays and Public Holidays.

Sham Shui Po Ferry to Tsing Yi Estate (Special Service): via Yen Chow Street, Cheung Sha Wan Road, Lai Chi Kok Road, Kwai Chung Road, Tsuen Wan Road, Tsing Tsuen Bridge, Tam Kon Shan Interchange, Cheung On Bus Terminus, Tam Kon Shan Road, Tam Kon Shan Interchange, Fung Shue Wo Road, Tsing Yip Street and Tsing Luk Street.

\*\*Special services from Sham Shui Po Ferry to Tsing Yi Estate will be despatched from Sham Shui Po Ferry from 5.00 p.m. to 8.04 p.m. every 11/12 frequency on weekdays except Sundays and Public Holidays.

### Timetable

From Tsing Yi Estate

From Mong Kok KCR Station

Frequency minutes

Mondays to Saturdays

5,40 a.m. - 11.36 p.m.

6.00 a.m. - 12.28 a.m.

5/10

Faretable

Inward

Outward

\$3.80 per single journey

Mong Kok KCR Station \$3.80 Mei Foo

\$3.80 \$3.20 After Tsing Tsuen Bridge \$3.80 \$3.20 \$2.70 Tsing Yi Estate/

Tsing Yi Ferry Pier

Journey time 47 minutes

### New Territories Urban Route No. 44M.

### Route-5.6 km

Cheung On to Kwai Hing MTR Station: via Tam Kon Shan Road, Tam Kon Shan Interchange, Fung Shue Wo Road, Tsing Yi Heung Sze Wui Road, Kwai Tsing Road, Tsing Yi Bridge and Hing Fong Road.

Cheung On to Kwai Hing MTR Station (Special Service): via Tam Kon Shan Road, Tam Kon Shan Interchange, Tsing Tsuen Road, Tsing Tsuen Bridge, Tsuen Tsing Interchange, Tsuen Wan Road, Kwai Tsing Interchange and Hing Fong Road.

(Special service from Cheung On to Kwai Hing MTR Station will be arranged daily from 6.45 a.m. to 8.51 a.m. every 7 minutes and from 8.51 a.m. to 9.15 a.m. every 8 minutes except Sundays and Public Holidays)

Kwai Hing MTR Station to Cheung On: via Kwai Hing Road, Hing Fong Road, Kwai Tsing Road, Tsing Yi Bridge, Tsing Yi Heung Sze Wui Road, Fung Shue Wo Road, Tam Kon Shan Interchange and Tsing King Road.

Timetable
-----------

From Cheung On	From Kwai Hing MTR Station	Frequency minutes
	Mondays to Saturdays	
5.45 a.m. – 12,10 a.m.	6.15 a.m. – 12.40 a.m.	5/10
	Sundays and Public Holidays	
5.45 a.m. – 12.13 a.m.	6.15 a.m. – 12.39 a.m.	6/12

Faretable

\$2.70 per single journey

Journey time 22 minutes

### New Territories Urban Route No. 44S

Route-14.9 km

Cheung Ching to Mong Kok KCR Station: via Cheung Ching Bus Terminus, Ching Hong Road, Chung Mei Road, Tsing Yi Heung Sze Wui Road, Fung Shue Wo Road, roundabout, Cheung On Bus Terminus, Tam Kon Shan Road, roundabout, Tsing Tsuen Bridge, Texaco Road, roundabout, Tsuen Wan Road, Kwai Chung Road, Cheung Sha Wan Road, Nathan Road, Mong Kok Road, Sai Yeung Choi Street, Argyle Street and Luen Wan Street.

Timetable

From Cheung Ching Departure
Time

5.20 a.m.

Faretable
\$7.10 per single journey
Journey time
42 minutes

### New Territories Urban Route No. 45

#### Route-15.2 km

Lai Yiu to Kowloon City Ferry: via Lai Cho Road, Joint Street, Lai King Hill Road, King Cho Road, Lai King Hill Road, Princess Margaret Hospital Interchange, Kwai Chung Road, Cheung Sha Wan Road, Nathan Road, Mong Kok Road, Sai Yee Street, Argyle Street, Waterloo Road, Pui Ching Road, Fat Kwong Street, Chung Hau Street, Fat Kwong Street, Ma Tau Wai Road, To Kwa Wan Road and San Ma Tau Street.

Kowloon City Ferry to Lai Yiu: via San Ma Tau Street, To Kwa Wan Road, Ma Tau Wai Road, Wuhu Street, Taku Street, Bulkeley Street, Ming On Street, Baker Street, Gillies Avenue, Wuhu Street, Ma Tau Wai Road, Fat Kwong Street, Chung Hau Street, Fat Kwong Street, Pui Ching Road, Waterloo Road, Argyle Street, Nathan Road, Cheung Sha Wan Road, Kwai Chung Road, Princess Margaret Hospital Interchange, Lai King Hill Road, King Cho Road, Lai King Hill Road, Joint Street and Lai Cho Road.

Timetable From Lai Yiu

From Kowloon City Ferry

Frequency minutes

5.50 a.m. - 11.30 p.m.

6.40 a.m. - 11.45 p.m.

17/25

Faretable.

Inward

Outward

\$3.90 per single journey

Kowloon City Ferry \$3.90 Mei Foo \$3.90 \$3.20 Lai Yiu

Below scale fare authorized under section 13(4)(b), Public Bus Services Ordinance

Journey time

60 minutes

### New Territories Urban Route No. 46

Route-11.2 km

Lai Yiu to Jordan Road Ferry: via Lai Cho Road, Joint Street, Lai King Hill Road, King Cho Road, Lai King Hill Road, Lai Wan Road, Mei Lai Road, Cheung Sha Wan Road, Yen Chow Street, Lai Chi Kok Road, Shanghai Street and Jordan Road.

Jordan Road Ferry to Lai Yiu: via Canton Road, Jordan Road, Nathan Road, Lai Chi Kok Road, Boundary Street, Hai Tan Street, Yen Chow Street, Cheung Sha Wan Road, Mei Lai Road, Lai Wan Road, Lai King Hill Road, King Cho Road, Lai King Hill Road, Joint Street and Lai Cho Road.

Timetable

From Lai Yiu

From Jordan Road Ferry

Frequency minutes

Mondays to Saturdays

6.00 a.m. - 11.20 p.m.

6.40 a.m. ~ 11.58 p.m.

15/25

Sundays and Public Holidays

6.00 a.m. - 11.30 p.m.

6.40 a.m. – 12.03 a.m.

14/25

**Faretable** 

\$3.20 per single journey

Journey time

52 minutes

### New Territories Urban Route No. 46X

# Route-15.7 km

Hin Keng to Mei Foo: via Che Kung Miu Road, Hin Keng Street, Fu Kin Street, Tin Sam Street, Hung Mui Kuk Road, Mei Tin Road, Tai Po Road, Shing Mun Tunnel Road, Shing Mun Tunnel, Wo Yi Hop Interchange, Wo Yi Hop Road, Cheung Wing Road, Cheung Wing Road Gyratory and Kwai Chung Road.

\*Departures between 4.30 p.m. and 7.30 p.m. are re-routed via Kwai Chung Road, Lai King Hill Road, Princess Margaret Hospital Interchange and Kwai Chung Road in lieu of Kwai Chung Road on weekdays.

Mei Foo to Hin Keng: via Kwai Chung Road, Cheung Wing Road Gyratory, Cheung Wing Road. Wo Yi Hop Road, Wo Yi Hop Interchange, Shing Mun Tunnel, Shing Mun Tunnel Road, Tai Po Road, Tai Wai Road, Mei Tin Road, Tai Wai Bus Terminus, Mei Tin Road, Hung Mui Kuk Road Tin Sam Street, Fu Kin Street, Hin Keng Street and Che Kung Miu Road.

- \*Departrues between 6.50 a.m. and 9.00 a.m. are diverted via Kwai Chung Road, Princess Margaret Hospital Interchange, Lai King Hill Road, Kwai Fuk Road, Kwai Fuk Road roundabout, Kwai Fong MTR Station, Kwai Foo Road and Kwai Chung Road in lieu of the section of Kwai Chung Road outside the Container Port on weekdays.
- \*Special trips are operated as Route No. 46P from Hin Keng to Lai King North every 10/20 minutes during 6.50 a.m. to 9.00 a.m., and every 10/15 minutes during 4.00 p.m. to 7.20 p.m.
- \*Special trips are operated as Route No. 46P from Lai King North to Hin Keng every 10/15 minutes during 5.02 p.m. to 8.02 p.m.
- \*Special trips are operated as Route No. 46P from the bus stop at Tin Sam Street to Lai king North every 10 minutes during 8.00 a.m. to 8.40 a.m.

#### Timetable

From Hin Keng	From Mei Foo	Frequency minutes
	Mondays to Saturdays	
5.40 a.m 11.54 p.m.	6.00 a.m 12.16 a.m.	10/15
	Sundays and Public Holidays	
5.40 a.m 11.52 p.m.	6.00 a.m 12.03 a.m.	7/20

Faretable

\$4.80 per single journey (After Shing Mun Tunnels Bus Interchange to Mei Foo - \$3.20 After Shing Mun Tunnels to Hin Keng — \$3.20) No Charge for Boardings at Shing Mun Tunnels Bus Interchange to Mei Foo and Hin Keng

Journey time 47 minutes

#### New Territories Urban Route No. 47X

# Route-17.0 km

Chun Shek to Kwai Shing (East): via Fung Shek Street, Shing Tin Street, Sha Tin Tau Road, Che Kung Miu Road, Tai Chung Kiu Road, Sha Kok Street, Sha Tin Rural Committee Road, Tai Po Road, (Sha Tin Central Bus Terminus, Sha Tin Centre Street, Wang Pok Street, Yuen Wo Road, Sha Tin Rural Committee Road, Tai Po Road)\*, Shing Mun Tunnel Road, Shing Mun Tunnels, Wo Yi Hop Interchange, Wo Yi Hop Road, Cheung Wing Road, Cheung Wing Road Gyratory, Kwai Chung Road, Kwai Foo Road, Hing Fong Road, Tai Wo Hau Road, Kwai Shing Circuit, Kwai Luen Road, Kwai Shing Circuit and Kwai Shing (East) Bus Terminus.

\*Journeys are diverted to omit Sha Tin Central Bus Terminus between 7.00 a.m. and 9.00 a.m. on weekdays.

Kwai Shing (East) to Chun Shek: via Kwai Luen Road, Kwai Shing Circuit, Shing Fuk Street, Kwai Fuk Road, Kwai Fong MTR Station access road, Kwai Yi Road, Kwai Foo Road, Kwai Chung Road, Cheung Wing Road Gyratory, Cheung Wing Road, Wo Yi Hop Road, Wo Yi Hio Interchange, Shing Mun Tunnels, Shing Mun Tunnels Road, Tai Po Road, Sha Tin Rural Committee Road, Tai Po Road, Sha Tin Central Bus Terminus, Sha Tin Centre Street, Wang Pok Street, Yuen Wo Road, Sha Tin Rural Committee Road, Sha Kok Street, Tai Chung Kiu Road, Che Kung Miu Road, Sha Tin Tau Road, Shing Tin Street and Fung Shek Street.

Time	etable		
_		~.	

Timetable From Chun Shek	From Kwai Shing (East)	Frequency minutes
	Mondays to Saturdays	
5,40 a.m 11.50 p.m.	6.00 a.m. – 12.05 a.m.	8/15
	Sundays and Public Holidays	
5.40 a.m 11.40 p.m.	6.00 a.m. ~ 12.05 a.m.	9/15

\$4.80 per single journey

(After Shing Mun Tunnels Bus Interchange to Kwai Shing (East) - \$3.20

After Shing Mun Tunnels to Chun Shek -- \$3.20)

No Charge for Boardings at Shing Mun Tunnels Bus Interchange to Kwai Shing (East) and Chun Shek

Journey time

57 minutes

### New Territories Urban Route No. 48X

Route—15.6 km

Wo Che to Bayview Garden: Via Fung Shun Street, Wo Che Street, Yuen Wo Road, Shan Tin Rural Committee Road, Tai Po Road, Sha Tin Central Bus Terminus, Sha Tin Centre Street, Wang Pok Street, Yuen Wo Road, Sha Tin Rural Committee Road, Tai Po Road, Shing Mun Tunnels Road, Shing Mun Tunnels, Wo Yi Hop Interchange, Wo Yi Hop Road, Cheung Wing Road and Castle Peak Road.

Baylew Garden to Wo Che: via Castle Peak Road, Tai Chung Road, Sha Tsui Road, Tai Ho Road, Castle Peak Road, Cheung Wing Road, Wo Yi Hop Road, Wo Yi Hop Interchange, Shing Mun Tunnels, Shing Mun Tunnels Road, Tai Po Road, Sha Tin Rural Committee Road, Tai Po Road, Sha Tin Central Bus Terminus, Sha Tin Centre Street, Wang Pok Street, Yuen Wo Road, Wo Che Street and Fung Shun Street.

Timetable

From Wo Che	From Bayview Garden	Frequency minutes
5.30 a.m 12.00 midnight	5.40 a.m 12.08 a.m.	8/20

### Faretable

\$4.80 per single journey

(After Shing Mun Tunnels Bus Interchange to Bayiew Garden - \$3.20

After Shing Mun Tunnels to Wo Che — \$3.20)

No Charge for Boardings at Shing Mun Tunnels Bus Interchange to Bayiew Garden to Wo Che

Journey time

46 minutes

### New Territories Urban Route No. 49X

### Route-22.7 km

Kwong Yuen to Tsing Yi Ferry: via Kwong Yuen Estate access road, Siu Lek Road, Sha Tin Wai Road, Ngau Pei Sha Street, Chap Wai Kon Street, Ngan Shing Street, Siu Lek Yuen Road, Tai Chung Kiu Road, Sha Tin Rural Committee Road, Tai Po Road, Sha Tin Central Bus Terminus, Sha Tin Centre Street, Wang Pok Street, Yuen Wo Road, Sha Tin Rural Committee Road, Tai Po Road, Shing Mun Tunnel Road, Shing Mun Tunnels, Cheung Pei Shan Road, Tsuen Kam Interchange, Wai Tsuen Road, Miu Kong Street, Shing Mun Road, Castle Peak Road, Tai Ho Road, Yeung Uk Road, Texaco Road, Tsing Tsuen Interchange, Tsing Tsuen Road, Tam Kon Shan Interchange, Cheung On Bus Terminus, Tam Kon Shan Road, Tam Kon Shan Interchange and Fung Shue Wo Road.

Tsing Yi Ferry to Kwong Yuen: via Fung Shue Wo Road, Tam Kon Shan Interchange, Cheung On Bus Terminus, Tam Kon Shan Road, Tam Kon Shan Interchange, Tsing Tsuen Road, Tsing Tsuen Bridge, Tsuen Tsing Interchange, Texaco Road, Yeung Uk Road, Tai Ho Road, Castle Peak Road, Shing Mun Road, Sai Lau Kok Road, Wai Tsuen Road, Tsuen Kam Interchange, Cheung Pei Shan Road, Shing Mun Tunnels, Shing Mun Tunnel Road, Tai Po Road, Sha Tin Rural Committee Road, Tai Po Road, Sha Tin Central Bus Terminus, Sha Tin Centre Street, Wang Pok Street, Yuen Wo Road, Sha Tin Rural Committee Road, Tai Chung Kiu Road, Siu Lek Yeun Road, Ngan Shing Street, Chap Wai Kon Street, Ngau Pei Sha Street, Sha Tin Wai Road, Siu Lek Yuen Road, and Kwong Yuen Estate access road.

Sha Tin Central to Tsing Yi Ferry (49P): via Shatin Central Bus Terminus, Sha Tin Rural Committee Road, Tai Po Road, Shing Mun Tunnel Road, Shing Mun Tunnels, Cheung Pei Shan Road, Tsuen Kam Interchange, Texaco Road, Tsuen Tsing Interchange, Tsing Tsuen Bridge, Tsing Tsuen Road, Tam Kon Shan Interchange, Cheung On Bus Terminus, Tam Kon Shan Road, Tam Kon Shan Interchange and Fung Shue Wo Road.

#### Timetable

From Kwong Yuen

From Tsing Yi Ferry

Frequency minutes

Mondays to Saturdays

5.30 a.m. - 11.45 p.m.

5.40 a.m. - 12.00 midnight

10/20

\*One additional trip numbered as Route 49P departs from Sha Tin Central at 6.40 p.m.

Sundays and Public Holidays

5.30 a.m. - 11.45 p.m.

5.40 a.m. - 12.00 midnight

10/20

### Faretable

\$5.40 per single journey

After Shing Mun Tunnels Bus Interchange to Tsing Yi Ferry -- \$3.20

After Tsing Yi Bridge to Tsing Yi Ferry - \$2.70

Yeung Uk Road to Kwong Yuen — \$4.80

After Shing Mun Tunnels to Kwong Yuen — \$3.20)

No Charge for Boardings at Shing Mun Tunnels Bus Interchange to Tsing Yi Ferry and Kwong Yuen

Journey time

65 minutes

## New Territories Urban Route No. 51

### Route-18.8 km

Kam Tin to Tsuen Wan Ferry: via Kam Tin Road, Kam Sheung Road, Route Twisk, Tsuen Kam Interchange, Tai Ho Road North and Tai Ho Road.

Tsuen Wan Ferry to Kam Tin: via Tai Ho Road, Tai Ho Road North, Tsuen Kam Interchange. Route Twisk and Kam Tin Road.

Timetable

From Kam Tin

From Tsuen Wan Ferry

Freauency minutes

5.40 a.m. - 10.25 p.m.

6.30 a.m. - 11.20 p.m.

10/20

\*One special trip is operated as Route No. 51P from Kam Tin Road eastbound to Tsuen Wan Ferry at 6.50 a.m., excepts Sundays and Public Holidays.

#### Faretable

Inward

Outward

Kam Tin \$4.80 Chuen Lung \$4.80 \$2.70 Tsuen Wan Ferry

Tsuen Wan Ferry \$4.80 Shek Kong \$4.80 \$2.70 Kam Tin

Journey time 50 minutes

### New Territories Urban Route No. 52M

# Route-25.3 km

Prime View Garden to Kwai Fong MTR Station: via Tseng Choi Street, Castle Peak Road, Tai Lam bus turnaround area, Castle Peak Road, Siu Lam Interchange, Tuen Mun Road, Castle Peak Road, Kwai Chung Road, Kwai Foo Road, Kwai Yan Road and Kwai Yi Road.

Kwai Fong MTR Station to Prime View Garden: via Kwai Yi Road, Kwai Foo Road, Kwai Chung Road, Castle Peak Road, Tuen Mun Road, Siu Lam Interchange, Castle Peak Road, Tai Lam bus turnaround area, Castle Peak Road and Tseng Choi Street.

Timetable

From Prime View Garde

From Kwai Fong MTR Station

Frequency minutes

5.30 a.m. - 11.30 p.m.

6.30 a.m. - 12.30 a.m.

8/20

## Faretable

Inward

Outward

Tseng Choi Street \$5.40 Tsuen Wan (Tsuen King Circuit) \$5.40 \$3.20 Kwai Fong MTR Station Kwai Fong MTR Station \$5.40 Tsuen Wan (Chung On Street) \$4.80 Tai Lam

\$5.40 \$5.40

\$4.80 \$3.20 Sam Shing \$4.80 \$3.20 \$2.70 Tseng Choi \$5.40

Street

Journey time 54 minutes

### New Territories Urban Route No. 52X

### Route-28.4 km

Tuen Mun Town Centre to Sham Shui Po (Yen Chow Street): via Tuen Mun Heung Sze Wui Road, Tuen Hing Road, Castle Peak Road, Sham Tseng Interchange, Tuen Mun Road, Tsuen Wan Road, Kwai Chung Road, Cheung Sha Wan Road, Yen Chow Street, Sham Shui Po Ferry and Yen Chow Street.

Sham Shui Po (Yen Chow Street) to Tuen Mun Town Centre: vai Yen Chow Street, Cheung Sha Wan Road, Lai Chi Kok Road, Kwai Chung Road, Tsuen Wan Road, Tuen Mun Road, Sham Tseng Interchange, Castle Peak Road, Pui To Road and Tuen Mun Heung Sze Wui Road.

m.	- 4	7.	2 .
Tim	eta.	D	l e

From Tuen Mun Town Centre	From Sham Shui Po Ferry	Frequency minutes
5.30 a.m 11.15 p.m.	6.30 a.m. – 12.28 a.m.	13/20

#### Faretable

Inward			Outward						
	Mun Tow Tsing I \$4.80 \$4.80	n Centro Lung Tai Mei Fo	- - 1	Sham : \$6.60 \$6.60 \$6.60 \$6.60 \$6.60	Shui Po Sham ' \$4.30 \$4.30 \$4.30 \$4.30	(Yen Ch Fseng Tsing: \$3.80 \$3.80	Lung Ta Tai La \$3.20	u	hing Tuen Mun Town
									Centre

Journey time 60 minutes

# New Territories Urban Route No. 53

# Route-30.4 km

Yuen Long (East) to Tsuen Wan Ferry: via Long Yat Road, Castle Peak Road, Ping Ha Road, Tin Ha Road, Castle Peak Road, Lam Tei Intercahnge, Castle Peak Road, Tseng Choi Street, Castle Peak Road, Sai Lau Kok Road and Tai Ho Road.

Tsuen Wan Ferry to Yuen Long (East): via Tai Ho Road, Castle Peak Road, Lam Tei Interchange, Castle Peak Road, Tin Ha Road, Ping Ha Road, Castle Peak Road and Long Yat Road.

### Timetable

From Yuen Long (East)	From Tsuen Wan Ferry	Frequency minutes	
5.50 a.m 11.45 p.m.	6.10 a.m 12.15 a.m.	20/30	

# Faretable

		Inwa	ırd				Ou	tward	
Yuen I	Long (Ea	st)		Ts	uen '	Wan Fer	ry		
\$4.80	Fu Tei	•		\$3	.20	Tsing I	ung Tai	1	
\$4.80	\$3.80	Sam Si	hing	\$4	.80	\$2.70	Sam Sh	ing	
\$4.80	\$3.80	\$2.70	Tsing Lung Ta	ա. \$4	.80	\$3.80	\$3.80	Fu Tei	
\$6.00	\$4.80	\$4.80	\$3.20 Tsuen	Wan \$6	.00	\$4.80	\$3.90	\$2.90	Yeun Long
			Ferry						(East)

# Journey time

77 minutes

# New Territories Urban Route No. 54

Route-9.6 km

Yuen Long (West) to Sheung Tsuen (Shek Kong): vai Kik Yeung Road, Castle Peak Road, Long Yat Road, Castle Peak Road and Kam Tin Road.

Sheung Tsuen (Shek Kong) to Yuen Long (West): via Kam Tin Road, Sheung Tsuen Roundabout, Kam Tin Road, Castle Peak Road and Kik Yeung Road.

Timetable

From Yuen Long (West)

From Sheung Tsuen

Frequency minutes

6.00 a.m. - 10.30 p.m.

6.00 a.m. - 11.00 p.m.

15/25

Faretable

\$3.30 per single journey

Journey time

25 minutes

# New Territories Urban Route No. 57M

### Route-25.3 km

Shan King Estate to Lai King (North): via Wong Yin Street, Shek Pai Tau Road, Ming Kum Road, Tsing Wun Road, Wong Chu Road, Tuen Mun Road, Castle Peak Road, Kwai Chung Road and Lai King Hill Road.

Lai King (North) to Shan King Estate: via Lai King Hill Road, Kwai Fuk Road, Kwai Fong MTR Station access road, Kwai Yi Road, Kwai Foo Road, Kwai Chung Road, Castle Peak Road, Tuen Mun Road, Wong Chu Road, Tsing Wun Road, Ming Kum Road, Shek Pai Tau Road and Wong Yin Street.

Timetable

From Shan King Estate

From Lai King (North)

Outward

Frequency inutes

5.40 a.m. - 11.15 p.m.

6.35 a.m. – 12.15 a.m.

7/12

Faretable

Non air-conditioned bus services

Inward	Outward
Shan King Estate	Lai King (North)
\$5.40 Tsuen Wan (Tsuen King Circuit)	\$5.40 Tsuen Wan (Chung On Street)
\$5.40 \$3.20 Lai King (North)	\$5.40 \$4.80 Tuen Mun Technical
• • •	Institute
	\$5.40 \$4.80 \$2.70 Shan King Estate

Air-conditioned bus services

Insured

nwara	Çanının a
Shan King Estate	Lai King (North)
\$7.50 Tsuen Wan (Tsuen King Circuit)	\$7.50 Tuen Mun Technical Institute
\$7.50 \$3.80 Lai King (North)	\$7.50 \$3.20 Shan King Estate
Below scale fare authorized under section 13(4)(	b), Public Bus Services Ordinance

Journey time

52 minutes

### New Territories Urban Route No. 58M

#### Route—25.7 km

Leung King Estate to Kwai Fong MTR Station: via Tin King Road, Ming Kum Road, Tsun Wen Road, Tsing Tin Road, Tuen Muen Road, Castle Peak Road, Kwai Chung Road, Kwai Foo Road, Kwai Yan Road and Kwai Yi Road.

Kwai Fong MTR Station to Leung King Estate: via Kwai Yi Road, Kwai Foo Road, Kwai Chung Road, Castle Peak Road, Tuen Mun Road, Tsing Tin Road, Tsun Wen Road, Ming Kum Road and Tin King Road.

Kin Sang to Kwai Fong MTR Station (Special Trips): via Leung Wan Street, Tsun Wen Road, Tsing Tin Road, Tuen Mun Road, Castle Peak Road, Kwai Chung Road, Kwai Foo Road, Kwai Yan Road and Kwai Yi Road.

#### Timetable

From Leung King Estate

From Kwai Fong MTR Station

Frequency minutes

# Mondays to Saturdays

5.30 a.m. - 11.19 p.m.

6.20 a.m. - 12.18 a.m.

4/12

- \*With Special trips departing from Kin Sang Bus Terminus during the morning peak.
- \*Additional journeys are operated as Route No. 58P from Kwai Fong MTR Station to Leung King Estate every 10 minutes between 5,30 p.m. and 8.30 p.m.

# Sundays and Public Holidays

5.30 a.m. – 11.08 p.m.

6.20 a.m. - 12.10 a.m.

6/10

Outward

#### Faretable

Non air-conditioned bus services

Inwara	Outwara
Leung King Estate	Kwai Fong MTR Station
\$5.40 Tsuen Wan (Tsuen King Circuit)	\$5.40 Tsuen Wan (Chung On Street)
\$5.40 \$3.20 Kwai Fong MTR Station	\$5.40 \$4.80 Tuen Mun Town Centre
	\$5.40 \$4.80 \$2.70 Leung King Estate

### Air-conditioned bus services

Inward

Leung King EstateKwai Fong MTR Station\$7.50Tsuen Wan (Tsuen King Circuit)\$7.50Tuen Mun Town Centre\$7.50\$3.80Kwai Fong MTR Station\$7.50\$3.20Leung King Estate

Below scale fare authorized under section 13(4)(b), Public Bus Services Ordinance

Journey time

52 minutes

### New Territories Express Route No. 58X

#### Route-31.7 km

Leung King Estate to Mong Kok KCR Station: via Tin King Road, Ming Kum Road, Tsuen Wen Road, Tsing Tin Road, Tuen Mun Road, Tuen Fat Road, Tuen Mun Road, Tsuen Wen Road, Kwai Chung Road, Cheung Sha Wan Road, Nathan Road, Mong Kok Road, Sai Yee Street, Argyle Street and Luen Wan Street.

Mong Kok KCR Station to Leung King Estate: via Luen Wan Street, Bute Street, Sai Yee Street, Argyle Street, Nathan Road, Cheung Sha Wan Road, Lai Chi Kok Road, Kwai Chung Road, Tsuen Wan Road, Tuen Mun Road, Tuen Hi Road, Tuen Mun Road, Tsuen Wen Road, Ming Kum Road and Tin King Road.

Timetable

From Leung King Estate
From Mong Kok KCR Station
Frequency minutes

Mondays to Saturdays

5.30 a.m. - 11.30 p.m.
6.30 a.m. - 12.38 a.m.
6/15

Sundays and Public Holidays

5.30 a.m. – 11.20 p.m. 6.30 a.m. – 12.30 a.m. 8/20

Faretable

Non air-conditioned bus services

Inward Outward

Leung King Estate Mong Kok KCR Station

\$7.40 Mei Foo \$7.40 Tuen Mun Town Centre/

\$7.40 \$3.20 Mong Kok KCR Station

Tuen Mun Technical Institute

\$7.40 \$2.70 Leung King Estate

Air-conditioned bus services

Inward Outward

Leung King Estate Mong Kok KCR Station
\$11.00 Mei Foo \$11.00 Tuen Mun Town Centre/
\$11.00 \$4.80 Mong Kok KCR Station
Tuen Mun Technical Institute
\$11.00 \$3.20 Leung King Estate

Below scale fare authorized under section 13(4)(b), Public Bus Services Ordinance

Journey time 60 minutes

### New Territories Urban Route No. 59A

### Route-31.7 km

Tuen Mun Pler Head to Sham Shui Po (Yen Chow Street): via Wu Chui Road, Lung Mun Road, (Wong Chu Road, Hoi Wong Road, Hoi Chu Road, Tuen Mun Heung Sze Wui Road, Tuen Hing Road, Tuen Mun Road)\*, Castle Peak Road, Kwai Chung Road, Cheung Sha Wan Road, Yen Chow Street, Sham Shui Po Ferry and Yen Chow Street.

\*Journeys are diverted via Wong Chu Road and Tuen Mun Road from 5.45 a.m. to 9.32 a.m. and from 3.20 p.m. to 6.44 p.m. on weekdays

Sham Shui Po (Yen Chow Street) to Tuen Mun Pier Head: via Yen Chow Street, Cheung Sha Wan Road, Lai Chi Kok Road, Kwai Chung Road, Castle Peak Road, (Tuen Mun Road, Tuen Hing Road, Tuen Mun Heung Sze Wui Road, Hoi Chu Road, Hoi Wong Road, Wong Chu Road)\*, Lung Mun Road and Wu Chui Road.

\*Journeys are diverted via Tuen Mun Road and Wong Chu Road from 6.25 a.m. to 9.04 a.m. and from 4.10 p.m. to 7.41 p.m. on weekdays

Tim	44-	2.1	_
1 (M	E(U)	171	м

From Tuen Mun Pier Head	From Sham Shui Po (Yen Chow Street)	Frequency minutes
	Mondays to Saturdays	
5.45 a.m 11.20 p.m.	6.25 a.m. – 12.29 a.m.	7/20
	Sundays and Public Holidays	
5.45 a.m 11.18 p.m.	6.25 a.m. – 12.28 a.m.	10/20

		Inwa	ırd			Outwar	rd	
Tuen N	Aun Pier	Head		Sham !	Shui Po	(Yen Ch	ow Stree	et)
\$6.60	Goody	iew Gar	den	\$6.60	Cheun	g Sha W	an	
\$6.60	\$6.00	Tsuen	Wan (Tsuen	\$6.60	\$6.00	Tuen N	∕lun (Chi	ung On
		King C	Circuit)			Street)		_
\$6,60	\$6.00	\$3.20	Sham Shui Po	\$6.60	\$6.00	\$4.80	On Tin	g Estate
			(Yen Chow Street)				Sam Sl	hek Wan
			•	\$6.60	\$6.00	\$4.80	\$2.70	Tuen Mun
								Pier Head

Journey time 60 minutes

### New Territories Urban Route No. 59M

Route-22.2 km

Tuen Mun Pier Head to Tsuen Wan MTR Station: via Wu Chui Road, Lung Mun Road, Wong Chu Road, Tuen Mun Road, Castle Peak Road, Tai Ho Road and Sai Lau Kok Road.

Tsuen Wan MTR Station to Tuen Mun Pier Head: via Sai Lau Kok Road, Castle Peak Road, Tuen Mun Road, Wong Chu Road, Lung Mun Road and Wu Chui Road.

Sun Tuen Mun Centre to Tsuen Wan MTR Station (Special Trips): via Tuen Tsing Lane, Lung Mun Road, Wong Chu Road, Tuen Mun Road, Castle Peak Road, Tai ho Road and Sai Lau Kok

Yuet Wu Viua to Tsuen Wan MTR Station (Special Trips): via Wu Sau Street, Wu On Street, Wu Shan Road, Lung Mun Road, Wong Chu Road, Tuen Mun Road, Castle Peak Road, Tai Ho Road and Sai Lau Kok Road.

### Timetable

From Tuen Mun Pier Head From Tsuen Wan MTR Station Frequency minutes

5.40 a.m. - 11.54 p.m. 6.16 a.m. - 12.45 a.m. 3/10

\*With special trips departing from Sun Tuen Mun Centre and Yuet Wu Villa during the morning peak on weekdays.

# Faretable

Non air-conditioned bus services

Inwara	Outvara
Tuen Mun Pier Head	Tsuen Wan MTR Station
\$4.80 Tsuen Wan (Tsuen King Circuit)	\$4.80 San Shek Wan
\$4.80 \$2.70 Tsuen Wan MTR Station	\$4.80 \$2.70 Tuen Mun Pier Head

Air-conditioned bus services

Inward

Outward

Tuen Mun Pier Head \$7.00 Tsuen Wan (Tsuen King Circuit) \$7.00 \$3.00 Tsuen Wan MTR Station

Tsuen Wan MTR Station \$7.00 San Shek Wan

\$7.00 \$3.20 Tuen Mun Pier Head

Below scale fare authorized under section 13(4)(b), Public Bus Services Ordinance

Journey time

37 minutes

# New Territories Special Service Route No. 598

Route-37.0 km

Tuen Mun Pier Head to Mong Kok: via Wu Chui Road, Lung Mun Road, Tsing Wun Road, Ming Kum Road, Shek Pai Tau Road, Tsun Wen Road, Pui To Road, Ho Pong Street, Yan Ching Street, Tuen Mun Heung Sze Wui Road, Hoi Chu Road, Hoi Wong Road, Wong Chu Road, Tuen Mun Road, Castle Peak Road, Kwai Chung Road, Cheung Sha Wan Road, Nathan Road, Mong Kok Road and Sai Yeung Choi Street.

Timetable

From Tuen Mun Pier Head

Frequency minutes

4.45 a.m. - 5.25 a.m.

20

Faretable

\$10.90 per single journey

Journey time

53 minutes

# New Territories Express Route No. 59X

# Route-31.1 km

Tuen Mun Pier Head to Mong Kok KCR Station: via Wu Chui Road, Wu King Road, Wu Shan Road, Lung Mun Road, Wong Chu Road, Tuen Mun Road, Tsuen Wan Road, Kwai Chung Road, Cheung Sha Wan Road, Nathan Road, Mong Kok Road, Sai Yee Street, Argyle Street and Luen Wan Street.

Mong Kok KCR Station to Tuen Mun Pier Head: Via Luen Wan Street, Bute Street, Sai Yee Street, Argyle Street, Nathan Road, Cheung Sha Wan Road, Lai Chi Kok Road, Kwai Chung Road, Tsuen Wan Road, Tuen Mun Road, Wong Chu Road, Lung Mun Road, Wu Shan Road, Wu King Road and Wu Chui Road.

Sun Tuen Mun Centre to Mong Kok KCR Station (Special Trip): via Tuen Tsing Lane, Lung Mun Road, Wong Chu Road, Tuen Mun Road, Tsuen Wan Road, Kwai Chung Road, Cheung Sha Wan Road, Nathan Road, Mong Kok Road, Sai Yee Street, Argyle Street and Luen Wan Street.

Timetable

From Tuen Mun Pier Head

From Mong Kok KCR Station

Frequency minutes

5.40 a.m. - 11.05 p.m.

6.40 a.m. - 12.10 a.m.

6/20

<sup>\*</sup>With one special trip departing from Sun Tuen Mun Centre during the morning peak on weekdays.

Non air-conditioned bus services

Inward

Outward

Tuen Mun Pier Head \$7.40 Mei Foo \$7.40 \$3.20 Mong Kok KCR Station Mong Kok KCR Station \$7.40 Sam Shek Wan \$7.40 \$2.70 Tuen Mun Pier Head

Air-conditioned bus services

Inward

Outward

Tuen Mun Pier Head \$11.00 Mei Foo Mong Kok KCR Station \$11.00 Sam Shek Wan

\$11.00 \$4.80 Mong Kok KCR Station

\$11.00 \$3.20 Tuen Mun Pier Head

Below scale fare authorized under section 13(4)(b), Public Bus Services Ordinance

Journey time 60 minutes

# New Territories Urban Route No. 60

### Route-28.0 km

Yau Oi (South) to Cheung Sha Wan: via Hoi Chu Road, Tuen Mun Heung Sze Wui Road, Tuen Hing Road, Tuen Mun Road, Castle Peak Road, Kwai Chung Road, Cheung Sha Wan Road, Butterfly Valley Road, Lai Chi Kok Road, Cheung Lai Street and Cheung Shun Street.

Cheung Sha Wan to Yau Oi (South): via Cheung Shun Street, Tai Nan West Street, Cheung Yee Street, Cheung Lai Street, Cheung Sha Wan Road, Lai Chi Kok Road, Kwai Chung Road, Castle Peak Road, Tuen Mun Road, Tuen Hing Road, Tuen Mun Heung Sze Wui Road and Hoi Chu Road.

Timetable

From Yau Oi (South)

From Cheung Sha Wan

Frequency minutes

Mondays to Saturdays Only
(No service on Sundays and Public Holidays)

5.50 a.m. - 9.47 a.m. 3.00 p.m. - 6.48 p.m. 6.46 a.m. - 10.46 a.m. 4.00 p.m. - 8.24 p.m. 11/20 12/18

#### Faretable

Inward

Outward

Yau Oi (South)

\$6.00 Tsuen Wan (Tsuen King Circuit) \$6.00 \$3.20 Cheung Sha Wan Cheung Sha Wan \$6.00 Tsuen Wan (Chung On Street)

\$6.00 \$4.80 On Ting Estate \$6.00 \$4.80 \$2.70 Yau Oi (South)

Journey time 52 minutes

### New Territories Urban Route No. 60M

### Route-20.7 km

Tuen Mun Town Centre to Tsuen Wan MTR Station: via Tuen Mun Heung Sze Wui Road, Hoi Chu Road, Hoi Wong Road, Wong Chu Road, Tuen Mun Road, Castle Peak Road, Tai Ho Road and Sai Lau Kok Road.

Tsuen Mun MTR Station to Tuen Mun Town Centre: via Sai Lau Kok Road, Castle Peak Road, Tuen Mun Road, Wong Chu Road, Hoi Wong Road, Hoi Chu Road, Tuen Mun Heung Sze Wui Road, Tuen Hing Road, Tuen Hi Road and Tuen Wui Street.

Timetable	,

From Tuen Mun Town Centre	From Tsuen Wan MTR Station	Frequency minutes
	Mondays to Saturdays	
5,40 a.m. – 11.54 p.m.	6.20 a.m 12.34 a.m.	5/10
Z.	lundays and Public Holidays	
5.40 a.m 11.51 p.m.	6.20 a.m 12.31 a.m.	5/10

### Faretable

Non air-conditioned bus services

Inward	Outward
Tuen Mun Town Centre	Tsuen Wan MTR Station
\$4.80 Tsuen Wan (Tsuen King Circuit)	\$4.80 Goodview Garden
\$4.80 \$2.70 Tsuen Wan MTR Station	\$4.80 \$2.70 Tuen Mun Town Centre
Air-conditioned bus services	

Inward	Outward
Tuen Mun Town Centre	Tsuen Wan MTR Station
\$7.00 Tsuen Wan (Tsuen King Circuit)	\$7.00 Goodview Garden
\$7.00 \$3.00 Tsuen Wan MTR Station	\$7.00 \$3.20 Tuen Mun Town Centre
Below scale fare authorized under section 13(4)(b)	, Public Bus Services Ordinance

Journey time

# New Territories Special Service Route No. 60S

#### Route-20.7 km

Tsuen Wan MTR Station to Tuen Mun Town Centre: via Sai Lau Kok Road, Castle Peak Road, Tuen Mun Road, Wong Chu Road, Hoi Wong Road, Hoi Chu Road, Tuen Mun Heung Sze Wui Road, Tuen Hing Road, Tuen Hi Road and Tuen Wui Street.

# Timetable

	From Tsuen Wan MTR Station	From Tuen Mun Town Centre	Frequency
--	----------------------------	---------------------------	-----------

# Christmas Day, Lunar New Year Day and Mid-Autumn Festival Night Only

12.40 a.m 3.00 a.m.	12.00 midnight - 2.20 a.m.	6/12

Faretable

Non air-conditioned bus services

Inward	Outward	
\$9.30 per single journey	Tsuen Wan MTR Station \$9.30 Goodview Garden \$9.30 \$4.30 Tuen Mun Town Centre	

Air-conditioned bus services

Inward

Outward

\$13.10 per single journey

Tsuen Wan MTR Station \$13.10 Goodview Garden

\$13.10 \$6.50 Tuen Mun Town Centre

Below scale fare authorized under section 13(4)(b), Public Bus Services Ordinance

Journey time

36 minutes

# New Territories Express Route No. 60X

### Route-31.7 km

Tuen Mun Town Centre to Jordan Road Ferry: via Tuen Mun Heung Sze Wui Road, Hoi Chu Road, Hoi Wong Road, Wong Chu Road, Tuen Mun Road, Tsuen Wan Road, Kwai Chung Road, Cheung Sha Wan Road, Nathan Road and Jordan Road.

Jordan Road, Ferry to Tuen Mun Town Centre: via Jordan Road, Nathan Road, Cheung Sha Wan Road, Lai Chi Kok Road, Kwai Chung Road, Tsuen Wan Road, Tuen Mun Road, Wong Chu Road, Hoi Wong Road, Hoi Chu Road, Tuen Mun Heung Sze Wui Road, Tuen Hing Road, Tune Hi Road and Tuen Wui Street.

#### Timetable

From Tuen Mun Town Centre	From Jordan Road Ferry	Frequency minutes
	Mondays to Saturdays	
5,40 a.m 11,10 p.m.	6.08 a.m. – 12.18 a.m.	5/15
1	Sundays and Public Holidays	
5.40 a.m. = 11.10 n.m.	6.08  a.m. - 12.10  a.m.	6/15

#### Faretable

Non air-conditioned bus services

Inward

Outward

Tuen Mun Town Centre \$7.40 Mei Foo \$7.40 \$3.20 Jordan Road Ferry Jordan Road Ferry \$7.40 Goodview Garden

Jordan Road Ferry

\$7.40 \$2.70 Tuen Mun Town Centre

Air-conditioned bus services

Inward

Outward

Tuen Mun Town Centre \$11,00 Mei Foo \$11.00 \$4.80 Nathan Road \$11.00 \$4.80 \$3.80 Jordan Road Ferry

\$11.00 Goodview Garden \$11.00 \$3.20 Tuen Mun Town Centre

Below scale fare authorized under section 13(4)(b), Public Bus Services Ordinance

Journey time

68 minutes

# New Territories Express Route No. 61X

Route-36.8 km

Tuen Mun Town Centre to Kowloon City Ferry: via Tuen Mun Heung Sze Wui Road, Hoi Chu Road, Hoi Wong Road, Wong Chu Road, Tuen Mun Road, Tsuen Wan Road, Kwai Chung Road, Ching Cheung Road, Lung Cheung Road, Po Kong Village Road, Choi Hung Road, Prince Edward Road East, Prince Edward Road West, Ma Tau Chung Road, Mok Cheong Street, To Kwa Wan Road and San Ma Tau Street.

Kowloon City Ferry to Tuen Mun Town Centre: via San Ma Tau Street, To Kwan Wan Road, Ma Tau Kok Road, Ma Tau Chung Road, Prince Edward Road West, Prince Edward Road East, Choi Hung Road, siip road, Lung Cheung Road, Ching Cheung Road, Kwai Chung Road, Tsuen Wan Road, Tuen Mun Road, Wong Chu Road, Hoi Wong Road, Hoi Chu Road, Tuen Mun Heung Sze Wui Road, Tuen Hing Road, Tune Hi Road and Tuen Wui Street.

#### Timetable

From Tuen Mun Town Centre	From Kowloon City Ferry	Frequency minutes
	Mondays to Saturdays	
5.40 a.m. – 11.10 p.m.	6.10 a.m 11.38 p.m.	8/20
	Sundays and Public Holidays	
5.40 a.m 11.10 p.m.	6.15 a.m 11.38 p.m.	9/20
Faretable		

Non air-conditioned bus services

Inward	Outward
Tuen Mun Town Centre	Kowloon City Ferry
\$8.20 Beacon Heights	\$8.20 Goodview Garden
\$8.20 \$3.80 Kowloon City Ferry	\$8.20 \$2.70 Tuen Mun Town Centre
Air-conditioned bus services	

Below scale fare authorized under section 13(4)(b), Public Bus Services Ordinance

Journey time
74 minutes

# New Territories Express Route No. 62X

### Route-40.4 km

Tuen Mun Town Centre to Yau Tong (Ko Chiu Road): via Tuen Mun Heung Sze Wui Road, Hoi Chu Road, Hoi Wong Road, Wong Chu Road, Tuen Mun Road, Tsuen Wan Road, Kwai Chung Road, Ching Cheung Road, Lung Cheung Road, Po Kong Village Road, Choi Hung Road, Choi Hung access Road, Prince Edward Road East, Kwun Tong Road, Lei Yue Mun Road, Ko Chiu Road, Cha Kwo Ling Road, Yan Wing Street, Ko Chin Road and Ko Long Road.

Yau Tong (Ko Chiu Road) to Tuen Mun Town Centre: via Ko Long Road, Lei Yue Mun Road, Ko Chiu Road, Yan Wing Road, Cha Kwo Ling Road, Ko Chiu Road, Lei Yue Mun Road, Kwun Tong Road, flyover, Lung Cheung Road, Ching Cheung Road, Kwai Chung Road, Tsuen Wan Road, Tuen Mun Road, Wong Chu Road, Hoi Wong Road, Hoi Chu Road, Tuen Mun Heung Sze Wui Road, Tuen Hing Road, Tuen Hi Road and Tuen Wui Street.

Timetahi	lo

From Tuen Mun Town Centre	From Lei Yue Mun	Frequency minutes
	Mondays to Saturdays	
6.00 a.m. – 9.30 p.m. 4.35 a.m. – 7.00 p.m.	6.15 a.m. – 9.15 p.m. 5.00 a.m. – 8.30 p.m.	10/22
S	Sundays and Public Holidays	
6.00 a.m 8.10 a.m. 4.30 a.m 7.00 p.m.	6.15 a.m 8.35 a.m. 5.00 a.m 7.30 p.m.	20/30

Non air-conditioned bus services

Inward	Outward
Tuen Mun Town Centre \$9.10 Beacon Heights	Yau Tong (Ko Chiu Road) \$9.10 Goodview Garden
\$9.10 \$3.80 Kwun Tong Road near Yue Man Square	\$9.10 \$2.70 Tuen Mun Town Centre
\$9.10 \$3.80 \$2.70 Yau Tong (Ko Chiu Road)	

Outward

### Air-conditioned bus services

Tuen Mun Town Centre	Lam Tin MTR Station
\$13.50 Beacon Heights	\$13.50 Goodview Garden
\$13.50 \$4.80 Kwun Tong Road near Yue	\$13.50 \$5.20 Tuen Mun Town Centre

\$13.50 \$4.80 Kwun Tong Road near Yue Man Square

Inward

\$13.50 \$4.80 \$4.30 Lam Tin MTR Station
Below scale fare authorized under section 13(4)(b), Public Bus Services Ordinance

Journey time 74 minutes

#### New Territories Rural Route No. 64K

### Route-20.8 km

Yuen Long (West) to Tai Po KCR Station: via Kik Yeung Road, Castle Peak Road, Long Yat Road, Castle Peak Road, Pok Oi Interchange, Castle Peak Road, Kam Tin Road, Kam Sheung Road, Lam Kam Road, Tai Po Road Tai Wo, Road L6, Tai Wo Bus Terminus, Road L6, Ting Kok Road, On Chee Road, On Cheung Road, Po Heung Bridge, Po Heung Street, Kwong Fuk Road, Wan Tau Street, Nam Wan Road and Tai Po KCR Staiton Bus Terminus access road.

Tai Po KCR Station to Yuen Long (West): via Tat Wan Road, Nam Wan Road, Wan Tau Street, Heung Sze Wui Street, Po Heung Street, Po Heung Bridge, On Cheung Road, On Chee Road, Ting Kok Road, Road L6, Tai Po Road Tai Wo, Lam Kam Road, Kam Sheung Road, Kam Tin Road, Castle Peak Road, Pok Oi Interchange, Castle Peak Road and Kik Yeung Road.

# Timetable

From Yuen Long (West) From Tai Po KCR Station Frequency minutes

Mondays to Saturdays

5.50 a.m. - 12.00 midnight

5.55 a.m. - 12.00 midnight

5/15

From Yuen Long (West)

# From Tai Po KCR Station

Frequency minutes

# Sundays and Public Holidays

5.50 a.m. - 12.00 midnight

6.00 a.m. - 11.55 p.m.

6/15

- \*Special trips are operated as Route No. 64P from Yuen Long (West) to Tai Po KCR Station at 7.05 a.m. and via Kam Tin Road at 8.00 a.m.; and from Tai Po KCR Station to Yuen Long (West) at 9.00 a.m.
- \*Special trips are operated from Lam Tsuen to Tai Po KCR Station at 7.15 a.m., 8.00 a.m. and 8.45 a.m.

### Faretable

Non air-conditioned bus

Yuen Long (West)

\$3.30 Sheung Tsuen Po

\$4.80 \$3.30 Tai Po KCR Station

### Air-conditioned Coaches

Yuen Long (West)

\$4.30 Sheung Tsuen Po \$7.00 \$4.30 Tai Po KCR Station

Below scale fare authorized under section 13(4)(b), Public Bus Services Ordinance

Journey time

58 minutes

### New Territories Urban Route No. 64M

### Route-27.4 km

Tin Yiu Estate to Tsuen Wan Ferry: via Tin Yiu Road, Ping Ha Road, Hung Tin Road, Castle Peak Road, Tuen Mun Road, Tuen Fat Road, Tuen Mun Road, Castle Peak Road, Sai Lau Kok Road, Tai Ho Road, Sha Tsui Road and Yuen Tun Circuit.

Tsuen Wan Ferry to Tin Yiu Estate: via Tai Ho Road, Castle Peak Road, Tuen Mun Road, Tuen Hi Road, Tuen Mun Road, Castle Peak Road, Hung Tin Road, Ping Ha Road and Tin Yiu Road.

# Timetable

From Tin Yiu Estate	From Tsuen Wan Ferry	Frequency minutes
	Mondays to Saturdays	
5.40 a.m 10.25 a.m. 4.00 p.m 7.45 p.m.	6.40 a.m 10.25 a.m. 5.00 p.m 8.45 p.m.	15 15
	Sundays and Public Holidays	
8.00 a.m 11.45 a.m. 4.00 p.m 7.45 p.m.	9.00 a.m 12.45 a.m. 5.00 p.m 8.45 p.m.	15 15

# Faretable

Non Air-conditioned bus services

Inward	Outward .
Tin Yiu Estate	Tsuen Wan Ferry
\$6.00 Fu Tei	\$6.00 Tuen Mun Town Centre
\$6.00 \$4.80 Tsuen Wan (Tsuen Tak	\$6.00 \$3.90 Fu Tei
Garden)	\$6.00 \$3.90 \$2.90 Tin Yiu Estate
\$6.00 \$4.50 \$2.70 Tsuen Wan Ferry	

### Air-conditioned bus services

Inward Outward Tin Yin Estate Tsuen Wan Ferry \$8.00 Fu Tei \$8.00 Tuen Mun Town Centre \$8.00 \$4.60 Fu Tei \$8.00 \$7.00 Tsuen Wan (Tsuen Tak Garden) \$8.00 \$4.60 \$3.80 Tin Yiu Estate \$8.00 \$7.00 \$3.00 Tsuen Wan Ferry

Below scale fare authorized under section 13(4)(b), Public Bus Services Ordinance

Journey time 52 minutes

#### New Territories Rural Route No. 65K

# Route--10.8 km

Sheung Tsuen to Tai Po KCR Station: via Kam Tin Road, Lam Kam Road, Tai Po Road Tai Wo, Road L6, Tai Wo Bus Terminus, Road L6, Ting Kok Road, On Chee Road, On Cheung Road. Po Heung Bridge, Po Heung Street, Kwong Fuk Road, Wan Tau Street, Nam Wan Road and Tai Po KCR Station Bus Terminus access road.

Tai Po KCR Station to Sheung Tsuen: via Tat Wan Road, Nam Wan Road, Wan Tau Street. Heung Sze Wui Street, Po Heung Street, Po Heung Bridge, On Cheung Road, On Chee Road, Ting Kok Road, Road L6, Tai Po Road Tai Wo, Lam Kam Road and Kam Tin Road.

Timetable

From Tal Po KCR Station From Sheung Tsuen Frequency minutes Mondays to Saturdays only

(Public Holidays excepted)

6.35 a.m. - 8.35 a.m.

7.15 a.m. - 7.55 a.m.

\$3.30 per single journey

40

Faretable

Inward Outward

Sheung Tsuen Tai Po Road/Lam Kam Road Junction \$3.30

\$3.30 \$2.80 Tai Po KCR Station

Journey time 35 minutes

### New Territories Urban Route No. 66

### Route-34.1 km

Tai Hing to Tai Kok Tsui Ferry: via Tai Fong Street, Tai Hing Street, Shek Pai Tau Road, Ming Kum Road, Pui To Road, Ho Pong Street, Yan Ching Street, Tuen Mun Heung Sze Wui Road, Tuen Hing Road, Tuen Mun Road, Castle Peak Road, Kwai Chung Road, Cheung Sha Wan Road, Nathan Road, Mong Kok Road, Sai Yeung Choi Street, Argyle Street and Cherry Street.

Tai Kok Tsui Ferry to Tai Hing: vai Pok Man Street, Tai Kok Tsui Road (new carriageway), Cherry Street, Argyle Street, Reclamation Street, Mong Kok Road, Nathan Road, Lai Chi Kok Road, Wong Chuk Street, Cheung Sha Wan Road, Lai Chi Kok Road, Kwai Chung Road, Castle Peak Road, Tuen Mun Road, Tuen Hing Road, Tuen Mun Heung Sze Wui Road, Pui To Road, Ho Pong Street, Yan Ching Street, Tuen Mun Heung Sze Wui Road, Pui To Road, Ming Kum Road, Shek Pai Tau Road, Tsun Wen Road and Tai Fong Street.

Timetable
-----------

Timetaole From Tai Hing	From Tai Kok Tsui Ferry	Frequency minutes
	Mondays to Saturdays	
5.40 a.m 11.18 p.m.	6.08 a.m 12.30 a.m.	12/25
	Sundays and Public Holidays	
5.40 a.m. – 11.28 p.m.	6.08 a.m. – 12.14 a.m.	18/25

Inward	Outward
Tai Hing	Tai Kok Tsui Ferry
\$6.60 Tsuen Wan (Tsuen King Circuit) \$6.60 \$3.80 Tai Kok Tsui Ferry	\$6.60 Cheung Sha Wan (Tai Nam Street West)
•	\$6.60 \$6.00 Tsuen Wan (Chueng On Street)
	\$6.60 \$6.00 \$4.80 Tuen Mun Town Park
	\$6.60 \$6.00 \$4.80 \$2.70 Tai Hing

Journey time 73 minutes

### New Territories Urban Route No. 66M

# Route—21.2 km

Tai Hing to Tsuen Wan MTR Station: via Tai Fong Street, Tai Hing Street, Shek Pai Tau Road, Ming Kum Road, Pui To Road, Ho Pong Street, Yan Ching Street, Tuen Mun Heung Sze Wui Road, Tuen Hing Road, Tuen Mun Road, Castle Peak Road, Tai Ho Road and Sai Lau Kok Road.

Tai Hing to Tsuen Wan MTR Station (Special Trips): via Tai Fong Street, Tai Hing Street, Shek Pai Tau Road, Ming Kum Road, Tsing Wun Road, Wong Chu Road, Tuen Mun Road, Castle Peak Road, Tai Ho Road and Sai Lau Kok Road.

Tsuen Wan MTR Station to Tai Hing: via Sai Lau Kok Road, Castle Peak Road, Tuen Mun Road, Tuen Hing Road, Tuen Mun Heung Sze Wui Road, Pui To Road, Ho Pong Street, Yan Ching Street, Tuen Mun Heung Sze Wui Road, Pui To Road, Ming Kum Road, Shek Pai Tau Road, Tsuen Wen Road and Tai Fong Street.

Tsuen Wan MTR Station to Tai Hing (Special Trips): via Sai Lau Kok Road, Castle Peak Road, Tuen Mun Road, Wong Chu Road, Tsing Wun Road, Ming Kum Road, Shek Pai Tau Road, Tsun Wen Road and Tai Fong Street.

# Timetable

From Tsuen Wan MTR Station Frequency From Tai Hing minutes

Mondays to Saturdays

5.40 a.m. - 11.30 p.m. 6.20 a.m. - 12.20 a.m. 7/16

Special Trips are operated as Routed No. 66P from Tai Hing to Tsuen Wan MTR Station every 14/15 minutes during 5.48 a.m. to 8.58 a.m., and from Tsuen Wan MTR Station to Tai Hing every 14/16 minutes during 6.38 a.m. to 8.52 a.m.

Sundays and Public Holidays

6.25 a.m. - 12.20 a.m. 5.40 a.m. - 11.30 p.m.

7/15

Non Air-conditioned bus services

Inward Outward

Tai Hing Tsuen Wan MTR Station \$4.80 San Fat Estate \$4.80 Tsuen Wan (Tsuen King Circuit) \$4.80 \$2.70 Tai Hing \$4.80 \$2.70 Tsuen Wan MTR Station

Air-conditioned bus services

Outward Inward

Tsuen Wan MTR Station Tai Hing \$7.00 Tsuen Wan (Tsuen King Circuit) \$7.00 San Fat Estate \$7.00 \$3.20 Tai Hing \$7.00 \$3.00 Tsuen Wan MTR Station

Below scale fare authorized under section 13(4)(b), Public Bus Services Ordinance

Journey time 40 minutes

### New Territories Express Route No. 66X

### Route-31.7 km

Tai Hing to Tai Kok Tsui: via Tai Fong Street, Tai Hing Street, Shek Pai Tau Road, Ming Kum Road, Tsing Wun Road, Wong Chu Road, Tuen Mun Road, Tsuen Wan Road, Kwai Chung Road, Cheung Sha Wan Road, Nathan Road, Mong Kok Road, Sai Yeung Choi Street, Argyle Street, Cherry Street, Cherry Street Underpass and Roundabout.

Tai Kok Tsui to Tai Hing: via Roundabout, Cherry Street Underpass, Tai Kok Tsui Road, unnamed road, Cherry Street, Argyle Street, Reclarmation Street, Mong Kok Road, Nathan Road, Lai Chi Kok Road, Wong Chuk Street, Cheung Sha Wan Road, Lai Chi Kok Road, Kwai Chung Road, Tsuen Wan Road, Tuen Mun Road, Wong Chu Road, Tsing Wun Road, Ming Kum Road. Shek Pai Tau Road, Tsuen Wen Road and Tai Fong Street.

Timetable

From Tai Hing From Tai Kok Tsui Ferry Frequency minutes

Mondays to Saturdays

5.45 a.m. -- 10.55 p.m. 6.45 a.m. - 12.10 a.m. 6/15

Sundays and Public Holidays

5.45 a.m. - 10.50 p.m. 6.40 a.m. - 12.05 a.m. 10/20

Faretable

Non Air-conditioned bus services

Inward Outward Tai Hing Tai Kok Tsui

\$7.40 Mei Foo \$7.40 Tuen Mun Technical Institute \$7.40 \$3.20 Tai Kok Tsui \$7.40 \$2.70 Tai Hing

Air-conditioned bus services

Inward -Outward

Tai Hing Tai Kok Tsui \$11.00 Mei Foo \$11.00 Tuen Mun Technical Institute

\$11.00 \$4.80 Tai Kok Tsui \$11.00 \$3.20 Tai Hing

Below scale fare authorized under section 13(4)(b), Public Bus Services Ordinance

Journey time 65 minutes

### New Territories Urban Route No. 67M

Route-26.0 km

Sin Hong Court to Kwai Fong MTR Station: via Siu Hong Road, Tsing Lun Road, Fu Tei Interchange, Castle Peak Road, Tseng Choi Street, Castle Peak Road, Tuen Hing Road, Tuen Mun Road, Castle Peak Road, Kwai Chung Road, Kwai Foo Road, Kwai Yan Road and Kwai Yi Road.

Kwai Fong MTR Station to Siu Hong Court: via Kwai Yi Road, Kwai Foo Road, Kwai Chung Road, Castle Peak Road, Tuen Mun Road, Tuen Hing Road, Castle Peak Road, Fu Tei Interchange, Tsing Lun Road and Siu Hong Road.

Timetable

From Siu Hong Court	From Kwai Fong MTR Station	Frequency minutes
	Mondays to Saturdays	
5,50 a.m 11.30 p.m.	6.20 a.m. – 12.30 a.m.	8/20
	Sundays and Public Holidays	
5.50 a.m 11.35 p.m.	6.20 a.m 12.35 a.m.	15/25

Faretable

inwara	Quiwara
Siu Hong Court	Kwai Fong MTR Station
\$5.40 Tsuen Wan (Tsuen King Circuit)	\$5.40 Tsuen Wan (Chung On Street)
\$5.40 \$3.20 Kwai Fong MTR Station	\$5.40 \$4.80 Tuen Hing Road
*	\$5.40 \$4.80 \$2.70 Siu Hong Court

Journey time 55 minutes

# New Territories Express Route No. 67X

Route-32.0 km

Siu Hong Court to Mong Kok KCR Station: via Siu Hong Road, Tsing Lun Road, Fu Tei Interchange, Castle Peak Road, Tseng Choi Street, Castle Peak Road, Tuen Hing Road, Tuen Mun Road, Tsuen Wan Road, Kwai Chung Road, Cheung Sha Wan Road, Nathan Road, Mong Kok Road, Sai Yee Street, Argyle Street and Luen Wan Street.

Mong Kok KCR Station to Siu Hong Court: via Luen Wan Street, Bute Street, Sai Yee Street, Argyle Street, Nathan Road, Cheung Sha Wan Road, Kwai Chung Road, Tsuen Wan Road, Tuen Mun Road, Tuen Hing Road, Castle Peak Road, Fu Tei Interchange, Tsing Lun Road and Siu Hong Road.

Timetable

Timetable From Siu Hong Court	From Mong Kok KCR Station	Frequency minutes
	Mondays to Saturdays	
5.45 a.m 10.30 p.m.	6.50 a.m 11.45 p.m.	10/24
	Sundays and Public Holidays	
5.45 a.m 10.30 p.m.	7.00 a.m. – 11.45 p.m.	13/20

Non Air-conditioned bus services

Inward	Outward
Siu Hong Court	Mong Kok KCR Station
\$7.40 Mei Foo	\$7.40 Tuen Hing Road
\$7.40 \$3.20 Mong Kok KCR Station	\$7.40 \$2.70 Siu Hong Court

Air-conditioned bus services

In		

71111 LT	
Siu Hong Court	Mong Kok KCR Station
\$11.00 Mei Foo	\$11.00 Tuen Hing Road
\$11.00 \$4.80 Mong Kok KCR Station	\$11.00 \$3.20 Siu Hong Court
Below scale fare authorized under section 13(4)	(b), Public Bus Services Ordinance

Outward

Autored

Journey time 68 minutes

# New Territories Urban Route No. 68

# Route-39.1 km

Yuen Long (East) to Sham Shui Po (Yen Chow Street): via Long Yat Road, Castle Peak Road, Tuen Mun Road, Tuen Fat Road, Tuen Mun Road, Castle Peak Road, Kwai Chung Road, Cheung Sha Wan Road, Yen Chow Street, Sham Shui Po Ferry and Yen Chow Street.

Sham Shui Po (Yen Chow Street) to Yuen Long (East): via Yen Chow Street, Cheung Sha Wan Road, Lai Chi Kok Road, Kwai Chung Road, Castle Peak Road, Tuen Mun Road, Tuen Hi Road, Tuen Mun Road, Castle Peak Road and Long Yat Road.

# Timetable

From Sham Shui Po (Yen Chow Street)	From Yuen Long (East)	Frequency minutes
	Mondays to Saturdays	
6.20 a.m 12.40 a.m.	5.45 a.m. – 12.40 a.m.	10/20
Suno	days and Public Holidays	
6.20 a.m. – 12.40 a.m.	5.45 a.m 11.20 p.m.	13/20

# Faretable

Inward

1.0,0	<del></del>			Outme	u
Yuen Long (East)		Sham	Shui Po (	Yen Ch	ow Street)
\$7.40 Fu Tei		\$7.40	Tsuen V	Van (Cl	ung On Street)
\$7.40 \$6.60 Tsuer	Wan (Tsuen Tak	\$7.40	\$6.00	Tuen N	Iun Town Centre
Garde	n)	\$7.40	\$6.00	\$3.90	Fu Tei
\$7.40 \$6.60 \$3.20	Sham Shui Po	\$7.40	\$6.00	\$3.90	\$2.90 Yuen Long
	(Yen Chow Street)				(East)

Journey time 80 minutes

Frequency

#### New Territories Urban Route No. 68A

Route-38.5 km

Long Ping Estate to Sham Shui Po (Yen Chow Street): via Long Ping Road, Fuk Hi Street, Wang Lok Street, Ma Wang Road, Castle Peak Road, Tuen Mun Road, Tuen Fat Road, Tuen Mun Road, Castle Peak Road, Kwai Chung Road, Cheung Sha Wan Road, Yen Chow Street, Sham Shui Po Ferry and Yen Chow Street.

Sham Shui Po (Yen Chow Street) to Long Ping Estate: via Yen Chow Street, Cheung Sha Wan Road, Lai Chi Kok Road, Kwai Chung Road, Castle Peak Road, Tuen Mun Road, Tuen Hi Road, Tuen Mun Road, Castle Peak Road, Shui Pin Wai Interchange, Wang Tat Road, Wang Lok Street, Fuk Hi Street and Long Ping Road.

Timatoble

Timetatie From Long Ping Estate	From Sham Shui Po	Frequency minutes
	Mondays to Saturdays	
5.40 a.m 12.00 midnight	6.05 a.m 12.15 a.m.	10/20
	Sundays and Public Holidays	
5.40 a.m 11.50 p.m.	6.10 a.m. – 11.15 a.m.	16/25

### Faretable

Inward	Outward
Long Ping Estate	Sham Shui Po (Yen Chow Street)
\$7.40 Fu Tei	\$7.40 Tsuen Wan (Chung On Street)
\$7.40 \$6.60 Tsuen Wan (Tsuen Tak	\$7.40 \$6.00 Tuen Mun Town Centre
Garden)	\$7.40 \$6.00 \$3.90 Fu Tei
\$7.40 \$6.60 \$3.20 Sham Shui Po	\$7.40 \$6.00 \$3.90 \$2.90 Long Ping
(Yen Chow Street)	Estate

Journey time 82 minutes

### New Territories Urban Route No. 68M

# Route-28 km

Yuen Long (West) to Tsuen Wan MTR Station: via Kik Yeung Road, Yeun Long On Ning Road, Ma Miu Road, Castle Peak Road, Tuen Mun Road, Tuen Fat Road, Tuen Mun Road, Castle Peak Road, Tai Ho Road and Sai Lau Kok Road.

Tsuen Wan MTR Station to Yuen Long (West): via Sai Lau Kok Road, Castle Peak Road, Tuen Mun Road, Tuen Hi Road, Tuen Mun Road, Castle Peak Road and Kik Yeung Road.

From Tsuen Wan MTR Station

200		1	г.
Tim	ета	D.	l e

From Yuen Long (West)

Ž , ,		minutes
	Mondays to Saturdays	
5.40 a.m 11.45 p.m.	6.28 a.m. – 12.45 a.m.	4/12
	Sundays and Public Hotidays	
5.40 a.m 11.50 p.m.	6,28 a.m. – 12.46 a.m.	6/12

Non Air-conditioned bus services

Inward	Outward
Yuen Long (West)	Tsuen Wan MTR Station
\$6.00 Fu Tei	\$6.00 Tuen Mun Town Centre
\$6.00 \$4.80 Tsuen Wan (Tsuen Tak	\$6.00 \$3.90 Fu Tei
Garden)	\$6.00 \$3.90 \$2.90 Yuen Long (West)
\$6.00 \$4.80 \$2.70 Tsuen Wan MTR Station	

Air-conditioned bus services

	Inward			Outwar	<sup>r</sup> d
Yuen Long (	(West)	Tsuen	Wan M7	ΓR Statio	n
\$8.00 Fu T	rei É	\$8.00	Tuen N	Aun Tow	n Centre
\$8.00 \$7.0	00 Tsuen Wan (Tsuen Tak	\$8.00	\$4.60	Fu Tei	
	Garden)	\$8.00	\$4.60	\$3.80	Yuen Long (West)
ድር በላ ድግብ	00 00 00 T 137 3 (TD CAAL				<del>-</del> · · ·

\$8.00 \$7.00 \$3.00 Tsuen Wan MTR Station

Below scale fare authorized under section 13(4)(b), Public Bus Services Ordinance

Journey time

53 minutes

# New Territories Special Route No. 68S

### Route-40.2 km

Jordan Road Ferry to Yuen Long (East): via Jordan Road, Nathan Road, Cheung Sha Wan Road, Lai Chi Kok Road, Kwai Chung Road, Tsuen Wan Road, Tuen Mun Road, Wong Chu Road, Hoi Wong Road, Hoi Chu Road, Tuen Mun Heung Sze Wui Road, Tuen Hing Road, Tuen Hi Road, Tune Mun Road, Castle Peak Road and Long Yat Road.

Timetable

From Jordan Road Ferry	Frequency minutes
Christmas Day and Lunar New Year Day	

Christmas Day and Lunar New Year Day and Mid-Autumn Festival Night only

12.40 a.m. - 2.00 a.m.

10/12

Frequency may be adjusted to suit traffic requirements

Faretable

Non Air-conditioned bus services	Air-conditioned bus services
Jordan Road Ferry	Jordan Road Ferry
\$12.00 Goodview Garden	\$18.60 Goodview Garden
\$12.00 \$5.80 Fu Tei	\$18.60 \$8.60 Fu Tei
\$12.00 \$5.80 \$4.50 Yuen Long (East)	\$18.60 \$8.60 \$7.00 Yuen Long (East)

Journey time 79 minutes

# New Territories Express Route No. 68X

# Route-39.7 km

Yuen Long (East) to Jordan Road Ferry: via Long Yat Road, Castle Peak Road, Tuen Mun Road, Tuen Fat Road, Tuen Mun Road, Tsuen Wan Road, Kwai Chung Road, Cheung Sha Wan Road, Nathan Road and Jordan Road.

Jordan Road Ferry to Yuen Long (East): via Jordan Road, Nathan Road, Lai Chi Kok Road. Wong Chuk Street, Cheung Sha Wan Road, Lai Chi Kok Road, Kwai Chung Road, Tsuen Wan Road, Tuen Mun Road, Tuen Hi Road, Tuen Mun Road, Castle Peak Road and Long Yat Road.

Long Ping Estate to Jordan Road Ferry (Special Trips): via Long Ping Road, Fuk Hi Street. Wang Lok Street, Ma Wang Road, Castle Peak Road, Tuen Mun Road, Tuen Fat Road, Tuen Mun Road, Tsuen Wan Road, Kwai Chung Road, Cheung Sha Wan Road, Nathan Road and Jordan Road.

### Timetable

From Yuen Long (East) From Jordon Road Ferry Frequency minutes Mondays to Saturdays 5.30 a.m. - 12.25 a.m. 6.10 a.m. - 12.55 a.m. 5/15 \*Two special treips depart from Long Ping Estate at 7.15 a.m. and 7.30 a.m. Sundays and Public Holidays 5.40 a.m. - 12.00 midnight 6.10 a.m. - 12.30 a.m. 6/15

#### Faretable

Non air-conditioned bus services

Inward	Outward
Yuen Long (East)	Jordan Road Ferry
\$9.10 Fu Tei	\$9.10 Tuen Mun Town Centre
\$9.10 \$7.40 Mei Foo	\$9.10 \$3.90 Fu Tei
\$9.10 \$7.40 \$3.20 Jordan Road Ferry	\$9.10 \$3.90 \$2.90 Yuen Long (East)

# Air-conditioned bus services

Inward	Outward
Yuen Long (East)	Jordan Road Ferry
\$13.50 Fu Tei	\$13.50 Tuen Mun Town Centre
\$13.50 \$11.00 Mei Foo	\$13.50 \$4.60 Fu Tei
\$13.50 \$11.00 \$4.80 Nathan Road	\$13.50 \$4.60 \$3.80 Yuen Long (East)
\$13.50 \$11.00 \$4.80 \$3.80 Jordan Road Ferry	<u>-, , , , , , , , , , , , , , , , , , , </u>

Journey time 102 minutes

# New Territories Urban Route No. 69M

### Route-33.0 km

Tin Shui Estate to Kwai Fong MTR Station: via Tin Shui Road, Tin Wu Road, Tin Yiu Road, Ping Ha Road, Hung Tin Road, Castle Peak Road, Tuen Mun Road, Tuen Fat Road, Tuen Mun Road, Castle Peak Road, Kwai Chung Road, Kwai Foo Road, Kwai Yan Road and Kwai Yi Road.

Kwai Fong MTR Station to Tin Shui Estate: via Kwai Yi Road, Kwai Foo Road, Kwai Chung Road, Castle Peak Road, Tuen Mun Road, Tuen Hi Road, Tuen Mun Road, Castle Peak Road, Hung Tin Road, Ping Ha Road, Tin Yiu Road, Tin Wu Road and Tin Shui Road.

Tsuen Wan Ferry to Tin Shui Estate (Special Trips): via Tai Ho Road, Castle Peak Road, Tuen Mun Road, Tuen Hi Road, Tuen Mun Road, Castle Peak Road, Hung Tin Road, Ping Ha Road, Tin Yiu Road, Tin Wu Road and Tin Shui Road.

#### Timetable

From Kwai Fong MTR Station From Tin Shui Estate

Frequency minutes

5.40 a.m. - 11.20 p.m.

6.45 a.m. - 12.30 a.m.

8/15

\*Two special trips are operated from Tin Yiu Bus Terminus to Kwai Fong MTR Station at 6.50 a.m. and 7.10 a.m. on Mondays to Saturdays except public holidays.

Two special trips are operated from Tsuen Wan Ferry to Tin Shui Estate at 6.15 p.m. and 7.15 p.m. on Mondays to Saturdays except public holidays.

### Faretable

Non air-conditioned bus services

	Inward			Outwa	rd
Tin Shui Estate	<b>.</b>	Lai Ki	ng (Sou	th)	
\$6.60 Fu Tei		\$6.60	Tsuen	Wan (Cl	neung On Street)
\$6.60 \$5.40	Tsuen Wan	\$6.60	\$6.00	Tuen N	Iun Town Centre
	(Tsuen Tak Garden)	\$6.60	\$6.00	\$3.90	Fu Tei
\$6.00 \$5.40	\$3.20 Kwai Fong MTR Station	\$6.60	\$6.00	\$3,90	\$2.90 Tin Shui
	•				Estate

## Air-conditioned bus services

		Inward			Outwa	rd
Tin Sh	ui Estate	Kwai	Lai Ki	ng (Sout	th)	
\$9.50	Fu Tei		\$9.50	Tsuen	Wan (Cl	heung On Street)
\$9.50	\$7.50	Tsuen Wan	\$9.50	\$8.00	Tuen N	Aun Town Centre
		(Tsuen Tak Garden)	\$9.50	\$8.00	\$4.60	Fu Tei
\$9.50	\$7.50	\$3.80 Kwai Fong MTR Station	\$9.50	\$8.00	\$4.60	\$3.80 Tin Shui
		_				Estate

Below scale fare authorized under section 13(4)(b), Public Bus Services Ordinance

Journey time

65 minutes

## New Territories Express Route No. 69X

### Route-44.3 km

Tin Shui Estate to Kowloon KCR Station: via Tin Shui Road, Tin Wu Road, Tin Yiu Road, Ping Ha Road, Hung Tin Road, Yuen Long Highway, Lam Tei Interchange, Castle Peak Road, Tseng Choi Street, Castle Peak Road, Tuen Hing Road, Tuen Mun Road, Tsuen Wan Road, Kwai Chung Road, Cheung Sha Wan Road, Nathan Road, Salisbury Road, Chatham Road South, Cheong Wan Road and On Wan Road.

Kowloon KCR Station to Tin Shui Estate: via Cheong Wan Road, Chatham Road South, Salisbury Road, Nathan Road, Cheung Sha Wan Road, Lai Chi Kok Road, Kwai Chung Road, Tsuen Wan Road, Tuen Mun Road, Tuen Hing Road, Castle Peak Road, Lam Tei Interchange, Yuen Long Highway, Hung Tin Road, Ping Ha Road, Tin Yiu Road, Tin Wu Road and Tin Shui Road.

## Timetable

From Tin Shui Estate From Kowloon KCR Station Frequency minutes

5.30 a.m. - 11.05 p.m.

6.30 a.m. - 12.40 a.m.

8/20

<sup>\*</sup>One special trip s operated from Tin Yiu Bus Terminus to Kowloon KCR Station at 7.10 a.m.

Non air-conditioned bus services

inwara	Outward
Tin Shui Estate	Kowloon KCR Station
\$9.40 Fu Tei	\$9.40 Tuen Hing Road
\$9.40 \$8.20 Mei Foo	\$9.40 \$3.90 Fu Tei
\$9.40 \$8.20 \$3.20 Kowloon	\$9.40 \$3.90 \$2.90 Tin Shui Estate

KCR Station

Air-conditioned bus services

Inward Outward

Tin Shui Estate	Kowloon KCR Station
\$14.00 Fu Tei	\$14.00 Tuen Hing Road
\$14.00 \$12.00 Mei Foo	\$14.00 \$4.60 Fu Tei
\$14.00 \$12.00 \$4.80 Nathan Road	\$14.00 \$4.60 \$3.80 Tin Shui Estate
\$14.00 \$12.00 \$4.80 \$3.80 Kowloon KCR	
Station	

Below scale fare authorized under section 13(4)(b), Public Bus Services Ordinance

Journey time 105 minutes

### New Territories Urban Route No. 70

#### Route-37.2 km

Sheung Shui to Jordan Road Ferry: via San Wan Road, San Fung Avenue, Po Wan Road, Po Shek Wu Road, Jockey Club Road, Sha Tau Kok Road, Luen On Street, Luen Wo Hui Bus Terminus, Wo Mun Street, Luen On Street, Sha Tau Kok Road, San Wan Road, Jockey Club Road, Pak Wo Road, siip road, Wo Hing Road, Tai Wo Service Road West, Lam Kam Interchange, Tai Po Road Tai Wo, Road L6, Tai Wo Bus Terminus, Road L6, Ting Kok Road, Tai Po Tai Wo Road, Po Heung Bridge, Po Heung Street, Kwong Fuk Road, Wan Tau Street, Nam Wan Road, Tai Po Road, Yuen Wo Road, Sha Tin Rural Committee Road, Tai Chung Kiu Road, Lion Rock Tunnel, Waterloo Road, Shanghai Street and Jordan Road.

Jordan Road Ferry to Sheung Shui: via Jordan Road, Nathan Road, Waterloo Road, Lion Rock Tunnel, Lion Rock Tunnel Road, Tai Chung Kiu Road, Sha Tin Rural Committee Road, Yuen Wo Road, Tai Po Road, Nam Wan Road, Wan Tau Street, Heung Sze Wui Street, Po Heung Street, Po Heung Bridge, Tai Po Tai Wo Road, Ting Kok Road, Road L6, Tai Po Road Tai Wo, Lam Kam Interchange, Tai Wo Service Road West, Wo Hing Road, slip road, Pak Wo Road, Jockey Club Road, San Wan Road, Sha Tau Kok Road, Luen On Street, Luen Wo Hui Bus Terminus, Wo Mun Street, Luen On Street, Sha Tau Kok Road, Jockey Club Road, Po Shek Wu Road, Po Wan Road, San Fung Avenue and San Wan Road.

Timetable

From Sheung Shui From Jordan Road Ferry Frequency minutes

5.40 a.m. – 11.43 p.m. 6.00 a.m. – 11.43 p.m. 14/25

### Faretable

Inward		Outward
Sheung Shui	Jordan	Road Ferry
\$7.40 Tai Po Road J/W Lam Kam Road	\$7.40	Cheung Shue Tan
\$7.40 \$6.00 Cheung Shue Tan	\$7.40	\$3.50 Sheung Shui
\$7.40 \$6.00 \$5.40 After Lion Rock Tunnel		

Jordan Road

Ferry

\$7.40 \$6.00 \$5.40 \$3.80

Journey time

95 minutes

## New Territories Rural Route No. 70K

Route-12 km

Wah Ming to Sheung Shui (Circualr): via Lui Ming Road, Wai Ming Street, Pak Wo Road, Choi Yuen Road, Po Shek Wu Road, Po Wan Road, San Fung Avenue, Lung Sum Avenue, Jockey Club Road, Sha Tau Kok Road, Luen On Street, Luen Wo Hui Bus Terminus, Wo Mun Street, Luen On Street, Sha Tau Kok Road, San Wan Road, Jockey Club Road, Pak Wo Road, slip road, Wo Hing Road, Wah Ming Road, Yat Ming Road, Pak Wo Road, Wah Ming Road and Lui Ming Road.

Timetable

From Wah Ming

Frequency minutes

6.00 a.m. - 11.30 p.m.

6/12

Faretable

\$2.80 per single journey

Journey time

42 minutes

# New Territories Special Services Route No. 70R

Route-1.6 km

Fanling KCR Station to Wo Hop Shek: via Pak Wo Road, Wah Ming Road and Road W100. Wo Hop Shek to Fanling KCR Station: via Road W100, Wah Ming Road and Pak Wo Road.

Timetable

From Fanling KCR Station

From Wo Hop Shek

Frequency minutes

Operated on the occasion of Ching Ming and Chung Yeung Festivals only

6.30 a.m. - 6.00 p.m.

6.45 a.m. - 6.15 p.m.

3/6

Frequency may be adjusted to suit traffic requirements Service may be cancelled or curtailed at short notice

Faretable

\$3.80 per single journey

Below scale fare authorized under section 13(4)(b), Public Bus Services Ordinance

Journey time

11 minutes

## New Territories Special Services Route No. 70S

#### Route-31 km

Wo Hop Shek to Jordan Road Ferry: via Road W100, Wah Ming Road, Pak Wo Road, Wo Hop Shek Interchange, Tai Po Road Fanling, Lam Kam Interchange, Tolo Highway, Tai Po Road Shatin, Sha Tin Road, Lion Rock Tunnel Road, Lion Rock Tunnel, Waterloo Road, Shanghai Street and Jordan Road.

Jordan Road Ferry to Wo Hop Shek: vai Jordan Road, Nathan Road, Waterloo Road, Lion Rock Tunnel, Lion Rock Tunnel Road, Sha Tin Road, Tai Po Road Shatin, Tolo Highway, Lam Kam Interchange, Tai Po Road Fanling, Wo Hop Shek Interchange, Pak Wo Road, Wah Ming Road and Road W100.

Timetable

From Wo Hop Shek

From Jordan Road Ferry

Frequency minutes

Operated on the occasion of Ching Ming and Ching Yeung Festivals only

6.00 a.m. - 4.48 p.m.

7.12 a.m. - 6.00 p.m.

6

Service may be cancelled or curtailed at short notice Frequency may be adjusted to suit traffic requirements

Faretable

\$9.50 per single journey

Journey time

65 minutes

## New Territories Express Route No. 70X

Route-42.6 km

Sheung Shui to KwunTong (Tsui Ping Road): via San Wan Road, San Fung Avenue, Po Wan Road, Po Shek Wu Road, Jockey Club Road, Sha Tau Kok Road, Luen On Street, Luen Wo Hui Bus Terminus, Wo Mun Street, Leun On Street, Sha Tau Kok Road, San Wan Road, Jockey Club Road, Pak Wo Road, Wah Ming Road, Lui Ming Road, Wah Ming Bus Terminus, Lui Ming Road, Wai Ming Street, Pak Wo Road, Yat Ming Road, Wah Ming Road, Wo Hing Road, Tai Wo Service Road West, Lam Kam Interchange, Tolo Highway, \*(Tai Oi Road, Sha Tin Road, Lion Rock Tunnei Road), Lion Rock Tunnel, Lung Cheung Road, Po Kong village Road Interchange, Po Kong Village Road, Choi Hung Road, Choi Hung Road, Choi Hung Road, Kwun Tong Road and Tsui Ping Road.

\*Journeys may be diverted via Tai Po Road, Lion Rock Tunnel Road, Che Kung Miu Road, Hung Mui Kuk Road and Lion Rock Tunnel Road non-stop depending on traffic condition.

Kwun Tong (Tsui Png Road) to Sheung Shui: via Tsui Ping Road, Lei Yue Mun Road, Wai Fat Street, Cha Kwo Ling Road, Lei Yue Mun Road, Kwun Tong Road, Lung Cheung Road, Hammmer Hill Road, Choi Hung Road, Po Kong Village Road, Lung Cheung Road, Lion Rock Tunnel, Lion Rock Tunnel Road, Sha Tin Road, Tai Po Road, Tolo Highway, Lam Kam Interchange, Tai Wo Service Road West, Wo Hing Road, Lui Ming Road, Wah Ming Bus Terminus, Lui Ming Road, Wai Ming Street, Pak Wo Road, Yat Ming Road, Pak Wo Road, Jockey Club Road, San Wan Road, Sha Tau Kok Road, Luen On Street, Luen Wo Hui Bus Terminus, Wo Mun Street, Luen On Street, Sha Tau Kok Road, Jockey Club Road, Po Shek Wu Road, Po Wan Road, San Fung Aveune and San Wan Road.

Timetable

From Sheung Shui

5.30 a.m. - 12.25 a.m.

From Kwun Tong (Tsui Ping Road) Frequency minutes

Mondays to Saturdays

5.40 a.m. - 12.30 a.m.

10/25

\*Additional special trip, Route No. 70P, operating from Sheung Shui to Kwun Tong omitting Luen Wo Hui are arranged at 6.50 a.m., 7.15 a.m. and 7.40 a.m. on weekdays except public holidays.

From Kwun Tong From Sheung Shui Frequency (Tsui Ping Road) minutes Sundays and Public Holidays 5.30 a.m. - 12.15 a.m.

5.55 a.m. - 12.30 a.m.

10/25

Faretable

Outward Inward Kwun Tong (Tsui Ping Road) Sheung Shui \$9.10 After Lion Rock Tunnel \$9.10 Wo Hing Tsuen \$9.10 \$2.80 Sheung Shui \$9.10 \$3.80 Kwun Tong (Tsui Ping Road)

Below scale fare authorized under section 13(4)(b), Public Bus Services Ordinance

Journey time

85 minutes

## New Territories Rural Route No. 71A

Route-2.5 km

Fu Heng to Tai Po KCR Station: via Chung Nga Road, Nam Wan Road and Tai Po KCR Station Bus Terminus access road.

Tai Po KCR Station to Fu Heng: via Tai Po KCR Station Bus Terminus access road, Nam Wan Road and Chung Nga Road.

Timetable

From Fu Heng From Tai Po KCR Station Frequency minutes 5.45 a.m. - 12.00 midnight 6.00 a.m. - 12.07 a.m.7/15

Faretable

\$2.20 per single journey

Journey time

13 minutes

### New Territories Rural Route No. 71B

Route-2.3 km

Tai Po Central to Fu Heng (Circular): via On Po Road, Nam Wan Road, Chung Nga Road, Fu Heng Bus Terminus, Chung Nga Road, Nam Wan Road and On Po Road.

Timetable

From Tai Po Central Freauency minutes

5.45 a.m. - 12.30 midnight

6/15

Faretable

\$1.00 per single journey (Tai Po Central to Fu Heng - \$1.00) (Fu Heng to Tai Po Central - \$1.00)

Below scale fare authorized under section 13(4)(b), Public Bus Services Ordinance

Journey time

### New Territories Rural Route No. 71K

Route-14.8 km

Tai Wo to Tai Po Market (Circular): via Road L6, Ting Kok Road, Tai Po Tai Wo Road, Ting Tai Road, Ting Kok Road, On Chee Road, Tai Po Central Bus Terminus, On Po Road, Nam Wan Road, Chung Nga Road, Fu Heng Bus Terminus, Chung Nga Road, Nam Wan Road, On Po Road, Fu Shin Bus Terminus, On Po Road, Nam Wan Road, Plover Cove Road, Estate Road L4, Kwong Wang Street, Tai Po Road Yuen Chau Tsai, Nam Wan Road, Wan Tau Street, Heung Sze Wui Street, Po Heung Street, Nam Shing Street, On Fu Road, Kwong Fuk Road, Tai Po Road, Yuen Chau Tsai, Kwong Wang Street, Estate Road L4, Plover Cove Road, Nam Wan Road, On Po Road, Fu Shin Bus Terminus, On Po Road, Nam Wan Road, Chung Nga Road, Fu Heng Bus Terminus, Chung Nga Road, Nam Wan Road, On Po Road, Tai Po Central Bus Terminus, On Chee Road, Ting Kok Road, Ting Tai Road, Tai Po Tai Wo Road and Road L6.

Timetable

From Tai Wo

6.00 a.m. – 12.30 a.m. 10/20

Frequency minutes

**Faretable** 

\$2.70 per single journey (Tai Wo to Tai Po Market — \$2.70) (Wan TauTong to Tai Wo — \$2.70)

Below scale fare authorized under section 13(4)(b), Public Bus Services Ordinance

Journey time 55 minutes

#### New Territories Rural Route No. 71S

## Route-3.3 km

Fu Shin to Kwong Fuk: via On Po Road, Nam Wan Road, Tai Po KCR Station Bus Terminus access road, Tai Po KCR Station Bus Terminus, Tai Po KCR Station Bus Terminus access road, Nam Wan Road, Plover Cove Road and Estate Road L4.

Kwong Fuk to Fu Shin: via Estate Road L4, Kwong Wang Street, Tai Po Road Yuen Chau Tsai, Nam Wan Road, Tai Po KCR Station Bus Terminus access road, Tai Po KCR Station Bus Terminus, Tai Po KCR Station Bus Terminus access road, Nam Wan Road and On Po Road.

Timetable

From Fu Shin From Kwong Fuk Frequency minutes

Sundays and Public Holidays

6.30 a.m. – 12.08 a.m. 6.30 a.m. – 12.08 a.m. 8/15

Faretable

\$2.40 per single journey

Journey time

## New Territories Urban Route No. 72

Route-26.4 km

Tai Wo to Tai Kok Tsui: via Road L6, Ting Kok Road, On Chee Road, On Cheung Road, Po Heung Bridge, Po Heung Street, Kwong Fuk Road, Tai Po Road, Yuen Wo Road, Tam Kon Po Street, Sha Tin Centre Street, Pak Hok Ting Street, Sha Tin Centre Street, Tai Po Road, Castle Peak Road, Yen Chow Street, Lai Chi Kok Road, Shanghai Street, Argyle Street, Cherry Street, Cherry Street Underpass and Roundabout.

Tai Kok Tsui to Tai Wo: via Roundabout, Cherry Street Underpass, Tai Kok Tsui Road, unnamed road, Cherry Street, Argyle Street, Reclamation Street, Mong Kok Road, Nathan Road, Lai Chi Kok Road, Wong Chuk Street, Tai Po Road, Sha Tin Centre Street, Sha Tin Central Bus Terminus, Sha Tin Centre Street, Wang Pok Street, Yuen Wo Road, Tai Po Road, Kwong Fuk Road, Po Heung Street, Po Heung Bridge, On Cheung Road, On Chee Road, Ting Kok Road, Tai Po Tai Wo Road and Road L6.

## Timetable

From Tai Wo	From Tai Kok Tsui	Frequency minutes
	Mondays to Saturdays	
5.50 a.m 11.25 p.m.	6.00 a.m. – 12.00 midnight	18/30
	Sundays and Public Holidays	
5.50 a.m 11.20 p.m.	6.00 a.m 11.55 p.m.	18/30

Faretable	
Inward	Outward
Tai Wo	Tai Kok Tsui
\$5.40 Tai Po Road (North Kowloon	\$5.40 Cheung Shue Tan
Magistracy)	\$5.40 \$3.20 Tai Wo
\$5.30 \$3.80 Tai Kok Tsui	
Journey time	

### New Territories Urban Route No. 72A

Route-20.2 km

75 minutes

Tai Wai to Tai Po Industrial Estate: via Mei Tin Road, Chik Fai Street, Tai Wai Road, Mei Tin Road, Tai Po Road, Lion Rock Tunnel Road, Tai Chung Kiu Road, Sha Tin Rural Committee Road, Yuen Wo Road, Tai Po Road, Kwong Fuk Road, Po Heung Street, Po Heung Bridge, Tai Po Tai Wo Road, Ting Kok Road, Dai Fat Street, Dai Wang Street, Dai Fu Street, Dai Cheong Street, Dai Kwai Street, Dai Hei Street and Dai King Street.

Tai Po Industrial Estate to Tai Wai: via Dai King Street, Dai Hei Street, Dai Kwai Street, Dai Cheong Street, Dai Fu Street, Dai Wang Street, Dai Fat Street, Ting Kok Road, Tai Po Tai Wo Road, Po Heung Bridge, Po Heung Street, Kwong Fuk Road, Tai Po Road, Yuen Wo Road, Sha Tin Rural Committee Road, Tai Chung Kiu Road, Lion Rock Tunnel Road, Tai Po Road, Tai Wai Road and Mei Tin Road.

### Timetable

From Tai Wai	From Tai Po Industrial Estate	Frequency minutes	
5.30 a.m 11.30 p.m.	5.30 a.m 11.30 p.m.	20/35	

\$4.80 per single journey (Tai Wai to/from Cheung Shue Tan - \$3.20) (Cheung Shue Tan to/from Tai Po Industrial Estate - \$3,20) (Kwong Fuk to Tai Po Industrial Estate - \$2.80)

Journey time 55 minutes

# New Territories Express Route No. 72X

Route-23.7 km

Tai Po Central to Tai Kok Tsui: viz On Chee Road, On Cheung Road, Po Heung Bridge, Po Heung Street, Kwong Fuk Road, Tai Po Road, Yuen Chau Tsai, Tolo Highway, \*(Tai Po Road, Sha Tin Road, Lion Rock Tunnel Road,) Lion Rock Tunnel, Waterloo Road, Argyle Street, Cherry Street, Cherry Street Underpass and Roundabout.

\*Journeys may be diverted via Tai Po Road, Lion Rock Tunnel Road, Che Kung Miu Road, Hung Mui Kuk Road and Lion Rock Tunnel Road non-stop depending on traffic condition.

Tai Kok Tsui to Tai Po Central: via Roundabout, Cherry Street Underpass, Tai Kok Tsui Road. unnamed road, Cherry Street, Argyle Street, Reclamation Street, Mong Kok Road, Sai Yeung Choi Street, Argyle Street, Waterloo Road, Lion Rock Tunnel, Lion Rock Tunnel Road, Sha Tin Road, Tai Po Road, Tolo Highway, Tai Po Road Yuen Chau Tsai, Kwong Fuk Road, Po Heung Street, Po Heung Bridge, On Cheung Road and On Chee Road.

## Timetable

From Tai Po Central

From Tai Kok Tsui

Frequency minutes

5.35 a.m. -- 11.27 p.m.

6.17 a.m. – 12.30 a.m.

6/12

Faretable

Inward

Outward

Tai Po Central \$6.00 After Lion Rock Tunnel \$6.00 \$3.80 Tai Kok Tsui

\$6.00 Kwong Fuk \$6.00 \$2.80 Tai Po Central

Tai Kok Tsui

Journey time 55 minutes

## New Territories Rural Route No. 73

# Route—18.5 km

Choi Yuen to Tai Po Industrial Estate: via Choi Yuen Estate access road, Choi Yuen Road, Po Shek Wu Road, Jockey Club Road, Sha Tau Kok Road, Luen On Street, Luen Wo Hui Bus Terminus, Wo Mun Street, Luen On Street, Sha Tau Kok Road, San Wan Road, Jockey Club Road, Pak Wo Road, slip road, Wo Hing Road, Tai Wo Service Road West, Lam Kam Interchange, Tai Po Road Tai Wo Road L6, Tai Wo Bus Terminus, Road L6, Ting Kok Road, Tai Po Tai Wo Road, Po Heung Bridge, Po Heung Street, Nam Shing Street, On Fu Road, Po Yick Street, Po Heung Street, Po Heung Bridge, Tai Po Tai Wo Road, Ting Kok Road, Dai Kwai Street, Dai Fu Street and Dai Cheong Street.

Tai Po Industrial Estate to Choi Yuen: via Dai Kwai Street, Ting Kok Road, Tai Po Tai Wo Road, Po Heung Bridge, Po Heung Street, Nam Shing Street, On Fu Road, Po Yick Street, Po Heung Street, Po Heung Bridge, Tai Po Tai Wo Road, Ting Kok Road, Road L6, Tai Po Road Tai Wo, Lam Kam Interchange, Tai Wo Service Road West, Wo Hing Road, slip road, Pak Wo Road, Jockey Club Road, San Wan Road, Sha Tau Kok Road, Luen On Street, Luen Wo Hui Bus Terminus, Wo Mun Street, Luen On Street, Sha Tau Kok Road, Jockey Club Road, Po Shek Wu Road, Choi Yuen Road and Choi Yuen Estate access road.

Timetable

From Choi Yuen From Tai Po Industrial Estate Frequency minutes

5.50 a.m. – 10.45 p.m.

6.03 a.m. - 11.07 p.m.

16/30

Faretable

Below scale fare authorized under section 13(4)(b), Public Bus Services Ordinance

Estate

Journey time 55 minutes

## New Territories Urban Route No. 73A

Route---30.8 km

Choi Yuen to Yuen Chau Kok: via Choi Yuen Estate access road, Choi Yuen Road, Po Shek Wu Road, Jockey Club Road, Sha Tau Kok Road, Luen On Street, Luen Wo Hui Bus Terminus, Wo Mun Street, Luen On Street, Sha Tau Kok Road, San Wan Road, Jockey Club Road, Pak Wo Road, Wah Ming Road, Lui Ming Road, Wah Ming Bus Terminus, Lui Ming Road, Wai Ming Street, Pak Wo Road, Yat Ming Road, Wah Ming Road, Wo Hing Road, Tai Wo Service Road West, Lam Kam Interchange, Tai Po Road (Tai Wo), Road L6, Tai Wo Bus Terminus, Road L6, Ting King Road, Tai Po Tai Wo Road, Po Heung Bridge, Po Heung Street, Kwong Fuk Road, Tai Po Road, Yuen Wo Road, Fo Tan Road, Shan Mei Street, Fo Tan Bus Terminus, Shan Mei Street, Fo Tan Road, Tai Chung Kiu Road, Siu Lek Yuen Road, Ngan Shing Street and Chap Wai Kon Street.

Yuen Chan Kok to Choi Yuen: via Chap Wai Kon Street, Ngan Shing Street, Sin Lek Yuen Road, Tai Chung Kiu Road, Fo Tan Road, Shan Mei Street, Fo Tan Bus Teminus, Shan Mei Street, Fo Tan Road, Yuen Wo Road, Tai Po Road, Kwong Fuk Road, Po Heung Street, Po Heung Bridge, Tai Po Tai Wo Road, Ting Kok Road, Road L6, Tai Po Road, (Tai Wo), Lam Kam Interchange, Tai Wo Service Road West, Wo Hing Road, Lui Ming Road, Wah Ming Bus Terminus, Lui Ming Road, Wai Ming Street, Pak Wo Road, Yat Ming Road, Pak Wo Road, Jockey Club Road, San Wan Road, Sha Tau Kok Road, Luen On Street, Luen Wo Hui Bus Terminus, Wo Mun Street, Luen On Street, Sha Tau Kok Road, Jockey Club Road, Po Shek Wu Road, Choi Yuen Road and Choi Yuen Estate access road.

Timetable

From Choi Yuen

From Yuen Chau Kok

Frequency minutes

Mondays to Saturdays

5.50 a.m. - 12.18 p.m.

5.50 a.m. - 12.15 a.m.

20/30

One additional trip is operated from the bus stop on Wo Hing Road outside Wo Hing Tsuen to Choi Yuen at 6.25 a.m. from Monday to Saturday except Public Holidays.

Faretable

Inward

Outward

Choi Yuen \$6.00 Tai Po Road J/W Lam Kam Road \$6.00 \$4.30 Yuen Chau Kok

\$6.00 Cheung Shue Tan \$6.00 \$3.50 Wo Hing Tsuen \$6.00 \$3.50 \$2.80 Choi Yuen

Yuen Chau Kok

Journey time 77 minutes

### New Territories Rural Route No. 73K

Route-4.8 km

Sheung Shui to Man Kam To (San Uk Ling): via San Wan Road, San Fung Avenue, Po Wan Road, Po Shek Wu Road, Jockey Club Road and Man Kam To Road.

Man Kam To (San Uk Ling) to Sheung Shui: via Man Kam To Road, Jockey Club Road, Po Shek Wu Road, Po Wan Road, San Fung Avenue and San Wan Road.

Timetable

From Sheung Shui

From Man Kam To

Frequency

minutes

5.50 a.m. - 9.36 p.m.

6.08 a.m. - 9.54 p.m.

18/35

Faretable

\$2.20 per single journey

Journey time

14 minutes

### New Territories Express Route No. 73X

Route-25.0 km

Fu Shin to Tsuen Wan Ferry: via On Po Road, Tai Po Central Bus Terminus, On Chee Road, On Cheung Road, Po Heung Bridge, Po Heung Street, Kwong Fuk Road, Nam Wan Road, Plover Cove Road, Road L4, Kwong Wang Street, Tai Po Road Yuen Chau Tsai, Tolo Highway, Tai Po Road, Shing Mun Tunnels Road, Sing Mun Tunnels, Wo Yi Hop Interchange, Wo Yi Hop Road, Cheung Wing Road, Cheung Wing Road Gyratory, Castle Peak Road and Tai Ho Road.

Tsuen Wan Ferry to Fu Shin: via Tai Ho Road, Castle Peak Road, Cheung Wing Road Gyratory, Cheung Wing Road, Wo Yi Hop Road, Wo Yi Hop Interchange, Shing Mun Tunnels, Shing Mun Tunnels Road, Tai Po Road, Tolo Highway, Tai Po Road Yuen Chau Tsai, Kwong Fuk Road, Po Heung Street, Po Heung Bridge, On Cheung Road, On Chee Road, Tai Po Central Bus Terminus and On Po Road.

Timetable

From Fu Shin

From Tsuen Wan Ferry

Frequency minutes

5.20 a.m. - 11.50 p.m.

5.50 a.m. - 12.15 midnight

5/15

\*Additional trips are operated from the bus stop at Kwong Fuk Estate to Tsuen Wan Ferry at 7.10 a.m., 7.30 a.m. and 7.50 a.m. from Mondays to Saturdays except Sundays and Public Holidays.

#### Faretable.

Inward

Outward

Fu Shin
\$6.00 After Shing Mun Tunnels
Bus Interchange
\$6.00 \$3.20 Tsuen Wan Ferry
\*No charge for boardings at Shing
Mun Tunnels Bus Interchange

Tsuen Wan Ferry \$6.00 Kwong Fuk \$6.00 \$2.80 Fu Shin \*Boardings at Shing Mun Tunnels Bus Interchange-\$1.20

Journey time
54 minutes

## New Territories Urban Route No. 74A

### Route-29.9 km

Tai Wo to Kwun Tong Ferry: via Road L6, Ting Kok Road, On Chee Road, On Cheung Road, Po Heung Bridge, Po Heung Street, Kwong Fuk Road, Wan Tau Street, Nam Wan Road, Tat Wan Road, Wan Tau Tong Estate Bus Terminus, Tat Wan Road, Nam Wan Road, Tai Po Road, Yuen Wo Road, Fo Tan Road, \*(Tai Chung Kiu Road, Lion Rock Tunnel Road), Lion Rock Tunnel, Lung Cheung Road, Po Kong Village Road Interchange, Po Kong Village Road, Choi Hung Road, Choi Hung access road, Prince Edward Road East, Kwun Tong Road, Hoi Yuen Road and Kwun Tong Ferry Concourse access road.

\*Journeys may be diverted via Tai Chung Kiu Road, Che Kung Miu Road, Hung Mui Kuk Road and Lion Rock Tunnel Road non-stop during 7.30 a.m. to 9.30 a.m. and during 4.00 p.m. to 7.00 p.m. on days except Sundays and Public Holidays depending on traffic condition.

Kwun Tong Ferry to Tai Wo: via Wai Yip Street, King Yip Street, \*(Cha Kwo Ling Road, Lei Yue Mun Road, ) Kwun Tong Road, Lung Cheung Road, Hammer Hill Road, Choi Hung Road, Po Kong Village Road, Lung Cheung Road, Lion Rock Tunnel, Lion Rock Tunnel Road, Tai Chung Kiu Road, Fo Tan Road, Yuen Wo Road, Tai Po Road, Nam Wan Road, Tat Wan Road, Wan Tau Tong Estate Bus Terminus, Tat Wan Road, Nam Wan Road, Wan Tau Street, Heung Sze Wui Street, Po Heung Street, Po Heung Bridge, On Cheung Road, On Chee Road, Ting Kok Road, Tai Po Tai Wo Road and Road L6.

\*Journeys may be diverted to operate via Shing Yip Street and Hoi Yuen Road during the following periods depending on traffic conditiotion: (i) between 7.00 a.m. and 9.30 a.m., (ii) after 6.00 p.m. and (iii) the whole day on Sundays and Public Holidays.

Timetable

From Tai Wo

From Kwun Tong Ferry

Frequency minutes

5.50 a.m. -- 11.05 p.m.

5.50 a.m. - 11.05 p.m.

15/30

Faretable

Inward

Outward

Tai Wo \$6.00 Belair Gardens \$6.00 \$3.80 Kwun Tong Ferry Kwun Tong Ferry \$6.00 Cheung Shue Tan \$6.00 \$3.20 Tai Wo Journey time 80 minutes

### New Territories Rural Route No. 74K

Route—8.2 km

Sam Mun Tsai to Tai Po KCR Station: via Sam Mun Tsai Road, Ting Kok Road, Nam Wan Road, On Po Road, Tai Po Central Bus Terminus, On Chee Road, On Cheung Road, Po Heung Bridge, Po Heung Street, Nam Shing Street, On Fu Road, Kwong Fuk Road, Nam Wan Road and Tai Po KCR Station Bus Terminus access road

Tai Po KCR Station to Sam Mun Tsai: via Tai Po KCR Station Bus Terminus access road, Nam Wan Road, Kwong Fuk Road, Wan Tau Street, Heung Sze Wui Street, Po Heung Street, Po Heung Bridge, On Cheung Road, On Chee Road, Tai Po Central Bus Terminus, On Po Road, Nam Wan Road, Ting Kok Road and Sam Mun Tsai Road.

#### Timetable

From Sam Mun Tsai	From Tai Po KCR Station	Frequency minutes
6.30 a.m. – 9.32 p.m.	6.30 a.m. – 9.32 p.m.	26
4.00 p.m. – 7.02 p.m.	4.00 p.m. – 7.02 p.m.	26

### Faretable

\$2.80 per single journey

Approved for carriage of baggage and goods exceeding 4.5 kg but not exceeding 4.5 kg in weight

Journey time

21 minutes

## New Territories Special Services Route No. 74R

Route-33.3 km

Lam Tin MTR Station to Wo Hop Shek: via Lei Yue Mun Road, Kai Tin Road roundabout, Lei Yue Mun Road, Kwun Tong Road, Lung Cheung Road, Lion Rock Tunnel, Lion Rock Tunnel Road, Sha Tin Road, Tai Po Road Shatin, Tolo Highway, Lam Kam Interchange, Tai Po Road Fanling, Wo Hop Shek Interchange, Pak Wo Road, Wah Ming Road and Road W100.

We Hop Shek to Lam Tin MTR Station: via Road W100, Wah Ming Road, Pak We Road, We Hop Shek Interchange, Tai Po Road Fanling, Lam Kam Interchange, Tolo Highway, Tai Po Road Shatin, Sha Tin Road, Lion Rock Tunnel Road, Lion Rock Tunnel, Lung Cheung Road, Po Kong Village Road, Choi Hung Road, Choi Hung access road, Prince Edward Road East, Kwun Tong Road and Lei Yue Mun Road.

### Timetable

From Lam Tin MTR Station From Wo Hop Shek Frequency minutes

Operated on the occasion of Ching Ming and Chung Yeung Festivals only

7.00 a.m. – 4.30 p.m. 8.00 a.m. – 5.30 p.m. 7/14

Service may be cancelled or curtailed at short notice Frequency may be adjusted to suit traffic requirements

Faretable

\$10.00 per single journey

Journey time 60 minutes

# New Territories Express Route No. 74X

### Route-24.0 km

Tai Po Central to Kwun Tong Ferry: via On Chee Road, On Cheung Road, Po Heung Bridge. Po Heung Street, Kwong Fuk Road, Tai Po Road Yuen Chau Tsai, Tolo Highway, \*(Tate's Cairn Highway,) Tate's Cairn Tunnel, Hammer Hill Road, roundabout, Hammer Hill Road, Choi Hung Road, roundabout, Choi Hung access road, Prince Edward Road East, Kwun Tong Road, Hoi Yuen Road and Kwun Tong Ferry concourse access road.

\*Journeys may be diverted via Tate's Cairn Highway, Siu Lek Yuen Road and Tate's Cairn Highway depending on traffic condition.

Kwun Tong Ferry to Tai Po Central: via Wai Yip Street, King Yip Street, \*(Cha Kwo Ling Road, Lei Yue Mun Road) Kwun Tong Road, Lung Cheung Road, Hammer Hill Road, roundabout, Choi Hung Road, Choi Hung Temporary Transport Terminus, Choi Hung Road, Hammer Hill Road, Fung Tak Road, Lung Poon Street, Tai Hom Road, Tate's Cairn Tunnel, Tate's Cairn Highway, Tolo Highway, Tai Po Road Yuen Chau Tsai, Kwong Fuk Road, Po Heung Street, Po Heung Bridge, On Cheung Road and On Chee Road.

\*Journeys may be diverted to operate via Shing Yip Street and Hoi Yuen Road during the following periods depending on traffic condition: (i) between 7.00 a.m. and 9.30 a.m., (ii) after 6.00 p.m. and (iii) the whole day on Sundays and Public Holidays.

#### Timetable

From Tai Po Central

From Kwun Tong Ferry

Frequency minutes

## Mondays to Saturdays

5.30 a.m. - 12.10 a.m.

5.50 a.m. - 12.10 a.m.

4/15

Additional trips are operated from the bus stop at Kwong Fuk Estate to Kwun Tong Ferry Bus Terminus at 7.30 and 7.50 a.m. and 8.10 a.m.

One special trip is operated from Wan Tan Tong Terminus to Kwun Tong Ferry Bus Terminus at 7.05 a.m.

## Sundays and Public Holidays

5.40 a.m. - 12.00 midnight

5.50 a.m. - 12.15 a.m.

4/15

## Faretable

Non Air-conditioned bus service

Inward

Outward

Tai Po Central \$6.00 After Tate's Caim Tunnel \$6.00 \$3.80 Kwun Tong Ferry

\$6.00 Kwong Fuk \$6.00 \$2.80 Tai Po Central

Kwun Tong Ferry

Kwun Tong Ferry

Air-conditioned bus service

Inward

Outward

Tai Po Central \$8.50 After Tate's Cairn Tunnel \$8.50 \$4.80 Kwun Tong Ferry

\$8.50 Kwong Fuk \$8.50 \$3.80 Tai Po Central

Below scale fare authorized under section 13(4)(b), Public Bus Services Ordinance

Journey time

## New Territories Rural Route No. 75K

Route-11.6 km

Tai Mei Tuk to Tai Po KCR Station: via Ting Kok Road, Dai Kwai Street, Dai Fu Street, Dai Wang Street, Dai Fat Street, Ting Kok Road, Tai Po Tai Wo Road, Po Heung Bridge, Po Heung Street, Kwong Fuk Road, Wan Tau Street, Nam Wan Road and Tai Po KCR Station Bus Terminus access road.

Tai Po KCR Station to Tai Mei Tuk: via Tat Wan Road, Nam Wan Road, Wan Tau Street, Heung Sze Wui Street, Po Heung Street, Po Heung Bridge, Tai Po Tai Wo Road, Ting Kok Road, Dai Fat Street, Dai Wang Street, Dai Fu Street, Dai Kwai Street, Ting Kok Road and Tai Mei Tuk Public Transport Terminus access road.

Timetable

From Tai Mei Tuk	From Tai Po KCR Station	Frequency minutes
	Mondays to Saturdays	
5.30 a.m 11.11 p.m.	6.05 a.m. – 11.34 p.m.	13/25
	Sundays and Public Holidays	
5.30 a.m 11.12 p.m.	6.05 a.m 11.32 p.m.	13/25

Faretable

\$3.30 per single journey

(Tai Po Industrial Estate to Tai Po KCR Station - \$2.80)

Approved for carriage of baggage and goods exceeding 4.5 kg but not exceeding 45 kg in weight

Journey time

32 minutes

## New Territories Express Route No. 75X

Route-25.6 km

Fu Shin to Kowloon City Ferry: via On Po Road, Tai Po Central Bus Terminus, On Chee Road, On Cheung Road, Po Heung Bridge, Plover Cove Road, Estate Road L4. Kwong Wang Street, Tai Po Road Yuen Chau Tsai, Tolo Highway, \*(Tate's Cairn Highway,) Tate's Cairn Tunnel, Hammer Hill Road, roundabout, Hammer Hill Road, Choi Hung Road, Po Kong Village Road, Lung Cheung Road, Fung Mo Street, Fu Mei Street, Junction Road, Prince Edward Road West, Ma Tau Chung Road, Ma Tau Wai Road, Chi Kiang Street, To Kwa Wan Road and San Ma Tau Street.

\*Journeys may be diverted via Tate's Cairn Highway, Siu Lek Yuen Road and Tate's Cairn Highway dependieng on traffic condition.

Kowloon City Ferry to Fu Shin: via San Ma Tau Street, To Kwa Wan Road, Ma Tau Wai Road, San Lau Street, Chatham Road, Ma Tau Wai Road, Ma Tau Chung Road, Prince Edward Road West, Junction Road, Fu Mei Street, Fung Mo Street, Lung Cheung Road, Tate's Cairn Tunnel, Tate's Cairn Highway, Tolo Highway, Tai Po Road Yuen Chau Tsai, Kwong Fuk Road, Po Heung Street, Po Heung Bridge, On Cheung Road, On Chee Road, Tai Po Central Bus Terminus and On Po Road.

Timetable

From Fu Shin From Kowloon City Ferry Frequency minutes

5.30 a.m. - 12.15 a.m. 5.50 a.m. - 12.15 a.m.

8/20

Non Air-conditioned bus service

Inward	Outward
Fu Shin	Kowloon City Ferry
\$6.00 After Tate's Cairn Tunnel	\$6.00 Kwong Fuk
\$6.00 \$3.80 Kowloon City Ferry	\$6.00 \$2.80 Fu Shin

Air-conditioned bus service

Outward
Cowloon City Ferry

ru Şnin	Rowidon City Ferry
\$8.50 After Tate's Cairn Tunnel	\$8.50 Kwong Fuk
\$8.50 \$4.50 Kowloon City Ferry	\$8.50 \$3.80 Fu Shin
Below scale fare authorized under section	13(4)(b), Public Bus Services Ordinance

Journey time 65 minutes

. . . .

## New Territories Rural Route No. 76K

#### Route-20.6 km

Wah Ming to Yuen Long (West): via Lui Ming Road, Wai Ming Street, Pak Wo Road, Choi Yuen Road, Po Shek Wu Road, Fan Kam Road, Castle Peak Road, Kwu Tung Road, Castle Peak Road, San Tam Road, Castle Peak Road, Pok Oi Interchange, Castle Peak Road and Kik Yeung Road.

Yuen Long (West) to Wah Ming: via Kik Yeung Road, Castle Peak Road, Long Yat Road, Castle Peak Road, Pok Oi Interchange, Castle Peak Road, Fan Kam Road, Po Shek Wu Road, Choi Yuen Road, Pak Wo Road, Yat Ming Road, Wah Ming Road and Lui Ming Road.

## Timetable

From Wah Ming	From Yuen Long (West)	Frequency minutes
	Mondays to Saturdays	
6.00 a.m 10.55 p.m.	5.54 a.m 10.55 p.m.	15/28
	Sundays and Public Holidays	
6.00 a.m 10.55 p.m.	5.54 a.m. – 10.55 p.m.	17/30

### Faretable

	Inward		Outward
Wah Ming		Yuen Long	(West)
\$4.80 Sheung	Shui KCR Station	\$3.00 Ma	i Po
\$4.80 \$3.30	Mai Po	\$4.30 \$3.3	30 Sheung Shui KCR Station
\$4.80 \$4.30	\$3.00 Yuen Long (West)	\$4.80 \$4.3	80 \$3.00 Wah Ming

Journey time
55 minutes

### New Territories Rural Route No. 77K

### Route-21.1 km

Cheung Wah to Yuen Long (West): via Cheung Wah Estate access road, San Wan Road, Sha Tau Kok Road, Luen On Street, Luen Wo Hui Bus Terminus, Wo Mun Street, Luen On Street, Sha Tau Kok Road, Jockey Club Road, Lung Sum Avenue, Lung Wan Street, San Wah Road, San Fung Avenue, Po Wan Road, Po Shek Wu Road, Fan Kam Road, Kam Tin Road, Castle Peak Road, Pok Oi Interchange, Castle Peak Road and Kik Yeung Road.

Yuen Long (West) to Cheung Wah: via Kik Yeung Road, Castle Peak Road, Long Yat Road, Castle Peak Road, Pok Oi Interchange, Castle Peak Road, Kam Tin Road, Fan Kam Road, Po Shek Wu Road, Po Wan Road, San Fung Avenue, Lung Sum Avenue, Jockey Club Road, Sha Tau Kok Road, Luen On Street, Luen Wo Hui Bus Terminus, Wo Mun Street, Luen On Street, Sha Tau Kok Road, San Wan Road and Cheung Wah Estate access road.

## Timetable

From Cheung Wah From Yuen Long (West) Frequency minutes

6.06 a.m. - 11.00 p.m. 6.06 a.m. - 11.00 p.m. 14/25

### Faretable

Cheung Wah \$3.30 Sheung Shui \$3.80 \$3.30 Wang Tao Shan

\$4.80 \$4.30 \$3.30 Yuen Long (West)

Inward

Journey time 65 minutes

# New Territories Rural Route No. 78K

### Route-15.5 km

Sheung Shui to Sha Tau Kok: via San Wan Road, San Fung Avenue, Po Wan Road, Po Shek Wu Road, Tai Po Road Fanling, So Kwun Po Road, San Wan Road, Fanling KCR Station Forecourt, Sha Tau Kok Road, Luen On Street, Luen Wo Hui Bus Terminus, Wo Mun Street, Luen On Street, Sha Tau Kok Road and Shun Lung Street.

Sha Tau Kok to Sheung Shui: via Shun Lung Street, Sha Tau Kok Road, San Wan Road, Fanling KCR Station Forecorut, San Wan Road, So Kwun Po Road, Tai Po Road Fanling, Po Shek Wu Road, Po Wan Road, San Fung Avenue and San Wan Road.

### Timetable

From Sheung Shui	From Sha Tau Kok	Frequency minutes
	Mondays to Saturdays	
5.40 a.m 10.27 p.m.	5.51 a.m 11.04 p.m.	20/35
	Sundays and Public Holidays	
5.40 a.m 10,26 p.m.	5.51 a.m. – 11.03 p.m.	20/35

## Faretable

2717722 0	
Sheung Shui	Sha Tau Kok
\$4.30 Luen Wo Hui	\$4.30 Hung Leung
\$4.30 \$3.30 Hung Leng	\$4.30 \$3.30 Luen Wo Hui
\$4,30 \$3.30 \$2.40 Sha Tau Kok	\$4.30 \$3.30 \$2.40 Sheung Shui

Approved for carriage of baggage and goods exceeding 4.5 kg but not exceeding 45 kg in weight

Outward

Journey time

#### New Territories Rural Route No. 79K

Route—10.4 km

Sheung Shui to Ta Kwu Ling: via San Wan Road, San Fung Avenue, Po Wan Road, Po Shek Wu Road, Jockey Club Road, Sha Tau Kok Road, Luen On Street, Luen Wo Hui Bus Terminus, Wo Mun Street, Luen On Street, Sha Tau Kok Road and Ping Che Road.

Ta Kwu Ling to Sheung Shui: via Ping Che Road, Sha Tau Kok Road, Jockey Club Road, Po Shek Wu Road, Po Wan Road, San Fung Avenue and San Wan Road.

### Timetable

From Sheung Shui	From Ta Kwu Ling	Frequency minutes
	Mondays to Saturdays	
6.00 a.m 10.05 p.m.	6.00 a.m 10.30 p.m.	20/35
	Sundays and Public Holidays	
6.30 a.m 10.00 p.m.	6.30 a.m 10.30 p.m.	30/60

### Faretable

\$3.30 per single journey

Approved for carriage of baggage and goods exceeding 4.5 kg but not exceeding 45 kg in weight

Journey time

30 minutes

### New Territories Urban Route No. 80

# Route-15.3 km

Mei Lam to Kwun Tong Ferry: via Mei Lam Estate access road, Mei Tin Road, (Che Kung Miu Road, Hin Keng Street, Fu Kin Street, Tin Sam Street)\* Hung Mui Kuk Road, Lion Rock Tunnel Road, Lion Rock Tunnel, Lung Cheung Road, Tai Hom Road, Lung Cheung Road, flyover, Kwun Tong Road, Hoi Yuen Road and Kwun Tong Ferry Concourse access road.

\*Journeys are diverted to omit Che Kung Miu Road, Hin Keng Street, Fu Kin Street and Tin Sam Street between 6.54 a.m. and 8.51 a.m. from Mondays to Saturdays except public holidays.

Kwun Tong Ferry to Mei Lam: via Wai Yip Street, King Yip Street, (Cha Kwo Ling Road, Lei Yue Mun Road,)\* Kwun Tong Road, Lung Cheung Road, Lion Rock Tunnel, Lion Rock Tunnel Road, Hung Mui Kuk Road, (Tin Sam Street, Fu Kin Street, Hin Keng Street, Che Kung Miu Road,)\*\* Mei Tin Road, Chik Fai Street, Tai Wai Road, Mei Tin Road and Mei Lam Estate access road.

- \* Journeys may be diverted to operate via Shing Yip Street and Hoi Yuen Road during the following periods depending on traffic condition: (i) between 7.00 a.m. and 9.30 a.m., (ii) after 6.00 p.m. and (iii) the whole day on Sundays and public holidays.
- \*\*Journeys are diverted to omit Tin Sam Street, Fu Kin Street, Hin Keng Street and Che Kung Miu Road between 7.05 a.m. and 8.20 a.m. from Mondays to Saturdays except public holidays.

Timetable

From Mei Lam From Kwun Tong Ferry Frequency minutes

Mondays to Saturdays

5.45 a.m. – 11.37 p.m. 5.50 a.m. – 12.21 a.m.

5/20

Additional journeys are operated as Route No. 80P from Hin Keng Bus Terminus to Kwun Tong Ferry every 7 minutes during 6.53 a.m. to 8.59 a.m. and from Kwun Tong Ferry to Hin Keng Bus Terminus every 12 minutes during 7.00 a.m. to 8.12 a.m.

Sundays and Public Holidays

5.45 a.m. - 11.38 p.m.

5.50 a.m. - 12.23 a.m.

7/25

Faretable

Inward

Outward

Mei Lam \$4.10 After Lion Rock Tunnel Kwun Tong Ferry \$4.10 After Lion Rock Tunnel

\$4.10 \$3.80 Kwun Tong Ferry

\$4.10 \$3.20 Mei Lam

Journey time

49 minutes

## New Territories Urban Route No. 80K

Below scale fare authorized under section 13(4)(b), Public Bus Services Ordinance

### Route-7.4 km

Sun Chui to Yuen Chau Kok: via Chui Tin Street, Che Kung Miu Road, Tai Wai Bus Terminus, Mei Tin Road, Tai Po Road, Sha Tin Centre Street, Sha Tin Central Bus Terminus, Sha Tin Centre Street, Wang Pok Street, Yuen Wo Road, Fo Tan Road, Tai Chung Kiu Road, Siu Lek Yuen Road, Ngan Shing Street and Chap Wai Kon Street.

Yuen Chau Kok to Sun Chui: via Chap Wai Kon Street, Ngan Shing Street, Siu Lek Yuen Road, Tai Chung Kiu Road, Fo Tan Road, Yuen Wo Road, Sha Tin Rural Committee Road, Tai Po Road, Sha Tin Central Bus Terminus, Sha Tin Centre Street, Pak Hok Ting Street, Sha Tin Centre Street, Tai Po Road, Tai Wai Road, Mei Tin Road, Tai Wai Bus Teminus, Mei Tin Road, Che Kung Min Road and Chui Tin Street.

Timetable

From Sun Chui

From Yuen Chau Kok

Frequency minutes

5.44 a.m. - 12.00 midnight

5.44 a.m. - 12.00 midnight

7/12

Faretable

\$2.70 per single journey

Journey time

33 minutes

### New Territories Urban Route No. 80M

## Route-10.9 km

Sui Wo Court to Kowloon Tong MTR Station: via Sui Wo Court access road, Sui Wo Road, Shan Mei Street, Fo Tan Road, Yuen Wo Road, Tam Kon Po Street, Sha Tin Centre Street, Pak Hok Ting Street, Sha Tin Centre Street, Lion Roack Tunnel Road, Lion Rock Tunnel, Waterloo Road, Cornwall Street, Kent Road and Suffolk Road.

Kowloon Tong MTR Station to Sui Wo Court: via Suffolk Road, Waterloo Road, Lion Rock Tunnel, Lion Rock Tunnel Road, Sha Tin Centre Street, Sha Tin Central Bus Terminus, Sha Tin Centre Street, Wang Pok Street, Yuen Wo Road, Fo Tan Road, Shan Mei Street, Sui Wo Road and Sui Wo Court access road.

77	m	0	4.7	A.	14

From Sun Wo Court	From Kowloon Tong MTR Station	Frequency minutes
	Mondays to Saturdays	
5.45 a.m 12.15 a.m.	6.20 a.m. + 12.55 a.m.	5/15
	Sundays and Public Holidays	
5.45 a.m 12.15 p.m.	6,20 a,m 12.55 a.m.	8/15

Non air-conditioned bus services

\$3.20 per single journey

Air-conditioned bus services

\$4.50 per single journey

Below scale fare authorized under section 13(4)(b), Public Bus Services Ordinance

Journey time

36 minutes

## New Territories Special Route No. 80S

### Route-12.6 km

Sui Wo Court to Kowloon Tong MTR Station: via Sui Wo Court access road, Sui Wo Road, Shan Mei Street, Fo Tan Road, Yuen Wo Road, Sha Tin Rural Committee Road, Tai Po Road, Sha Tin Central Bus Terminus, Sha Tin Centre Street, Pak Hok Ting Street, Sha Tin Centre Street, Tai Po Road, Tai Wai Road, Mei Tin Road, Che Kung Miu Road, Tin Sam Street, Hung Mui Kuk Road, Lion Rock Tunnel Road, Lion Rock Tunnel, Waterloo Road, Cornwall Street, Kent Road and Suffolk Road.

Kowloon Tong MTR Station to Sui Wo Court: via Suffolk Road, Waterloo Road, Lion Rock Tunnel, Lion Rock Tunnel Road, Hung Mui Kuk Road, Tin Sam Street, Che Kung Miu Road, Mei Tin Road, Tai Po Road, Sha Tin Centre Street, Sha Tin Central Bus Terminus, Sha Tin Centre Street, Wang Pok Street, Yuen Wo Road, Fo Tan Road, Shan Mei Street, Sui Wo Road and Sui Wo Court access road.

## Timetable

From Sui Wo	From Kowloon Tong MTR Station	Frequency minutes
	Christmas Eve only	
12.25 a.m. – 4.15 a.m.	1.05 a.m 5.00 a.m.	5/20
	Lunar New Year only	
12.20 a.m 5.15 a.m.	1.00 a.m 6.00 a.m.	7/19

Frequency may be adjusted to suit traffic requirements

Faretable

7.10 per single journey

Journey time

## New Territories Express Route No. 80X

Route-14.8 km

Chua Shek to Kwun Tong Ferry: via Fung Shek Street, Shing Tin Street, Sha Tin Tau Road, Che Kung Miu Road, Tai Chung Kiu Road, Sha Kok Street, Jat Min Chuen Street, Sha Kok Street, (Sha Tin Wai Road, Tate's Cairn Tunnel,)\* Hammer Hill Road, roundabout, Hammer Hill Road, Choi Hung Road, roundabout, Choi Hung access road, Prince Edward Road East, Kwun Tong Road, Hoi Yuen Road and Kwun Tong Ferry Concourse access road.

\*Journeys may be diverted via Sha Tin Wai Road, Siu Lek Yuen Road and Tate's Cairn Tunnel depending on traffic condition.

Kwun Tong Ferry to Chun Shek: via Wai Yip Street, King Yip Street, (Cha Kwo Ling Road, Lei Yue Mun Road,)\* Kwun Tong Road, Lung Cheung Road, Tate's Cairn Tunnel, Sha Tin Wai Road, Sha Kok Street, Jat Min Chuen Street, Sha Kok Street, Tai Chung Kiu Road, Che Kung Miu Road, Sha Tin Tau Road, Shing Tin Street and Fung Shek Street.

\*Journeys may be diverted to operate via Shing Yip Street and Hoi Yuen Road during the following periods depending on traffic condition: (i) between 7.00 a.m. and 9.30 a.m., (ii) after 6.00 p.m. and (iii) the whole day on Sundays and public holidays.

From Chun Shek	From Kowloon Tong Ferry	Frequency minutes
	Mondays to Saturdays	
5.40 a.m 12.00 midnight	6.00 a.m 12.00 midnight	10/20
	Sundays and Public Holidays	
5.40 a.m 11.45 p.m.	6.00 a.m 12.00 midnight	13/20

### Faretable

Inward	Outward
Mei Lam	Kwun Tong Ferry
\$4.30 After Tate's Cairn Tunnel	\$4.30 After Tate's Cairn Tunnel
\$4.30 \$3.80 Kwun Tong Ferry	\$4.30 \$3.20 Mei Lam

Journey time 40 minutes

### New Territories Urban Route No. 81

## Route-14.7 km

Wo Che to Jordan Road Ferry: via Fung Shun Street, Wo Che Street, Yuen Wo Road, Tam Kon Po Street, Sha Tin Centre Street, Pak Hok Ting Street, Sha Tin Centre Street, Tai Po Road, Poplar Street, Cheung Sha Wan Road, Nathan Road and Jordan Road.

Jordan Road Ferry to Wo Che: via Jordan Road, Nathan Road, Cheung Sha Wan Road, Poplar Street, Tai Po Road, Sha Tin Centre Street, Sha Tin Central Bus Terminus, Sha Tin Centre Street, Wang Pok Street, Yuen Wo Road, Wo Che Street and Fung Shun Street.

### Timetable

From Wo Che	From Jordan Road Ferry	Frequency minutes
		muu

## Mondays to Saturdays

5.45 a.m. – 11.20 p.m. 6.30 a.m. – 12.05 a.m. 5/15

From Wo Che From Jordan Road Ferry Frequency minutes

Sundays and Public Holidays

5.45 a.m. – 11.20 p.m. 6.30 a.m. – 12.05 a.m. 6/12

Faretable

Non air-conditioned bus services

Inward Outward

\$3.80 per single journey Jordan Road Ferry

\$3.80 Tai Po Road near Keng Hau Road

\$3.80 \$3.20 Wo Che

\$5.00 \$4.30 Wo Che

Air-conditioned bus services

Inward Outward

\$5.00 per single journey Jordan Road Ferry \$5.00 Tai Po Road near Keng Hau Road

Below scale fare authorized under section 13(4)(b), Public Bus Services Ordinance

Journey time

52 minutes

### New Territories Urban Route No. 81C

Route-21.5 km

Yiu On to Kowloon KCR Station: via Yiu On Estate access road, Hang Hong Street, Ma On Shan Road, slip road, Sai Sha Road, Hang Tak Street, Hang Shun Street, Chevalier Garden Bus Terminus, Hang Shun Street, A Kung Kok Street, Shek Mun Interchange, Tai Chung Kiu Road, Che Kung Miu Road, Hung Mui Kuk Road, Lion Rock Tunnel Road, Lion Rock Tunnel, Waterloo Road, Nathan Road Salisbury Road, Chatham Road South, Cheong Wan Road and On Wan Road.

Kowloon KCR Station to Yiu On: via Cheong Wan Road, Chatham Road South, Salisbury Road, Nathan Road, Waterloo Road, Lion Rock Tunnel, Lion Rock Tunnel Road, Hung Mui Kuk Road, Che Kung Miu Road, Tai Chung Kiu Road, Shek Mun Interchange, A Kung Kok Street, Hang Shun Street, Chevalier Garden Bus Terminus, Hang Shun Street, slip road, Ma On Shan Road, Hang Hong Street and Yiu On Estate access road.

Timetable

From Yiu On From Kowloon KCR Station Frequency

Mondays to Saturdays

5.30 a.m. – 11.15 p.m. 6.35 a.m. – 12.35 a.m. 6/15

- \* Additional journeys are operated form Chevalier Garden Bus Terminus to Kowloon KCR Station every 15 minutes during 7.15 a.m. to 8.20 a.m. on weekdays except public holidays.
- \*\* Additional journeys are operated as Route No. 81P from Sha Tin Wai Bus Terminus to Tsim Sha Tsui (Chatham Road South) every 15/20 minutes during 7.00 a.m. to 10/30 a.m. from Mondays to Saturdays except public holidays. The additioanl journeys will be operated via Yi Shing Square, Kong Pui Street, Sha Kok Street, Sha Tin Wai Road, Tai Chung Kiu Road, Che Kung Miu Road. Hung Mui Kuk Road, Lion Rock Tunnel Road, Lion Rock Tunnel, slip road, Waterloo Road, Nathan Road, Salisbury Road and Chatham Road South.
- \*\*\* One additional journeys is operated from the bus stop at Ravana Garden to Kowloon Station at 6.55 a.m. on weekdays except public holidays.

From Yiu On	From Kowloon KCR Station	Frequency minutes
	Sundays and Public Holidays	

5.30 a.m. – 11.20 p.m. 6.35 a.m. – 12.35 a.m.

6/15

#### Faretable

Non air-conditioned bus services

Inward			Outward					
Yiu On \$4.80 Ma On Shan Road/ Tai Chung Kiu Road Junction			\$4.80	After I		k Tunnel lier Garden B		
-	\$4.30	After l	ion Rock Tunnel			Termin	aus	25
\$4.80		\$3.80	Kowloon KCR Station	\$4.80	\$3.80	\$2.70	Yiu On	

Air-conditioned bus services

		Inwa	ırd			Outwar	-d	
Yiu Or	ì			Kowlo	on KCR	Station		
\$7.00 Ma On Shan Road/ Tai Chung Kiu			\$7.00	After I	ion Roc	k Tunnel		
	Road J	unction	-	\$7.00	\$4.80	Cheval	ier Garden Bu	ŝ
\$7.00	\$6.00	After I	Lion Rock Tunnel			Termin	us	
\$7.00	\$6.00	\$4.80	Kowloon KCR Station	\$7.00	\$4.80	\$3.20	Yiu On	
Below	Below scale fare authorized under section 13(4)(b), Public Bus Services Ordinance							

Journey time 75 minutes

# New Territories Urban Route No. 81K

#### Route-7.6 km

Sun Tin Wai to Sui Wo Court: via Sun Tin Wai Estate access road, Sha Tin Tau Road, Che Kung Miu Road, Tai Chung Kiu Road, Sha Kok Street, Jat Min Chuen Street, Sha Kok Street, Sha Tin Wai Road, Sha Tin Rural Committee Road, Tai Po Road, Sha Tin Central Bus Terminus, Sha Tin Centre Street, Wang Pok Street, Yuen Wo Road, Fo Tan Road, Shan Mei Street, Sui Wo Road and Sui Wo Court access road.

Sui Wo Court to Sun Tin Wai: via Sui Wo Court access road, Sui Wo Road, Shan Mei Street, Fo Tan Road, Yuen Wo Road, Sha Tin Rural Committee Road, Tai Po Road, Sha Tin Central Bus Terminus, Sha Tin Centre Street, Wang Pok Street, Yuen Wo Road, Sha Tin Rural Committee Road, Sha Tin Wai Road, Sha Kok Street, Tai Chung Kiu Road, Che Kung Miu Road, Sha Tin Tau Road and Sun Tin Wai Estate access road.

Timetable

From Sun Tin Wai From Sui Wo Court Frequency

Mondays to Saturdays

5.45 a.m. – 11.50 p.m. 5.45 a.m. – 12.30 a.m. 7/15

Additional journeys are operated from the bus stop at Jat Min Chuen Street to Sha Tin Central Bus Terminus every 10 minutes during 6.30 a.m. to 9.30 a.m.

Additional circular journeys are operated from Sun Tin Wai to Sha Tin Central Bus Terminus every 12 minutes during 7.00 a.m. to 10.24 a.m.

Sundays and Public Holidays

5.45 a.m. – 12.00 midnight 5.45

5.45 a.m. - 12.30 a.m.

\$2.70 per single journey

Journey time

38 minutes

#### New Territories Urban Route No. 81M

Route-8.3 km

Sun Tin Wai to Kowloon Tong MTR Station: via Sun Tin Wai Estate access road, Sha Tin Tau Road, Che Kung Miu Road, Tin Sam Street, Hung Mui Kuk Road, Lion Rock Tunnel Road, Lion Rock Tunnel, Waterloo Road, Cornwall Street, Kent Road and Suffolk Road.

Kowloon Tong MTR Station to Sun Tin Wai: via Suffolk Road, Waterloo Road, Lion Rock Tunnel, Lion Rock Tunnel Road, Hung Mui Kuk Road, Tin Sam Street, Che Kung Miu Road, Sha Tin Tau Road and Sun Tin Wai Estate access road.

Timetable

From Sun Tin Wai

From Kowloon Tong MTR Station

Frequency minutes

5.40 a.m. - 11.50 p.m.

6.10 a.m. - 12.25 a.m.

10/18

Faretable

\$2.70 per single journey

Journey time

28 minutes

## New Territories Urban Route No. 82K

### Route-12.1 km

Mei Lam to Fo Tan KCR Station: via Mei Lam Estate access road, Mei Tin Road, Tai Wai Bus Terminus, Mei Tin Road, Che Kung Miu Road, Tin Sam Street, Hung Mui Kuk Road, Che Kung Miu Road, Sha Tin Tau Road, Shun Tin Wai Estate access road, Sha Tin Tau Road, Che Kung Miu Road, Tai Chung Kiu Road, Sha Kok Street, Jat Min Chuen Street, Sha Kok Street, Sha Tin Wai Road, Ngan Shing Street, Siu Lek Yuen Road, Tai Chung Kiu Road, Fo Tan Road, Tsung Tau Ha Road, Au Pui Wan Street, Min Fong Street, Wo Liu Hang Road and Au Pui Wan Street.

Fo Tan KCR Station to Mei Lam: via Au Pui Wan Street, Min Fong Street, Fo Tan Road, Tai Chung Kiu Road, Siu Lek Yuen Road, Ngan Shing Street, Sha Tin Wai Road, Sha Kok Street, Jat Min Chuen Street, Sha Kok Street, Tai Chung Kiu Road, Che Kung Miu Road, Tin Tau Road, Sun Tin Wai Estate access road, Sha Tin Tau Road, Che Kung Miu Road, Tai Wai Bus Terminus, Mei Tin Road, Hung Mui Kuk Road, Tin Sam Street, Che Kung Miu Road, Mei Tin Road and Mei Lam Estate access road

Timetable

From Mei Lam	From Fo Tan KCR Station	Frequency minutes
	Mondays to Saturdays	
6.00 a.m 11.32 p.m.	6.04 a.m 11.30 p.m.	18/30
	Sundays and Public Holidays	
6.00 a.m 11.32 p.m.	6.04 a.m 11.32 p.m.	20/30

\$3.30 per single journey

Below scale fare authorized under section 13(4)(b), Public Bus Services Ordinance

Journey time

45 minutes

### New Territories Urban Route No. 82M

#### Route-12.4 km

Kwong Yuen to Kowloon Tong MTR Station: via unnamed road, Siu Lek Yuen Road, Sha Tin Wai Road, Ngau Pei Sha Street, Chap Wai Kon Street, Ngan Shing Street, Siu Lek Yuen Road. Tai Chung Kiu Road, Sha Tin Wai Road, Sha Kok Street, Tai Chung Kiu Road, Lion Rock Tunnel Road, Lion Rock Tunnel, Waterloo Road, Cornwall Street, Kent Road and Suffolk Road.

Kowleon Tong MTR Station to Kwong Yuen: via Suffolk Road, Waterloo Road, Lion Rock Tunnel, Lion Rock Tunnel Road, Tai Chung Kiu Road, Sha Kok Street, Jat Min Chuen Street, Sha Kok Street, Sha Tin Wai Road, Tai Chung Kiu Road, Siu Lek Yuen Road, Ngan Shing Street, Chap Wai Kon Street, Ngau Pei Sha Street, Sha Tin Wai Road and Siu Lek Yuen Road.

Timetable

From Kwong Yuen

From Kowloon Tong MTR Station

Frequency

minutes

Mondays to Saturdays

5.30 a.m. - 12.15 a.m.

6.00 a.m. - 12.57 a.m.

7/13

Additional express journeys are operated from Kwong Yuen to Kowloon Tong MTR Station via Siu Lek Yuen Road, Sha Tin Wai Road and Sha Kok Street every 20 minutes during 7.00 a.m. to 9.00 a.m. on weekdays except public holidays.

Sundays and Public Holidays

5.30 a.m. - 12.15 a.m.

6.00 a.m. - 12.57 a.m.

8/14

## Faretable

Non Air-conditioned bus services

Inward

Outward Kowloon Tong MTR Station

Kwong Yuen \$3.80 Yuen Chau Kok

\$3.80 \$3.20 Kowloon Tong MTR Station

\$3.80 After Lion Rock Tunnel \$3.80 \$3.20 Kwong Yuen

Air-conditioned bus services

Inward

Outward

Kwong Yuen \$5.00 Yuen Chau Kok

\$5.00 \$4.30 Kowloon Tong MTR Station

Kowloon Tong MTR Station \$5.00 After Lion Rock Tunnel \$5.00 \$4.30 Kwong Yuen

Below scale fare authorized under section 13(4)(b), Public Bus Services Ordinance

Journey time

## New Territories Special Route No. 82S

## Route-12.4 km

Kwong Yuen to Kowloon Tong MTR Station: via unnamed road, Siu Lek Yuen Road, Sha Tin Wai Road, Ngau Pei Sha Street, Chap Wai Kon Street, Ngan Shing Street, Siu Lek Yuen Road, Tai Chung Kiu Road, Sha Tin Wai Road, Sha Kok Street, Tai Chung Kiu Road, Lion Rock Tunnel Road, Lion Rock Tunnel, Waterloo Road, Cornwall Street, Kent Road and Suffolk Road.

Kowloon Tong MTR Station to Kwong Yuen: via Suffolk Road, Waterloo Road, Lion Rock Tunnel, Lion Rock Tunnel Road, Tai Chung Kiu Road, Jat Min Chuen Street, Sha Kok Street, Sha Tin Wai Road, Tai Chung Kiu Road, Siu Lek Yuen Road, Ngan Shing Street, Chap Wai Kon Street, Ngau Pei Sha Street, Sha Tin Wai Road and Siu Lek Yuen Road.

#### Timetable

From Kwong Yuen	From Kowloon Tong MTR Station	Frequency minutes
	Christmas Day only	
12.22 a.m. – 4.15 a.m.	1.04 a.m 5.00 a.m.	7/19
	Lunar New Year Day only	
12.15 a.m 5.15 a.m.	1.00 a.m 6.00 a.m.	6/15

Frequency may be adjusted to suit traffic requirements

Faretable

\$7.10 per single journey

Journey time

41 minutes

# New Territories Express Route No. 82X

### Route---22.4 km

Ravana Garden to Wong Tai Sin (Circular): On King Street, unnamed road, Tai Chung Kiu Road, Siu Lek Yuen Road, Ngan Shing Street, Sha Tin Wai Road, Siu Lek Yuen Road, Kwong Yuen Bus Terminus, Siu Lek Yuen Road, Tate's Cairn Tunnel, Hammer Hill Road, roundabout, Hammer Hill Road, Choi Hung Road, Sha Tin Pass Road, Tung Tau Tsuen Road, Wong Tai Sin Bus Terminus, Tung Tau Tsuen Road, Sha Tin Pass Road, Choi Hung Road, Po Kong Village Road, Fung Tak Road, Lung Poon Street, Tai Hom Road, Tate's Cairn Tunnel, Sha Tin Wai Road, Siu Lek Yuen Road, Kwong Yuen Bus Terminus, Siu Lek Yuen Road, Tai Chung Kiu Road and On King Street.

### Timetable

From Kwong Yuen	Frequency minutes
Mondays to Saturdays	
6.00 a.m 12.00 midnight	7/15

Special trips are operated as Route 82P from Kwong Yuen Bus Terminus to Wong Tai Sin (Circular) every 15/20 minutes during 6.30 a.m. to 9.30 a.m.

Sundays and Public Holidays

6.00 a.m. - 12.00 midnight

9/15

Non Air-conditioned bus services

\$3.40 per single journey

(Ravana Garden to Diamond Hill MTR Station - \$3.40)

(San Po Kong to Ravana Garden -- \$3.40)

Air-conditioned bus services

\$4.80 per single journey

(Ravana Garden to Diamond Hill MTR Station - \$4.80)

(San Po Kong to Ravana Garden - \$4.80)

Below scale fare authorized under section 13(4)(b), Public Bus Services Ordinance

Journey time

65 minutes

### New Territories Urban Route No. 83K

### Route-10.8 km

Wong Nai Tau to Sha Tin Central (Circular): via Siu Lek Yuen Road, Kwong Sin Street, unnamed road, Ngau Pei Sha Street, Chap Wai Kon Street, Siu Lek Yuen Road, Tai Chung Kiu Road, Sha Tin Rural Committee Road, Tai Po Road, Sha Tin Central Bus Terminus, Sha Tin Centre Street, Wang Pok Street, Yuen Wo Road, Fo Tan Road, Tai Chung Kiu Road, Siu Lek Yuen Road, Chap Wai Kon Street, Ngau Pei Sha Street, unnamed road, Kwong Sin Street and Siu Lek Yuen Road.

Timetable

From Wong Nai Tau

Frequency minutes

Mondays to Saturdays

5.45 a.m. - 12.03 a.m.

6/20

Additional express journeys via Sha Tin Wai Road are operated from Wong Nai Tau to Sha Tin Central every 9/12 minutes during 6.45 a.m. to 11.33 a.m. and during 5.30 p.m. to 7.45 p.m.; and from Sha Tin Central to Wong Nai Tau every 9/12 minutes during 7.02 a.m. to 11.14 a.m. and during 5.47 p.m. to 8.02 p.m.

Sundays and Public Holidays

5.45 a.m. - 12.05 a.m.

6/13

Faretable

\$2.70 per single journey

(Wong Nai Tau to Yuen Wo Road - \$2.70)

(Tai Chung Kiu Road to Wong Nai Tau -- \$2.70)

Journey time

44 minutes

#### New Territories Urban Route No. 83P

## Route-16.0 km

Kwong Yuen to Kowloon City Ferry: via unnamed road, Siu Lek Yuen Road, Sha Tin Wai Road, Ngau Pei Sha Street, Chap Wai Kon Street, Ngan Shing Street, Siu Lek Yuen Road, Tai Chung Kiu Road, Sha Tin Wai Road, Sha Kok Street, Tai Chung Kiu Road, Lion Rock Tunnel Road, Lion Rock Tunnel, Waterloo Road, Junction Road, Prince Edward Road West, Ma Tau Chung Road, Mok Cheong Street, To Kwa Wan Road and San Ma Tau Street.

Timetable

From Kwong Yuen
Mondays to Saturdays
(No service on Sundays and Public Holidays)

7.30 a.m. 8.00 a.m.

Faretable

Kwong Yuen

\$4.30 Yuen Chau Kok

\$4.30 \$3.80 Kowloon City Ferry

Journey time

51 minutes

## New Territories Express Route No. 83X

#### Route-12.3 km

Kwong Yuen to Kwun Tong Ferry: via unnamed road, Siu Lek Yuen Road, Tate's Cairn Tunnel, Hammer Hill Road, roundabout, Hammer Hill Road, Choi Hung Road roundabout, Choi Hung access road, Prince Edward Road East, Kwun Tong Road, Hoi Yuen Road and Kwun Tong Ferry Concourse access road.

Kwun Tong Ferry to Kwong Yuen: via Wai Yip Street, King Yip Street, (Cha Koo Ling Road, Lei Yue Mun Road),\* Kwun Tong Road, Lung Cheung Road, Tate's Cairn Tunnel, Sha Tin Wai Road and Siu Lek Yuen Road.

\*Journeys may be diverted to operate via Shing Yip Street and Hoi Yuen Road during the following Periods depending on traffic condition: (i) between 7.00 a.m. and 9.30 a.m., (ii) after 6.00 p.m. and (iii) the whole day on Sundays and public holidays.

TI	m	etc	h	'n

From Kwong Yuen	From Kwun Tong Ferry	Frequency minutes
	Mondays to Saturdays	
6.30 a.m. – 10.45 a.m. 3.25 p.m. – 7.45 p.m.	6.30 a.m. + 10.50 a.m. 3.30 p.m 7.45 p.m.	18/22 18/22
	Sundays and Public Holidays	
9.30 a.m 6.45 p.m.	9.30 a.m 6.45 p.m.	13/30

## Faretable

Inward Outward
Kwong Yuen \$4.30 per single journey

\$4.30 After Tate's Cairn Tunnel \$4.30 \$3.80 Kwun Tong Ferry

Journey time 40 minutes

# New Territories Express Route No. 84M

### Route-14.1 km

Chevalier Garden to Lok Fu: via Hang Shun Street, A Kung Kok Street, Shek Mun Interchange, Tai Chung Kiu Road, Siu Lek Yuen Road, Ngan Shing Street, Chap Wai Kon Street, Ngau Pei Sha Street, Sha Tin Wai Road, Siu Lek Yuen Road, Tate's Cairn Tunnel, Hammer Hill Road, roundabout, Hammer Hill Road, Choi Hung Road, toundabout, Choi Hung Road, Lung Cheung Road, Fung Mo Street, Fu Mei Street, Wang Tau Hom East Road, and Wang Tau Hom South Road.

Lok Fu to Chevalier Garden: via Wang Tau Hom East Road, Fu Mei Street, Fung Mo Street, Lung Cheung Road, Tai Hom Road, Sheung Yuen Street, Fung Tak Road, Lung Poon Street, Tai Hom Road, Tate's Cairn Tunnel, Sha Tin Wai Road, Ngau Pei Sha Street, Chap Wai Kon Street, Ngan Shing Street, Siu Lek Yuen Road, Tai Chung Kiu Road, Shek Mun Interchange, A Kung Kok Street and Hang Shun Street.

## Timetable

From Chevalier Garden	From Lok Fu	Frequency minutes
	Mondays to Saturdays	
6.00 a.m. – 11.40 p.m.	6.15 a.m 12.00 midnight	15/25
	Sundays and Public Holidays	
6.00 a.m 11.40 p.m.	6.15 a.m. – 12.00 midnight	18/25

### Faretable

Inward

Outward

\$3.90 per single journey

Chevalier Garden \$3.90 Tai Chung Kiu Road/

Ma On Shan Road Junction

\$3.90 \$3.20 Lok Fu

Below scale fare authorized under section 13(4)(b), Public Bus Services Ordinance

Journey time
40 minutes

## New Territories Urban Route No. 85

### Route-14.7 km

Fo Tau (Shan Mei Street) to Kowloon City Ferry: via Shan Mei Street, Fo Tan Road, Yuen Wo Road, Tam Kon Po Street, Sha Tin Centre Street, Pak Hok Ting Street, Sha Tin Centre Street, Tai Po Road, Tai Wai Road, Mei Tin Road, Hung Mui Kuk Road, Lion Rock Tunnel Road, Lion Rock Tunnel, Waterloo Road, Junction Road, Prince Edward Road West, Ma Tau Chung Road, Ma Tau Wai Road, Chi Kiang Street, To Kwa Wan Road and San Ma Tau Street.

Kowloon City Ferry to Fo Tan (Shan Mei Street): via San Ma Tau Street, To Kwa Wan Road, Ma Tau Wai Road, San Lau Street, Chatham Road, Ma Tau Wai Road, Ma Tau Chung Road, Prince Edward Road West, Junction Road, Waterloo Road, Lion Rock Tunel, Lion Rock Tunnel Road, Hung Mui Kuk Road, Mei Tin Road, Tai Po Road, Sha Tin Centre Street, Sha Tin Central Bus Terminus, Sha Tin Centre Street, Wang Pok Street, Yuen Wo Road, Fo Tan Road and Shan Mei Street.

### Timetable

From Fo Tan (Shan Mei Street)

From Kowloon City Ferry

Frequency minutes

5.40 a.m. - 11.10 p.m.

6.30 a.m. - 12.00 midnight

10/20

Inward

Outward

\$3.80 per single journey

Kowloon City Ferry \$3.80 After Lion Rock Tunnel \$3.80 \$3.20 Fo Tan (Shan Mei Street)

Journey time 54 minutes

### New Territories Urban Route No. 85A

### Route-14.1 km

Yuen Chau Kok to Kowloon City Ferry: via Chap Wai Kon Street, Ngan Shing Street, Siu Lek Yuen Road, Tai Chung Kiu Road, Sha Tin Wai Road, Sha Kok Street, Tai Chung Kiu Road, Lion Rock Tunnel Road, Lion Rock Tunnel, Waterloo Road, Junction Road, Prince Edward Road West, Ma Tau Chung Road, Mok Cheong Street, To Kwa Wan Road and San Ma Tau Street.

Kowloon City Ferry to Yuen Chau Kok: via San Ma Tau Street, To Kwa Wan Road, Ma Tau Kok Road, Ma Tau Chung Road, Prince Edward Road West, Junction Road, Waterloo Road, Lion Rock Tunnel, Lion Rock Tunnel Road, Tai Chung Kiu Road, Sha Kok Street, Sha Tin Wai Road, Tai Chung Kiu Road, Siu Lek Yuen Road, Ngan Shing Street and Chap Wai Kon Street.

### Timetable

From Yuen Chau Kok	From Kowloon City Ferry	Frequency minutes
	Mondays to Saturdays	
5.35 a.m. – 11.10 p.m.	6.20 a.m. – 12.05 a.m.	11/20
	Sundays and Public Holidays	
5.35 a.m. – 11.10 p.m.	6.20 a.m. – 12.05 a.m.	11/20
Faretable		

Inward Outward

\$3.80 per single journey Kowloon City Ferry

\$3.80 After Lion Rock Tunnel \$3.80 \$3.20 Yuen Chau Kok

Journey time

50 minutes

### New Territories Urban Route No. 85B

#### Route-14.0 km

Chun Shek to Kowloon City Ferry: via Fung Shek Street, Shing Tin Street, Sha Tin Tau Road, Che Kung Miu Road, Hin Keng Street, Fu Kin Street, Tin Sam Street, Hung Mui Kui Road, Lion Rock Tunnel Road, Lion Rock Tunnel, Waterloo Road, Junction Road, Prince Edward Road West, Ma Tau Chung Road, Ma Tau Wai Road, Chi Kaing Street, To Kwa Wan Road and San Ma Tau Street.

Kowloon City Ferry to Chun Shek: via San Ma Tau Street, To Kwa Wan Road, Ma Tau Wai Road, San Lau Street, Chatham Road North, Ma Tau Wai Road, Ma Tau Chung Road, Prince Edward Road West, Junction Road, Waterloo Road, Lion Rock Tunnel, Lion Rock Tunnel Road, Hung Mui Kuk Road, Tin Sam Street, Fu Kin Street, Hin Keng Street, Che Kung Miu Road, Sha Tin Tau Road, Shing Tin Street and Fung Shek Street.

Timetable

From Chun Shek

From Kowloon City Ferry

Frequency minutes

5.30 a.m. - 11.33 p.m.

6.30 a.m. - 12.20 a.m.

11/20

Faretable

Inward

Outward

\$3.80 per single journey

Kowloon City Ferry \$3.80 After Lion Rock Tunnel \$3.80 \$3.20 Chun Shek

Journey time 49 minutes

# New Territories Express Route No. 85C

### Route-22.1 km

Ma On Shan Town Centre to Hung Hom Ferry Concourse: via Sai Sha Road, Hang Hong Street, Ma On Shan Road, slip road, Sai Sha Road, Hang Tak Street, A Kung Kok Street, Shek Mun Interchange, Tai Chung Kiu Road, Siu Lek Yuen Road, Tate's Cairn Tunnel, Hammer Hill Road, roundabout, Hammer Hill Road, Choi Hung Road, Po Kong Village Road, Lung Cheung Road, Fung Mo Street, Tung Tau Tsuen Road, Junction Road, Prince Edward Road West, Ma Tau Chung Road, Mok Cheong Street, To Kwa Wan Road, Ma Tau Wai Road, Wuhu Street, Tak Man Street, Hung Hom Road and unnamed access road.

Hung Hom Ferry Concourse to Ma On Shan Town Centre: via unnamed access road, Hung Hom South Road, Hung Hom Wan Street, unnamed road, Gillies Avenue, Wuhu Street, Ma Tau Wai Road, To Kwa Wan Road, Ma Tau Kok Road, Ma Tau Chung Road, Prince Edward Road West, Junction Road, Tung Tau Tsuen Road, Fung Mo Street, Lung Cheung Road, Tai Hom Road, Sheung Yuen Street, Fung Tak Road, Lung Poon Street, Tai Hom Road and Tate's Cairn Tunnei, Sha Tin Wai Road, Siu Lek Yuen Road, Tai Chung Kiu Road, Shek Mun Interchange. A Kung Kok Street, Hang Shun Street, slip road, Ma On Shan Road, Hang Hong Street, Sai Sha Road, On Yuen Street, On Chiu Street and Sai Sha Road.

Timetable

From Ma On Shan Town Centre

From Hung Hom Ferry Concourse

Frequency minutes

Mondays to Saturdays

5.30 a.m. - 11.06 p.m.

6.35 a.m. - 12.15 a.m.

5/20

\*Special trips are operated from Yiu On Bus Terminus to Hung Hom Ferry Concourse on weekdays during 7.00 a.m. to 8.08 a.m. at a frequency of 10/12 minutes.

Sundays and Public Holidays

5.30 a.m. - 10.56 p.m.

6.35 a.m. - 12.07 a.m.

5/20

Faretable

Non air-conditioned bus services

Inward

Outward

Ma On Shan Town Centre \$5.20 Ma On Shan Road/Tai Chung Kiu Road Junction \$5.20 \$4.30 After Tate's Cairn Tunnel

\$5.20 After Tate's Cairn Tunnel \$5.20 \$3.80 Ma On Shan Town Centre

Hung Hom Ferry Concourse

\$5.20 \$4.30 \$3.80 Tak Man Street

55.20 55.00 His On Blass 10 Hs Off

\$5.20 \$4.30 \$3.80 \$2.70 Hung Hom Ferry
Concourse

### Air-conditioned bus services

Inward

Outward

			2,,,,,				
	Ma On	Shan Te	own Cen	tre		Hung l	Hom Ferry Concourse
\$7.50 Ma On Shan Road/Tai Chung Kiu			Chung Kiu		After Tate's Cairn Tunnel		
		Road J	unction			\$7.50	\$4.80 Ma On Shan Town Centre
	\$7.50	\$6.00	After T	'ate's Ca	airn Tunnel		
	\$7.50	\$6.00	\$4.80	Tak M	un Street		
	\$7.50	\$6.00	\$4.80	\$4.00	Hung Hom Ferry		
					Concourse		

Below scale fare authorized under section 13(4)(b), Public Bus Services Ordinance

Journey time

75 minutes

### New Territories Urban Route No. 85K

### Route-8.2 km

Heng On to Sha Tin KCR Station: via Hang Kam Street, Hang Hong Street, Ma On Shan Road, slip road, Sai Sha Road, Hang Tak Street, (Hang Shun Street, Chevalier Garden Bus Terminus, Hang Shun Street)\*, A Kung Kok Street, Shek Mun Interchange, Tai Chung Kiu Road, Fo Tan Road, Yuen Wo Road, Sha Tin Rural Committee Road and Sha Tin Station Circuit.

\*Departures during 6.32 a.m. to 8.35 a.m. do not operate via Chevalier Garden Bus Terminus on weekdays except public holidays.

Sha Tin KCR Station to Heng On: via Sha Tin Station Circuit, Sha Tin Rural Committee Road, Yeun Wo Road, Fo Tan Road, Tai Chung Kiu Road, Shek Mun Interchange, A Kung Kok Street, (Hang Shun Street, Chevalier Garden Bus Terminus, Hang Shun Street)\*, slip road, Ma On Shan Road, Hang Hong Street and Hang Kam Street.

\*Departures during 6.45 a.m. to 8.26 a.m. do not operate via Chevalier Garden Bus Terminus on weekdays except public holidays.

Timetable

From Heng On

From Sha Tin KCR Station

Frequency minutes

## Mondays to Saturdays

5.30 a.m. - 12.05 a.m.

5.45 a.m. - 12.35 a.m.

3/8

- Additional journeys are operated as Route No. 85P from Chevalier Garden to Sha Tin KCR Station every 8/10 minutes during 6.30 a.m. to 8.50 a.m.
- (ii) Additional journeys are operated as Route No. 85P from Sha Tin KCR Station to Chevalier Garden every 8/10 minutes from 6.46 a.m. to 8.40 a.m.

Sundays and Public Holidays

5.30 a.m. - 12.05 a.m.

5.45 a.m. - 12.35 a.m.

4/8

Faretable

\$2.70 per single journey

Journey time

# New Territories Express Route No. 85M

### Route-30.2 km

Kam Ying Court to Wong Tai Sin (Circular): via Kam Ying Road, Sai Sha Road, Hang Hong Street, Ma On Shan Road, slip road, Sai Sha Road, Hang Tak Street, A Kung Kok Street, Shek Mun Interchange, (Tate's Cairn Highway)\* Tate's Cairn Tunnel, Hammer Hill Road, roundabout, Hammer Hill Road, Choi Hung Road, Shatin Pass Road, Tung Tau Tsuen Road, Wong Tai Sin Bus Terminus, Tung Tau Tsuen Road, Shatin Pass Road, Choi Hung Road, Po Kong Village Road, Fung Tak Road, Lung Poon Street, Tai Hom Road, Tate's Cairn Tunnel, Tate's Cairn Highway, Shek Mun Interchange, A Kung Kok Street, Hang Shun Street, slip road, Ma On Shan Road, Hang Hong Street, Sai Sha Road and Kam Ying Road.

\*Journeys may be diverted via Tate's Cairn Highway, Siu Lek Yuen Road and Tate's Cairn Highway depending on traffic condition.

#### Timetable

From Kam Ying Court Frequency minutes

Mondays to Saturdays

5.30 a.m. – 12.00 midnight 4/10

\*Additional trips are operated from Ma On Shan Town Centre Bus Terminus at 7.20 a.m., 7.40 a.m. and 8.00 a.m.

Sundays and Public Holidays

5.30 a.m. - 12.00 midnight

6/15

### Faretable

Non air-conditioned bus services

\$4.80 per single journey

(Kam Ying Court to Diamond Hill MTR Station - \$4.80)

(San Po Kong to Kam Ying Court - \$4.80)

(After Tate's Cairn Tunnel to Kam Ying Court — \$3.80)

Air-conditioned bus services

\$7.00 per single journey

(Kam Ying Court to Diamond Hill MTR Station — \$7.00)

(San Po Kong to Kam Ying Court - \$7.00)

(After Tate's Cairn Tunnel to Kam Ying Court — \$4.80)

Below scale fare authorized under section 13(4)(b), Public Bus Services Ordinance

Journey time

75 minutes

## New Territories Special Route No. 858

### Route-10.5 km

Kam Ying Court to Sha Tin KCR Station: via Kam Ying Road, Sai Sha Road, Hang Hong Street, Ma On Shan Road, slip road, Sai Sha Road, Hang Tak Street, Hang Shun Street, Chevalier Garden Bus Terminus, Hang Shun Street, A Kung Kok Street, Shek Mun Interchange, Tai Chung Kiu Road, Fo Tan Road, Yuen Wo Road, Sha Tin Rural Committee Road, and Sha Tin Station Circuit.

Sha Tin KCR Station to Kam Ying Court: via Sha Tin Station Circuit, Sha Tin Rural Committee Road, Yuen Wo Road, Fo Tan Road, Tai Chung Kiu Road, Shek Mun Interchange, A Kung Kok Street, Hang Shun Street, Chevalier Garden Bus Terminus, Hang Shun Street, slip road, Ma On Shan Road, Hang Hong Street, Sai Sha Road and Kam Ying Road.

Timetable

From Kam Ying Court From Sha Tin KCR Station Frequency minutes

Operation on Lunar new Year Day only

12.00 midnight - 5.20 a.m. 12.40 a.m. - 5.30 a.m.

l.m. – 5.30 a.m. 4/15

Frequency may be adjusted to suit traffic requirements

Faretable

\$5.80 per single journey

Journey time

40 minutes

### New Territories Urban Route No. 86

#### Route-18.4 km

Wong Nai Tau to Mei Foo: via Siu Lek Yuen Road, Kwong Sin Street, unnamed road, Ngau Pei Sha Street, Chap Wai Kon Street, Ngan Shing Street, Siu Lek Yuen Road, Tai Chung Kiu Road, Fo Tan Road, Yuen Wo Road, Tam Kon Po Street, Sha Tin Centre Street, Pak Hok Ting Street, Sha Tin Centre Street, Lion Rock Tunnel Road, Lion Rock Tunnel, Waterloo Road, Cornwall Street, Nam Cheong Street, Un Chau Street, Hing Wah Street, Cheung Sha Wan Road and Lai Chi Kok Road.

Mei Foo to Wong Nai Tau: via Cheung Sha Wan Road, Tung Chau West Street, Castle Peak Road, Tai Po Road, Pak Tin Street, Woh Chai Street, Nam Cheong Street, Cornwall Street, Waterloo Road, Lion Rock Tunnel, Lion Rock Tunnel Road, Sha Tin Centre Street, Sha Tin Central Bus Terminus, Sha Tin Centre Street, Wang Pok Street, Yuen Wo Road, Fo Tan Road, Tai Chung Kiu Road, Siu Lek Yuen Road, Ngan Shing Street, Chap Wai Kon Street, Ngau Pei Sha Street, unnamed road, Kwong Sin Street and Siu Lek Yuen Road.

From Wong Nai Tau	From Mei Foo	Frequency minutes
	Mondays to Saturdays	
5.40 a.m. – 11.55 p.m.	6.00 a.m. – 12.25 a.m.	10/20
	Sundays and Public Holidays	
5.40 a.m. – 11.55 p.m.	6.00 a.m 12.25 a.m.	15/25

#### Faretable

Inward Outward

 Wong Nai Tau
 Mei Foo

 \$4.80 Siu Lek Yuen Village
 \$4.80 After Lion Rock Tunnel

 \$4.80 \$4.30 Wo Che
 \$4.80 \$3.20 Wong Nai Tau

 \$4.80 \$4.30 \$3.80 Mei Foo

Journey time

### New Territories Urban Route No. 86A

### Route-13.0 km

Sha Tin Wai to Cheung Sha Wan (Kom Tsun Street): via Kong Pui Street, Sha Kok Street, Sha Tin Wai Road, Tai Chung Kiu Road, Che Kung Miu Road, Hung Mui Kuk Road, Lion Rock Tunnel Road, Lion Rock Tunnel, Lung Cheung Road, Nam Cheong Street, Un Chau Street, Hing Wah Street, Cheung Sha Wan Road, Tung Chau West Street, Castle Peak Road and Kom Tsun Street.

Cheung Sha Wan (Kom Tsun Street) to Sha Tin Wai: via Kom Tsun Street, Cheung Sha Wan Road, Tung Chau West Street, Castle Peak Road, Tai Po Road, Pak Tin Street, Woh Chai Street, Nam Cheong Street, Lung Cheung Road, Lion Rock Tunnel, Lion Rock Tunnel Road, Hang Mui Kuk Road, Che Kung Miu Road, Tai Chung Kiu Road, Sha Tin Wai Road, Sha Kok Street, Kong Pui Street and Yi Shing Square.

		7 7
Tim	oto	1010

From Sha Tîn Waî	From Cheung Sha Wan (Kom Tsun Street)	Frequency minutes
	Mondays to Saturdays	
5.45 a.m. – 11.51 p.m.	6.00 a.m. – 11.55 p.m.	14/25
	Sundays and Public Holidays	
5.45 a.m. – 11.51 p.m.	6.00 a.m. – 11.55 p.m.	15/26
Faretable		
Inward	Outward	
\$3.80 per single journey	Cheung Sha Wan (Kom Tsun Street)	

\$3.80 After Lion Rock Tunnel \$3.80 \$3.20 Sha Tin Wai

Journey time 49 minutes

## New Territories Urban Route No. 86B

## Route-13.3 km

Hin Keng to Mei Foo: via Che Kung Miu Road, Tin Sam Street, Hung Mui Kuk Road, Mei Tin Road, Tai Wai Road, Chik Chuen Street, Shing Ho Road, Tai Po Road, Castle Peak Road, Yen Chow Street, Un Chau Street, Hing Wah Street, Cheung Sha Wan Road and Lai Chi Kok Road.

Mei Foo to Hin Keng: via Cheung Sha Wan Road, Tung Chau West Street, Castle Peak Road, Tai Po Road, Shing Chuen Road, Tsuen Nam Road, Tai Wai Road, Chik Fai Street, Mei Tin Road, Tai Wai Bus Terminus, Mei Tin Road, Hung Mui Kuk Road, Tin Sam Street and Che Kung Miu Road.

Timetab	le

From Hin Keng	From Mei Foo	Frequency minutes
	Mondays to Saturdays	
5.45 a.m 12.00 midnight	6.00 a.m 12.00 midnight	15/25
	Sundays and Public Holidays	
5.45 a.m 12.00 midnight	6.00 a m. = 12.00 midnight	17/25

Inward

Outward

\$3.80 per single journey

Mei Foo

\$3.80 Tai Po Road near Keng Hau Road

\$3.80 \$3.20 Hin Keng

Lourney time

48 minutes

## New Territories Urban Route No. 86C

#### Route-22.2 km

Lee On to Cheung Sha Wan: via Lee On Estate access road, Kam Ying Road, Ma On Shan Road. Sai Sha Road, Hang Hong Street, (Hang Kam Street, Heng On Bus Terminus, Hang Kam Street, Hang Hong Street), \*Ma On Shan Road, slip road, Sai Sha Road, Hang Tak Street, A Kung Kok Street, Shek Mun Interchange, Tai Chung Kiu Road, Che Kung Miu Road, Hung Mui Kuk Road, Lion Rock Tunnel Road, Lion Rock Tunnel, Waterloo Road, Cornwall Street, Nam Cheong Street, Yu Chau Street, Yen Chow Street, Cheung Sha Wan Road, Kom Tsun Street and Cheung Shun Street.

\*Departures during 6.30 a.m. to 8.30 a.m. do not operate via Heng On Bus Terminus on weekdays except public holidyas.

Cheung Sha Wan to Lee On: via Cheung Sha Wan Road, Tai Nam West Street, Castle Peak Road, Yen Chow Street, Cheung Sha Wan Road, Nam Cheong Street, Cornwall Street, Waterloo Road, Lion Rock Tunnel, Lion Rock Tunnel Road, Hung Mui Kuk Road, Che Kung Miu Road, Tai Chung Kiu Road, Shek Mun Interchange, A Kung Kok Street, Hang Shun Street, slip road, Ma On Shan Road, Hang Hong Street, Hang Kam Street, Heng On Bus Terminus, Hang Kam Street, Hang Hong Street, Sai Sha Road, Ma On Shan Road, Kam Ying Road and Lee On Estate access road.

Timetable

From Lee On

From Cheung Sha Wan

Frequency minutes

Mondays to Saturdays

5.30 a.m. - 11.40 p.m.

6.00 a.m. - 12.20 a.m.

13/20

\*Special trips are operated as Route No. 86P from Heng On Bus Terminus to the bus stop outside Cheung Sha Wan Plaza on weekdays during 6.30 a.m. to 8.30 a.m. at a frequency of 12/13/15 minutes.

Sundays and Public Holidays

5.30 a.m. -- 11.40 p.m.

6.00 a.m. - 12.20 a.m.

13/21

Faretable

Non air-conditioned bus services

Inward

Outward

\$4.80 After Lion Rock Tunnel

Cheung Sha Wan

\$4.80 \$3.80 Lee On

Lee On \$4.80 Ma On Shan Road/Tai Chung Kiu Road Junction

\$4.80 \$4.30 After Lion Rock Tunnel

\$4.80 \$4.30 \$3.80 Cheung Sha Wan

Outword

### Air-conditioned bus services

Inward

Lee On S7.00 Ma On Shan Road/Tai Chung Kiu S7.00 After Lion Rock Tunnel S7.00 After Lion Rock Tunnel S7.00 S6.00 After Lion Rock Tunnel

\$7.00 \$6.00 \$4.80 Cheung Sha Wan

Below scale fare authorized under section 13(4)(b), Public Bus Services Ordinance

Journey time

70 minutes

### New Territories Urban Route No. 86K

#### Route-8.2 km

Kam Ying Court to Sha Tin KCR Station: via Kam Ying Road, Sai Sha Road, Ma On Shan Town Centre Bus Terminus, Sai Sha Road, Hang Hong Street, Ma On Shan Road, Slip road, Sai Sha Road, Hang Tak Street, A Kung Kok Street, Shek Mun Interchange, Tai Chung Kiu Road, Sha Tin Rural Committee Road and Sha Tin Station Circuit.

Sha Tin KCR Station to Kam Ying Court: via Sha Tin Station Circuit, Sha Tin Rural Committee Road, Tai Chung Kiu Road, Shek Mun Interchange, A Kung Kok Street, Hang Shun Street, slip road, Ma On Shan Road, Hang Hong Street, Sai Sha Road and Kam Ying Road.

### Timetable

From Kam Ying Court	From Sha Tin KCR Station	Frequency minutes
	Mondays to Saturdays	
5.30 a.m 12.05 a.m.	5.40 a.m 12.45 a.m.	5/10
	Sundays and Public Holidays	
5.30 a.m 12.05 a.m.	5.40 a.m 12.45 a.m.	5/10

Faretable

\$3.20 per single journey

Journey time

33 minutes

## New Territories Urban Route No. 87

## Route-14.8 km

Lek Yuen to Tai Kok Tsui: via Lek Yuen Street, Wo Che Street, Yuen Wo Road, Tam Kon Po Street, Sha Tin Centre Street, Pok Hok Ting Street, Sha Tin Centre Street, Tai Po Road, Tai Wai Road, Mei Tin Road, Hung Mui Kuk Road, Lion Rock Tunnel Road, Lion Rock Tunnel, Lung Cheung Road, Nam Cheong Street, Tai Po Road, Poplar Street, Cheung Sha Wan Road, Nathan Road, Mong Kok Road, Sai Yeung Choi Street, Argyle Street, Cherry Street, Cherry Street Underpress and roundabout.

Tai Kok Tsui to Lek Yuen: via roundabout, Cherry Street Underpass, Tai Kok Tsui Road, unnamed road, Cherry Street, Argyle Street, Reclamation Street, Mong Kok Road, Nathan Road, Lai Chi Kok Road, Prince Edward Road West, Tai Nan Street, Cedar Street, Yu Chau Street, Wong Chuk Street, Tai Po Road, Un Chau Street, Nam Cheong Street, Lung Cheung Road, Lion Rock Tunnel, Lion Rock Tunnel Road, Hung Mui Kuk Road, Mei Tin Road, Sha Tin Centre Street, Sha Tin Central Bus Terminus, Sha Tin Centre Street, Wang Pok Street, Yuen Wo Road, Wo Che Street and Lek Yuen Estate access road.

Timetable

From Lek Yuen From Tai Kok Tsui Frequency

Mondays to Saturdays

5.40 a.m. – 11.20 p.m. 6.35 a.m. – 12.20 a.m. 25/40

Sundays and Public Holidays

5.40 a.m. - 11.10 p.m. 6.35 a.m. - 12.10 a.m. 25/40

Faretable

Inward Outward

\$3.80 per single journey Tai Kok Tsui \$3.80 After Lion Rock Tunnel

\$3.80 \$3.20 Lek Yuen

Journey time 54 minutes

#### New Territories Urban Route No. 87A

Route-13.5 km

Pok Hong to Tai Kok Tsui: via unnamed road, Shui Chuen Au Street, Sha Kok Street, Sha Tin Wai Road, Tai Chung Kiu Road, Che Kung Miu Road, Hung Mui Kuk Road, Lion Rock Tunnel Road, Lion Rock Tunnel, Lung Cheung Road, Nam Cheong Street, Lai Chi Kok Road, Shanghai Street, Argyle Street, Cherry Street, Cherry Street Underpass and roundabout.

Tai Kok Tsui to Pok Hong: via roundabout, Cherry Street Underpass, Tai Kok Tsui Road, unnamed road, Cherry Street, Argyle Street, Reclamation Street, Mong Kok Road, Nathan Road, Lai Chi Kok Road, Prince Edward Road West, Tai Nan Street, Yu Chau Street, Wong Chuk Street, Tai Po Road, Un Chau Street, Nam Cheong Street, Lung Cheung Road, Lion Rock Tunnel, Lion Rock Tunnel Road, Hung Mui Kuk Road, Che Kung Miu Road, Tai Chung Kiu Road, Sha Kok Street, Jat Min Chuen Street, Sha Kok Street and unnamed road.

Timetable

From Pok Hong From Tai Kok Tsui Frequency minutes

5.40 a.m. - 11.10 p.m. 6.25 a.m. - 11.55 p.m. 10/20

Faretable

Non air-conditioned bus services

Inward Outward

\$3.80 per single journey Tai Kok Tsui \$3.80 After Lion Rock Tunnel

\$3.80 \$3.20 Pok Hong

Air-conditioned bus services

Inward Outward

\$5.00 per single journey Tai Kok Tsui \$5.00 After Lion Rock Tunnel

\$5.00 S4.30 Pok Hong

Below scale fare authorized under section 13(4)(b), Public Bus Services Ordinance

Journey time 46 minutes

#### New Territories Urban Route No. 87B

Route-15.3 km

Sun Tin Wai to Tai Kok Tsui: via Sun Tin Wai Estate access road, Sha Tin Tau Road, Che Kung Miu Road, (Hin Keng Street, Fu Kin Street, Tin Sam Street,)\* Hung Mui Kuk Road, Lion Rock Tunnel Road, Lion Rock Tunnel, Lung Cheung Road, Nam Cheong Street, Lai Chi Kok Road, Shanghai Street, Argyle Street, Cherry Street, Cherry Street Underpass and roundabout.

\*Departures between 6.15 a.m. and 9.18 a.m. on weekdays do not operate via Hin Keng Street, Fu Kin Street and Tin Sam Street.

Tai Kok Tsui to Sun Tin Wai: via roundabout, Cherry Street Underpass, Tai Kok Tsui Road, unnamed road, Cherry Street, Argyle Street, Reclamation Street, Mong Kok Road, Nathan Road, Lai Chi Kok Road, Prince Edward Road West, Tai Nan Street, Ceder Street, Yu Chau Street, Wong Chuk Street, Tai Po Road, Un Chau Street, Nam Cheong Street, Lung Cheung Road, Lion Rock Tunnel, Lion Rock Tunnel Road, Hung Mui Kuk Road, (Tin Sam Street, Fu Kin Street, Hin Keng Street)\* Che Kung Miu Road, Sha Tin Tau Road and Sun Tin Wai Estate access road.

\*Departures between 7.05 a.m. and 8.43 a.m. on weekdays do not operate via Tin Sam Street, Fu Kin Street and Hin Keng Street.

Timetable

From Sun Tin Wai

From Tai Kok Tsui

Frequency minutes

Mondays to Saturdays

5.40 a.m. - 11.19 p.m.

6.45 a.m. - 12.19 a.m.

7/25

\*Additional journeys are operated on weekdays as Route No.87P from Hin Keng Bus Terminus to Tai Kok Tsui every 14 minutes during 6,30 a.m. to 9,32 a.m. and from Tai Kok Tsui to Hin Keng Bus Terminus every 13 minutes during 7.00 a.m. to 8.38 a.m.

Sundays and Public Holidays

5.40 a.m. - 11.15 p.m.

6.40 a.m. - 12.15 a.m.

9/17

Faretable

Inward

Outward

\$3.80 per single journey

Tai Kok Tsui \$3.80 After Lion Rock Tunnel \$3.80 \$3.20 Sun Tin Wai

Journey time 55 minutes

## New Territories Urban Route No. 87D

Route--23.7 km

Kam Ying Court to Kowloon KCR Station: via Kam Ying Road, Sai Sha Road, Ma On Shan Town Centre Bus Terminus, Sai Sha Road, Hang Hong Street, Ma On Shan Road, slip road, Sai Sha Road, Hang Tak Street, A Kung Kok Street, Shek Mun Interchange, \*(Tai Chung Kiu Road, Sha Tin Road, Lion Rock Tunnel Road), Lion Rock Tunnel, Waterloo Road, Prince Edward Road West, Nathan Road, Salisbury Road, Chatahma Road South, Cheong Wan Road and On Wan Road.

\*Journeys may be diverted via Tai Chung Kiu Road, Che Kung Miu Road, Hung Mui Kuk Road and Lion Rock Tunnel Road non-stop depending on traffic condition. Kowloon KCR Station to Kam Ying Court: via Cheong Wan Road, Chatham Road South, Salisbury Road, Nathan Road, Argyle Street, Reclamation Street, Mong Kok Road, Sai Yee Street, Argyle Street, Waterloo Road, Lion Rock Tunnel, Lion Rock Tunnel Road, Sha Tin Road, Tai Chung Kiu Road, Shek Mun Interchange, A Kung Kok Street, Hang Shun Street, slip road, Ma On Shan Road, Hang Hong Street, Sai Sha Road and Kam Ying Road.

Timetable

From Kam Ying Court

From Kowloon KCR Station

Frequency minutes

Mondays to Saturdays

5.30 a.m. - 11.10 p.m.

6.45 a.m. - 12.30 a.m.

7/18

Special trips are operated from Ma On Shan Town Centre Bus Terminus to Kowloon KCR Station at 7.00 a.m., 7.40 a.m. and 8.00 a.m.

Sundays and Public Holidays

5.30 a.m. - 11.10 p.m.

6.45 a.m. - 12.30 a.m.

10/20

Faretable

Non air-conditioned bus services

Inward Outward
Court Kowloon KCR Station

Kam Ying Court

\$5.40 Ma On Shan Road/Tai Chung
Kiu Road Junction

Kowloon KCR Station

\$5.40 After Lion Rock Tunnel

\$5.40 \$3.80 Kam Ying Court

\$5.40 \$4.30 After Lion Rock Tunnel

\$5.40 \$4.30 \$3.80 Kowloon KCR Station

Air-conditioned bus services

Inward Outward

Kam Ying Court

\$7.50 Ma On Shan Road/Tai Chung

Kiu Road Junction

Kowloon KCR Station

\$7.50 After Lion Rock Tunnel

\$7.50 \$4.80 Kam Ying Court

\$7.50 \$6.00 After Lion Rock Tunnel

\$7.50 \$6.00 \$4.80 Kowloon KCR Station

Below scale fare authorized under section 13(4)(b), Public Bus Services Ordinance

Journey time

80 minutes

#### New Territories Urban Route No. 87K

Route-13.2 km

University KCR Station to Kam Ying Court (Circular): vai access road to Ma Liu Shui Public Transport Interchange, Tate's Cairn Highway, Ma On Shan Road, Hang Hong Street, Sai Sha Road, Ma On Shan Road, Kam Ying Road, Sai Sha Road, Ma On Shan Town Centre Bus Terminus, Sai Sha Road, Hang Hong Street, Ma On Shan Road, Tate's Cairn Highway and access road to Ma Liu Shui Public Transport Interchange.

Timetable

From University KCR Station

Frequency, minutes

Mondays to Saturdays

5.30 a.m. - 12.00 midnight

3/15

One special trip is operated from the bus stop on Kam Ying Road outside Kam Ying Court to University KCR Station at 5.30 a.m.

Special trips are operated from University KCR Station to Lee On Bus Terminus at 9.41 a.m., 9.44 a.m., 9.50 a.m., 9.57 a.m., 10.04 a.m., 10.08.a.m., 10.15 a.m., 6.18 p.m., 6.30 p.m., 6.42 p.m., 6.54 p.m., 7.18 p.m., 7.30 p.m., 7.45 p.m., and from Lee On Bus Terminus to University KCR Station at 10.36 a.m, 10.39 a.m., 10.45 a.m., 10.52 a.m., 10.59 a.m., 11.03 a.m., 11.10 a.m., 7.13 p.m., 7.25 p.m., 7.37 p.m., 7.49 p.m., 8.13 p.m., and 8.25 p.m. and 8.40 p.m.

Special trips numbered as Route No. 87S are operated from Kam Ying Court to University KCR Station (Circular), omitting Hang Hong Street, from 6.40 a.m. to 9.00 a.m. every 5/10 minutes on weekdays except public holidays.

Special trips numbered as Route No. 87S are operatd from University KCR Station to Kam Ying Court (Circular), omitting Hang Hong Street, from 5.00 p.m. to 7.30 p.m. every 7/10 minutes on weekdays except public holidays.

Special trips are operated from Ma On Shan Town Centre Bus Terminus to University KCR Station from 7.15 a.m. to 8.45 a.m. every 30 minutes on weekdays except public holidays.

Sundays and Public Holidays

5.30 a.m. - 12.00 midnight

4/12

Special trips are operated from University KCR Station to Lee On Bus Terminus at 9.55 a.m., 10.03 a.m., 10.07.a.m., 10.15 a.m., 10.25 a.m., 11.00 a.m., 11.11 a.m., 2.09 p.m., 2.22 p.m., 6.25 p.m., 6.34 p.m., 6.38 p.m., 6.46 p.m., 6.51 p.m., 7.46 p.m., 7.54 p.m., and from Lee On Bus Terminus to University KCR Station at 10.45 a.m., 10.53 a.m., 10.57 a.m., 11.05 a.m., 11.15 a.m., 11.50 a.m., 12.01 p.m., 2.59 p.m., 3.12 p.m., 7.15 p.m., 7.24 p.m., 7.28 p.m., 7.36 p.m., 7.41 p.m., 8.36 p.m. and 8.44 p.m.

Faretable

\$2.70 per single journey
(University KCR Station to Wu Kai Sha — \$2.70)
(Kam Ying Court to University KCR Station — \$2.70)

Journey time
36 minutes

#### New Territories Urban Route No. 88K

Route-8.3 km

Hin Keng to Ho Tung Lau: via Che Kung Miu Road, Hin Keng Street, Fu Kin Street, Tin Sam Street, Hung Mui Kuk Road, Che Kung Miu Road, Tai Wai Bus Terminus, Mei Tin Road, Tai Po Road, Sha Tin Centre Street, Sha Tin Central Bus Terminus, Sha Tin Centre Street, Wang Pok Street, Yuen Wo Road, Fo Tan Road and Lok King Street.

Ho Tung Lau to Hin Keng: via Lok King Street, Fo Tan Road, Yuen Wo Road, Sha Tin Rural Committee Road, Tai Po Road, Sha Tin Central Bus Terminus, Sha Tin Centre Street, Pak Hok Ting Street, Sha Tin Centre Street, Tai Po Road, Tai Wai Road, Mei Tin Road, Tai Wai Bus Terminus, Mei Tin Road, Hung Mui Kuk Road, Tin Sam Street, Fu Kin Street, Hin Keng Street and Che Kung Miu Road.

Timetable

From Hin Keng

From Ho Tung Lau

Frequency minutes

Mondays to Saturdays

5.30 a.m. - 12.00 midnight

5.55 a.m. - 12.10 a.m.

7/15

Additional journeys are operared from Hin Keng to Tai Wai Bus Terminus every 8 minutes during 6.30 a.m. to 9.02 a.m. on days except Sundays and Public Holidays.

Additional journeys, Route No. 88P, are operated from Hing Keng to Sha Tin Central Bus Terminus every 17 minutes during 9.10 a.m. to 7.56 p.m. and from Sha Tin Central Bus Terminus to Hin Keng during 9.35 a.m. to 8.21 p.m. daily.

From Hin Keng

From Ho Tung Lau

Frequency minutes

Sundays and Public Holidays

5.30 a.m. - 12.00 midnight

5.55 a.m. - 12.10 a.m.

7/15

Faretable

\$2.70 per single journey

Journey time

34 minutes

#### New Territories Urban Route No. 88M

#### Route--6.5 km

Hin Keng to Kowloon Tong MTR Station: vai Che Kung Miu Road, Tin Sam Street, Hung Mui Kuk Road, Lion Rock Tunnel Road, Lion Rock Tunnel, Waterloo Road, Cornwall Street, Kent Road and Suffolk Road.

Kowloon Tong MTR Station to Hin Keng: via Suffolk Road, Waterloo Road, Lion Rock Tunnel, Lion Rock Tunnel Road, Hung Mui Kuk Road, Tin Sam Street and Che Kung Miu Road.

#### Timetable

From Kam Ying Court

From Kowloon KCR Station

Frequency minutes

5.50 a.m. + 11.55 p.m.

6.15 a.m. - 12.25 a.m.

10/20

Faretable.

\$2.70 per single journey

Journey time

19 minutes

#### New Territories Urban Route No. 89

# Route-14.7 km

Lek Yuen to Kwun Tong (Yuet Wah Street): via Lek Yuen Street, Wo Che Street, Yuen Wo Road, Tam Kon Po Street, Sha Tin Centre Street, Pak Hok Ting Street, Sha Tin Centre Street, Lion Rock Tunnel Road, Lion Rock Tunnel, Lung Cheung Road, Tai Hom Road, Lung Cheung Road, flyover, Kwun Tong Road, Ngau Tau Kok Road, Hong Ning Road and Mut Wah Street.

Kwun Tong (Yuet Wah Street) to Lek Yuen: via Yuet Wah Street, Hip Wo Street, Tung Yan Street, Yue Man Square, Hong Ning Road, Ngau Tau Kok Road, Kwun Tong Road, Lung Cheung Road, Lion Rock Tunnel, Lion Rock Tunnel Road, Sha Tin Centre Street, Sha Tin Central Bus Terminus, Sha Tin Centre Street, Wang Pok Street, Yuen Wo Road, Wo Che Street and Lek Yuen Estate access road.

## Timetable

From Lek Yuen

From Kwun Tong (Yuen Wah Street) Frequency minutes

Mondays to Saturdays

5.50 a.m. - 12.20 a.m.

5.47 a.m. - 12.15 a.m.

6/15

From Lek Yuen	From Kwun Tong (Yuen Wah Street)	Frequency minutes
	Sundays and Public Holidays	
5.50 a.m 12.20 a.m.	5.47 a.m. – 12.15 a.m.	7/15

Non air-conditioned bus services

Inward Outward \$3.80 per single journey Kwun Tong (Yuet Wah Street) \$3.80 Lion Rock Tunnel Toll Plaza \$3.80 \$3.20 Lek Yuen

Air-conditioned bus services

Inward Outward \$5.00 per single journey Kwun Tong (Yuet Wah Street) \$5.00 Lion Rock Tunnel Toll Plaza \$5.00 \$4.30 Lek Yuen Below scale fare authorized under section 13(4)(b), Public Bus Services Ordinance

Journey time 43 minutes

#### New Territories Urban Route No. 89B

# Route-13.7 km

Sha Tin Wai to Kwun Tong (Elegance Road): via Kong Pui Street, Sha Kok Street, Tai Chung Kiu Road, Che Kung Miu Road, Hung Mui Kuk Road, Lion Rock Tunnel Road, Lion Rock Tunnel, Lung Cheung Road, Po Kong Village Road Interchange, Po Kong Village Road, Choi Hung Road, Choi Hung access Road, Prince Edward Road East, Kwun Tong Road, Tung Yan Street, Yue Man Square, Hong Ning Road and Ngau Tau Kok Road.

Kwun Tong (Elegance Road) to Sha Tin Wai: via Ngau Tau Kok Road, Elegance Road, Kwun Tong Road, Lung Cheung Road, Hammer Hill Road, Choi Hung Road, Po Kong Village Road, Lung Cheung Road, Lion Rock Tunnel, Lion Rock Tunnel Road, Hung Mui Kuk Road, Che Kung Miu Road, Tai Chung Kiu Road, Sha Kok Street, Jat Min Chuen Street, Sha Kok Street, Kong Pui Street and Yi Shing Square.

Timetable From Sha Tin Wai	From Kwun Tong	Frequency minutes
	Mondays to Saturdays	
5.40 a.m 12.15 a.m.	6.00 a.m 12.35 a.m.	7/15
	Sundays and Public Holidays	
5.40 a.m. – 12.10 a.m.	6.00 a.m 12.25 a.m.	8/15
Faretable		

Outward

raretable

Inward

Kwun Tong \$3.80 per single journey \$3.80 After Lion Rock Tunnel \$3.80 \$3.20 Sha Tin Wai

Journey time 40 minutes

# New Territories Express Route No. 89C

#### Route-19.6 km

Heng On to Kwun Tong (Tsui Ping Road): via Hang Kam Street, Hang Hong Street, Ma On Shan Road, slip road, Sai Sha Road, Hang Tak Street, Hang Shun Street, Chevalier Garden Bus Teminus, Hang Shun Street, A Kung Kok Street, Shek Mun Interchange, Tai Chung Kiu Road, Siu Lek Yuen Road, Tate's Cairn Tunnel, Hammer Hill Road, roundabout, Hammer Hill Road, Choi Hung Road, roundabout, Choi Hung access road, Prince Edward Road East, Kwun Tong Road and Tsui Ping Road.

Kwun Tong (Tsui Ping Road) to Heng On: via Tsui Ping Road, Lei Yue Mun Road, Road CK1, Cha Kwo Ling Road, Lei Yue Mun Road, Kwun Tong Road, Lung Cheung Road, Hammer Hill Road, roundabout, Choi Hung Road, Po Kong Village Road, Po Kong Village Road Interchange, Tate's Cairn Tunnel, Sha Tin Wai Road, Siu Lek Yuen Road, Tai Chung Kiu Road, Shek Mun Interchange, A Kung Kok Street, Hang Shun Street, Chevalier Garden Bus Terminus, Hang Shun Street, slip road, Ma On Shan Road, Hang Hong Street and Hang Kam Road.

#### Timetable

From Heng On	From Kwun Tong (Tsui Ping Road)	Frequency minutes
	Mondays to Saturdays	
5.30 a.m 12.00 midnight	5,45 a,m 12,01 a.m.	8/18
	Sundays and Public Holidays	
5.30 a.m 12.00 midnight	5.45 a.m. – 12.01 a.m.	15/18

# Faretable

Inward	Outward
Heng On	Kwun Tong (Tsui Ping Road)
\$5.20 Ma On Shan Road/Tai Chung	\$5.20 After Tate's Cairn Tunnel
Kiu Road Junction	\$5.20 \$3.80 Chevalier Garden Bus
\$5.20 After Tate's Cairn Tunnel	Terminus
\$5.20 \$4.30 \$3.80 Kwun Tong	\$5.20 \$3.80 \$2.70 Heng On
(Tsui Ping Road)	

Below scale fare authorized under section 13(4)(b), Public Bus Services Ordinance

Journey time 55 minutes

## New Territories Express Route No. 89D

#### Route-21.6 km

Lee On to Lam Tin MTR Station: via Lee On Estate access road, Kam Ying Road, Ma On Shan Road, Sai Sha Road, Hang Hong Street, Ma On Shan Road, slip road, Sai Sha Road, Hang Tak Street, A Kung Kok Street, Shek Mun Interchange, Tate's Cairn Highway, (Sin Lek Yuen Road, Kwong Yuen Bus Terminus, Sin Lek Yeun Road, Tate's Cairn Highway,)\* Tate's Cairn Tunnel, Hammer Hill Road, roundabout, Hammer Hill Road, Choi Hung Road, roundabout, Choi Hung accesss road, Prince Edward Road East, Kwun Tong Road and Lei Yue Mun Road.

\*Departures during 6.15 a.m. to 10.16 a.m. and 3.38 p.m. to 7.27 p.m. on Mondays to Saturdays, and 9.18 a.m. to 6.23 p.m. on Sundays and Public Holidays do not operate via Kwong Yuen, and may be diverted via Tate's Cairn Highway, Siu Lek Yuen Road and Tate's Cairn Highway depending on traffic condition.

Lam Tin MTR Station to Lee On: via Lei Yuen Mun Road, Kwun Tong Road, Lung Cheung Road, Hammer Hill Road, Fung Tak Road, Lung Poon Street, Tai Hom Road, Tate's Cairn Tunnel, (Sha Tin Wai Road, Sin Lek Yuen Road, Kwong Yuen Bus Terminus, Sin Lek Yuen Road,)\* Tate's Cairn Highway, Shek Mun Interchange, A Kung Kok Street, Hang Shun Street, Ma On Shan Road, Hang Hong Street, Sai Sha Road, Ma On Shan Road, Kam Ying Road and Lee On Estate access road.

\*Departures during 6.35 a.m. to 10.25 a.m. and 3.24 p.m. to 7.39 p.m. on Mondays to Saturdays and 9.31 a.m. to 6.34 p.m. on Sundays and Public Holidays do not operated via Kwong Yuen.

Timetable

From Lee On

From Lam Tin MTR Station

Frequency minutes

5.30 a.m. - 12.00 midnight

5.50 a.m. - 12.10 a.m.

8/20

Faretable

Non air-conditioned bus services

Inward

Outward

Lee OnLam Tin MTR Station\$5.40Kwong Yuen\$5.40After Tate's Caim Tunnel\$5.40\$4.30After Tate's Caim Tunnel\$5.40\$3.80Lee On

\$5.40 \$4.30 \$3.80 Lam Tin MTR Station

Air-conditioned bus services

Inward

Outward

 Lee On
 Lam Tin MTR Station

 \$7.50
 Kwong Yuen
 \$7.50
 After Tate's Cairn Tunnel

 \$7.50
 \$6.00
 After Tate's Cairn Tunnel
 \$7.50
 \$4.80
 Lee On

 \$7.50
 \$4.80
 Lam Tin MTR Station

Below scale fare authorized under section 13(4)(b), Public Bus Services Ordinance

Journey time
55 minutes

#### New Territories Express Route No. 89X

Route-15.3 km

Sha Tin KCR Station to Kwun Tong (Yuet Wah Street): via Sha Tin Station Circuit, Sha Tin Rural Committee Road, Tai Po Road, Sha Tin Central Bus Terminus, Sha Tin Centre Street, Wang Pok Street, Yuen Wo Road, Sha Tin Rural Committee Road, Tai Chung Kiu Road, Siu Lek Yuen Road, Ngan Shing Street, Chap Wai Kon Street, Ngau Pei Sha Street, Sha Tin Wai Road, Siu Lek Yuen Road, Tate's Cairn Tunnel, Hammer Hill Road, roundabout, Hammer Hill Road, Choi Hung Road, roundabout, Choi Hung access road, Prince Edward Road East, Kwun Tong Road, Hong Ning Road and Mut Wah Street.

Kwun Tong (Yuet Wah Street) to Sha Tin KCR Station: via Yuen Wah Street, Hip Wo Street, Tung Yan Street, Yuen Man Square, Hong Ning Road, Kwun Tong Road, Lung Cheung Road, Tate's Cairn Tunnel, Sha Tin Wai Road, Ngau Pei Sha Street, Chap Wai Kon Street, Ngan Shing Street, Siu Lek Yuen Road, Tai Chung Kiu Road, Sha Tin Rural Committee Road and Sha Tin Station Circuit.

Timetable

From Sha Tin KCR Station	From Kwun Tong	Frequency minutes
	Mondays to Saturdays	
5.40 a.m 11.50 p.m.	6.00 a.m 12.00 midnight	13/25
	Sundays and Public Holidays	
5.40 a.m 11.45 p.m.	6.00 a.m 12.00 midnight	15/25

Faretable

Inward Outward

Sha Tin KCR StationKwun Tong (Yuet Wah Street)\$4.60After Tate's Cairn Tunnel\$4.60After Tate's Cairn Tunnel\$4.60\$3.80Kwun Tong (Yuet Wah Street)\$4.60\$3.20Sha Tin KCR Station

Below scale fare authorized under section 13(4)(b), Public Bus Services Ordinance

Journey time

49 minutes

# New Territories Air-conditioned Services Route No. 90

Route-9.8 km

Tiu Keng Leng to Choi Hung: via Po Lam Road South, Po Lam Road, Anderson Road, Clear Water Bay Road, Lung Cheung Road, Hammer Hill Road and Choi Hung access road.

Choi Hung to Tiu Keng Leng: via Choi Hung roundabout, Hammer Hill Road flyover, Hammer Hill Road, roundabout, Hammer Hill Road, slip road, Lung Cheung Road, Clear Water Bay Road, New Clear Water Bay Road, Clear Water Bay Road, Anderson Road, Po Lam Road and Po Lam Road South.

Timetable

From Tiu Keng Leng From Choi Hung Frequency minutes

Mondays to Saturdays

6.20 a.m. - 11,56 p.m. 5.55 a.m. - 11.26 p.m. 16/40

Special trips are operated form Tiu Keng Leng to Hang Hau (circular) at 6.50 a.m., 7.00 a.m., 7.15 a.m., 7.30 a.m. and 7.45 a.m. in the morning and at 3.25 p.m., 3.40 p.m., 3.55 p.m. and 4.10 p.m. in the afternoon.

Sundays and Public Holidays

6.50 a.m. – 12.00 midnight 6.27 a.m. – 11.30 p.m 16/40

(Service may be suspended at short notice in the event of inclement weather.)

Faretable

\$4.80 per single journey

(\$3.80 for trips between Tiu Keng Leng and Hang Hau)

Below scale fare authorized under section 13(4)(b), Public Bus Services Ordinance

Journey time

30 minutes

## New Territories Urban Route No. 91

Route-16.4 km

Choi Hung to Clear Water Bay: via Choi Hung roundabout, Hammer Hill Road flyover, Hammer Hill Road, roundabout, Hammer Hill Road, slip road, Lung Cheung Road, Clear Water Bay Road, New Clear Water Bay Road, Clear Water Bay Road, University Road, Clear Water Bay Road and Tai O Mun Road.

Clear Water Bay to Choi Hung: via Tai O Mun Road, Clear Water Bay Road, University Road, Clear Water Bay Road, Lung Cheung Road, Hammer Hill Road and Choi Hung access road.

Timetable

From Choi Hung From Clear Water Bay Frequency minutes

6.00 a.m. - 10.24 p.m.

6.22 a.m. - 11.06 p.m.

12/16

On Sundays and public holidays (June to September only), the number of basic hourly departures will be 6 instead of 5.

Faretable

Inward

Outward

Clear Water Bay \$4.30 Tseng Lan Shue \$4.30 \$3.80 Choi Hung Choi Hung \$4.30 Tseng Lan Shue \$4.30 \$3.80 Clear Water Bay

Journey time 42 minutes

## New Territories Urban Route No. 91M

Route-11.8 km

Hang Hau (On Ning Garden) to Choi Hung MTR Station: via Pui Shing Road, Sheung Ning Road, Po Ning Road, Hang Hau Road, Clear Water Bay Road, University Road and Clear Water Bay Road.

Choi Hung MTR Station to Hang Hau (On Ning Garden): via Clear Water Bay Road, Lung Cheung Road, Clear Water Bay Road, New Clear Water Bay Road, Clear Water Bay Road, University Road, Clear Water Bay Road, Hang Hau Road, Po Ning Road (roundabout, Po Ning Road)\* Sheung Ning Road, Chung Wa Road and Pui Shing Road.

\*Journeys after 6.00 p.m. will be diverted to operate via Po Ning Road, roundabout and Po Ning Road daily.

Tim	eta.	ble

From Hang Hau	From Choi Hung MTR Station	Frequency minutes
	Mondays to Saturdays	
5.45 a.m 11.45 p.m.	6.00 a.m. — 12.00 midnight	8/20
	Sundays and Public Holidays	
5.45 a.m 11.45 p.m.	6,00 a.m 12.00 midnight	9/20

Faretable

\$3.20 per single journey

Journey time
33 minutes

#### New Territories Recreation Route No. 91R

Route-17.4 km

Wong Tai Sin To Clear Water Bay: via Tung Tau Tsuen Road, Shatin Pass Road, Choi Hung Road, Choi Hung Road, Choi Hung access road, Choi Hung Bus Terminus, Choi Hung roundabout, Hammer Hill Road flyover, Hammer Hill Road, roundabout, Hammer Hill Road, slip road, Lung Cheung Road, Clear Water Bay Road, New Clear Water Bay Road, Clear Water Bay Road and Tai O Mun Road.

Clear Water Bay to Wong Tai Sin: via Tai O Mun Road, Clear Water Bay Road, New Clear Water Bay Road, Clear Water Bay Road, Lung Cheung Road, Hammer Hill Road, Choi Hung roundabout, Choi Hung Road, Shatin Pass Road and Ting Tau Tsuen Road.

Timetable

From Wong Tai Sin

From Clear Water Bay

Frequency minutes

Sundays and Public Holidays --- May to September (Weather Permitting)

7.30 a.m. - 7.10 p.m.

8.20 a.m. - 8.00 p.m.

10/20

Service may be cancelled at short notice Frequency may be adjusted to suit traffic requirements

Faretable

\$8.80 per single journey

Journey time

45 minutes

# New Territories Urban Route No. 92

Route-14.2 km

Choi Hung to Sai Kung: via Choi Hung roundabout, Hammer Hill Road flyover, Hammer Hill Road, roundabout, Hammer Hill Road, slip road, Lung Cheung Road, Clear Water Bay Road, New Clear Water Bay Road, Clear Water Bay Road, Hiram's Highway, Po Tung Road and Fuk Man Road.

Sai Kung to Choi Hung: via Wai Man Road, Fuk Man Road, Po Tung Road, Hiram's Highway, Clear Water Bay Road, Lung Cheung Road, Hammer Hill Road and Choi Hung access road.

Timetable

From Choi Hung

From Sai Kung

Frequency minutes

Mondays to Saturdays

6.00 a.m. - 11.02 p.m.

6.00 a.m. - 11.45 p.m.

6/15

Sundays and Public Holidays

6.00 a.m. - 11.00 p.m.

6.00 a.m. - 11.45 p.m.

6/15

Additional journeys may be operated on Sundays and public holidays to meet traffic requirements.

Faretable

\$3.50 per single journey

Journey time

38 minutes

#### New Territories Urban Route No. 93A

#### Route-8.7 km

Po Lam to Kwun Tong Ferry: via Road L2, Yan King Road, Po Lam Road North, Po Lam Road, Sau Mau Ping Road, Hiu Kwong Street, Hip Wo Street, Hoi Yuen Road and Kwun Tong Ferry Concourse access road.

Kwun Tong Ferry to Po Lam: via Wai Yip Street, King Yip Street, \*(Cha Kwo Ling Road, Lei Yue Mun Road,) Kwun Tong Road, Hip Wo Street, Hiu Kwong Street, Sau Mau Ping Road, Po Lam Road, Po Lam Road North and Po Fung Road.

- \* Journeys may be diverted to operate via Shing Yip Street and Hoi Yuen Road during the following periods depending on traffic condition:
- (i) between 7.00 a.m. and 9.30 a.m.,
- (ii) after 6.00 p.m.
- (iii) the whole day on Sundays and public holidays.

Po Lam to Kwun Tong MTR Station (Special Trips): via Road L2, Yan King Road, Po Fung Road, Po Lam Road North, Po Hong Road, Tseung Kwan O Tunnel Road, Tseung Kwan O Tunnel, Tseung Kwun O Tunnel Road, Tseung Kwan O Road, Cha Kwo Ling Road, Lei Yue Mun Road and Kwun Tong Road.

Timetable

From Po Lam

From Kwun Tong Ferry

Frequency minutes

Mondays to Saturdays

5.30 a.m. - 12.01 a.m.

6.05 a.m. - 12.22 a.m.

5/10

Special trips depart form Po Lam between 7.00 a.m. and 9.00 a.m. at 12 minutes frequency From Po Lam, six additional trips will be operated between 6.30 a.m. and 8.00 a.m. From Kwun Tong Ferry, three additional trips will be operated between 7.00 a.m. and 7.30 a.m.

Sundays and Public Holidays

5.30 a.m. - 12.01 a.m.

6.05 a.m. - 12.22 a.m.

5/10

Faretable

\$2.70 per single journey

Journey time

31 minutes

#### New Territories Urban Route No. 93K

#### Route-19.3 km

Po Lam to Mong Kok KCR Station: via Road L2, Yan King Road, Po Fung Road, Po Lam Road North, Po Lam Road, Sau Mau Ping Road, Tseung Kwan O Road, Cha Kwo Ling Road, Lei Yue Mun Road, Kwun Tong Road, Prince Edward Road East, Prince Edward Road West, Ma Tau Chung Road, Ma Tau Wai Road, Chatham Road North, Gascoigne Road, Nathan Road, Argyle Street, Reclamation Street, Mong Kok Road, Sai Yee Street, Argyle Street and Luen Wan Street.

Mong Kok KCR Station to Po Lam: via Luen Wan Street, Bute Street, Sai Yee Street, Prince Edward Road West, Nathan Road, Gascoigne Road, Chatham Road North, Ma Tau Wai Road, Ma Tau Chung Road, Prince Edward Road West, Prince Edward Road East, Kwun Tong Road, Lei Yue Mun Road, Tseung Kwan O Road, Sau Mau Ping Road, Po Lam Road, Po Lam Road North, Road L2. Yan King Road and Po Fung Road.

Timetable From Po Lam	From Mong Kok KCR Station	Frequency minutes
	Mondays to Saturdays	
5.30 a.m. – 11.54 p.m.	6.00 a.m 12.11 a.m.	5/15
	Sundays and Public Holidays	
5.30 a.m 12.02 midnight	6.00 a.m 12.08 a.m.	7/15

Non air-conditioned bus services

Inward	Outward
Po Lam	Mong Kok KCR Station
\$4.80 Sau Mau Ping Road/Hiu Kwong Street	\$4.80 Kwun Tong Road near Yue Man Squrare
\$4.80 \$3.80 Mong Kok KCR Station	\$4.80 \$3.20 Po Lam Road \$4.80 \$3.20 \$2.70 Po Lam

#### Air-conditioned bus services

	Inward	Outward
Po Lan	п	Mong Kok KCR Station
\$7.00	Sau Mau Ping Road/Hiu Kwong	\$7.00 Kwun Tong Road near Yue Man
	Street	Squrare
\$7.00	\$5.40 Mong Kok KCR Station	\$7.00 \$4.80 Po Lam Road
	-	\$7.00 \$4.80 \$3.80 Po Lam

Below scale fare authorized under section 13(4)(b), Public Bus Services Ordinance

Journey time 72 minutes

# New Territories Urban Route No. 93M

# Route-16.9 km

Po Lam to Lam Tin MTR Station (Circular): via Road L2, Yan King Road, Po Fung Road, Po Lam Road North, Po Lam Road, Sau Mau Ping Road, Tseung Kwan O Road, Lei Yue Mun Road, Kai Tin Road, Tak Tin Street, Lin Tak Road, Sau Mau Ping Road, Po Lam Road, Po Lam Road North, Road L2, Yan King Road, Po Fung Road.

#### Timetable

From Po Lam	Frequency minutes
Mondays to Saturdays	
5.40 a,m 12.10 a.m.	11/20
Sundays and Public Holidays	
5.40 a.m 12.10 a.m.	11/20

## Faretable

\$2.70 per single journey
(Po Lam to Lam Tin MTR Station — \$2.70)
(Lam Tin MTR Station to Po Lam — \$2.70)

Journey time

61 minutes

#### New Territories Rural Route No. 94

Route-14.8 km

Sai Kung to Wong Shek Pier: via Wai Man Road, Fuk Man Road, Po Tung Road, Tai Mong Tsai Road and Pak Tam Road.

Wong Shek Pier to Sai Kung: via Pak Tam Road, Tai Mong Tsai Road, Po Tung Road and Fuk Man Road.

Timetable

From Sai Kung From Wong Shek Pier Frequency minutes

Mondays to Saturdays

6.30 a.m. - 7.00 p.m. 7.05 a.m. - 7.35 p.m. 30/60

Additional journey:--

Sai Kung to Tai Mong Tsai at 6.00 a.m. and 8.00 p.m. Tai Mong Tsai to Sai Kung at 6.15 a.m. and 8.15 p.m.

Sundays and Public Holidays

8.00 a.m. - 7.00 p.m. 8.35 a.m. - 7.40 p.m. Hourly

Additional journey:-

Sai Kung to Tai Mong Tsai at 6.45 a.m., 7.15 a.m., 7.45 a.m., and 8.00 p.m. Tai Mong Tsai to Sai Kung at 7.00 a.m., 7.30 a.m., 8.00 a.m. and 8.15 p.m.

Faretable

Non air-conditioned bus services

Outward Inward

 Sai Kung
 Wong Shek Pier

 \$3.80
 Tai Mong Tsai
 \$3.80
 Tai Mong Tsai

 \$3.80
 \$3.50
 Wong Shek Pier
 \$3.80
 \$2.40
 Sai Kung

Approved for carriage of baggage adn goods exceeding 4.5 kg but not exceeding 4.5 kg in weight on non air-conditioned vehicle only

Air-conditioned bus services

Outward Inward

 Sai Kung
 Wong Shek Pier

 \$5.40
 Tai Mong Tsai
 \$5.40
 Tai Mong Tsai

 \$5.40
 \$4.80
 Wong Shek Pier
 \$5.40
 \$3.20
 Sai Kung

Below scale fare authorized under section 13(4)(b), Public Bus Services Ordinance

Journey time
30 minutes

#### New Territories Urban Route No. 95

#### Route-16.2 km

Tsui Lam to Jordan Road Ferry: via Tsui Lam Road, Po Lam Road North, Hong Sing Garden Bus Terminus, Po Lam Road North, Po Lam Road, Sau Mau Ping Road, Shun Lee Tsuen Road, New Clear Water Bay Road, Clear Water Bay Road, Lung Cheung Road, Hammer Hill Road, Choi Hung Road, Prince Edward Road East, Prince Edward Road West, Nathan Road and Jordan Road.

Jordan Road Ferry to Tsui Lam: via Jordan Road, Nathan Road, Argyle Street, Shanghai Street, Mong Kok Road, Sai Yeung Choi Street, Argyle Street, Prince Edward Road West, Prince Edward Road East, Lung Cheung Road, Clear Water Bay Road, New Clear Water Bay Road, Shun Ching Street, Shun Lee Tsuen Road, Sau Mau Ping Road, Po Lam Road, North and Tsui Lam Road.

Timetable From Tsui Lam	From Jordan Road Ferry	Frequency minutes
	Mondays to Saturdays	
5.45 a.m. – 11.50 p.m.	6.15 a.m 12.08 a.m.	9/20
	Sundays and Public Holidays	
5.45 a.m 11.52 p.m.	6.15 a.m. – 12.10 a.m.	9/20
Faretable		

Tsui La	am	Jordan Road Ferry
\$4.30	Sau Mau Ping Road	\$4.30 Choi Hung, Lung Cheung Road
\$4,30	\$3.80 Jordan Road Ferry	\$4.30 \$3.20 Po Lam Road
		\$4.30 \$3.20 \$2.70 Tsui Lam

Outward

Journey time 60 minutes

Inword

#### New Territories Urban Route No. 95M

#### Route-7.1 km

Tsui Lam to Kwun Tong (Elegance Road): via Tsui Lam Road, Po Lam Road North, Hong Sing Garden Bus Terminus, Po Lam Road North, Po Lam Road, Sau Mau Ping Road, Hip Wo Street, Tung Yan Street, Yue Man Square, Hong Ning Road and Ngau Tau Kok Road.

Kwun Tong (Elegance Road) to Tsui Lam: via Ngau Tau Kok Road, Elegance Road, Kwun Tong Road, Hip Wo Street, Sau Mau Ping Road, Po Lam Road, Po Lam Road North and Tsui Lam Road.

From Tsui Lam	From Kwun Tong	Frequency minutes
	Mondays to Saturdays	
6.05 a.m 12.35 a.m.	6.15 a.m. – 12.35 a.m.	6/15
	Sundays and Public Holidays	
6.05 a.m. – 12.32 a.m.	6.15 a.m. — 12.33 a.m.	6/15

Faretable

Timetable

\$2.70 per single journey

Journey time 25 minutes

# New Territories Recreation Route No. 96R

Route-30.7 km

Choi Hung to Wong Shek Pier: via Choi Hung roundabout, Hammer Hill Road flyover, Hammer Hill Road, roundabout, Hammer Hill Road, slip road, Lung Cheung Road, Clear Water Bay Road, New Clear Water Bay Road, Clear Water Bay Road, Hiram's Highway, Po Tung Road, Fuk Man Road, Sai Kung Town Bus Temrinus, Wai Man Road, Fuk Man Road, Po Tung Road, Tai Mong Tsai Road and Pak Tam Road.

Wong Shek Pier to Choi Hung: via Pak Tam Road, Tai Mong Tsai Road, Po Tung Road, Fuk Man Road, Sai Kung Town Bus Terminus, Wai Man Road, Fuk Man Road, Po Tung Road, Hiram's Highway, Clear Water Bay Road, New Clear Water Bay Road, Clear Water Bay Road, Lung Cheung Road, Hammer Hill Road and Choi Hung Road access road.

Timetable

From Choi Hung

From Wong Shek Pier

Frequency minutes

Sundays and Public Holidays (Weather Permitting)

7.30 a.m. - 6.20 p.m.

8.40 a.m. - 7.30 p.m.

15/20

Service may be cancelled at short notice Frequency may be adjested to suit traffic requirements

Faretable

Outward

Inward

Choi Hung	Wong Shek Pier
\$10.90 Sai Kung	\$10.90 Pak Tam Chung
\$10.90 \$7.70 Tai Mong Tsai	\$10.90 \$9.90 Tai Mong Tsai
\$10.90 \$7.70 \$5.50 Pak Tam Chung	\$10.90 \$9.90 \$8.80 Sai Kung
\$10.90 \$7.70 \$5.50 \$3.80 Wong Shek Pier	\$10.90 \$9.90 \$8.80 \$6.60 Choi Hung

Journey time 65 minutes

#### New Territories Urban Route No. 98A

Route-10.1 km

Hang Hau (North) to Kwun Tong (Yue Man Square): via Po Ning Road, Hang Hau Road roundabout, Po Ning Road, Sheung Ning Road, Chung Wa Road, Pui Shing Road, Sheung Ning Road, Po Ning Road, Po Lam Road North, Po Lam Road, Sau Mau Ping Road, Tseung Kwan O Road, Cha Kwo Ling Road, Lei Yue Mun Road, Kwun Tong Road, Hip Wo Street, Tung Yan Street, Yue Man Square, Hong Ning Road, Mut Wah Street and Fu Yan Street.

Kwun Tong (Yue Man Square) to Hang Hau (North): via Tung Yan Street, Kwun Tong Road, Lei Yuen Mun Road, Tseung Kwan O Road, Sau Mau Ping Road, Po Lam Road, Po Lam Road North, Po Ning Road, Sheung Ning Road, Chun Wa Road, Pui Shing Road, Sheung Ning Road and Po Ning Road.

Hang Hau (North) to Kwun Tong MTR Station (Special Trips): via Po Ning Road, Hang Hau Road roundabout, Chiu Shun Road, Ngan O Road, Pui Shing Road, Sheung Ning Road, Po Ning Road, Po Lam Road North, Po Fung Road, Po Hong Road, Tseung Kwan O Tunnel Road, Tseung Kwan O Tunnel, Tseung Kwan O Tunnel Road, Tseung Kwan O Road, Cha Kwo Ling Road, Lei Yue Mun Road and Kwun Tong Road.

Kwun Tong MTR Station to Hang Hau (North) (Special Trips): via Kwun Tong Road, Lei Yue Mun Road, Tseung Kwan O Road, Tseung Kwan O Tunnel Road, Tseung Kwan O Tunnel, Tseung Kwan O Tunnel Road, unnamed road, Po Hong Road, Po Fung Road, Yan King Road, Po Lam Road North and Po Ning Road.

Timetable

From Hang Hau (North) From Kwun Tong Frequency
minutes

Mondays to Saturdays

5,40 a.m. – 11,45 a.m. 6.15 a.m. – 12,20 a.m. 4/9

Special trips depart from Hang Hau (North) and Kwun Tong MTR Station between 6.30 a.m. and 9.00 a.m. at 4/5 minutes frequency.

Sundays and Public Holidays

5.40 a.m. – 11.45 a.m. 6.15 a.m. – 12.20 a.m. 4/8

Faretable

Non air-conditioned bus services

\$3.20 per single journey

Air-conditioned bus services

\$4.50 per single journey

Below scale fare authorized under section 13(4)(b), Public Bus Services Ordinance

Journey time

34 minutes

#### New Territories Urban Route No. 98C

#### Route-23.7 km

Hang Hau (North) to Mei Foo: via Po Ning Road, Hang Hau roundabout, Po Ning Road, Sheung Ning Road, Chung Wa Road, Pui Shing Road, Sheung Ning Road, Po Ning Road, Po Lam Road North, Po Lam Road, Sau Mau Ping Road, Tseung Kwan O Road, Kwun Tong Bypass, Princess Edward Road East, Prince Edward Road West, Argyle Street, Nathan Road, Cheung Sha Wan Road and Lai Chi Kok Road.

Mei Foo to Hang Hau (North): via Lai Chi Kok Road, Cheung Sha Wan Road, Nathan Road, Mong Kok Road, Sai Yee Street, Argyle Street, Prince Edward Road West, Prince Edward Road East, Kwun Tong Bypass, Tseung Kwan O Road, Sau Mau Ping Road, Po Lam Road North, Po Ning Road, Sheung Ning Road, Chung Wa Road, Pui Shing Road, Sheung Ning Road and Po Ning Road.

Timetable

From Hang Hau (North) From Mei Foo Frequency minutes

Mondays to Saturdays only (No service on Sundays and Public Holidays)

6.45 a.m. - 8.50 a.m. 8.20 a.m. - 9.20 a.m. 10/15 3.25 p.m. - 5.31 p.m. 4.05 p.m. - 6.50 p.m. 12/15

Faretable

\$6.00 per single journey (Po Lam Road to Hang Hau (North) -- \$3.50)

Journey time

20 minutes

7/15

# New Territories Express Route No. 98D

Route-20.0 km

Hang Hau (North) to Tsim Sha Tsui East: via Po Ning Road, Hang Hau Road roundabout, Po Ning Road, Sheung Ning Road, Chung Wa Road, Pui Shing Road, Sheung Ning Road, Po Ning Road, Po Lam Road North, Po Fung Road, Po Hong Road, Tseung Kwan O Tunnel Road, Tseung Kwan O Tunnel, Tseung Kwan O Road, Kwun Tong Bypass, Kai Fuk Road, Airport Tunnel, East Kowloon Way, Chatham Road North, Chatham Road South, Gascoigne Road, Iordan Road, Nathan Road, Salisbury Road, Chatham Road South, Cheong Wan Road, Hong Tai Path, Hong Wing Path and Hong Tat Path.

Tsim Sha Tsui East to Hang Hau (North): via Science Museum Road, Cheong Wan Road, Chatham Road South, Sailsbury Road, Nathan Road, Gascoigne Road, Chataham Road South, Chatham Road North, East Kowloon Way, Airport Tunnel, Kai Fuk Road, Kwun Tong Bypass, Tseung Kwan O Road, Tseung Kwan O Tunnel Road, Tseung Kwan O Tunnel Road, Tseung Kwan O Tunnel Road, unnamed road, Po Hong Road, Po Fung Road, Yan King Road, Po Lam Road North, Po Ning Road, Sheung Ning Road, Chung Wa Road, Puk Shing Road, Sheung Ning Road and Po Ning Road.

Timetable

From Hang Hau (North)	From Jordan Road Ferry	Frequency minutes

Non air-conditioned and air-conditioned bus services

Mondays to Saturdays

5.45 a.m. – 11.00 p.m. 7.05 a.m. – 12.00 midnight 5/20

Sundays and Public Holidays 8.05 a.m. - 12.00 midnight

This timetable reflents the combined frequency of air-conditioned and non air-conditioned vehicles; and air-conditioned buses should not be despatched consecutively throughout the

Faretable

operation period.

Non air-conditioned bus services

5.45 a.m. - 11.00 a.m.

Inward Outward

Hang Hau (North)

\$5.40 After Airport Tunnel

\$5.40 \$3.50 Tsim Sha Tsui Bast

Jordan Road Ferry

\$5.40 Tseung Kwan O Tunnel

\$5.40 \$3.50 Hang Hau (North)

Air-conditioned bus services

Inward Outward

Hang Hau (North) Jordan Road Ferry \$7.50 After Airport Tunnel \$7.50 Tseung Kwan O Tunnel

\$7.50 After Airport Tunnel \$7.50 Iseling Kwan O Tunnel \$7.50 \$4.80 Tsim Sha Tsui East \$7.50 \$4.80 Hang Hau (North)

Below scale fare authorized under section 13(4)(b), Public Bus Services Ordinance

Journey time 55 minutes

#### New Territories Urban Route No. 99

Route-8.6 km

Sai Kung to Nai Chung: via Wai Man Road, Fuk Man Road, Po Tung Road, Tai Mong Tsai Road and Sai Sha Road.

Nai Chung to Sai Kung: via Sai Sha Road, Tai Mong Tsai Road, Po Tung Road and Fuk Mn Road.

#### Timetable

From Sai Kung	From Nai Chung	Frequency
	Mondays to Saturdays	
6.30 a.m. 7.15 a.m. — 9.15 p.m. 11.15 a.m. — 3.15 p.m. 5.15 p.m. — 7.15 p.m.	6.52 a.m. 7.37 a.m. – 9.37 p.m. 11.37 a.m. – 3.37 p.m. 5.37 p.m. – 7.37 p.m.	Hourly Hourly Hourly
	Sundays and Public Holidays	
8.15 a.m 11.15 a.m. 1.30 a.m 3.30 p.m. 5.15 p.m 7.15 p.m.	8.37 a.m 11.37 a.m. 1.52 p.m 3.52 p.m. 5.37 p.m 7.37 p.m.	Hourly 2 Hours Hourly

# Faretable

Outward	Inward
Sai Kung	Nai Chung
\$2.80 Tai Wan	\$2.80 Tai Wan
\$2.80 \$2.20 Nai Chung	\$2.80 \$2.20 Sai Kung

Approved for carriage of baggage and goods exceeding 4.5 kg but not exceeding 45 kg in weight

Journey time

18 minutes

## New Territories Air-conditioned Services Route No. 230X

Route-18.2 km

Allway Gardens to Whampoa Garden: via Tsuen King Circuit, Castle Peak Road, Tai Chung Road, Tsuen Wan Road, Kwai Chung Road, Cheung Sha Wan Road, Lai Chi Kok Road, West Kowloon Corridor, Prince Edward Road West, Lai Chi Kok Road, Nathan Road, Salisbury Road, Hong Chong Road, Chatham Road North, underpass, Gillies Avenue, Wuhu Street, Tak Man Street and Tak On Street.

Timetable

Mondays to Saturdays only (No service on Sundays and Public Holidays)

From Allway Gardens

7.40 a.m. 7.55 a.m. 8.10 a.m.

#### Faretable

\$7.50 per single journey (From Mei Foo to Whampoa Garden — \$4.80 From Lai Chi Kok Road to Whampoa Garden — \$3.80)

Below scale fare authorized under section 13(4)(b), Public Bus Services Ordinance

Journey time 65 minutes

# New Territories Air-conditioned Services Route No. 234A

# Route-9.5 km

Sea Crest Villa To Tsuen Wan Ferry: via Sea Crest Villa access road, Castle Peak Road, Sham Tseng Interchange, Tune Mun Road, Castle Peak Road, Sai Lau Kok Road, Tai Ho Road, Sha Tsui Road and Yuen Tun Circuit.

Tsuen Wan Ferry to Sea Crest Villa: via Tai Ho Road, Castle Peak Road, Tuen Mun Road, Sham Tseng Interchange, Castle Peak Road and Sea Crest Villa access road.

#### Timetable

From Sea Crest Villa	From Tsuen Wan Ferry	Frequency minutes
	Mondays to Saturdays	
6.00 a.m 11.30 p.m.	6.30 a.m. – 12.00 a.m.	6/12
	Sundays and Public Holidays	
6.00 a.m. – 11.30 p.m.	6.30 a.m 12.00 a.m.	7/14

#### Faretable

Inward	Outward
Sea Crest Villa	Tsuen Wan Ferry
\$4.50 Tsuen Wan (Tsuen King Circuit)	\$4.50 Sharn Tseng
\$4.50 \$3.00 Tsuen Wan Ferry	\$4.50 \$3.00 Sea Crest Villa
Below scale fare authorized under section 13(4	(b), Public Bus Services Ordinance
Journey time	•

#### New Territories Air-conditioned Services Route No. 234P

#### Route-7.6 km

26 minutes

Sham Sheng to Tsuen Wan MTR Station: via Castle Peak Road, Sham Tseng Interchange, Tuen Mun Road, Castle Peak Road and Sai Lau Kok Road.

#### Timetable

Mondays to Saturdays only
(No service on Sundays and Public Holidays)

# From Sham Tseng

7.00 a.m. 7.20 a.m. 7.45 a.m. 8.05 a.m. 8.30 a.m. 8.50 a.m.

#### Faretable

Sham Sheng

\$4.20 Tsuen King Circuit

\$4.20 \$3.00 Tsuen Wan MTR Station

Below scale fare authorized under section 13(4)(b), Public Bus Services Ordinance

Journey time

20 minutes

# New Territories Air-conditioned Services Route No. 234X

#### Route-16 km

Bayview Garden to Tsim Sha Tsui (Hankow Road): via Castle Peak Road, Tai Chung Road, Tsuen Wan Road, Kwai Chung Road, Cheung Sha Wan Road, Nathan Road, Salisbury Road, Star Ferry Bus Terminus, Salisbury Road and Hankow Road.

Tsim Sha Tsui (Hankow Road) to Bayview Garden: via Hankow Road, Middle Road, Kowloon Park Drive, Salisbury Road, Nathan Road, Cheung Sha Wan Road, Lai Chi Kok Road, Kwai Chung Road, Tsuen Wan Road, Tai Chung Road, Sha Tsui Road, Tai Ho Road and Castle Peak Road.

ime	

From Tsim Sha Tsui	Frequency minutes
Mondays to Saturdays	
7.30 a.m 11.30 p.m.	10/15
Sundays and Public Holidays	
7.50 a.m. – 11.30 p.m.	12/25
	Mondays to Saturdays 7.30 a.m. – 11.30 p.m. Sundays and Public Holidays

#### Faretable

Inward

Outward

Bayview Garden \$7.50 Mei Foo \$7.50 \$4.80 Nathan Road \$7.50 \$4.80 \$3.80 Tsim Sha Tsui

\$7.50 Mei Foo \$7.50 \$4.80 Bavview Garden

Tsim Sha Tsui

Below scale fare authorized under section 13(4)(b), Public Bus Services Ordinance

Journey time
58 minutes

# New Territories Air-conditioned Services Route No. 235

#### Route-9.8 km

On Yam to Tsuen Wan (Circular): via On Yam Bus Terminus, On Chuk Street, Shek Pai Street, Tai Pak Tin Street, Tung Chi Street, Shek Yam Road, Shek Yam Bus Terminus, Shek Yam Road, Tung Chi Street, Lei Muk Road, Wo Yip Hop Road, Cheung Wing Road, Cheung Wing Road Gyratory, Castle Peak Road, Tai Chung Road, Sha Tsui Road, Texaco Road, Tsuen Fu Street, Tsuen Wah Street, Castle Peak Road, Cheung Wing Road Gyratory, Cheung Wing Road, Wo Yip Hop Road, Lei Muk Road, Tung Chi Street, Shek Yam Road, Shek Yam Bus Terminus, Shek Yam Road, Tung Chi Street, Tai Pak Tin Street, Shek Pai Street, On Chuk Street and On Yam Bus Terminus.

#### Timetable

 From On Yam Estate
 Frequency minutes

 6.00 a.m. ~ 11.45 p.m.
 9/20

Faretable

Inward

Outward

\$3.20 per single journey

Tsuen Wan \$3.20 Shek Yam Bus Terminus \$3.20 \$2.50 On Yan Estate

Below scale fare authorized under section 13(4)(b), Public Bus Services Ordinance

Journey time
41 minutes

## New Territories Air-conditioned Services Route No. 235M

#### Route-7.7 km

On Yam Estate to Kwai Fong MTR Station (Circular): via On Yam Bus Terminus, On Chuk Street, Shek Pai Street, Tai Pak Tin Street, Tung Chi Street, Lei Muk Road, Wo Yi Hop Road, Cheong Wing Road, Cheong Wing Road Gyratory, Kwai Chung Road, Kwai Foo Road, Kwai Yan Road, Kwai Fong MTR Station, Kwai Yi Road, Kwai Foo Road, Kwai Chung Road, Cheong Wing Road Gyratory, Cheong Wing Road, Wo Yi Hop Road, Lei Muk Road, Tung Chi Street, Shek Yam Road, Shek Yam Bus Terminus, Shek Yam Road, Tung Chi Street, Tai Pak Tin Street, Shek Pai Street, On Chuk Street and On Yam Bus Terminus.

#### Timetable

From On Yam Estate	Frequency minutes
Mondays to Saturdays	
6.00 a.m 12.15 a.m.	5/10
Sundays and Public Holidays	
6.00 a.m. – 12.15 a.m.	5/12

Faretable .

Below scale fare authorized under section 13(4)(b), Public Bus Services Ordinance

Journey time
32 minutes

#### New Territories Air-conditioned Services Route No. 235X

#### Route—13.0 km

On Yam to Star Ferry: via On Yam Bus Terminus, On Chuk Street, Shek Pai Street, Tai Pak Tin Street, Tung Chi Street, Shek Yam Road, Shek Yam Bus Terminus, Shek Yam Road, Shek Yi Road, Wo Yi Hop Road, Tai Loong Street, Wo Yi Hop Road, Castle Peak Road, Butterfly Valley Road, Lai Chi Kok Road, West Kowloon Corridor, Prince Edward Road West, Lai Chi Kok Road, Nathan Road and Salisbury Road.

#### Timetable

Mondays to Saturdays only
(No service on Sundays and Public Holidays)

From On Yam

7.45 a.m. 7.55 a.m. 8.10 a.m.

On Yam

\$7.00 Butterfly Valley Road

\$7.00 \$4.50 Lai Chi Kok Road

\$7.00 \$4.50 \$3.50 Star Ferry

Below scale fare authorized under section 13(4)(b), Public Bus Services Ordinance

Journey time

52 minutes

## New Territories Air-conditioned Services Route No. 238M

Route-2.3 km

Riviera Gardens to Tsuen Wan MTR Station: via Yi Lok Street, Wing Shun Street, Ma Tau Pa Road, Luen Yan Street, Kwu Hang Road, Sha Tsui Road, Tai Ho Road and Sai Lau Kok Road. Tsuen Wan MTR Station to Riviera Gardens: via Sai Lau Kok Road, Tai Ho Road, Yeung Uk

Rood, Ma Tau Pa Road, Wing Shun Street and Yi Lok Street.

Timetable

From Riviera Gardens From Tsuen Wan MTR Station Frequency minutes

5.45 a.m. - 11.56 p.m. 6.03 a.m. - 12.42 a.m. 3/10

Faretable

\$2.70 per single journey

Journey time

15 minutes

#### New Territories Air-conditioned Services Route No. 238X

Route-13.9 km

Riviera Gardens to China Ferry Terminal: via Yi Lok Street, Wing Shun Street, Texaco Road, Texaco Road Roundabout, Tsuen Wan Road, Kwai Chung Road, Cheung Sha Wan Road, Nathan Road, Jordan Road and Canton Road.

China Ferry Terminal to Riviera Gardens: via Canton Road, Jordan Road, Nathan Road, Cheung Sha Wan Road, Lai Chi Kok Road, Kwai Chung Road, Tsuen Wan Road, Texaco Road Roundabout, Texaco Road, Wing Shun Street and Yi Lok Street.

Timetable

From Riviera Gardens	From China Ferry Terminal	Frequency minutes
	Mondays to Saturday	
6.30 a.m 11.15 p.m.	7.20 a.m 12.10 a.m.	8/15
	Sundays and Public Holidays	
6.45 a.m 11.01 p.m.	7.40 a.m 12.01 a.m.	8/15

Inward

Outward

| Riviera Gardens | China Ferry Terminal | \$7.00 | Mei Foo | \$7.00 | Mei Foo | \$7.00 | \$4.80 | Riviera Gardens | \$7.00 | Riviera Gardens

\$7.00 \$4.80 \$3.80 China Ferry Terminal

Below scale fare authorized under section 13(4)(b), Public Bus Services Ordinance

Journey time

49 minutes

# New Territories Air-conditioned Special Services Route No. 241S (All Night Service)

Route-21.6 km

Cheung Haug to Kowloon KCR Station: via Liu To Road, Tsing Yi Road West, Tam Kon Shan Interchange, Tsing King Road, Cheung On Bus Terminus, Tam Kon Shan Road, Tam Kon Shan Interchange, Fung Shue Wo Road, Fung Shue Wo Roundabout, Tsing Yi Heung Sze Wui Road, Chung Mei Road, Ching Hong Road, Tsing Yi Road, Kwai Tsing Road, Tsing Yi Bridge, Hing Fong Road, Kwai Fuk Road, Lai King Hill Road, Princess Margaret Hospital Interchange, Kwai Chung Road, Cheung Sha Wan Road, Tung Chau West Street, Castle Peak Road, Tai Po Road, Poplar Street, Cheung Sha Wan Road, Nathan Road, Salisbury Road, Chatham Road South, Cheong Wan Road and On Wan Road.

Kowloon KCR Station to Cheung Hang: via Cheong Wan Road, Chatham Road South, Salisbury Road, Nathan Road, Cheung Sha Wan Road, Poplar Street, Tai Po Road, Un Chau Street, Hing Wah Street, Cheung Sha Wan Road, Lai Chi Kok Road, Kwai Chung Road, Princess Margaret Hospital Interchange, Lai King Hill Road, Kwai Fuk Road, Hing Fong Road, Kwai Tsing Road, Tsing Yi Bridge, Tsing Yi Road, Ching Hong Road, Chung Mei Road, Tsing Yi Heung Sze Wui Road, Fung Shue Wo Road, Fung Shue Wo Road, Tam Kon Shan Interchange, Tsing King Road, Cheung On Bus Terminus, Tam Kon Shan Road, Tam Kon Shan Interchange, Tsing Yi Road West and Liu To Road.

Timetable

From Cheung Hang

From Kowloon KCR Station

Frequency minutes

12.10 a.m. - 5.36 a.m.

11.30 p.m. - 6.00 a.m.

16/21

Faretable

Inward

Outward

Cheung Hang \$14.20 Mei Foo \$14.20 \$9.70 Kowloon KCR Station Kowloon KCR Station \$9.70 Mei Foo

Journey time 52 minutes

20 \$9.70 Kowloon KCR Station \$14.20 \$6.50 Cheung Hang

# New Territories Air-conditioned Services Route No. 242X

# Route-15.4 km

Cheung Hang to Star Ferry: via Liu To Road, Tsing Yi Road West, Ching Hong Road, Tsing Yi Road, Tsing Yi Bridge, Kwai Tsing Road, Tsuen Wan Road, Kwai Chung Road, Cheung Sha Wan Road, Lai Chi Kok Road, West Kowloon Corridor, Prince Edward Road West, Lai Chi Kok Road, Nathan Road and Salisbury Road.

Timetable

Mondays to Saturdays only (No service on Sundays and Public Holidays)

Departure Time

From Cheung Hang

7.50 a.m. 8.05 a.m.

Faretable

\$7.00 per single journey

(From Mei Foo to Star Ferry -- \$4.80

From Lai Chi Kok Road to Star Ferry - \$3.80)

Below scale fare authorized under section 13(4)(b), Public Bus Services Ordinance

Journey time

55 minutes

#### New Territories Air-conditioned Services Route No. 243M

Route-8.8 km

Mayfair Gardens to Tsuen Wan MTR Station: via Sai Shan Road, Tsing Yi Road, Ching Hong Road, Chung Mei Road, Tsing Yi Heung Sze Wui Road, Fung Shue Wo Road, Tam Kon Shan Interchange, Tsing King Road, Cheung On Bus Terminus, Tam Kon Shan Road, Tam Kon Shan Interchange, Tsing Tsuen Road, Tsing Tsuen Bridge, Tsing Tsuen Road, Tsing Interchange, Texaco Road, Sha Tsui Road, Tai Ho Road and Sai Lau Kok Road.

Tsuen Wan MTR Station to Mayfair Gardens: via Sai Lau Kok Road, Tai Ho Road, Sha Tsui Road, Kwu Hang Road, Yeung Uk Road, Texaco Road, Tsuen Tsing Interchange, Tsing Tsuen Road, Tsing Tsuen Bridge, Tsing Tsuen Road, Tam Kon Shan Interchange, Tsing King Road, Cheung On Bus Terminus, Tam Kon Shan Road, Tam Kon Shan Interchange, Fung Shue Wo Road, Tsing Yi Heung Sze Wui Road, Chung Mei Road, Ching Hong Road, Tsing Yi Road and Sai Shan Road.

Timetable

From Mayfair Gardens

From Tsuen Wan MTR Station

Frequency minutes

Mondays to Saturdays

6.00 a.m. - 11.30 p.m.

6.30 a.m. - 12.05 a.m.

8/15

Faretable

Inward

Outward

\$3.80 per single journey

Tsuen Wan MTR Station \$3.80 After Tsing Tsuen Bridge \$3.80 \$3.20 Mayfair Gardens

Below scale fare authorized under section 13(4)(b), Public Bus Services Ordinance

Journey time

30 minutes

#### New Territories Air-conditioned Services Route No. 252B.

Route--30.7 km

Handsome Court to Star Ferry: via Castle Peak Road, Siu Lam Interchange, Tuen Mun Road, Tsuen Wan Road, Kwai Chung Road, Cheung Sha Wan Road, Nathan Road and Salisbury Road. Timetable

Mondays to Saturdays only (No service on Sundays and Public Holidays)

From Handsome Court

7.25 a.m. 7.40 a.m.

#### Faretable

Handsome Court

\$11.50 Mei Foo

\$11.50 \$4.80 Nathan Road

\$11.50 \$4.80 \$3.80 Star Ferry

Below scale fare authorized under section 13(4)(b), Public Bus Services Ordinance

#### Journey time

85 minutes

Average speed 21.7 km/h

Vehicle allocation/carrying capacity

2 air-conditioned double-deck buses of capacity not exceeding 141

Minimum number of passengers that can be carried during a peak hour each direction: 250

#### New Territories Air-conditioned Services Route No. 257B

Route-32.4 km

Shan King Estate to Star Ferry: via Wong Yin Street, Shek Pai Tau Road, Ming Kum Road, Tsing Wun Road, Wong Chu Road, Tuen Mun Road, Tsuen Wan Road, Kwai Chung Road, Cheung Sha Wan Road, Lai Chi Kok Road, West Kowloon Corridor, Prince Edward Road West, Lai Chi Kok Road, Nathan Road and Salisbury Road.

Timetable.

Mondays to Saturdays only (No service on Sundays and Public Holidays)

From Shan King Estate

7.10 a.m.

## Faretable

Shan King Estate

\$12.00 Mei Foo

\$12.00 \$4.80 Lai Chi Kok Road \$12.00 \$4.80 \$3.80 Star Ferry

Below scale fare authorized under section 13(4)(b), Public Bus Services Ordinance

# Journey time

79 minutes

Average speed 24.6 km/h

Vehicle allocation/carrying capacity

1 air-conditioned double-deck bus of capacity not exceeding 141

Minimum number of passengers that can be carried during a peak hour in each direction: 120

### New Territories Air-conditioned Services Route No. 258B

Route-34.1 km

Leung King Estate to Star Ferry: via Tin King Road, Ming Kum Road, Tsuen Wan Road, Tai Fong Street, Tai Hing Street, Shek Pai Tau Road, Ming Kum Road, Tsing Wun Road, Wong Chu Road, Tuen Mun Road, Tsuen Wan Road, Kwai Chung Road, Cheung Sha Wan Road, Lai Chi Kok Road, West Kowloon Corridor, Prince Edward Road West, Lai Chi Kok Road, Nathan Road and Salisbury Road.

Timetable

Departure Time

Mondays to Saturdays only
(No service on Sundays and Public Holidays)

From Leung King Estate

7.20 a.m. 7.35 a.m.

Faretable

Leung King Estate \$12.00 Mei Foo \$12.00 \$4.80 Lai Chi Kok Road \$12.00 \$4.80 \$3.80 Star Ferry

Below scale fare authorized under section 13(4)(b), Public Bus Services Ordinance

Journey time 79 minutes

# New Territories Air-conditioned Services Route No. 258C

Route-32.8 km

Kin Sang Estate to Star Ferry: via Leung Wan Street, Tsun Wen Road, Tai Fong Street, Tai Hing Street, Shek Pai Tau Road, Ming Kum Road, Tsing Wun Road, Wong Chu Road, Tuen Mun Road, Tsuen Wan Road, Kwai Chung Road, Cheung Sha Wan Road, Lai Chi Kok Road, West Kowloon Cooridor, Prince Edward Road West, Lai Chi Kok Road, Nathan Road and Salisbury Road.

Timetable

Departure Time

Mondays to Saturdays only (No service on Sundays and Public Holidays)

From Kin Sang Estate

7.30 a.m.

Faretable

Kin Sang Estate \$12.00 Mei Foo \$12.00 \$4.80 Nathan Road

\$12.00 \$4.80 \$3.80 Star Ferry

Below scale fare authorized under section 13(4)(b), Public Bus Services Ordinance

Journey time

74 minutes

# New Territories Air-conditioned Services Route No. 258D

Route-40.8 km

Leung King Estate to Lam Tin MTR Station: via Tin King Road, Ming Kum Road, Tuen Wen Road, Tai Fong Road, Tai Hing Street, Shek Pai Tau Road, Ming Kum Road, Tsing Wun Road, Wong Chu Road, Tuen Mun Road, Tsuen Wan Road, Kwai Chung Road, Ching Cheung Road, Lung Cheung Road, Po Kong Village Road, Choi Hung Road, Choi Hung access road, Prince Edward Road East, Kwun Tong Road and Lei Yue Mun Road.

Lam Tin MTR Station to Leung King Estate: via Lei Yue Mun Road, Kwun Tong Road, flyover, Lung Cheung Road, Ching Cheung Road, Kwai Chung Road, Tsuen Wan Road, Tuen Mun Road, Wong Chu Road, Tsing Wun Road, Ming Kum Road, Shek Pei Tau Road, Tsun Wen Road, Ming Kum Road and Tin King Road.

Timetable

Departure Time

Mondays to Saturdays only (No service on Sundays and Public Holidays)

From Leung King Estate

From Lam Tin MTR Station

7.10 a.m. 7.25 a.m. 6.10 a.m.

Faretable

Inward

Outward

Leung King Estate \$13.50 Beacon Height \$13.50 \$4.80 Kwun Tong Road near Yue Man Square Lam Tin MTR Station \$13.50 Tuen Mun Technical Institute \$13.50 \$3.20 Leung King Estate

\$13.50 \$4.80 \$4.30 Lam Tin MTR Station

Below scale fare authorized under section 13(4)(b), Public Bus Services Ordinance

Journey time 79 minutes

## New Territories Air-conditioned Services Route No. 259B

Route-33.5 km

Tuen Mun Pier Head to Star Ferry: via Wu Chui Road, Lung Mun Road, Wong Chu Road, Tuen Mun Road, Tsuen Wan Road, Kwai Chung Road, Cheung Sha Wan Road, Lai Chi Kok Road, West Kowloon Corridor, Prince Edward Road West, Lai Chi Kok Road, Nathan Road and Salibury Road.

Timetable

Departure Time

Mondays to Saturdays only
(No service on Sundays and Public Holidays)

From Tuen Mun Pier Head

7.20 a.m. 7.35 a.m.

Tuen Mun Pier Head \$12.00 Mei Foo \$12.00 \$4.80 Lai Chi Kok Road \$12.00 \$4.80 \$3.80 Star Ferry

Below scale fare authorized under section 13(4)(b). Public Bus Services Ordinance

Journey time 79 minutes

# New Territories Air-conditioned Services Route No. 259C

Route-32.0 km

Sun Tuen Mun Centre to Star Ferry: via Tuen Tsing Lane, Lung Mun Road, Wong Chu Road, Tuen Mun Road, Kwai Chung Road, Cheung Sha Wan Road, Lai Chi Kok Road, West Kowloon Corridor, Prince Edward Road West, Lai Chi Kok Road, Nathan Road and Salisbury Road.

Timetable

Departure Time

Mondays to Saturdays only
(No service on Sundays and Public Holidays)

From Sun Tuen Mun Centre

7.25 a.m.

Faretable

Sun Tuen Mun Centre \$12.00 Mei Foo \$12.00 \$4.80 Lai Chi Kok Road \$12.00 \$4.80 \$3.80 Star Ferry

Below scale fare authorized under section 13(4)(b), Public Bus Services Ordinance

Journey time

74 minutes

#### New Territories Air-conditioned Services Route No. 259D

Route-39.5 km

Tuen Mun Pier Head to Lam Tin MTR Station: via Wu Chui Road, Tuen Mun Pier Bus Terminus, Wu Chui Road, Lung Mun Road, Wong Chu Road, Tuen Mun Road, Tsuen Wan Road, Kwai Chung Road, Ching Cheung Road, Lung Cheung Road, Po Kong Village Road, Choi Hung Road, Choi Hung access road, Prince Edward Road East, Kwun Tong Road and Lei Yue Mun Road.

Lam Tin MTR Station to Tuen Mun Pier Head: via Lei Yue Mun Road, Kwun Tong Road, flyover, Lung Cheung Road, Ching Cheung Road, Kwai Chung Road, Tsuen Wan Road, Tuen Mun Road, Wong Chu Road, Lung Mun Road and Wu Chui Road.

Timetable

Departure Time

Mondays to Saturdays only
(No service on Sundays and Public Holidays)

 From Tuen Mun Pier Head
 7.00 a.m.

 From Lam Tin MTR Station
 7.15 a.m.

 6.20 p.m.
 6.20 p.m.

Inward Outward

Tuen Mun Pier Head Lam Tin MTR Station \$13.50 Beacon Height \$13.50 San Sek Wan

\$13.50 \$4.80 Kwun Tong (Yue Man Square) \$13.50 \$4.80 \$4.30 Lam Tin MTR Station \$13.50 \$3.20 Tuen Mun Pier Head

Below scale fare authorized under section 13(4)(b), Public Bus Services Ordinance

Journey time

85 minutes

# New Territories Air-conditioned Services Route No. 260B

#### Route-32 km

Tuen Mun Town Centre to Star Ferry: via Tuen Mun Heung Sze Wui Road, Hoi Chu Road, Hoi Wong Road, Wong Chu Road, Tuen Mun Road, Tsuen Wan Road, Kwai Chung Road, Cheung Sha Wan Road, Lai Chi Kok Road, West Kowloon Corridor, Prince Edward Road West, Lai Chi Kok Road, Nathan Road and Salisbury Road.

#### Timetable

Mondays to Saturdays only	Departure
(No service on Sundays and Public Holidays)	Time
From Tuen Mun Town Centre	7.20 a.m. 7.30 a.m. 7.40 a.m. 7.50 a.m.

## Faretable

Tune Mun Town Centre \$12.00 Mei Foo \$12.00 \$4.80 Lai Chi Kok Road \$12.00 \$4.80 \$3.80 Star Ferry

Below scale fare authorized under section 13(4)(b), Public Bus Services Ordinance

Journey time

79 minutes

# New Territories Air-conditioned Services Route No. 260C

## Route-23.5 km

Yau Oi (South) to Kwai Fong MTR Station: via Hoi Chu Road, Tuen Mun Heung Sze Wui Road, Tuen Hing Road, Tuen Mun Road, Castle Peak Road, Kwai Chung Road, Kwai Foo Road, Kwai Yan Road and Kwai Yi Road.

#### Timetable

	Departure Time
Mondays to Saturdays only	
(No service on Sundays and Public Holidays)	
From Yau Oi (South)	7.00 a.m.
	7.20 a.m.
	7.40 a.m.
	8.00 a.m.

Yau Oi (South)

\$7.50 Tsuen Wan (Tsuen King Circuit)

\$7.50 \$3.80 Kwai Fong MTR Station

Below scale fare authorized under section 13(4)(b), Public Bus Services Ordinance

Journey time

45 minutes

#### New Territories Air-conditioned Services Route No. 261B

Route-32.6 km

Sam Shing to Star Ferry: via Sam Shing Street, Castle Peak Road, Siu Lun Street, Tuen Mun Heung Sze Wui Road, Hoi Chu Road, Hoi Wong Road, Wong Chu Road, Tuen Mun Road, Tsuen Wan Road, Kwai Chung Road, Cheung Sha Wan Road, Lai Chi Kok Road, West Kowloon Corridor, Prince Edward Road West, Lai Chi Kok Road, Nathan Road and Salisbury Road.

Timetable

Departure

Time

Mondays to Saturdays only (No service on Sundays and Public Holidays)

From Sam Shing

7.10 a.m.

Faretable

Sam Shing

\$12.00 Mei Foo \$12.00 \$4.80 Lai Chi Kok Road

\$12.00 \$4.80 \$3.80 Star Ferry

Below scale fare authorized under section 13(4)(b), Public Bus Services Ordinance

Journey time

80 minutes

#### New Territories Air-conditioned Services Route No. 261M

Route--20.5 km

Sam Shing to Tsuen Wan MTR Station: via Sam Shing Street, Castle Peak Road, Siu Lun Street, Tuen Mun Heung Sze Wui Road, Hoi Chu Road, Hoi Wong Road, Wong Chu Road, Tuen Mun Road and Castle Peak Road.

Tsuen Wan MTR Station to Sam Shing: via Castle Peak Road, Tai Ho Raod, Sai Lau Kok Road, Castle Peak Road, Tuen Mun Road, Wong Chu Road, Hoi Wong Road, Hoi Chu Road, Tuen Mun Heung Sze Wui Road, Hoi Wing Road, Castle Peak Road and Sam Shing Street.

Timetable

Mondays to Saturdays only
(No service on Sundays and Public Holidays)

From Sam Shing Frequency minutes

6.20 a.m. - 10.45 a.m. 10/30

From Tsuen Wan MTR Station

5.00 p.m. ~ 8.20 p.m. 12/20

Inward	Outward
Sam Shing	Tsuen Wan MTR Station
\$7.00 Tsuen King Circuit	\$7.00 Goodview Garden
\$7.00 \$3.00 Tsuen Wan MTR Station	\$7.00 \$3.20 Sam Shing

Below scale fare authorized under section 13(4)(b), Public Bus Services Ordinance

Journey time

36 minutes

# New Territories Air-conditioned Services Route No. 262P

Route-18.0 km

Sam Shing to Tsuen Wan MTR Station: via Sam Shing Street, Castle Peak Road, Siu Lam Interchange, Tuen Mun Road and Castle Peak Road.

Timetable

# Mondays to Saturdays only (No service on Sundays and Public Holidays)

From Sam Shing	Frequency minutes
6.20 a.m. – 7.50 a.m.	15
7.50 a.m. – 8.30 a.m.	20
8.30 a.m 9.00 a.m.	15

#### Faretable

Sam Shing

\$7.00 Tsuen King Circuit

\$7.00 \$3.00 Tsuen Wan MTR Station

Below scale fare authorized under section 13(4)(b), Public Bus Services Ordinance

Journey time

35 minutes

#### New Territories Air-conditioned Recreation Services Route No. 263R

Route-29.0 km

Tuen Mun Town Centre to Sha Tin Central: via Tuen Mun Heung Sze Wui Road, Tuen Hing Road, Tuen Mun Road, Castle Peak Road, Shing Mun Road, Sai Lau Kok Road, Wai Tsuen Road, Tsuen Kam Interchange, Cheung Pei Shan Road, Shing Mun Tunnels, Shing Mun Tunnels Road, Tai Po Road. Sha Tin Rural Committee Road and Tai Po Road.

Sha Tin Central to Tuen Mun Town Centre: via Sha Tin Centre Street, Wang Pok Street, Yuen Wo Road, Sha Tin Rural Committee Road, Tai Po Road, Shing Mun Tunnels Road, Shing Mun Tunnels, Cheung Pei Shan Road, Tsuen Kam Interchange, Wai Tsuen Road, Miu Kong Street, Shing Mun Road, Castle Peak Road, Tuen Mun Road, Tuen Hi Road and Tuen Wui Street.

Timetable

From Tuen Mun Town Centre From Sha Tin Central Frequency minutes

Saturdays and Public Holidays only

9.30 a.m. - 7.45 p.m. 9.40 a.m. - 8.10 p.m.

16/25

Inward

Outward

Tuen Mun Town Centre

\$16.40 Tsuen Wan (Tsuen King Circuit)

\$16.40 \$10.80 Sha Tin Central

Sha Tin Central

\$16.40 After Shing Mun Tunnels

Bus Interchange

\$16.40 \$10.80 Tuen Mun Town Centre

\*Boardings at Shing Mun Tunnels Bus Intechange — \$2.70. \*Boardings at Shing Mun Tunnels Bus Intechange — \$13,00.

Below scale fare authorized under section 13(4)(b), Public Bus Services Ordinance

Journey time

45 minutes

#### New Territories Air-conditioned Services Route No. 267S

Route-3.9 km

Siu Hong Court to Star Ferry: via Siu Hong Road, Tsing Lun Road, Tsuen Wen Road, Tsing Tin Road, Castle Peak Road, Tuen Mun Road, Tuen Fat Road, Tuen Mun Road, Tsuen Wan Road, Kwai Chung Road, Cheung Sha Wan Road, Nathan Road and Salisbury Road.

Timetable

Departure

Time

Mondays to Saturdays only
(No service on Sundays and Public Holidays)

From Siu Hong Court

7.35 a.m.

Faretable

Siu Hong Court

\$12.00 Mei Foo \$12.00 \$4.80 Lai

\$12.00 \$4.80 Lai Chi Kok Road \$12.00 \$4.80 \$3.50 Star Ferry

Below scale fare authorized under section 13(4)(b), Public Bus Services Ordinance

Journey time

84 minutes

#### New Territories Air-conditioned Services Route No. 268B

Route-40.2 km

Yuen Long (East) to Star Ferry: via Long Yat Road, Castle Peak Road, Tuen Mun Road, Tuen Fat Road, Tuen Mun Road, Tsuen Wan Road, Kwai Chung Road, Cheung Sha Wan Road, Lai Chi Kok Raod, West Kowloon Corridor, Prince Edward Road West, Lai Chi Kok Road, Nathan Road and Salisbury Road.

Timetable

è..

Mondays to Saturdays only (No service on Sundays and Public Holidays)

From Yuen Long (East)

7.00 a.m.

7.15 a.m.

7.30 a.m.

Yuen Long (East)

\$13.50 Fu Tei

\$13.50 \$11.50 Mei Foo

\$13.50 \$11.50 \$4.50 Lai Chi Kok Road

\$13.50 \$11.50 \$4.50 \$3.50 Star Ferry

Below scale fare authorized under section 13(4)(b), Public Bus Services Ordinance

Journey time

120 minutes

# New Territories Air-conditioned Services Route No. 269C

Route—53.0 km

Tin Shui Estate to Lam Tin MTR Station: via Tin Shui Road, Tin Wu Road, Tin Yiu Road, Tin Fuk Road, Long Tin Road, Shui Pin Wai Interchange, Wang Tat Road, Ma Wang Road, Shui Pin Wai Road, Castle Peak Road, Long Yat Road, Castle Peak Road, Pok Oi Interchange, Castel Peak Road, San Tin Highway, Fanling Hingway, Tolo Highway, Tate's Cairn Highway\*, Tate's Cairn Tunnel, Hammer Hill Road, Choi Hung Road, Choi Hung access road, Prince Edward Road East, Kwun Tong Road and Lei Yue Mun Road.

\*Journey may be diverted via Tate's Cairn Highway, Siu Lek Yuen Road and Tate's Cairn Highway depending on traffic condition.

Lam Tin MTR Station to Tin Shui Estate: via Lei Yuen Mun Road, Kwun Tong Road, Lung Cheung Road, Hammer Hil Road, roundabout, Choi Hung Road, Choi Hung Temporary Transport Terminus, Choi Hung Road, Hammer Hill Road, Fung Tak Road, Lung Poon Street, Tai Hom Road, Tate's Cairn Tunnel, Tate's Cairn Highway, Tolo Highway, Fanling Highway, San Tin Highway, Castle Peak Road, Pok Oi Intercahngel Castele Peak Road, Long Tin Road, Tong Yan San Tsuen Interchange, Long Tin Road, Tin Fuk Road, Tin Yiu Road, Tin Wu Road and Tin Shui Road.

Timetable

# Mondays to Saturdays only (No service on Sundays and Public Holidays)

From Tin Shui Estate	From Lam Tin MTR Station
6.45 a.m. 7.00 a.m.	5.45 p.m. 6.00 p.m.
7.15 a.m.	

Faretable

Inward Outward

Lam Tin MTR Station
\$15.50 Castle Peak Road, Hung Mo
Bridge
\$15.50 \$7.00 Junction of Castle Peak
Road and Fung Cheung Road
\$15.50 \$7.00 \$3.20 Tin Shui Estate

Below scale fare authorized under section 13(4)(b), Public Bus Services Ordinance

Journey time

100 minutes

#### New Territories Air-conditioned Services Route No. 270

Route-2.3 km

Tin Ping to Tsui Lai Garden: via Tin Ping Road, Lung Sum Avenue, Lung Wan Street, San Wan Road, Lung Sum Avenue, Tin Ping Road and Road 601.

Tsui Lai Garden to Tin Ping: via Road 601, Tin Ping Road, Lung Sum Avenue, Lung Wan Street, San Wan Road, Lung Sum Avenue, Tin Ping Road.

Timetable

From Tin Ping From Tsui Lai Garden Frequency minutes

5.45 a.m. - 12.00 mid.

5.45 a.m. - 12.00 mid.

6/14

\*Additional journeys are operated from Tsui Lai Garden to Sheung Shui KCR Station every 12 minutes during 7.00 a.m. to 8.24 a.m.

Faretable

\$2.50 per single journey

Below scale fare authorized under section 13(4)(b), Public Bus Services Ordinance

Journey time

10 minutes

#### New Territories Air-conditioned Services Route No. 271

Route-26.9 km

Fu Heng to Tsim Sha Tsui (Cauton Road): via Chung Nga Road, Nam Wan Road, On Po Road, Fu Shing Bus Terminus, On Po Road, Tai Po Central Bus Terminus, On Chee Road, On Cheung Road, Po Heung Bridge, Po Heung Street, Kwong Fuk Road, Tai Po Road Yuen Chau Tsai, Tolo Highway, \*(Tai Po Road Sha Tin, Sha Tin Road, Lion Rock Tunnel Road,) Lion Rock Tunnel, Waterloo Road, Nathan Road, Salisbury Road, Kowloon Park Drive and Canton Road.

\*Journeys may be diverted via Tai Po Road Sha Tin, Lion Rock Tunnel Road, Che Kung Miu Road, Hung Mui Kuk Road and Lion Rock Tunnel non-stop depending on traffic condition.

Tsim Sha Tsui (Canton Road) to Fu Heng: via Canton Road, Salisbury Road, Nathan Road, Waterloo Road, Lion Rock Tunnel, Lion Rock Tunnel Road, Sha Tin Road, Tai Po Road Sha Tin, Tolo Highway, Tai Po Road Yuen Chau Tsai, Kwong Fuk Road, Po Heung Street, Po Heung Bridge, On Cheung Road, On Chee Road, Tai Po Central Bus Terminus, On Po Road, Ting Kok Road and Chung Nga Road.

Timetable

 From Fu Heng
 From Tsim Sha Tsui (Canton Road)
 Frequency minutes

 Mondays to Saturdays only
 5.55 a.m. - 11.20 p.m.
 9.10 a.m. - 12.40 a.m.
 7/25

 Sundays and Public Holidays
 6.00 a.m. - 11.20 p.m.
 7.10 a.m. - 12.30 a.m.
 11/25

Inward

Outward

 Fu Heng
 Tsim Sha Tsui (Canton Road)

 \$8.50
 After Lion Rock Tunnel
 \$8.50
 Kwong Fuk

 \$8.50
 \$4.80
 Tsim Sha Tsui (Canton Road)
 \$8.50
 \$3.80
 Fu Heng

Below scale fare authorized under section 13(4)(b), Public Bus Services Ordinance

Journey time

70 minutes

# New Territories Air-conditioned Special Services Route No. 271S

Route-29.8 km

Fu Heng to Kowloon KCR Station: via Chung Nga Road, Nam Wan Road, On Po Road, Fu Shin Bus Terminus, On Po Road, Tai Po Central Bus Terminus, On Chee Road, On Cheung Road, Po Heung Bridge, Po Heung Street, Kwong Fuk Road, Wan Tau Street, Nam Wan Road, Tai Po Road (Yuen Chau Tsai), Tolo Highway, Tai Po Road, Yuen Wo Road, Tam Kon Po Street, Sha Tin Centre Street, Pak Hok Ting Street, Lion Rock Tunnel Road, Lion Rock Tunnel, Waterloo Road, Nathan Road, Salisbury Road, Chatham Road South, Cheong Wan Road and On Wan Road.

Kowloon KCR Station to Fu Heng: via Cheong Wan Road, Chatham Road South, Salisbury Road, Nathan Road, Waterloo Road, Lion Rock Tunnel, Lion Rock Tunnel Road, Sha Tin Centre Street, Sha Tin Central Bus Terminus, Wang Pok Street, Yuen Wo Road, Tai Po Road, Tolo Highway, Tai Po Road (Yuen Chau Tsai), Nam Wan Road, Wan Tau Street, Heung Sze Wui Street, Po Heung Street, Po Heung Bridge, On Cheung Road, On Chee Road, Tai Po Central Bus Terminus, On Po Road, Ting Kok Road and Chung Nga Road.

Timetable

From Fu Heng

From Kowloon KCR Station

Frequency minutes

1.20 a.m. - 6.00 a.m.

1.00 a.m. - 5.00 a.m.

20

Faretable

\$14.80 per single journey

(Yuen Wo Road to Kowloon KCR Station - \$8.60)

(After Lion Rock Tunnel to Fu Heng — \$8.60)

Below scale fare authorized under section 13(4)(b), Public Bus Services Ordinance

Journey time

70 minutes

#### New Territories Air-conditioned Services Route No. 272P

Route-25.6 km

Fu Heng to Cheung Sha Wan: via Chung Nga Road, Nam Wan Road, On Po Road, Fu Shin Bus Terminus, On Po Road, Tai Po Central Bus Terminus, On Chee Road, On Cheung Road, Po Heung Bridge, Po Heung Street, Kwong Fuk Road, Wan Tau Street, Nam Wan Road, Tai Po Road Yuen Chau Tsai, Tolo Higway, Tai Po Road, Castle Peak Road, Yen Chow Street, Un Chau Street, Hing Wah Street and Cheung Sha Wan Road.

Timetable

From Fu Heng Mondays to Saturdays only (No service on Sundays and Public Holidays)

\$8.50 per single journey

Below scale fare authorized under section 13(4)(b), Public Bus Services Ordinance

Journey time

70 minutes

#### New Territories Air-conditioned Services Route No. 273

Route-4.9 km

Wah Ming to Fanling KCR Station (Circular): via Lui Ming Road, Wai Ming Street, Pak Wo Road, Kat Cheung Crescent, Pak Wo Road, Yat Ming Road, Wah Ming Raad and Lui Ming Road.

Timetable

From Wah Ming Frequency minutes

5.30 a.m. = 12.30 a.m. 2/4

Faretable

\$2.70 per single journey

(Wah Ming to Fanling KCR Station — \$2.70)

(Fanling KCR Station to Wah Ming - \$2.70)

Below scale fare authorized under section 13(4)(b), Public Bus Services Ordinance

Journey time

22 minutes

#### New Territories Air-conditioned Services Route No. 276

#### Route-22.7 km

Tin Shui Wai Town Centre to Sheung Shui: via Tin Yan Road, Tin Wing Road, Tin Shui Road, Tin Wu Road, Tin Yiu Road, Ping Ha Raod, Castle Peak Road, Long Yat Road, Castle Peak Road, Pok Oi Intercahnge, Castle Peak Road, San Tin Highway, Fanling Highway, So Kwun Po Road and San Wan Road.

Sheung Shui to Tin Shui Wai Town Centre: via Lung Wan Street, San Wan Road, So Kwun Po Road, Fanling Highway, San Tin Highway, Castle Peak Road, Pok Oi Interchange, Castle Peak Road, Ping Ha Road, Tin Yiu Road, Tin Wu Road, Tin Shui Road, Tin Wing Road, Tin Shing Road and Tin Yan Road.

\*\*Additional special services omitting Ping Ha Road are operated as Route No. 276P

Tin Shui Wai Town Centre to Sheung Shui: via Tin Yan Road, Tin Wing Road, Tin Shui Road, Tin Wu Road, Tin Yiu Road, Tin Fuk Road, Long Tin Road, Shui Pin Wai Interchange, Wang Tat Road, Ma Wang Road, Shui Pin Wai Road, Castle Peak Road, Long Yat Road, Castle Peak Road, Pok Oi Interchange, Castle Peak Road, San Tin Highway, Fanling Highway, So Kwun Po Road and San Wan Road.

Sheung Shui to Tin Shui Wai Town Centre: via Lung Wan Street, San Wan Road, So Kwun Po Road, Castle Peak Road, Po Oi Interchange, Castle Peak Road, Shui Pin Wai Interchange, Long Tin Road, Tong Yan San Tsuen Interchange, Long Tin Road, Tin Fuk Road, Tin Yiu Road, Tin Wu Road, Tin Shui Road, Tin Wing Road, Tin Shing Road and Tin Yan Road.

## Timetable

From Tin Shui Wai Town Centre

From Sheung Shui

Frequency minutes

5.40 a.m. - 11.30 p.m.

5.50 a.m. - 12.00 midnight

5/20

- \*One special trip is operated from Yuen Long (West) Bus Terminus to Sheung Shui at 7.15 a.m. on weekdays except public holidays.
- \*\*Additional special services are operated as Route No. 276P by 8 air-conditioned double deck buses from Tin Shui Estate to Sheung Shui from 6.10 a.m. to 7.55 a.m.

#### Foretable.

Outward

Inward

Sheung Shui

\$7.00 per single journey

\$7.00 Junction of Castle Peak Road (Yuen Long) and Fung Cheung Road

\$7.00 \$3.20 Tin Shui Wai Town Centre

Journey time

48 minutes

#### New Territories Air-conditioned Services Route No. 280P

#### Route-16.1 km

Sui Wo Court to Star Ferry: via Sui Wo Court access road, Sui Wo Road, Shan Mei Street, Fo Tan Road, Yuen Wo Road, Tam Kon Po Street, Sha Tin Centre Street, Pak Hok Ting Street, Sha Tin Centre Street, Lion Rock Tunnel Road, Lion Rock Tunnel, Waterloo Road, Nathan Road and Salisbury Road.

Timetable

#### From Sui Wo Court

Mondays to Saturdays only
(No service on Sundays and Public Holidays)

Frequency minutes 12/25

6.45 a.m. - 9.40 a.m.

Faretable

Sui Wo Court

\$7.00 After Lion Rock Tunnel

\$7.00 \$4.80 Star Ferry

Below scale fare authorized under section 13(4)(b), Public Bus Services Ordinance

Journey time

60 minutes

## New Territories Air-conditioned Services Route No. 281P

#### Route-18.7 km

Kwong Yuen to Kowloon KCR Station: via unnamed road, Siu Lek Yuen Road, Sha Tin Wai Road, Ngau Pei Sha Street, Chap Wai Kon Street, Ngan Shing Street, Siu Lek Yuen Road, (Tai Chung Kiu Road, Sha Tin Road, Lion Rock Tunnel Road)\* Lion Rock Tunnel, Waterloo Road, Nathan Road, Salisbury Road, Chatham Road South, Cheong Wan Road and On Wan Road.

\* Journeys may be diverted via Tai Chung Kiu Road, Che Kung Miu Road, Hung Mui Kuk Road and Lion Rock Tunnel Road non-stop on days except Sundays and public holidays depending on traffic condition.

Journeys may be diverted vai Tai Chung Kiu Road, Che Kung Miu Road, Hung Mui Kuk Road and Lion Rock Tunnel Road on Sundays and public holidays.

Timetable

From Kwong Yuen

Mondays to Saturdays only

7.50 a.m. 8.10 a.m.

Sundays and Public Holidays

10.00 a.m. 11.00 a.m.

Faretable

Kwong Yuen

\$7.00 City One Shatin

\$7.00 \$6.00 After Lion Rock Tunnel

\$7.00 \$6.00 \$4.80 Kowloon KCR Station

Below scale fare authorized under section 13(4)(b), Public Bus Services Ordinance

Journey time

50 minutes

## New Territories Air-conditioned Special Services Route No. 281S

Route-24.7 km

Kam Ying Court to Kowloon KCR Station: via Kam Ying Road, Sai Sa Road, Hang Hong Street, Ma On Shan Road, slip road, Sai Sha Road, Hang Tak Street, Hang Shun Street, Chevalier Garden Bus Terminus, Hang Shun Street, A Kung Kok Street, Shek Mun Interchange, Tai Chung Kiu Road, Che Kung Miu Road, Tin Sam Street, Hung Mui Kuk Road, Lion Rock Tunnel Road, Lion Rock Tunnel, Waterloo Road, Nathan Road, Salisbury Road, Chatham Road South, Cheong Wan Road and On Wan Road.

Kowloon KCR Station to Kam Ying Court: via Cheong Wan Road, Chatham Road South, Salisbury Road, Nathan Road, Waterloo Road, Lion Rock Tunnel, Lion Rock Tunnel Road, Hung Mui Kuk Road, Tin Sam Street, Che Kung Miu Road, Tai Chung Kiu Road, Shek Mun Interchange, A Kung Kok Street, Hang Shun Street, Chevalier Garden Bus Terminus, Hang Shun Street, slip road, Ma On Shan Road, Hang Hoang Street, Sai Sa Road and Kam Ying Road.

Timetable

From Kam Ying Court

From Kowloon KCR Station

Frequency minutes

12.20 a.m. - 5.20 a.m.

11.20 a.m. - 5.00 a.m.

20/25

Faretable

Inward

Outward

Kam Ying Court \$13.00 Ma On Shan Road/Tai Chung Kiu Road Junction Kowloon KCR Station \$13.00 After Lion Rock Tunnel \$13.00 Kam Ying Court

\$13.00 \$8.60 Kowloon KCR Station

Below scale fare authorized under section 13(4)(b), Public Bus Services Ordinance

Journey time

60 minutes

## New Territories Air-conditioned Services Route No. 282

#### Route-5.4 km

Sha Tin Central to Sun Tin Wai (Circular): via Sha Tin Centre Street, Pak Hok Ting Street, Sha Tin Centre Street, Lion Rock Tunnel Road, Che Kung Miu Road, Sha Tin Tau Road, Sun Tin Wai Estate access road, Sha Tin Tau Road, Che Kung Miu Road, Lion Rock Tunnel Road and Sha Tin Centre Street.

#### Timetable

From Sha Tin Central	Frequency minutes
Mondays to Saturdays	
10.48 a.m 11.30 p.m.	4/12
Sundays and Public Holidays	
7.00 a.m 11.30 a.m.	6/12

#### Faretable

\$2.80 per single journey

(Sha Tin Central to Sun Tin Wai - \$2.80)

(Sun Tin Wai to Sha Tin Central - \$2.80)

Below scale fare authorized under section 13(4)(b), Public Bus Services Ordinance

Journey time

20 minutes

#### New Territories Air-conditioned Services Route No. 284

## Route-2.9 km

Ravana Garden to Sha Tin Central: via On King Street, unnamed road, Tai Chung Kiu Road, Sha Tin Rural Committee Raod and Tai Po Road.

Sha Tin Central to Ravana Garden: via Sha Tin Centre Street, Wang Pok Street, Yuen Wo Road, Sha Tin Rural Committee Road, Tai Chung Kiu Road and On King Street.

#### Timetable

From Sha Tin Central	From Pak Tam Chung	Frequency minutes
	Mondays to Saturdays	
6.25 a.m 12.00 midnight	6.40 a.m. – 12.00 midnight	3/5
	Sundays and Public Holidays	
7.25 a.m 12.00 midnight	7.40 a.m 12.00 midníght	4/8

## Faretable

\$2.80 per single journey

Below scale fare authorized under section 13(4)(b), Public Bus Services Ordinance

Journey time

12 minutes

#### Air-conditioned Recreation Services Route No. 289R

#### Route--22.5 km

Sha Tin Central to Pak Tam Chung: via Sha Tin Centre Street, Wang Pok Street, Yuen Wo Road, Sha Tin Rural Committee Road, Tai Chung Kiu Road, Shek Mun Interchange, A Kung Kok Street, Hang Shun Street, slip road, Ma On Shan Road, Hang Hong Street, Sai Sha Road, Tai Mong Tsai Road and Pak Tam Road.

Pak Tam Chung to Sha Tin Central: via Pak Tam Road, Tai Mong Tsai Road, Sai Sha Road, Hang Hong Street, Ma On Shan Road, slip road, Sai Sha Road, Hang Tak Street, A Kung Kok Street, Shek Mun Interchange, Tai Chung Kiu Road, Sha Tin Rural Committee Road, and Tai Po Road.

#### Timetable

From Sha Tin Central

From Pak Tam Chung

Frequency minutes

Sundays and Public Holidays (Weather Permitting)

8.30 a.m. - 6.30 p.m.

9.30 a.m. - 7,30 p.m.

30

Frequency may be adjusted to suit traffic requirements. Service may be cancelled or curtailed at short notice.

#### Faretable

#### Inward

Sha Tin Central

\$11.00 Tai Chung Kiu Road/Siu Lek Yuen Road Junction

\$11.00 \$8.50 Wu Kai Sah ( Youth Carno)

\$11.00 \$8.50 \$7.00 Nai Chung Bus Terminus

\$11.00 \$8.50 \$7.00 \$5.00 Pak Tam Chung Bus Terminus

#### Outward

Pak Tam Chung Bus Terminus

\$11.00 Kei Ling Ha Lo Wai

\$11.00 \$8.50 Wu Kai Sha (Youth Camp)

\$11.00 \$8.50 \$7.00 Ma On Shan Road/Tai Chung Kiu Road Junction

\$11.00 \$8.50 \$7.00 \$3.00 Sha Tin Central

Below scale fare authorized under section 13(4)(b), Public Bus Services Ordinance

#### Journey time

55 minutes

#### New Territories Air-conditioned Services Route No. 290

#### Route-9.3 km

Choi Hung to Tiu Keng Leng: via Choi Hung roundabout, Hammer Hill Road flyover, Hammer Hill Raod, roundabout, Hammer Hill Road, slip road; Lung Cheung Road, Clear Water Bay Road, New Clear Water Bay Road, Shun Ching Street, Shun Lee Tsuen Road, Sau Mau Ping Road, Po Lam Road and Po Lam Road South.

Tiu Keng Leng to Choi Hung: via Po Lam Road South, Po Lam Road, Sau Mau Ping Road, Shun Lee Tsuen Road, Shun Ching Street, New Clear Water Bay Road, Clear Water Bay Road, Lung Cheung Road, Hammer Hill Road and Choi Hung access road.

Timetable

From Choi Hung From Tiu Keng Leng Frequency minutes

Mondays to Saturdays

5.45 a.m. – 10.46 p.m. 6.30 a.m. – 11.16 p.m. 16/40

Sundays and Public Holidays

6.15 a.m. - 10.30 p.m. 7.00 a.m. - 11.20 p.m. 16/40

Faretable

\$4.80 per single journey

Below scale fare authorized under section 13(4)(b), Public Bus Services Ordinance

Journey time

30 minutes

#### New Territories Recreation Air-conditioned Services Route No. 291R

Route-1.6 km

Tai Au Mun to Tai Hang Tun: via Clear Water Bay Road.
Tai Hang Tun to Tai Au Mun: via Clear Water Bay Road.

Timetable.

From Tai Au Mun From Tai Hang Tun Frequency
minutes

Sundays and Public Holidays

9.00 a.m. - 6.00 p.m. 9.07 a.m. - 6.07 p.m. 15/45

Service may be cancelled at short notice due to bad weather

Faretable

\$3.10 per single journey

Below scale fare authorized under section 13(4)(b), Public Bus Services Ordinance

Journey time

5 minutes

#### New Territories Air-conditioned Services Route No. 293P

#### Route-14.1 km

Po Lam to Kowloon City (Prince Edward Road East): via Road L2, Yan King Road, Po Fung Road, Po Lam Road North, Po Lam Road, Sau Mau Ping Road, Tseung Kwan O Road, Lei Yue Mun Road, Kwun Tong Road, Prince Edward Road East, Kowloon City roundabout and Prince Edward Road East.

Timetable

From Po Lam

Mondays to Saturdays only (No service on Sundays and Public Holidays)

7.50 a.m. 8.00 a.m.

\$5.50 per single journey

Below scale fare authorized under section 13(4)(b), Public Bus Services Ordinance

Journey time

40 minutes

## New Territories Air-conditioned Services Route No. 293S

(All Night Service)

Route-18.3 km

Hang Hau (North) to Mong Kok: via Po Ning Road, Hang Hau Road roundabout, Po Ning Road, Sheung Ning Road, Chung Wa Road, Pui Shing Road, Sheung Ning Road, Po Ning Road, Po Lam Road North, Po Lam Road, Sau Mau Ping Road, Hiu Kwong Street, Hip Wo Street, Tung Yan Street, Yue Man Square, Hong Ning Road, Ngau Tau Kok Road, Kwun Tong Road, Prince Edward Road East, Prince Edward Road West, Nathan Road, Mong Kok Road, Sai Yeung Choi Street and Argyle Street.

Mong Kok to Hang Hau (North): via Argyle Street, Prince Edward Road West, Prince Edward Road East, Kwun Tong Road, Ngau Tau Kok Road, Hong Ning Road, Mut Wah Street, Hip Wo Street, Hiu Kwong Street, Sau Mau Ping Road, Po Lam Road, Po Lam Road North, Po Ning Road, Sheung Ning Road, Chung Wa Road, Pui Shing Road, Sheung Ning Road and Po Ning Road.

Timetable

From Hang Hau

From Mong Kok

Frequency minutes

12.15 a.m. - 5.35 a.m.

12.15 a.m. - 5.55 a.m.

11/15

Faretable

\$13.00 per single journey

(to Mong Kok: Hang Hau (North) to Yue Man Square - \$7.00)

Hip Wo Street to Argyle Street — \$7.00

to Hang Hau (North): Argyle Street to Hip Wo Street — \$7.00 Mut Wah Street to Hang Hau (North) — \$7.00)

Below scale fare authorized under section 13(4)(b), Public Bus Services Ordinance

Journey time

40 minutes

#### New Territories Air-conditioned Services Route No. 298

Route-11.7 km

Lam Tin MTR Station to Hong Kong University of Science and Technology: via Lei Yue Mun Road, Tseung Kwan O Road, Tseung Kwan O Tunnel Road, Tseung Kwan O Tunnel Road, Po Hong Road, Po Fung Road, Yan King Road, Po Lam Road North, Po Ning Road, Hang Hau Bus Terminus, Po Ning Road, Hang Hau Road, Clear Water Bay Road and University Road.

Hong Kong University of Science and Technology to Lam Tin MTR Station: via University Road, Clear Water Bay Road, Hang Hau Road, Po Ning Road, Lo Lam Road North, Po Fung Road, Po Hong Road, Tseung Kwan O Tunnel Road, Tseung Kwan O Tunnel Road, Tseung Kwan O Tunnel Road, Tseung Kwan O Road and Lei Yue Mun Road.

Timetable

From Lam Tin MTR Station From HKUST Frequency minutes

6.00 a.m. – 11.00 p.m. 6.25 a.m. – 11.25 p.m. 6/12

Faretable

Inward Outward

Lam Tin MTR Station HKUST \$5.20 Po Fung Road \$5.20 Po Ning Road

\$5.20 \$4.80 HKUST \$5.20 \$4.30 Lam Tin MTR Station

Below scale fare authorized under section 13(4)(b), Public Bus Services Ordinance

Journey time

27 minutes

#### New Territories Air-conditioned Services Route No. 299

Route-20.1 km

Sha Tin Central to Sai Kung: via Sha Tin Centre Street, Wang Pok Street, Yuen Wo Road, Sha Tin Rural Committee Road, Tai Chung Kiu Road, Shek Mun Interchange, A Kung Kok Street, Hang Shun Street, slip road, Ma On Shan Road, Hang Hong Street, Sai Sha Road, Tai Mong Tsai Road, Po Tung Road and Fuk Man Road.

Sai Kung to Sha Tin Central: via Wai Man Road, Fuk Man Road, Po Tung Road, Tai Mong Tsai Road, Sai Sha Road, Hang Hong Street, Ma On Shan Road, slip road, Sai Sha Road, Hang Tak Street, A Kung Kok Street, Shek Mun Interchange, Tai Chung Kiu Road, Sha Tin Rural Committee Road and Tai Po Road.

Timetable

From Sha Tin Central From Sai Kung Frequency minutes

6.00 a.m. -- 11.00 p.m. 6.00 a.m. -- 11.45 p.m. 9/20

Outward

Faretable

Inward

Sai Kung Sha Tin Central \$9.00 Kei Ling Ha Lo Wai \$9.00 Tai Chung Kiu Road/Siu Lek Yuen Wu Kai Sha (Youth Camp) Road Junction \$9.00 \$7.00 \$9.00 \$7.00 \$6.00 Ma On Shan Road / \$9.00 \$7.00 Wu Kai Sha (Youth Camp) Tai Chung Kiu \$9.00 \$7.00 \$6.00 Nai Chung Bus Road Junction Terminus \$9.00 \$7.00 \$6.00 \$2.80 Sha Tin \$9.00 \$7.00 \$6.00 \$4.00 Sai Kung Central

Below scale fare authorized under section 13(4)(b), Public Bus Services Ordinance

Journey time

45 minutes

## New Territories Sha Tin Race Course Route No. 848

Route-17.1 km

Kwai Fong MTR Station to Sha Tin Race Course: via Kwai Yi Road, Kwai Foo Road, Kwai Chung Road, Castle Peak Road, Texaco Road, Sha Tsui Road, Tai Ho Road, Tai Ho Road flyover, Cheung Pei Shan Road, Wo Yi Hop Interchange, Shing Mun Tunnels, Shing Mun Tunnels Road, Tai Po Road, Fo Tan Road, Yuen Wo Road, Tai Po Road and Race Course access road.

Sha Tin Ree Course to Kwai Fong MTR Station: via Race Course access road, Tai Po Road, Shing Mun Tunnels Road, Shing Mun Tunnels, Wo Yi Hop Interchange, Cheung Pei Shan Road, Tai Ho Road flyover, Tai Ho Road, Sha Tsui Road, Texaco Road, Shing Mun Road, Castle Peak Road, Kwai Chung Road, Kwai Foo Road and Kwai Yan Road.

Timetable

Operated on the occasion of race days in Sha Tin during Sundays and public holidays only

From Kwai Fong MTR Station

Minimum Frequency minutes

First Departure

Last Departure

1 hour 45 minutes before first race starts

1 hour before first race starts

7/8/10

From Sha Tin Race Course

Operated on the occasion of Race Days in Sha Tin only

Buses will stand-by at the Race Course from approximately one hour before the last race until approximately one hour after the last race and depart form the Race Course when fully loaded. Service may be cancelled or curtailed at short notice.

Frequency may be adjusted to suit traffic requirements.

Faretable

\$23.00 per single journey

(Boardings at Shing Mun Tunnels Bus Interchange to Sha Tin Race Course — \$16.00)

No charge for boardings at Shing Mun Tunnels Bus Interchange to Kwai Fong MTR Station.

Journey time

50 minutes

## New Territories Sha Tin Race Course Route No. 868

Route-31.0 km

Tuen Mun Town Centre to Sha Tin Race Course: via Tuen Mun Heung Sze Wui Road, Tuen Hing Road, Tuen Mun Road, Castle Peak Road, Shing Mun Road, Sai Lau Kok Road, Wai Chuen Road, Cheung Pei Shan Road, Shing Mun Tunnels, Shing Mun Tunnels Road, Tai Po Road, Fo Tan Road, Yuen Wo Road, Tai Po Road and Race Course access road.

Sha Tin Race Course to Tuen Mun Town Centre: Race Course access road, Tai Po Road, Shing Mun Tunnels Road, Shing Mun Tunnels, Cheung Pei Shan Road, Wai Chuen Road, Miu Kong Street, Shing Mun Road, Castle Peak Road, Tuen Mun Road, Tuen Hi Road and Tuen Wui Street.

Timetable

Operated on the occasion of Race Days at Sha Tin only

From Tuen Mun Town Centre

One bus will depart from Tuen Mun Town Centre 1 hour 40 minutes and I hour 20 minutes before the first race.

#### From Sha Tin Race Course

Buses will stand-by at the Race Course from approximately one hour before the last race until approximately one hour after the last race and depart form the Race Course when fully loaded

Service may be cancelled or curtailed at short notice.

Frequency may be adjusted to suit traffic requirements.

Faretable

Inward

Outward

\$30.60 per single journey

Tuen Mun Town Cnetre \$30.60 After Tune Mun Road \$30.60 \$21.00 Shing Mun Tunnels Bus Interchange

\$30.60 \$21.00 \$16.00 Sha Tin Race Course

Journey time 50 minutes

## New Territories Sha Tin Race Course Route No. 872

Raute-10 5 km

Sha Tin Race Course to Tai Po Central: via Race Course access road, Tai Po Road, Kwong Fuk Road, Wan Tau Street, Heung Sze Wui Street, Po Heung Street, On Cheung Road and On Chee Road.

Timetable

Operated on the occasion of Race Days at Sha Tin only

From Sha Tin Race Course

Buses will stand by at the Race Course from approximately one hour before the last race until approximately one hour after the last race and depart form the Race Course when fully loaded. Service may be cancelled or curtailed at short notice.

Frequency may be adjusted to suit traffic requirements.

Faretable

\$14.20 per single journey

Journey time

28 minutes

#### New Territories Sha Tin Race Course Route No. 885

Route-10.8 km

Lee On to Sha Tin Race Course: via Lee On Estate access road, Kam Ying Road, Ma On Shan Road, Sai Sha Road, Hang Hong Street, Ma On Shan Road, slip road, Sai Sha Road, Hang Tak Street, Hang Shun Street, Chevalier Garden Bus Terminus, Hang Shun Street, A Kung Kok Street, Shek Mun Interchange, Tai Chung Kiu Road, Fo Tan Road, Yuen Wo Road, Tai Po Road and Race Course access road.

Sha Tin Race Course to Lee On: via Race Course access road, Tai Po Road, Yuen Wo Road, Fo Tan Road, Tai Chung Kiu Road, Shek Mun Interchange, A Kung Kok Street, Hang Shun Street, Chevalier Garden Bus Terminus, Hang Shun Street, slip road, Ma On Shan Road, Hang Hong Street, Sai Sha Road, Ma On Shan Road, Kam Ying Road and Lee On Estate access road.

Timetable

## Operated on the occasion of Race Days at Sha Tin only

From Lee On Frequency minutes

First Departure

Last Departure

1 hour 30 minutes before first race starts

40 minutes before first race starts

15/20

#### From Sha Tin Race Course

Buses will stand by at the Race Course from approximately one hour before the last race until approximately one hour after the last race and depart form the Race Course when fully loaded. In addition, a limited number of shuttle journeys will be operated during the race meeting according to traffic demand.

Service may be cancelled or curtailed at short notice. Frequency may be adjusted to suit traffic requirements.

**Faretable** 

\$14.20 per single journey

Journey time

26 minutes

## New Territories Sha Tin Race Course Route No. 886

Route-16.0 km

Sha Tin Race Course to Mei Foo: via Race Course access road, (Tai Po Road, Sha Tin Road, Lion Rock Tunnel Road,)\* Lion Rock Tunnel, Lung Cheung Road, Nam Cheong Street, Yu Chau Street, Yen Chow Street, Cheung Sha Wan Road and Lai Chi Kok Road.

\*Journeys may be diverted via Tai Po Road, Lion Rock Tunnel Road, Che Kung Miu Road, Hung Mui Kuk Road and Lion Rock Tunnel Road non-stop during 4.00 p.m. to 7.00 p.m. on days except Sundays and Public Holidays depending on traffic condition.

Timetable

#### From Sha Tin Race Course

Operated on the occasion of Race Days at Sha Tin only

Buses will stand by at the Race Course from approximately one hour before the last race until approximately one hour after the last race and depart form the Race Course when fully loaded.

Service may be cancelled or curtailed at short notice.

Frequency may be adjusted to suit traffic requirements.

Faretable

\$23.00 per single journey

Journey time

48 minutes

## New Territories Sha Tin Race Course Route No. 887

Route-15.2 km

Sha Tin Race Course to Tai Kok Tsui: via Race Course access road, (Tai Po Road, Sha Tin Road, Lion Rock Tunnel Road,)\* Lion Rock Tunnel, Waterloo Road, Argyle Street, Cherry Street, Cheung Street Underpass and roundabout.

\*Journeys may be diverted via Tai Po Road, Lion Rock Tunnel Road, Che Kung Miu Road, Hung Mui Kuk Road and Lion Rock Tunnel Road non-stop depending on traffic condition.

#### Timetable

#### From Sha Tin Race Course

Operated on the occasion of Race Days in Sha Tin only

Buses will stand by at the Race Course from approximately one hour before the last race until approximately one hour after the last race and depart form the Race Course when fully loaded. Service may be cancelled or curtailed at short notice.

Frequency may be adjusted to suit traffic requirements.

Foretable

\$14.20 per single journey

Journey time

45 minutes

#### New Territories Sha Tin Race Course Route No. 888

Route-3.70 km

Sha Tin KCR Station to Sha Tin Race Course: via Sha Tin Station Circuit, Sha Tin Rural Committee Road, Tai Po Road, Sha Tin Central Bus Terminus, Sha Tin Centre Street, Wang Pok Street, Yuen Wo Road, Tai Po Road and Race Course access road.

Sha Tin Race Course to Sha Tin KCR Station: via Race Course access road, Tai Po Road, Yuen Wo Road. Sha Tin Rural Committee Road and Sha Tin Station Circuit.

Timetable

## Operated on the occasion of Race Days only

From Sha Tin KCR Station Minimum
Frequency minutes

First Departure

Last Departure

1 hour 15 minutes before first race starts

20 minutes before first race starts

10/15

From Sha Tin Race Course

Buses will stand by at the Race Course from approximately one hour before the last race until approximately one hour after the last race and depart form the Race Course when fully loaded. Service may be cancelled or curtailed at short notice.

Frequency may be adjusted to suit traffic requirements.

Faretable

\$8.80 per single journey

Journey time

12 minutes

#### New Territories Sha Tin Race Course Route No. 889

Route-18 km

Kwun Tong Ferry to Sha Tin Race Course: via Wai Yip Street, King Yip Street, (Cha Kwo Ling Road, Lei Yue Mun Road),\* Kwun Tong Road, Hip Wo Street, Tung Yan Street, Yue Man Square, Hong Ning Road, Kwun Tong Road, Lung Cheung Road, Hammer Hill Road, Choi Hung Road, Po Kong Village Road, Lung Cheung Road, Lion Rock Tunnel, Lion Rock Tunnel Road, Sha Tin Road, Tai Po Road and Race Course access road.

\*Journeys may be diverted to operate via Shing Yip Street and Hoi Yuen Road during the following periods depending on traffic condition: (i) between 7.00 a.m. and 9.30 a.m., (ii) after 6.00 p.m. and (iii) the whole day on Sundays and public holidays.

Sha Tin Race Course to Kwun Tong Ferry: via Race Course access road, (Tai Po Road, Sha Tin Road, Lion Rock Tunnel Road,)\* Lion Rock Tunnel, Lung Cheung Road, Po Kong Village Road Interchange, Po Kong Village Road, Choi Hung Road, Choi Hung access road, Prince Edward Road East, Kwun Tong Road, Hoi Yuen Road and Kwun Tong Ferry Concourse access road.

\*Journeys may be diverted via Tai Po Road, Lion Rock Tunnel Road, Che Kung Miu Road, Hung Mui Kuk Road and Lion Rock Tunnel Road non-stop depending on traffic condition.

Timetable

From Kwun Tong Ferry

Minimum Frequency minutes

Operated on the occasion of Race Days in Sha Tin during Sundays and Public Holidays only

First Departure

Last Departure

1 hour 15 minutes before first race starts

I hour before first race starts

15

#### From Sha Tin Race Course

Operated on the occasion of Race Days at Sha Tin only

Buses will stand by at the Race Course from approximately one hour before the last race until approximately one hour after the last race and depart form the Race Course when fully loaded.

Service may be cancelled or curtailed at short notice.

Frequency may be adjusted to suit traffic requirements.

Faretable

\$23.00 per single journey

Journey time

54 minutes

## New Territories Sha Tin Race Course Route No. 891

Route--13.8 km

Kowloon City Ferry to Sha Tin Race Course: vai San Ma Tau Street, To Kwa Wan Road, Ma Tau Kok Road, Ma Tau Chung Road, Prince Edward Road West, Junction Road, Heng Lam Street, Fung Mo Street, Lung Cheung Road, Lion Rock Tunnel, Lion Rock Tunnel Road, Sha Tin Road, Tai Po Road and Race Course access road

Sha Tin Race Course to Kowloon City Ferry: via Race Course access road, (Tai Po Road, Sha Tin Road, Lion Rock Tunnel Road,)\* Lion Rock Tunnel, Lung Cheung Road, Fung Mo Street, Heng Lam Street, Junction Road, Prince Edward Road West, Ma Tau Chung Road, Mok Cheong Street, To Kwa Wan Road and San Ma Tau Street.

\*Journeys may be diverted via Tai Po Road, Lion Rock Tunnel Road, Che Kung Miu Road, Hung Mui Kuk Road and Lion Rock Tunnel Road non-stop depending on traffic condition.

Timetable

Operated on the occasion of Race Days only

From Kowloon City Ferry

Minimum Frequency minutes

First Departure

Last Departure

I hour 15 minutes before first race starts

I hour before first race starts

15

## From Sha Tin Race Course

Buses will stand by at the Race Course from approximately one hour before the last race until approximately one hour after the last race and depart form the Race Course when fully loaded. Service may be cancelled or curtailed at short notice. Frequency may be adjusted to suit traffic requirements.

Faretable \$14.20 per single journey

Journey time 44 minutes

## (v) Cross Harbour Tunnel Routes

## Cross Harbour Air-conditioned Coach Route No. A2

Route-11 km

Airport to Central (Macau Ferry): via Olympic Avenue, Sung Wong Toi Road\*, To Kwa Wan Road, San Shan Road, East Kowloon Way, Chatham Road North, Hong Chong Road, Cross Harbour Tunnel, Gloucester Road, Harcourt Road, Connaught Road Central and Macau Ferry Pier access road.

(\*via slip road, Sung Wong Toi Road, Tam Kung Road, Ma Tau Wai Road for departures before 9.30 a.m.)

Central (Macau Ferry) to Airport: via Macau Ferry Pier access road, Connaught Road Central, Rumsey Street, Des Voeux Road Central, Chater Road, Murray Road, Queensway, Hennessy Road, Fleming Road, Convention Avenue, Harbour Road, Tonnochy Road, Hung Hing Road, Cross Harbour Tunnel, Hong Chong Road, Chatham Road North, East Kowloon Way, Airport Tunnel, Sung Wong Toi Road, Olympic Avenue, Concorde Road, Departure Circuit, Concorde Road and Airport Transport Terminus.

#### Timetable

From Airport	From Central	minutes
6.40 a.m 12.00 midnight	7.25 a.m. – 12.20 a.m.	12/15
Faretable		
\$17.00 per single journey (Direction:	to Central — on leaving Airport	\$13.00)
	— on leaving Cross Harbour Tunnel	\$6.50)
	to Airport - on leaving Cross Harbour Tunnel	\$12.00)

A .....

Pre-paid Airbus Coupons are valid

Below scale fare authorized under section 13(4)(b), Public Bus Services Ordinance

Journey time
38 minutes

## Cross Harbour Air-conditioned Coach Route No. A3

Route-17.3 km

Airlport to Causeway Bay (Circular): via Olympic Avenue, Sung Wong Toi Road\*, To Kwa Wan Road, San Shan Road, East Kowloon Way, Chatham Road North, Hong Chong Road, Cross Harbour Tunnel, Gloucester Road, Cleveland Street, Kingston Street, Paterson Street, Great George Street, Gloucester Road, Percival Street, Leighton Road, Pennington Street, Yee Wo Street, Hennessy Road, Canal Road East, Canal Road West, Canal Road flyover, Cross Harbour Tunnel, Hong Chong Road, Chatham Road North, East Kowloon Way, Airport Tunnel, Sung Wong Toi Road, Olympic Avenue, Concorde Road, Departure Circuit, Concorde Road and Airport Transport Terminus.

\*via slip road, Sung Wong Toi Road, Tam Kung Road, Ma Tau Wai Road for departures before 9.30 a.m.

#### Timetable

From Airport Frequency minutes

6.55 a.m. - 12.00 midnight

15/20

\$17.00 per single journey (on leaving Airport to Causeway Bay	\$13.00)
(from Causeway Bay to Airport	\$17.00)
(after Cross Harbour Tunnel to Airport	\$12.00)

Pre-paid Airbus Coupons are valid

Below scale fare authorized under section 13(4)(b), Public Bus Services Ordinance

Journey time 68 minutes

#### Cross Harbour Air-conditioned Coach Route No. A5

#### Route-25.5 km

Airiport to Tai Koo Shing (Circular): via Olympic Avenue, Sung Wong Toi Road, slip road, Sung Wong Toi Road, Tam Kung Road, Ma Tau Wai Road, Chatham Road North, Hong Chong Road, Cross Harbour Tunnel, flyover, Victoria Park Road, Gloucester Road, Hing Fat Street, Gordon Road, Electric Road, Java Road, King's Road, Shau Kei Wan Road, Tai Hong Street, Island Eastern Corridor, Eastern Harbour Crossing, Lei Yue Mun Road, Kwun Tong Bypass, Prince Edward Road East, Concorde Road, roundabout, Concorde Road, Departure Circuit, Concorde Road, Dakota Drive and Airport Transport Terminus.

#### Timetable

From Airport	Frequency minutes
9.00 a.m. – 11.00 p.m.	15

#### Faretable.

\$17.00 per single journey (Direction to Tai Koo Shing — on leaving Airport	\$13.00)
(to Airport — on leaving Crossing Harbour Tunnel	\$17.00)
(to Airport — on leaving Eastern Harbour Crossing	\$12.00)

Prepaid Airbus Coupons are valid

Below scale fare authorized under section 13(4)(b), Public Bus Services Ordinance

Journey time 68 minutes

#### Cross Harbour Air-conditioned Coach Route No. A20

#### Route-12.2 km

Central (Exchange Square) to Kai Tak Airport: via Connaught Road Central, Harcourt Road, Cotton Tree Drive slip road, Queensway, Justice Drive, Supreme Court Road, Justice Drive, Park Avenue, Justice Drive, Queensway, Hennessy Road, Fleming Road, Wan Chai Road, Morrison Hill Road, Canal Road West, Canal Road flyover, Cross Harbour Tunnel, Hong Chong Road, Chatham Road North, East Kowloon Way, Airport Tunnel, Sung Wong Toi Road, Olympic Avenue, Concorde Road, Departures Circuit, Concorde Road and Airport Transport Terminus.

Kai Tak Airport to Central (Exchange Square): via Oylmpic Avenue, Sung Wong Toi Road, To Kwa Wan Road, San Shan Road, East Kowloon Way, Chatham Road North, Hong Chong Road, Cross Harbour Tunnel, Canal Road flyover, Canal Road East, Morriosn Hill Road, Wan Chai Road, Fleming Road, Hennessy Road, Queensway, Justice Drive, Supreme Court Road, Justice Drive, Park Avenue, Justice Drive, Queensway, Queen's Road Central, Pedder Street and Harbour View Street.

Timetable From Central (Exchange Square)	From Kai Tak Airport	Frequency minutes
	Daily	
6.00 a.m. – 10.30 p.m.	6.45 a.m. — 7.45 a.m. 7.45 a.m. — 10.15 p.m. 10.15 p.m. — 11.30 p.m.	20 15 20

Inward	Outward
Kai Tak Airport	Central (Exchange Square)
\$17.00 after leaving Airport \$17.00	\$17.00 Morrison Hill Road
\$17.00 \$10.00 after Cross Harbour Tunnel	\$17.00 \$13.00 after Cross Harbour Tunnel
\$17.00 \$10.00 \$6.50 Central (Exchange Square)	\$17.00 \$13.00 \$12.00 Kai Tak Airport

Journey time 45 minutes

#### Air-conditioned Cross Harbour Route No. 100

Route-13.2 km

Tsim Sha Tsui to Causeway Bay (Circular): via Nathan Road, Salisbury Road, Hong Chong Road, Cross Harbour Tunnel, Canal Road flyover, Canal Road East, Leighton Road, Morrison Hill Road, Tin Lok Lane, Hennessy Road, Yee Wo Street, Paterson Street, Gloucester Road, \*(Canal Road flyover, Canal Road East, Canal Road West, Canal Road flyover) flyover, Cross Harbour Tunnel, Hong Chong Road, Gascoigne Road, Jordan Road and Nathan Road.

- \*Journeys may be diverted via Canal Road depending on traffic condition.
- \*\* All trips of the first operating cycle depart from Nathan Road, outside Prudential Centre.
- \*\*\* All trips of the last operating cycle end at Salisbury Road, outside Grand Stanford Harbour View Hotel.

#### Timetable

From Tsim Sha Tsui	Frequency minutes
Mondays to Saturdays	
7.30 a.m. — 10.34 a.m. 10.34 a.m. — 8.34 p.m. 8.34 p.m. — 11.00 p.m.	5/6 6 5/6
Sundays and Public Holidays	
9.00 a.m 11.00 p.m.	6

#### Faretable

\$8.30 per single journey

(A promotional fare of \$6.00 will be charged between 3 March 1996 and 2 September 1996)

Journey time 60 minutes

#### Cross Harbour Urban Route No. 101

Route-19.8 km

Kwun Tong (Yue Man Square) to Kennedy Town: via Tung Yan Street, Yue Man Square, Hong Ning Road, Ngau Tau Kok Road, flyover, Kwun Tong Road, Prince Edward Road East, Prince Edward Road West, Ma Tau Chung Road, Ma Tau Wai Road, Chatham Road North, Hong Chong Road, Cross Harbour Tunnel, Canal Road flyover, Canal Road East, Leighton Road, Morrison Hill Road, Wan Chai Road, Fleming Road, Hennessy Road, Queensway, Des Voeux Road Central, Queen Victoria Street, Queen's Road Central, Queen's Road West, Belcher's Street and Victoria Road.

Kennedy Town to Kwun Tong (Yue Man Square): via Victoria Road, Belcher's Street, Queen's Road West, Hill Road, Des Voeux Road West, Connaught Road West, Connaught Road Central, Cleverly Street, Des Voeux Road Central, Queensway, Hennessy Road, Fleming Road, Wan Chai Road, Morrison Hill Road, Leighton Road, Canal Road West, Canal Road flyover, Cross Harbour Tunnel, Hong Chong Road, flyover, Chatham Road North, Ma Tau Wai Road, Ma Tau Chung Road, Prince Edward Road West, Prince Edward Road East, Kwun Tong Road, Hong Ning Road, Mut Wah Street and Fu Yan Street.

#### Timetable

From Kwun Tong

From Kennedy Town

Frequency minutes

6.00 a.m. - 12.30 a.m.

6.00 a.m. - 12.30 a.m.

5/10

#### Faretable

Non air-conditioned bus services

\$6.20 per single journey (\$3.10 on leaving the Cross Harbour Tunnel)

Air-conditioned bus services

\$8.00 per single journey (\$4.50 on leaving the Cross Harbour Tunnel) From Kowloon City (Ma Tau Wai Road near Mok Cheong Street) to Kennedy Town - \$7.50) From Sheung Wan (Des Voeux Road Central) to Kwun Tong - \$7.50)

Journey time

65 minutes

#### Cross Harbour Recreation Route No. 101R

Route—14.0 km

Happy Valley Race Course to Kwun Tong (Yue Man Square): via Sports Road, Morrison Hill Road, Leighthon Road, Canal Road West, Canal Road flyover, Cross Harbour Tunnel, Hong Chong Road, flyover, Chatham Road North, Ma Tau Wai Road, Ma Tau Chung Road, Prince Edward Road West, Prince Edward Road East, Choi Hung Road, Choi Hung access road, Prince Edward Road East, Kwun Tong Road, Hong Ning Road, Mut Wah Street and Fu Yan Street.

## Timetable

From Happy Valley Race Course

Minimum Frequency minutes

Operated on the occasion of Race Days at Happy Valley only

Buses will stand by at the Race course from the fourth race until approximately one hour after the last race

Service may be cancelled or curtailed at short notice

4

Frequency may be adjusted to suit traffic requirements

\$10.50 per single journey (\$5.30 on leaving the Cross Harbour Tunnel)

Journey time

54 minutes

#### Cross Harbour Urban Route No. 102

#### Route-17.2 km

Mei Foo to Shau Kei Wan: via Cheung Sha Wan Road, Nathan Road, Gascoigne Road, Chatham Road South, flyover, Hong Chong Road, Cross Harbour Tunnel, flyover, Gloucester Road, Causeway Road, King's Road, Shau Kei Wan Road, Aldrich Street and Nam On Street.

Shau Kei Wan to Mei Foo: via unnamed road, Nam On Lane, Shau Kei Wan Road, King's Road, Kornhill Road, King's Road, Causeway Road, Hing Fat street, Victoria Park Road, Gloucester Road, (Canal Road flyover, Canal Road East, Canal Road West, Canal Road flyover)\*, flyover, Cross Harbour Tunnel, Hong Chong Road, Chatham Road South, Gascoigne Road, Gascoigne Road flyover, Gascoinge Road, Nathan Road, Public Square Street, Reclamation Street, Mong Kok Road, Nathan Road, Lai Chi Kok Road, Prince Edward Road West, Tai Nan Street, Cedar Street, Yu Chau Street, Yen Chow Street, Cheung Sha Wan Road and Lai Chi Kok Road.

\*Journeys to Mei Foo will be diverted to operate via Canal Road flyover between 7.00 a.m. and 10.00 a.m. and between 4.00 p.m. and 7.00 p.m. and during periods of traffic congestion

#### Timetable

From Mei Foo	From Shau Kei Wan	Frequency minutes
	Mondays to Saturdays	
6.00 a.m. – 11.45 p.m.	6.00 a.m 11.45 p.m.	5/10
	Sundays and Public Holidays	
6.30 a.m 11.45 p.m.	6.30 a.m 11.45 p.m.	5/10

#### Faretable

Non air-conditioned bus services

\$6.20 per single journey (\$3.10 on leaving the Cross Harbour Tunnel)

#### Air-conditioned bus services

\$8.00 per single journey (\$4.50 on leaving the Cross Harbour Tunnel)
From North Point (Healthy Gardens-House No. 560 King's Road) to Mei Foo - \$7.50)
From Prince Edward MTR Station (House No. 784 Nathan Road) to Shau Kei Wan - \$7.50)
Below scale fare authorized under section 13(4)(b), Public Bus Services Ordinance.

Journey time

60 minutes

## Cross Harbour Recreation Route No. 102R

#### Route--11.1 km

Happy Valley Race Course to Mei Foo: via Wong Nai Chung Road, Morrison Hill Road, Leighton Road, Canal Road West, Canal Road flyover, Cross Harbour Tunnel, Hong Chong Road, Chatham Road South, Gascoigne Road, Nathan Road, Cheung Sha Wan Road and Lai Chi Kok Road.

Timetable From Happy Valley Race Course

> Minimum Frequency minutes

## Operated on the occasion of Race Days at Happy Valley only

Buses will stand by at the Race course from the fourth race until approximately one hour after the last race

Service may be cancelled or curtailed at short notice

Frequency may be adjusted to suit traffic requirements

4

Faretable

\$11.50 per single journey (\$5.30 on leaving the Cross Harbour Tunnel)

Journey time

43 minutes

## Cross Harbour Urban Route No. 103 (City Bus)

Route-19.0 km

Chuk Yuen Estate to Pokfield Road: via Chuk Yuen Road, Ma Chai Hang Road, flyover, Fung Mo Street, Fu Mei Street, Wang Tau Hom East Road, Wang Tau Hom South Road, Lok Fu Bus Terminus, Wang Tau Hom East Road, Junction Road, Waterloo Road, Wylie Road, Gascoigne Road, Chatham Road South, flyover, Hong Chong Road, Cross Harbour Tunnel, flyover, Gloucester Road, Harcourt Road, flyover, Connaught Road Central, Murray Road, Queensway, Cotton Tree Drive slip road, Cotton Tree Drive, Kennedy Road, Upper Albert Road, Caine Road, Bonham Road and Pok Fu Lam Road.

Pokfield Road to Chuk Yuen Estate: via Pok Fu Lam Road, flyover, Bonham, Road, Caine Road, Upper Albert Road, Garden Road, Queen's Road Central, \*(Des Voeux Road Central, Ice House Street, Chater Road, Murray Road), Queensway, Hennessy Road, Yee Wo Street, Paterson Street, Gloucester Road, \*\*(Canal Road flyover, Canal Road East, Canal Road West, Canal Road flyover), flyover, Cross Harbour Tunnel, Hong Chong Road, Chatham Road South, Gascoigne Road, Wylie Road, Princess Margaret Road, Pui Ching Road, Wareloo Road, Hereford Road, Renfrew Road, Junction Road, Wang Tau Hom East Road, Wang Tau Hom South Road, Lok Fu Bus Terminus, Wang Tau Hom East Road, Fu Mei Street, Fung Mo Street, flyover, Ma Chai Hang Road and Chuk Yuen Road.

- \* Journeys to Chuk Yuen Estate will be diverted via Queen's Road Central, Pedder Street, Connaught Road Central and Cotton Tree Drive slip road on Sundays and Public Holidays
- \*\* Journeys to Chuk Yuen Estate will be diverted between 7.00 a.m. and 10.00 a.m. and between 4.00 p.m. and 7.00 p.m. and during periods of traffic congestion.

	eta.	

From Chuk Yuen Estate	From Pokfield Road	Frequency minutes
	Mondays to Saturdays	
6.40 a.m 9.30 p.m.	6.40 a.m. – 9.00 p.m	12/15
	Sundays and Public Holidays	
6.40 a.m 8.20 p.m.	6.40 a.m 8.50 p.m	15/20

Air-conditioned bus services

Inward	Outward
Chuk Yuen Estate \$8.00 Waterloo Road near St. John's Lane \$8.00 \$7.50 After Cross Harbour Tunnel	Pokfield Road \$8.00 Hennessy Road near Arsenal Street \$8.00 \$7.50 After Cross Harbour Tunnel
\$8.00 \$7.50 \$4.50 Pokfield Road	\$8.00 \$7.50 \$4.50 Chuk Yuen Estate

Below scale fare authorized under section 13(4)(b), Public Bus Service Ordinance

Journey time

75 minutes

#### Cross Harbour Urban Route No. 104

#### Route-17.3 km

Pak Tin to Kennedy Town: via Pak Wan Street, Nam Cheong Street, Woh Chai Street, Tai Hang Tung Road, Boundary Street, Knight Street, Prince Edward Road West, Nathan Road, Gascoigne Road, Chatham Road South, flyover, Hong Chong Road, Cross Harbour Tunnel, Gloucester Road, inner-Gloucester Road, Fenwick Street, Hennessy Road, Queensway, Des Voeux Road Central, Queen Victoria Street, Queen's Road Central, Queen's Road West, Belcher's Street and Victoria Road.

Kennedy Town to Pak Tin: via Victoria Road, Belcher's Street, Queen's Road West, Hill Road, Des Voeux Road West, Connaught Road West, Connaught Road Central, Cleverly Street, Des Vouex Road Central, Queensway, Hennessy Road, Fenwick Street, Lockhart Road, Arsenal Street, flyover, Gloucester Road, Fleming Road, Wan Chai Ferry Bus Terminus, Fleming Road, Harbour Road, Tonnochy Road, Hung Hing Road, Cross Harbour Tunnel, Hong Chong Road, Chatham Road South, Gascoigne Road, Gascoigne Road flyover, Gascoigne Road, Nathan Road, Argyle Street, Reclamation Street, Mong Kok Road, Sai Yee Street, Prince Edward Road West, Tung Choi Street, Boundary Street, Tai Hang Tung Road, Woh Chai Street, Wai Chi Street, Nam Cheong Street and Pak Wan Street.

Timetable

From Pak Tin From Kennedy Town Frequency minutes

Daily

6.00 a.m. – 11.50 p.m. 5.50 a.m. – 11.50 p.m.

\*Two special trips will operate from Chak On Estate to Central at 7.45 a.m. and 8.05 a.m. on

6/10

#### Faretable

Non air-conditioned bus services

\$6.20 per single journey (\$3.10 on leaving the Cross Harbour Tunnel)

weekdyas only (excluding Sundays and Public Holidays).

Air-conditioned bus services

\$8.00 per single journey (\$4.50 on leaving the Cross Harbour Tunnel)

From Nathan Road to Kennedy Town - \$7.50

From Sheung Wan (Des Voeux Road Central) to Pak Tin - \$7.50

Below scale fare authorized under section 13(4)(b), Public Bus Services Ordinance

Journey time

55 minutes

Frequency

#### Cross Harbour Urban Route No. 105

Route-17 km

Lai Chi Kok (Amusement Park) to West Point: via Lai Wan Road, Mei Lai Road, Cheung Sha Wan Road, Nathan Road, Gascoigne Road, Chatham Road South, flyover, Hong Chong Road, Cross Harbour Tunnel, Gloucester Road, inner-Gloucester Road, Fenwick Street, Hennessy Road, Queensway, Des Voeux Road Central, Queen Victoria Street, Queen's Road Central, Queen's Road West, Kennedy Town Praya and Sands Street.

West Point to Lai Chi Kok (Amusement Park): via Sands Street, Belcher's Street, Queen's Road West, Hill Road, Des Voeux Road West, Connaught Road West, Connaught Road Central, Cleverly Street, Des Voeux Road Central, Queensway, Hennessy Road, Fenwick Street, Lockhart Road, Arsenal Street, flyover, Gloucester Road, Fleming Road, Wan Chai Ferry Bus Terminus, Fleming Road, Harbour Road, Tonnochy Road, Hung Hing Road, Cross Harbour Tunnel, Hong Chong Road, Chatham Road South, Gascoigne Road, Gascoigne Road flyover, Gascoigne Road, Nathan Road, Public Square Street, Reclamation Street, Mong Kok Road, Nathan Road, Lai Chi Kok Road, Wong Chuk Street, Cheung Sha Wan Road, Lai Chi Kok Road, unnamed road, Mei Lai Road and Lai Wan Road.

#### Timetable

From Lai Chi Kok

		minutes
	Daily	
6.00 a.m 11.50 p.m.	5.50 a.m 11.50 p.m.	6/10

From West Point

Faretable

Non air-conditioned bus services

\$6.20 per single journey (\$3.10 on leaving the Cross Harbour Tunnel)

Air-conditioned bus services

\$8.00 per single journey (\$4.50 on leaving the Cross Harbour Tunnel)
From Sheung Wan (Des Voeux Road Central) to Lai Chi Kok (Amusement Park) - \$7.50
From Prince Edward MTR Station (House no. 784 Nathan Road) to West Point - \$7.50

Below scale fare authorized under section 13(4)(b), Public Bus Services Ordinance

Journey time

60 minutes

#### Cross Harbour Recreation Route No. 106

Route-20.8 km

Wong Tai Sin to Chai Wan (East): via Tung Tau Tsuen Road, Shatin Pass Road, Choi Hung Road, Prince Edward Road East, Prince Edward Road West, Ma Tau Chung Road, Mok Cheong Street, To Kwa Wan Road, Ma Tau Wai Road, Wuhu Street, Chatham Road North, Hong Chong Road, Cross Harbour Tunnel, flyover, Gloucester Road, Causeway Road, King's Road, Kornhill Road, King's Road, Shau Kei Wan Road, Chai Wan Road, Wan Tsui Road, Chai Wan Road, Sun Yip Street, On Yip Street, Fung Yip Street and Sheung On Street.

Chai Wan (East) to Wong Tai Sin: via Sheung On Street, Fung Yip Street, On Yip Street, Sun Yip Street, Chai Wan Road, Wan Tsui Road, Chai Wan Road, Shua Kei Wan Road, King's Road, Kornhill Road, King's Road, Causeway Road, Hing Fat Street, Victoria Park Road, Gloucester Road, (Canal Road flyover, Canal Road East, Canal Road West, Canal Road flyover)\*, flyover, Cross Harbour Tunnel, Hong Chong Road, Chatham Road North, underpass, Gillies Avenue South, Wuhu Street, Ma Tau Wai Road, To Kwa Wan Road, Ma Tau Kok Road, Ma Tau Chung Road, Prince Edward Road West, Prince Edward Road East, Choi Hung Road, Tai Shing Street and Tung Tau Tsuen Road.

\*Journeys to Wong Tai Sin Will be diverted between 7.00 a.m. and 10.00 a.m. and between 4.00 p.m. and 7.00 p.m. and during periods of traffic congestion

Timetable

From Wong Tai Sin

From Chai Wan (East)

Frequency minutes

6.00 a.m. - 12.00 midnight

6.00 a.m. - 12.00 midnight

10/15

#### **Faretable**

Non air-conditioned bus services

\$6.20 per single journey (\$3.10 on leaving the Cross Harbour Tunnel)

Air-conditioned bus services

\$8.00 per single journey (\$4.50 on leaving the Cross Harbour Tunnel) From Kowloon City (Mok Cheong Street) to Chai Wan (East) - \$7.50

From North Point (Healthy Gardens-House No. 560 King's Road) to Wong Tai Sin - \$7.50

Below scale fare authorized under section 13(4)(b), Public Bus Services Ordinance

Journey time

65 minutes

## Cross Harbour Suburban Route No. 107 (City Bus)

Route-21.6 km

Kowloon Bay to Aberdeen: via Sheung Yuet Road, Wang Chiu Road, Wang Kwong Road, Kai Cheung Road, Wai Yip Street, Kwun Tong Road, Prince Edward Road East, Prince Edward Road West, Ma Tau Chung Road, Ma Tau Wai Road, Chatham Road North, Hong Chong Road, Cross Harbour Tunnel, flyover, Gloucester Road, Canal Road flyover, Canal Road East, Morrison Hill Road, Wong Nai Chung Road, Aberdeen Tunnel, Wong Chuk Hang Road, Nam Long Shan Road, Wong Chuk Hang Estate Bus Terminus, Nam Long Shan Road, Wong Chuk Hang Road, Aberdeen Praya Road, flyover, Aberdeen Main Road, Aberdeen Praya Road, Wu Nam Street and Tung Sing Road.

Aberdeen to Kowloon Bay: via Tung Sing Road, Aberdeen Main Road, Aberdeen Praya Road, Wong Chuk Hang Road, Nam Long Shan Road, Wong Chuk Hang Estate Bus Terminus, Nam Long Shan Road, Wong Chuk Hang Road, Aberdeen Tunnel, Wong Nai Chung Road, Morrison Hill Road, Leighton Road, Canal Road West, Canal Road flyover, Cross Harbour Tunnel, Hong Chong Road, flyover, Chatham Road North, Ma Tau Wai Road, Ma Tau Chung Road, Prince Edward Road West, Prince Edward Road East, Kwun Tong Road, Wai Yip Street, flyover, Kai Cheung Road, Wang Kwong Road, Wang Chiu Road, Sheung Yuet Road, Wang Kwun Road and Lam Lok Street.

\* On Sundays and Public Holidays, it detours Ocean Park Bus Terminus in the following periods

From September to June, it detours from Aberdeen between 1.00 p.m. and 7.30 p.m. and from Kowloon Bay between 8.30 a.m. and 4.20 p.m.

From July to August, it detours from Aberdeen between 1.00 p.m. and 7.30 p.m. and from Kowloon between 8.30 a.m. and 7.30 p.m.

Timetable

From Kowloon Bay

From Aberdeen

Frequency minutes

Mondays to Saturdays

7.00 a.m. - 8.30 p.m. 7.00 a.m. - 8.30 p.m.

10/30

From Kowloon Bay	From Aberdeen	Frequency minutes
	Sundays and Public Holidays	
8.30 a.m 7.30 p.m.	8.30  a.m. - 7.30  p.m.	20/25

Faretable Air-conditioned

Inward	Outward
Kowloon Bay	Aberdeen
\$9.00 After Cross Harbour Tunnel	\$9.00 After Aberdeen Tunnel
\$9.00 \$5.00 After Aberdeen Tunnel	\$9.00 \$7.50 After Cross Harbour
\$9.00 \$5.00 \$4.00 Aberdeen	Tunnel
	\$9.00 \$7.50 \$4.00 Kowloon Bay

Journey time 65 minutes

## Cross Harbour Uraban Route No. 108

Route-10.1 km

Kowloon City (Shing Tak Street) to Braemar Hill: via Shing Tak Street, Fu Ning Street, Ma Tau Chung Road, Ma Tau Wai Road, Chatham Road North, Hong Chong Road, Cross Harbour Tunnel, flyover, Gloucester Road, Percival Street, Leighton Road, Pennington Street, Yee Wo Street, Tung Lo Wan Road, flyover, Tai Hang Road, Lai Tak Tsuen Road, Yee King Road, Gloud View Road and Braemar Hill Road.

Braemar Hill to Kowloon City (Shing Tak Street): via Braemar Hill Road, Cloud View Road, Yee King Road, Lai Tak Tsuen Road, Tai Hang Road, Tung Lo Wan Road, Moreton Terrace, Causeway Road, Irving Street, Pennington Street, Yee Wo Street, Hennessy Road, Canal Road bus only road, Canal Road East, Canal Road West, Canal Road flyover, Cross Harbour Tunnel, Hong Chong Road, flyover, Chatham Road North, Ma Tau Wai Road, Ma Tau Chung Road, Ma Tau Kok Road and Shing Tak Street.

Timetable		
From Kowloon City (Shing Tak Street)	From Braemar Hill Road	Frequency minutes
	Mondays to Saturdays	
6.30 a.m. – 6.50 p.m.	7.10 a.m 7.20 p.m.	15/20
Sı	ındays and Public Holidays	
9.15 a.m 6.50 p.m.	9.55 a.m 7.20 p.m.	15/20

Faretable

Air-conditioned bus services \$7.50 per single journey (\$4.50 on leaving the Cross Harbour Tunnel)

Journey time

40 minutes

#### Cross Harbour Urban Route No. 109

Route-11.5 km

Ho Man Tin to Central (Macau Ferry): via Sheung Foo Street, Sheung Shing Street, Fat Kwong Street, Chung Hau Street, Fat Kwong Street, Wo Chung Street, Chatham Road North, Hong Chong Road, Cross Harbour Tunnel, Canal Road flyover, Canal Road East, Leighton Road, Morrison Hill Road, Queen's Road East, Queensway, Des Voeux Road Central, Hillier Street, Connaught Road Central and Macau Ferry Pier access road.

Central (Macau Ferry) to Ho Man Tin: via Macau Ferry Pier access road, Connaught Road Central, Rumsey street, Des Voeux Road Central, Queensway, Queen's Road East, Morrison Hill Road, Leighton Road, Canal Road West, Canal Road flyover, Cross Harbour Tunnel, Hong Chong Road, flyover Chatham Road North, Yan Fung Stree, Fat Kwong Street, Chung Hau Street, Fat Kwong Street and Sheung Foo Street.

Timetable

From Ho Man Tin

From Central (Macau Ferry)

Frequency minutes

Mondays to Saturdays only (No Service on Sundays and Public Holidays)

7.00 a.m. - 7.00 p.m.

7.00 a.m. - 7.00 p.m.

10/17

Faretable

\$6.20 per single journey (\$3.10 on leaving the Cross Harbour Tunnel)

Journey time

42 minutes

#### Cross Harbour Urban Route No. 110

#### Route-15.1 km

Sai Wan Ho Ferry to Jordan Road Ferry: via Tai On Street, Shau Kei Wan Road, Taikoo Shing Road, Tai Mou Avenue, Taikoo Wan Road, Tai Wing Avenue, Taikoo Shing Road, King's Road, Kornhill Road, King's Road, Causeway Road, Irving street, Pennington Street, Yee Wo Street, Hennessy Road, Canal Road Bus only road, Canal Road East, Canal Road West, Canal Road flyover, Cross Harbour Tunnel, Hong Chong Road, Chatham Road South, Salisbury Road, Kowloon Park Drive and Canton Road.

Jordan Road Ferry to Sai Wan Ho Ferry: via Canton Road, Salisbury Road, Chatham Road South, flyover, Hong Chong Road, Cross Harbour Tunnel, Canal Road flyover, Canal Road East, Leighton Road, Morrison Hill Road, Tin Lok Lane, Hennessy Road, Yee Wo Street, Causeway Road, King's Road, Kornhill Road, King's Road, Taikoo Shing Road, Tai Mou Avenue, Taikoo Wan Road, Tai Wing Road, Taikoo Shing Road, Shau Kei Wan Road, Tai Hong Street, Lei King Road, Tai On Street and Sai Wan Ho Ferry Concourse access road.

## Timetable

From Sai Wan Ho Ferry	From Tsim Sha Tsui East	Frequency minutes
	Mondays to Saturdays	
7.30 a.m 7.18 p.m.	7.30 a.m. – 7.18 p.m.	12
	Sundays and Public Holidays	
9.30 a.m 7.18 p.m.	9.30  a.m. - 7.18  p.m.	12

Non air-conditioned bus services

\$6.80 per single journey (\$3.40 on leaving the Cross Harbour Tunnel)

Air-conditioned bus services

\$8.30 per single journey (\$5.00 on leaving the Cross Harbour Tunnel)

Journey time

57 minutes

#### Cross Harbour Urban Route No. 111

#### Route-14.6 km

Ping Shek to Central (Macau Ferry): via Clear Water Bay Road, Lung Cheung Road, Hammer Hill Road, Choi Hung Road, Prince Edward Road East, Prince Edward Road West, Ma Tau Chung Road, Ma Tau Wai Road, Chatham Road North, Hong Chong Road, Cross Harbour Tunnel, Canai Road flyover, Canal Road East, Leighton Road, Morrison Hill Road, Wan Chai Road, Fleming Road, Hennessy Road, Queensway, Des Voeux Road Central, Hillier Street, Connaught Road Central and Macau Ferry Pier access road.

Central (Macau Ferry) to Ping Shek: via Macau Ferry Pier access road, Connaught Road Central, Rumsey Street, Des Voeux Road Central, Queensway, Hennessy Road, Fleming Road, Wan Chai Road, Morrison Hill Road, Leighton Road, Canal Road West, Canal Road flyover, Cross Harbour Tunnel, Hong Chong Road, flyover, Chatham Road North, Ma Tau Wai Road, Ma Tau Chung Road, Prince Edward Road West, Prince Edward Road East, Choi Hung Road, Choi Hung Bus Terminus, Prince Edward Road East, Kwun Tong Road and Ping Shek Estate access road.

#### Timetable

From Ping Shek

From Central (Macau Ferry)

Frequency minutes

6.30 a.m. - 12.32 a.m.

6.30 a.m. ~ 12.32 a.m.

5/10

#### Faretable

Non air-conditioned bus services

\$6.20 per single journey (\$3.10 on leaving the Cross Harbour Tunnel)

Air-conditioned bus services

\$7.50 per single journey (\$4.50 on leaving the Cross Harbour Tunnel)

Journey time

42 minutes

# Cross Harbour Recreation Route No. 111S

(All Night Service)

Route-10.2 km

Choi Hung to Causeway Bay (Victoria Park Flower Fair): via Choi Hung roundabout, Choi Hung Road, Prince Edward Road West, Ma Tau Chung Road, Ma Tau Wai Road, Chatham Road North, Hong Chong Road, Cross Harbour Tunnel, Gloucester Road, Victoria Park Road, Wing Hing Street, Electric Road, Lau Sin Street and Hing Fat Street.

Causeway Bay (Victoria Park Flower Fair) to Choi Hung: via Hing Fat Street, Wing Hing Street, Electric Road, Lau Li Street, Hing Fat Street, Victoria Park Road, Gloucester Road, flyover, Cross Harbour Tunnel, Hong Chong Road, flyover, Chatham Road North, Ma Tau Wai Road, Ma Tau Chung Road, Prince Edward Road West, Prince Edward Road East, Choi Hung Road, Choi Hung roundabout and Choi Hung access road.

Timetable

From Causeway Bay (Victoria Park Flower Fair) From Choi Hung

Frequency minutes

Lunar New Year's Day only

12.30 a.m. - 5.50 a.m.

12.30 a.m. - 5.50 a.m.

10

Frequency and period of operation may be adjusted to suit traffic requirements

Faretable

\$10.50 per single journey (\$5.30 on leaving the Cross Harbour Tunnel)

Journey time

50 minutes

#### Cross Harbour Urban Route No. 112

#### Route-13.8 km

So Uk to North Point: via Kwong Lee Road, Tonkin Street, Castle Peak Road, Yen Chow Street, Cheung Sha Wan Road, Nathan Road, Gascoigne Road, Chatham Road South, flyover, Hong Chong Road, Cross Harbour Tunnel, Canal Road flyover, Canal Road East, Leighton Road, Morrison Hill Road, Tin Lok Lane, Hennessy Road, Yee Wo Street, Causeway Road, King's Road, Tin Chiu Street, Java Road, Island Eastern Corridor slip road, Healthy Street West and Pak Fuk Road.

North Point to So Uk: via Pak Fuk Road, Healthy Street Central, King's Road, Causeway Road, Irving Street, Pennington Street, Yee Wo Street, Hennessy Road, Canal Road bus only road, Canal Road East, Canal Road West, Canal Road flyover, Cross Harbour Tunnel, Hong Chong Road, Chatham Road South, Gascoigne Road, Gascoigne Road flyover, Gascoigne Road, Nathan Road, Cheung Sha Wan Road, Tonkin Street, Po On Road and Cheung Fat Street.

Timetable

From So Uk

From North Point

Frequency minutes

Daily

6.40 a.m. - 12.30 a.m.

6.40 a.m. - 12.30 a.m.

5/10

Faretable

Non air-conditioned hus services.

\$6.20 per single journey (\$3.10 on leaving the Cross Harbour Tunnel)

Air-conditioned bus services

\$7.50 per single journey (\$4.50 on leaving the Cross Harbour Tunnel) Below scale fare authorized under section 13(4)(b), Public Bus Services Ordinance.

Journey time

50 minutes

## Cross Harbour Recreation Route No. 1128

(All Night Service)

Route—7.9 km

Prince Edward MTR Station to Causeway Bay (Victoria Park): via Tung Choi Street, Playing Field Road, Nathan Road, Gascoigne Road, Chatham Road South, flyover, Hong Chong Road, Cross Harbour Tunnel, Gloucester Road, Victoria Park Road, Wing Hing Street, Electric Road, Lau Sin Street and Hing Fat Street.

4

Causeway Bay (Victoria Park) to Prince Edward MTR Station: via Hing Fat Street, Victoria Park Road, Gloucester Road, flyover, Cross Harbour Tunnel, Hong Chong Road, Chatham Road South, Gascoigne Road, Nathan Road, Mong Kok Road, Sai Yee Street, Prince Edward Road West and Tung Choi Street.

Timetable

From Prince Edward MTR Station From Causeway Bay Frequency
(Victoria Park) minutes

Lunar New Year's Day only

12.30 a.m. - 5.16 a.m. 12.30 a.m. - 5.16 a.m.

Frequency and period of operation may be adjusted to suit traffic requirements

Faretable

\$10.50 per single journey (\$5.30 on leaving the Cross Harbour Tunnel)

Journey time

40 minutes

#### Cross Harbour Urban Route No. 113

Route-18.4 km

Choi Hung to West Point: via Choi Hung roundabout, slip road, Lung Cheung Road, Fung Mo Street, Tung Tau Tsuen Road, Junction Road, Prince Edward Road West, Waterloo Road, Pui Ching Road, Princess Margaret Road, flyover, Hong Chong Road, Cross Harbour Tunnel, Canal Road flyover, Canal Road East, Leighton Road, Morrison Hill Road, Queen's Road East, Queensway, Des Voeux Road Central, Hillier Street, Connaught Road Central, Connaught Road West, Des Voeux Road West, Queen's Road West, Belcher's Street and Holland Street.

West Point to Choi Hung: via Holland Street, Kennedy Town, Praya, Queen's Road West, Hill Road, Des Voeux Road West, Connaught Road West, Connaught Road Central, Cleverly Street, Des Voeux Road Central, Queensway, Queen's Road East, Morrison Hill Road, Leighton Road, Canal Road West, Canal Road flyover, Cross Harbour Tunnel, Hong Chong Road, Princess Margaret Road, Pui Ching Road, Waterloo Road, Prince Edward Road West, Embankment Road, Boundary Street, Junction Road, Tung Tau Tsuen Road, Shatin Pass Road, Choi Hung Road, Choi Hung rondabout and Choi Hung access road.

Timetable

From Choi Hung	From West Point	Frequency minutes
	Mondays to Saturdays	
6.30 a.m. – 11.54 p.m.	6.30 a.m 11.54 p.m.	6/12
	Sundays and Public Holidays	
6.30 a.m 11.50 p.m.	6.30 a.m. – 11.50 p.m.	10

Faretable

\$6.20 per single journey (\$3.10 on leaving the Cross Harbour Tunnel)

Journey time

55 minutes

#### Cross Harbour Urban Route No. 114

Route-11.8 km

Sham Shui Po Ferry to Central (Macau Ferry): via Yen Chow Street, Lai Chi Kok Road, Nam Cheong Street, Tung Chau Street, Tai Kok Tsui Road, Cherry Street, Palm Street, Anchor Street, Tung Mi Road, Ferry Street, Gascoigne Road, Chatham Road South, Hong Chong Road, Cross Harbour Tunnel, Gloucester Road, Harcourt Road, Connaught Road Central and Macau Ferry Pier access road.

Central (Macau Ferry) to Sham Shui Po Ferry: via Macau Ferry Pier access road, Connaught Road Central, Rumsey Street, Des Voeux Road Central, Queensway, Arsenal Street, flyover, Gloucester Road, Fleming Road, Wan Chai Ferry Bus Terminus, Fleming Road, Harbour Road, Tonnochy Road, Hung Hing Road, Cross Harbour Tunnel, Chatham Road South, Hong Chong Road, Chatham Road South, Gascoigne Road, flyover, Gascoigne Road, Nathan Road, Argyle Street, Cherry Street, Tai Kok Tsui Road, Boundary Street, Hai Tan Street and Yen Chow Street.

Additional journeys will be operated from Sham Shui Po Ferry to Macau Ferry Pier at 7.43 a.m. (KMB) and 8.06 a.m. (CMB) on weekdays only (excluding public Holdays and Sundays).

Timetable

From Sham Shui Po Ferry

From Central

Frequency minutes

Daily

6.35 a.m. - 7.50 p.m.

7.00 a.m. - 7.55 p.m.

12/20

Faretable

\$6.20 per single journey (\$3.10 on leaving the Cross Harbour Tunnel)

Journey time

45 minutes

#### Air-conditioned Cross Harbour Urban Route No. 115

Route-11.8 km

Kowloon City Ferry to Central (Macau Ferry): via San Ma Tau Street, To Kwa Wan Road, Ma Tau Wai Street, Wuhu Street, Tak Man Street, Whampoa Garden Bus Terminus, Tak Hong Street, Hung Hom Road, Hung Hom South Road, Gillies Avenue south, Wuhu Street, Chatham Road North, Hong Chong Road, Cross Harbour Tunnel, Gloucester Road, Harcourt Road, Connaught Road Central and Macau Ferry Pier access road.

Central (Macau Ferry) to Kowloon City Ferry: via Macau Ferry Pier access road, Connaught Road Central, Rumsey Street, Des Voeux Road Central, Queensway, Hennessy Road, Fleming Road, Wan Chai Road, Morrison Hill Road, Leighton Road, Canal Road West, Canal Road flyover, Cross Harbour Tunnel, Hong Chong Road, Chatham Road North, underpass, Gillies Avenue South, Hung Hom South Road, Hung Hom Road, Bailey Street, Ma Tau Wai Road, To Kwa Wan Road and San Ma Tau Street.

Timetable

From Kowloon City Ferry

From Central

Frequency minutes

Mondays to Saturdays only

7.15 a.m. - 7.45 p.m.

7.15 a.m. - 7.45 p.m.

15/20

\$7.50 per single journey (\$4.50 on leaving the Cross Harbour Tunnel)

Journey time
55 minutes

#### Cross Harbour Urban Route No. 116

Route-17 km

Tsz Wan Shan (North) to Quarry Bay: via Tsz Wan Shan Road, Po Kong Village Road, Hammer Hill Road, Hammer Hill Road flyover, Choi Hung Road, Prince Edward Road East, Prince Edward Road West, Ma Tau Chung Road, Ma Tau Wai Road, Chatham Road North, Hong Chong Road, Cross Harbour Tunnel, Canal Road flyover, Canal Road East, Leighton Road, Morrison Hill Road, Tin Lok Lane, Hennessy Road, Yee Wo Street, Causeway Road, King's Road, Greig Road and Yau Man Street.

Quarry Bay to Tsz Wan Shan (North): via Yau Man Street, King's Road, Causeway Road, Irving Street, Pennington Street, Yee Wo Street, Hennessy Road, Canal Road bus only road, Canal Road East, Canal Road West, Canal Road flyover, Cross Harbour Tunnel, Hong Chong Road, flyover, Chatham Road North, Ma Tau Wai Road, Ma Tau Chung Road, Prince Edward Road West, Prince Edward Road East, Choi Hung Road, Hammer Hill Road flyover, Hammer Hill Road, Po Kong Village Road and Tsz Wan Shan Road.

Timetable

From Tsz Wan Shan (North)

From Quarry Bay

Frequency minutes

Daily

6.00 a.m. - 12.30 a.m.

6.00 a.m. - 12.30 a.m.

10/15

Faretable

Non air-conditioned bus services

\$6.20 per single journey (\$3.10 on leaving the Cross Harbour Tunnel)

Air-conditioned bus services

\$8.00 per single journey (\$4.50 on leaving the Cross Harbour Tunnel)

From Kowloon City (Hole Cheong Street) to Quarry Bay - \$7.50)

From North Point (Healthy Gardens-House No. 560 King's Road to Wong Tai Sin - \$7.50) Below Scale fare authorized under section 13(4)(b), Public Bus Services Ordinance.

Journey time

50 minutes

#### Air-conditioned Cross Harbour Route No. 117

Route---11.6 km

Happy Valley (Lower) to Sham Shui Po (Yen Chow Street): via Wong Nai Chung Road, Sing Woo Road, King Kwong Street, Shan Kwong Road, Wong Nai Chung Road, Morrison Hill Road, Tin Lok Lane, Hennessy Road, Yee Wo Street, Paterson Street, Gloucester Road, \*(Canal Road flyover, Canal Road East, Canal Road West, Canal Road flyover), flyover, Cross Harbour Tunnel, Hong Chong Road, Chatham Road South, Cascoigne Road, Nathan Road, Lai Chi Kok Road, Wong Chuk Street, Yu Chau Street, Yen Chow Street, Sham Shui Po Ferry and Yen Chow Street.

Sham Shui Po (Yen Chow Street) to Happy Valley (Lower): via Yen Chow Street, Cheung Sha Wan Road, Tonkin Street, Lai Chi Kok Road, Nathan Road, Gascoigne Road, Chatham Road South, Hong Chong Road, Cross Harbour Tunnel, flyover, Gloucester Road, Percival Street, Leighton Road and Wong Chung Road.

\* Journey to Sham Shui Po may be diverted via Canal Road flyover depending on traffic condition.

Timetable

From Happy Valley (Lower)

From Sham Shui Po (Yen Chow Street) Frequency minutes

Mondays to Saturdays only
(No Service on Sundays and Public Holidays)

7.15 a.m. - 7.00 p.m.

7.15 a.m. - 7.00 p.m.

15

Faretable

Air-conditioned bus services

\$7.50 per single journey (\$4.50 on leaving the Cross Harbour Tunnel)
Below scale fare authorized under 13(4)(b), Public Bus Service Ordinance

Journey time 55 minutes

#### Air Conditioned Cross Harbour Route No. 118

Route-19.8 km

Chai Wan (East) to Sham Shui Po (Yen Chow Street) Bus Terminus: via Sheung On Street, Chai Wan Road, Sun Yip Street Roundabout, Chai Wan Road, Wan Tsui Road, Chai Wan Road, Island Eastern Corridor, Victoria Park Road, Gloucester Road, Tonnochy Road flyover, Tonnochy Road, Hung Hing Road, Cross Harbour Tunnel, Hong Chong Road, Chatham Road South, Gascoigne Road, Nathan Road, Lai Chi Kok Road, Wong Chuk Street, Yu Chau Street, Yen Chow Street, Sham Shui Po Ferry Pier and Yen Chow Street, Sham Shui Po Ferry Pier and Yen Chow Street,

Sham Shui Po (Yen Chow Street Bus Terminus) to Chai Wan (East): via Yen Chow Street, Cheung Sha Wan Road, Tonkin Street, Castle Peak Road, Yen Chow Street, Cheung Sha Wan Road, Nathan Road, Gascoigne Road, Chatham Road South, Hong Chong Road, Cross Harbour Tunnel, Gloucester Road, Victoria Park Road, Gordon Road, Electric Road, Java Road, Man Hong Street, Island Eastern Corridor, Chai Wan Road, Wan Tsui Road, Chai Wan Road, Wing Tai Road, Ka Yip Street, Sheung On Street.

Timetable

From Chai Wan (East)

From Sham Shui Po
(Yen Chow Street Bus Terminus)

Mondays to Saturdays

7.00 a.m. - 10.00 p.m.

7.00 a.m. - 10.00 p.m.

Sundays and Public Holidays

8.00 a.m. - 10.00 p.m.

20

Journey time 75 minutes

# Cross Harbour Recreation Route No. 121 (All Night Service)

Route-15.9 km

Ngan Tau Kok to Central (Macau Ferry): via Jordan Valley North Road, Ngau Tau Kok Road, Kwun Tong Road, Lung Cheung Road, Hammer Hill Road, Choi Hung Road, Prince Edward Road East, Prince Edward Road West, Ma Tau Chung Road, Ma Tau Wai Road, Chatham Road North, Hong Chong Road, Cross Harbour Tunnel, Canal Road flyover, Canal Road East, Leighton Road, Morrison Hill Road, Wan Chai Road, Fleming Road, Hennessy Road, Queensway, Des Voeux Road Central, Hillier Street, Connaught Road Central and Macau Ferry Pier access road.

Central (Macau Ferry) to Ngau Tau Kok: via Macau Ferry Pier access road, Connaught Road Central, Rumsey Street, Des Voeux Road Central, Queensway, Hennessy Road, Fleming Road, Wan Chai road, Morriosn Hill Road, Leighton Road, Canal Road West, Canal Road flyover, Cross Harbour Tunnel, Hong Chong Road, flyover, Chatham Road North, Ma Tau Wai Road, Ma Tau Chung Road, Prince Edward Road West, Prince Edward Road East, Choi Hung Road, Choi Hung Estate access road, Prince Edward Road East, Kwun Tong Road, Ngau Tau Kok Road and Chun Wah Road.

Timetable

From Ngau Tau Kok From Central (Macau Ferry) Frequency minutes

12.45 a.m. - 5.00 a.m. 12.45 a.m. - 5.00 a.m 15

Faretable

\$10.50 per single journey (\$5.30 on leaving the Cross Harbour Tunnel)

Journey time

40 minutes

# Cross Harbour Recreation Route No. 122

(All Night Service)

## Route-15.7 km

Mei Foo to North Point: via Cheung Sha Wan Road, Tung Chau West Street, Castle Peak Road, Hing Wah Street, Po On Road, Tonkin Street, Castle Peak Road, Yen Chow Street, Cheung Sha Wan Road, Nathan Road, Gascoigne Road, Chatham Road South, flyover, Hong Chong Road, Cross Harbour Tunnel, Canal Road flyover, Canal Road East, Leighton Road, Morrison Hill Road, Tin Lok Lane, Hennessy Road, Yee Wo Street, Causeway Road, King's Road, Shu Kuk Street and Harbour Parade.

North Point to Mei Foo: via Kam Hong Street, King's Road, Causeway Road, Irving Street, Pennington Street, Yee Wo Street, Hennessy Road, Canal Road bus only road, Canal Road East, Canal Road West, Canal Road flyover, Cross Harbour Tunnel, Hong Chong Road, Chatham Road South, Gascoigne Road, Gascoigne Road flyover, Gascogine Road, Nathan Road, Cheung Sha Wan Road, Tonkin Street, Po On Road, Hing Wah Street, Cheung Sha Wan Road and Lai Chi Kok Road.

Timetable

From Mei Foo From North Point Frequency minutes

Daily

12.45 a.m. - 5.00 a.m. 12.45 a.m. - 5.00 a.m

15

Faretable

\$10.50 per single journey (\$5.30 on leaving the Cross Harbour Tunnel)

Journey time

40 minutes

## New Territories Cross Harbour Route No. 170 (City Bus)

Route-26.1 km

Sha Tin KCR Station to Wah Fu (Central): via Sha Tin Station Circuit, Sha Tin Rural Committee Road, Tai Po Road, Sha Tin Central Bus Terminus, Sha Tin Centre Street, Wang Pok Street, Yuen Wo Road, Sha Tin Rural Committee Road, Sha Tin Wai Road, Sha Kok Street, Tai Chung Kiu Road, Che Kung Miu Road, Hung Mui Kuk Road, Lion Rock Tunnel Road, Lion Rock Tunnel, Waterloo Road, Pui Ching Road, Fat Kwong Street, Chung Hau Street, Chung Man Street, Princess Margaret Road, Hong Chong Road, Cross Harbour Tunnel, flyover, Gloucester Road, Percival Street, Leighton Road, Morrison Hill Road, Wong Nai Chung Road, Aberdeen Tunnel, Wong Chuk Hang Road, (Ocean Park Road, Ocean Park Bus Terminus, Ocean Park Road, Wong Chuk Hang Road)\*, Aberdeen Main Road, Aberdeen Praya Road, Shek Pai Wan Road and Wah Fu Road (terminating outside Lui Ming Choi Secondary School).

Wah Fu (Central) to Sha Tin KCR Station: via Wah Fu Road, Shek Pai Wan Road, Aberdeen Praya Road, Aberdeen Main Road, Wong Chuk Hang Road, (Ocean Park Road, Ocean Park Bus Terminus, Ocean Park Road, Wong Chuk Hang Road)\*, Aberdeen Tunnel, Wong Nai Chung Road, Morrison Hill Road, Tin Lok Lane, Hennessy Road, Yee Wo Street, Paterson Street, Gloucester Road, (Canal Road flyover, Canal Road East, Canal Road West, Canal Road flyover), flyover, Cross Harbour Tunnel, Hong Chong Road, Princess Margaret Road, Pui Ching Road, Waterloo Road, Lion Rock Tunnel, Lion Rock Tunnel Road, Hung Mui Kuk Road, Che Kung Miu Road, Tai Chung Kiu Road, Sha Kok Street, Jat Min Chuen Street, Sha Kok Street, Sha Tin Wai Road, Sha Tin Rural Committee Road and Sha Tin Station Circuit.

- \* Journeys are diverted via Ocean Park Bus Terminus on Sundays and public holidays only
- \*\* Journeys to to Sha Tin may be diverted via Canal Road flyover non-stop depending on traffic condition

me		

From Sha Tin KCR Station From Wah Fu (Central) Frequency minutes

Mondays to Saturdays

6.30 a.m. - 10.25 p.m. 12/20

Sundays and Public Holidays

7.00 a.m. - 10.30 p.m. 7.00 a.m. - 10.30 p.m. 12/20

## Faretable Air-conditioned

Inward	Outward
Sha Tin KCR Station	Wah Fu
\$13.00 After Lion Rock Tunnel	\$13.00 After Aberdeen Tunnel
\$13.00 \$12.00 After Cross Harbour Tunnel	\$13.00 \$12.00 After Cross Harbour Tunnel
\$13.00 \$12.00 \$7.00 After Aberdeen	\$13.00 \$12.00 \$8.00 After Suffolk
Tunnel	Road
\$13.00 \$12.00 \$7.00 \$4.50 Wah Fu	\$13.00 \$12.00 \$8.00 \$5.00 Sha Tin KCR
	Station

Journey time 75 minutes

## Air-conditioned Cross Harbour Route No. 171 (City Bus)

#### Route-19.2 km

South Horizons to Cheung Sha Wan: via South Horizons Drive, Ap Lei Chau Bridge Road, Ap Lei Chau Drive, Lei Tung Estate Road, Ap Lei Chau Drive, Ap Lei Chau Bridge Road, Wong Chuk Hang Road, Aberdeen Tunnel, Wong Nai Chung Road, Morrison Hill Road, Leighton Road, Canal Road West, Canal Road flyover, Cross Harbour Tunnel, Hong Chong Road, Chatham Road South, Gascoigne Road, flyover, Gascoigne Road, Nathan Road, Cheung Sha Wan Road, Kom Tsun Street and Cheung Shun Street.

Cheung Sha Wan to South Horizons: via Cheung Shun Street, Tai Nan West Street, Cheung Sha Wan Road, Nathan Road, Gascoigne Road, Chatham Road South, flyover, Hong Chong Road, Cross Harbour Tunnel, flyover, Gloucester Road, Canal Road flyover, Canal Road East, Leighton Road, Morrison Hill Road, Wong Nai Chung Road, Aberdeen Tunnel, Wong Chuk Hang Road, Ap Lei Chau Bridge Road, Ap Lei Chau Drive, Lei Tung Estate Road, Ap Lei Chau Drive, Ap Lei Chau Bridge Road and South Horizons Drive.

From South Horizons	From Cheung Sha Wan	Frequency minutes
	Mondays to Saturdays only	
6.30 a.m 11.40 p.m.	6.30 a.m 11.40 p.m.	12/20
	Sundays and Public Holldays	
8.00 a.m 11.00 p.m.	8.00 a.m 11.00 p.m.	12/20

#### Faretable

Outward	Inward
South Horizons	Cheung Sha Wan Plaza
\$9.00 After Aberdeen Tunnel	*
\$9.00 \$7.50 After Cross Harbour Tunnel	\$9.00 After Cross Harbour Tunnel
\$9.00 \$7.50 \$4.50 Cheung Sha	\$9.00 \$5.00 After Aberdeen Tunnel
Wan Plaza	\$5.00 \$5.00 \$4.00 South Horizons

Journey time
70 minutes

#### New Territories Cross Harbour Route No. 182

Route-21.2 km

City One Sha Tin to Central (Macau Ferry): via Ngan Shing Street, Siu Lek Yuen Road, Tai Chung Kiu Road, Sha Tia Wai Road, Sha Kok Street, Tai Cheung Kiu Road, Che Kung Miu Road, Hung Mui Kuk Road, Lion Rock Tunnel Road, Lion Rock Tunnel, Waterloo Road, Princess Margaret Road, Hong Chong Road, Cross Harbour Tunnel, Gloucester Road, inner-Gloucester Road, Fenwick Street, Hennessy Road, Queensway, Des Voeux Road Central, Hillier Street, Connaught Road Central and Macau Ferry Pier access road.

Central (Macau Ferry) to City One Sha Tin: via Macau Ferry Pier access road, Connaught Road Central, Rumsey Street, Des Voeux Road Central, Queensway, Hennessy Road, Fleming Road, Wan Chai Road, Morrison Hill Road, Leighton Road, Canal Road West, Canal Road flyover, Cross Harbour Tunnel, Hong Chong Road, Princess Margaret Road, Argyle Street, Waterloo Road, Lion Rock Tunnel, Lion Rock Tunnel Road, Hung Mui Kuk Road, Che Kung Miu Road, Tai Chung Kiu Road, Sha Kok Street, Sha Tin Wai Road, Tai Chung Kiu Road, Siu Lek Yuen Road, Ngan Shing Street, Chap Wai Kon Street and Ngan Shing Street.

Timetable

From City One Sha Tin

From Central (Macau Ferry)

Frequency minutes

Mondays to Saturdays only

6.40 a.m. - 7.36 p.m.

6.40 a.m. - 7.36 p.m.

11/20

Faretable

Air-conditioned bus services

Inward

City One Sha Tin

\$13.00 \$8.00 Cross Harbour Tunnel Toll Plaza \$13.00 \$8.00 \$7.50 After Cross

\$13.00 After Lion Rock Tunnel

\$13.00 \$8.00 \$7.50 After Cross

Harbour Tunnel
\$13.00 \$8.00 \$7.50 \$4.50 Central

(Macau Ferry)

Journey time 65 minutes

Outward

Central (Macau Ferry) \$13.00 After Cross Harbour Tunnel \$13.00 \$8.00 After Suffolk Road

\$13.00 \$8.00 After Suffolk Road \$13.00 \$8.00 \$5.00 City One Sha Tin

#### Cross Harbour Air-conditioned Urban Route No. 300

Route-11.0 km (Peak Hours: 10.2 km)

Prince Edward MTR Station to Sheung Wan: via Tung Choi Street, Piaying Field Road, Nathan Road, Gascoigne Road, Chatham Road South, flyover, Hong Chong Road, Cross Harbour Tunnel, Gloucester Road, Tonnochy Road flyover, Harbour Road, Fleming Road, Hennessy Road, Queensway and Des Voeux Road Central.

\*Routeing of departures during peak hours between 7.30 a.m. and 8.59 a.m.: via Prince Edward Road West, Nathan Road, Gascoigne Road, Chatham Road South, flyover, Hong Chong Road, Cross Harbour Tunnel, Gloucester Road, Harcourt Road, Cotton Tree Drive, flyover, Queensway and Des Voeux Road Central.

2 Special departures at 8.00 a.m. and 8.15 a.m. will operate from Lai Chi Kok Road (Concourse Hotel), Nathan Road, Gascoigne Road, Chatham Road South, flyover, Hong Chong Road, Cross Harbour Tunnel, Gloucester Road, Harcourt Road, Cotton Tree Drive, Queensway and Des Voeux Road Central.

\*Routeing of departures during 9.00 a.m. to 9.49 a.m.: via Prince Edward Road West, Nathan Road, Gascoigne Road, Chatham Road South, flyover, Hong Chong Road, Gross Harbour Tunnel, Gloucester Road, Tonnochy Road flyover, Harbour Road, Fleming Road, Hennessy Road, Queensway and Des Voeux Road Central.

(No short working on this route should be operated form CHT toll plaza bus stop to Sheung Wan before 9.15 a.m.)

Sheung Wan to Prince Edward MTR Station: via Hillier Street, Connaught Road Central, Rumsey Street, Des Voeux Road Central, Queensway, Hennessy Road, Fleming Road, Wan Chai Road, Morrison Hill Road, Leighton Road, Canal Road West, Canal Road flyover, Cross Harbour Tunnel, Hong Chong Road flyover, Chatham Road South, Gascogine Road, Gascoigne Road flyover, Gascogine Road, Nathan Road, Mong Kok Road, Sai Yee Street, Prince Edward Road West and Tung Choi Street.

Timetable

From Prince Edward MTR Station

From Sheung Wan

Frequency minutes

Mondays to Saturdays
(No Service on Sundays and Public Holidays)

7.30 a.m. - 7.10 p.m.

9.00 a.m. ~ 8.00 p.m.

3/8

Faretable

\$7.50 per single journey (\$4.50 on leaving the Cross Harbour Tunnel)
Below Scale fare authorized under section 13(4)(b), Public Bus Services Ordinance

Journey time

48 minutes (Peak hours: 35 minutes)

## Cross Harbour Air-conditioned Urban Route No. 301

#### Route-5.4 km

Hung Hom (Cross Harbour Tunnel Toll Plaza) to Sheung Wan: via Hong Chong Road, Cross Harbour Tunnel, Gloucester Road, Harcourt Road, Cotton Tree Drive, Flyover, Queensway and Des Voeux Road Central.

Timetable

From Hung Hom (Cross Harbour Tunnel Toll Plaza)	Frequency minutes
Mondays to Fridays	
8.00 a.m 9.13 a.m.	2/3
Saturdays	
8.00 a.m 9.13 a.m.	3/6

(No Service on Sundays and Public Holidays)

Faretable

\$7.00 per single journey (\$4.50 on leaving Cross Harbour Tunnel)
Below Scale fare authorized under section 13(4)(b), Public Bus Services Ordinance

Journey time

18 minutes

## Cross Harbour Air-conditioned Urban Route No. 302

#### Route-21.9 km

Tse Wan Shan (North) to Sheung Wan: via Tsz Wan Shan Road, Po Kong Village Road, Fung Tak Road, Hammer Hill Road, Hammer Hill Road flyover, Choi Hung roundabout, Choi Hung access road, Prince Edward Road East, Kwun Tong Road, Wai Yip Street, Kai Cheung Road, Kai Fuk Road, Kwun Tong Bypass, Lei Yuen Mun Road, Eastern Harbour Crossing, Island Eastern Corridor, Victoria Park Road, Gloucester Road, Harcourt Road, Cotton Tree Drive, flyover, Queensway and Des Voeux Road Central.

#### Timetable

From Tse Wan Shan (North)
Frequency
minutes

Mondays to Saturdays

10

(No Service on Sundays and Public Holidays)

#### Faretable

\$8.50 per single journey
(\$4.50 on leaving Eastern Harbour Crossing)
Below Scale fare authorized under section 13(4)(b), Public Bus Services Ordinance

7.40 a.m. - 8.20 a.m.

Journey time
40 minutes

#### Air-conditioned Cross Harbour Route No. 303

## Route--28.9 km

Yiu On to Sheung Wan: via Yiu On Estate access road, Hang Hong Street, Ma On Shan Road, slip road, Sai Sha Road, Hang Tak Street, A Kung Kok Street, Shek Mun Interchange, (Tate's Cairn Highway)\*, Tate's Cairn Tunnel, Kwun Tong Bypass, Lei Yue Mun Road, Eastern Harbour Crossing, Island Eastern Corridor, Victoria Park Road, Gloucester Road, Harcourt Road, Cotton Tree Drive, Queensway and Des Voeux Road Central.

\*Journeys may be diverted via Tate's Cairn Highway, Siu Lek Yuen Road and Tate's Cairn Highway depending on traffic condition.

#### Timetable

### From Yiu On

Mondays to Saturdays
(No Service on Sundays and Public Holidays)

7.40 a.m. 7.50 a.m. 8.00 a.m. 8.10 a.m.

## Faretable

Yiu On \$15.50 Tate's Cairn Tunnel Toll Plaza \$15.50 \$13.00 EHC Toll Plaza \$15.50 \$13.00 \$8.00 After EHC \$15.50 \$13.00 \$8.00 \$4.50 Sheung Wan

# Journey time

#### Air-conditioned Cross Harbour Route No. 305

## Route-18.4 km

Mei Lam to Sheung Wan: via Mei Lam Estate access road, Mei Tin Road, Che Kung Miu Road, Lion Rock Tunnel, Hin Keng Street, Fu Kin Street, Tin Sam Street, Hung Mui Kuk Road, Lion Rock Tunnel Road, Waterloo Road, Princess Margaret Road, Hong Chong Road, Cross Harbour Tunnel, Gloucester Road, Harcourt Road, Cotton Tree Drive, Queensway and Des Voeux Road Central.

Timetable

#### From Mei Lam

Mondays to Saturdays
(No Service on Sundays and Public Holidays)

7.40 a.m. 7.50 a.m.

## Faretable

Mei Lam \$13.00 After Lion Rock Tunnel \$13.00 \$8.00 After Cross Harbour Tunnel \$13.00 \$8.00 \$4.50 Sheung Wan

Below Scale fare authorized under section 13(4)(b), Public Bus Services Ordinance

Journey time 60 minutes

#### Air-conditioned Cross Harbour Urban Route No. 307

#### Route-36.3 km

Tai Po Central to Sheung Wan: via On Chee Road, On Cheung Road, Po Heung Bridge, Po Heung Street, Kwong Fuk Road, Tai Po Road Yuen Chau Tsai, Tolo Highway, \*(Tate's Cairn Highway), Tate's Cairn Tunnel, Kwun Tong Bypass, Lei Yue Mun Road, Eastern Harbour Crossing, Island Eastern Corridor, Victoria Park Road, Gloucester Road, Harcourt Road, Cotton Tree Drive, Queensway and Des Voeux Road Central.

\*Journeys may be diverted via Tate's Cairn Highway, Siu Lek Yuen Road and Tate's Cairn Highway depending on traffic condition.

Timetable

#### From Tai Po Central

Mondays to Saturdays
(No Service on Sundays and Public Holidays)

7.20 a.m. 7.25 a.m. 7.30 a.m. 7.35 a.m. 7.40 a.m. 7.45 a.m.

7.50 a.m.

7.55 a.m. 8.00 a.m.

<sup>\*</sup>A special trip is operated from Wan Tau Tong Bus Terminus via Fu Heng Estate to Sheung Wan at 7.30 a.m.

Faretable.

Tai Po Central

\$17.50 Tate's Cairn Tunnel Toll Plaza

\$17.50 \$13.00 EHC Toll Plaza

\$17.50 \$13.00 \$8.00 After EHC

\$17.50 \$13.00 \$8.00 \$4.50 Sheung Wan

Below Scale fare authorized under section 13(4)(b), Public Bus Services Ordinance

Journey time

60 minutes

## Air-conditional Cross Harbour Route No. 334

Route-20.3 km

Bayview Garden to Sheung Wan: via Castle Peak Road, Tai Chung Road, Tsuen Wan Road. Kwai Chung Road, Lai Chi Kok Road, Western Kowloon Corridor, Prince Edward Road West, Lai Chi Kok Road, Nathan Road, Gascoigne Road, Chatham Road South, Hong Chong Road, Cross Harbour Tunnel, Gloucester Road, Harcourt Road, Cotton Tree Drive, Queensway and Des Voeux Road Central.

Timetable

Departure

Time

Mondays to Saturdays Only (No Servive on Sundays and Public Holidays)

From Bayview Garden

7.35 a.m.

7.50 a.m.

Faretable

\$13.00 per single journey

(Direction: to Sheung Wan after Cross

Harbour Tunnel — \$4.50)

Below scale fare authorized under section 13(4)(b), Public Bus Services Ordinance

Journey time

65 minutes

#### Air-conditioned Cross Harbour Route No. 336

Route-19.2 km (Inward) 18.6 km (Outward)

Lei Muk Shuk to Sheung Wan: via Lei Muk Shue Road, Wo Yi Hop Road, Castle Peak Road, Butterfly Valley Road, Lai Chi Kok Road, West Kowloon Corridor, Prince Edward Road West, Lai Chi Kok Road, Nathan Road, Gascogine Road, Chatham Road South, Hong Chong Road, Cross Harbour Tunnel, Gloucester Road, Harcourt Road, Cotton Tree Drive, Queensway and Des Voeux Road Central.

Admiralty (East) to Lei Muk Shue: via Drake Street, Tamar Street, Oueensway, Hennessy Road, Fleming Road, Wan Chai Road, Morrison Hill Road, Canal Road West, Canal Road flyover, Cross Harbour Tunnel, Hong Chong Road, Chatham Road, Gascoigne Road, flyover, Ferry Street, Tong Mi Road, Lai Chi Kok Road, Wong Chuk Street, Cheung Sha Wan Road, Lai Chi Kok Bridge, Kwai Chung Road, Cheung Wing Road Gyratory, Cheung Wing Road, Wo Yi Hop Road and Ngong Hom Road.

#### Timetable

# Mondays to Saturdays (No Service on Sundays and Public Holidays)

From Admiralty (East)	From Lei Muk Shue
6.50 a.m. (by CMB)	7.30 a.m. (by KMB)
7.05 a.m. (by CMB)	7.40 a.m. (by CMB)
<del>-</del>	7.48 a.m. (by KMB)
_	7.56 a.m. (by CMB)
_	8.05 a.m. (by KMB)

#### Faretable

\$13.00 per single journey

(Direction: to Lei Muk Shue - \$11.00)

(Direction: to Lei Muk Shue after Cross Harbour Tunnel - \$5.50) (Direction: to Sheung Wan after Cross Harbour Tunnel - \$4.50)

Below Scale fare authorized under section 13(4)(b), Public Bus Services Ordinance

Journey time
60 minutes

#### Air-conditioned Cross Harbour Route No. 337

#### Route-21.7 km

Central (Macau Ferry) to Kwai Shing (East): via Macau Ferry Pier access road, Connaught Road Central, Rumsey Street, Des Voeux Road Central, Queensway, Hennessy Road, Fleming Road, Wan Chai Road, Morrison Hill Road, Canal Road West, Canal Road flyover, Cross Harbour Tunnel, Hong Chong Road, Chatham Road, Gascoigne Road, flyover, Ferry Street, Tong Mi Road, Lai Chi Kok Road, Lai Chi Kok Bridge, Kwai Chung Road, Kwai Foo Road, Hing Fong Road, Tai Wo Hau Road, Kwai Shing Circuit, Tai Wo Hau Road, Kwai Shing Circuit and Kwai Luen Road.

Kwai Shing (East) to Sheung Wan: via Kwai Luen Road, Kwai Shing Circuit, Tai Wo Hau Road, Hing Fong Road, Tsuen Wan Road, Kwai Chung Road, Lai Chi Kok Road, West Kowloon Corridor, Prince Edward Road West, Nathan Road, Gascoigne Road, Chatham Road South, Hong Chong Road, Cross Harbour Tunnel, Gloucester Road, Harcourt Road, Cotton Tree Drive, Oueensway and Des Voeus Road Central.

#### Timetable

From Central (Macau Ferry)

From Kwai Ching (East)

Mondays to Saturdays only
(No Service on Sundays and Public Holidays)

#### Faretable

\$13.00 per single journey

(Direction: to Kwai Shing (East) - \$11.00)

(Direction: to Kwai Shing (East) - after Cross Harbour Tunnel - \$5.50) (Direction: Central (Macau Ferry) - after Cross Harbour Tunnel - \$4.50)

Below Scale fare authorized under section 13(4)(b), Public Bus Services Ordinance

#### Journey time

## Air-conditioned Cross Harbour Route No. 348

Route-21.9 km

Central (Macau Ferry) to Cheung On Estate: via Macau Ferry access road, Connaught Road Central, Rumsey Street, Des Voeux Road Central, Queensway, Hennessy Road, Fleming Road, Wan Chai Road, Morrison Hill Road, Canal Road West, Canal Road flyover, Cross Harbour Tunnel, Hong Chong Road, Chatham Road, Gascoigne Road, flyover, Ferry Street, Tong Mi Road, Lai Chi Kok Road, Lai Chi Kok Bridge, Kwai Chung Road, Tsuen Wan Road, Kwai Tsing Road, Tsing Yi Bridge, Tsing Yi Heung Sze Wui Road, Fung Shue Wo Road, Tam Kon Shan Roundabout and Tsing King Road.

Cheung On Estate to Sheung Wan: via Tam Kon Shan Road, Tam Kon Shan Roundabout, Fung Shue Wo Road, Tsing Yi Road West, Ching Hong Road, Tsing Yi Road, Tsing Yi Bridge, Kwai Tsing Road, Tsuen Wan Road, Kwai Chung Road, Lai Chi Kok Road, West Kowloon Corridor, Prince Edward Road West, Nathan Road, Gascogine Road, Chatham Road, Hong Chong Road, Cross Harbour Tunnel, Gloucester Road, Harcourt Road, Cotton Tree Drive, Queensway and Des Voeux Road Central.

Timetable

From Central

From Cheung On Estate

Mondays to Saturdays only
(No Service on Sundays and Public Holidays)

6.40 a.m. (by CMB)

7.35 a.m. (by KMB) 7.45 a.m. (by CMB)

Faretable

\$13.00 per single journey

(Direction: to Cheung On Estate - \$11.00)

(Direction: to Cheung On Estate - after Cross Harbour Tunnel - \$8.50)

(Direction: to Central – after Cross Harbour Tunnel - \$4.50)

\*Below Scale fare authorized under section 13(4)(b), Public Bus Services Ordinance.

Journey time 60 minutes

#### Air-conditional Cross Harbour Route No. 368

Route-60.8 km

Yuen Long (West) to Sheung Wan: via Kik Yeung Road, Castle Peak Road, Long Yat Road, Castle Peak Road, Pok Oi Interchange, Castle Peak Road, San Tin Highway, Fanling Highway, Tolo Highway, Tate's Cairn Highway\*, Tate's Cairn Tunnel, Kwun Tong Bypass, Lei Yue Mun Road, Bastern Harbour Crossing, Island Eastern Corridor, Victoria Park Road, Gloucester Road, Harcourt Road, Cotton Tree Drive, Queensway and Des Voeux Road Central.

\*Journeys may be diverted via Tate's Cairn Highway, Siu Lek Yuen Road and Tate's Cairn Highway depending on traffic condition.

Timetable

Mondays to Saturdays Only (No Servive on Sundays and Public Holidays)

From Yuen Long (West)

7.00 a.m. 7.15 a.m. Faretable

Yuen Long (West) \$20.00 Tate's Cairn Tunnel Toll Plaza \$20.00 \$13.00 EHC Toll Plaza \$20.00 \$13.00 \$8.00 After EHC \$20.00 \$13.00 \$8.00 \$4.50 Sheung Wan

Below scale fare authorized under section 13(4)(b), Public Bus Services Ordinance

Journey time

150 minutes

#### Air-conditional Cross Harbour Route No. 369

Route-65.1 km

Tin Shui Estate to Sheung Wan: via Tin Shui Road, Tin Wu Road, Tin Yiu Road, Tin Fuk Road, Long Tin Road, Shui Pin Wai Interchange, Wang Tat Road, Long Yip Street, Long Yat Road, Castle Peak Road, Pok Oi Interchange, Castle Peak Road, San Tin Highway, Fanling Highway, Tolo Highway, Tate's Cairn Highway, \* Tate's Cairn Tunnel, Kwun Tong Bypass, Lei Yue Mun Road, Eastern Harbour Corssong, Island Eastern Corridor, Victoria Park Road, Gloucester Road, Harcourt Road, Cotton Tree Drive, Queensway and Des Voeux Road Central.

\*Journeys may be diverted via Tate's Cairn Highway, Siu Lek Yuen Road and Tate's Cairn Highway depending on traffic condition.

Timetable

Mondays to Saturdays Only (No Servive on Sundays and Public Holidays) From Tin Shui Estate

7.00 a.m.

Faretable

Tin Shui Estate \$20.00 Tate's Cairn Tunnel Toll Plaza \$20.00 \$13.00 EHC Toll Plaza \$20.00 \$13.00 \$8.00 After EHC \$20.00 \$13.00 \$8.00 \$4.50 Sheung Wan

Below scale fare authorized under section 13(4)(b), Public Bus Services Ordinance

Journey time 160 minutes

#### Air-conditional Cross Harbour Route No. 373

Route-48.6 km

Sheung Shui to Sheung Wan: via San Wan Road, Lung Sum Avenue, Jockey Club Road, Sha Tau Kok Road, Luen On Street, Luen Wo Hui Bus Terminus, Wo Mun Street, Luen On Street, Sha Tau Kok Road, San Wan Road, Jockey Club Road, Pak Wo Road, slip road, Wo Hing Road, Tai Wo Service Road West, Lam Kam Interchange, Tolo Highways, (Tate's Cairn Highway)\*, Tate's Cairn Tunnel, Kwun Tong Bypass, Lei Yue Mun Road, Eastern Harbour Crossing, Island Eastern Corridor, Victoria Park Road, Gloucester Road, Harcourt Road, Cotton Tree Drive, Queensway and Des Voeux Road Central.

<sup>\*</sup>Journeys may be diverted via Tate's Cairn Highway, Siu Lek Yuen Road and Tate's Cairn Highway depending on traffic condition.

Timetable

## From Sheung Shui

Mondays to Saturdays Only (No Servive on Sundays and Public Holidays)

7.10 a.m.

Faretable

Tin Sheung Shui

\$19.00 Tate's Cairn Tunnel Toll Plaza

\$19.00 \$13.00 Eastern Harbour Crossing Toll Plaza

\$19.00 \$13.00 \$8.00 After Eastern Harbour Crossing

\$19.00 \$13.00 \$8.00 \$4.50 Sheung Wan

Journey time

100 minutes

## Cross Harbour Urban Route No. 601

Route-21.9 km

Sau Mau Ping (Central) to Admiralty MTR Station (East): via Sau Ming Road, Hiu Kwong Street, Hip Wo Street, Kwun Tong Road, Lei Yue Mun Road, Eastern Harbour Crossing, Island Eastern Corridor, Man Hong Street, King's Road, Causeway Road, Irving Street, Pennington Street, Yee Wo Street, Hennessy Road, Luard Road, Gloucester Road, Harcourt Road and Rodney Street.

Admiralty MTR Station (East) to Sau Mau Ping (Central): via Drake Street, Tamar Street, Queensway, Hennessy Road, Yee Woo Street, Causeway Road, King's Road, Man Hong Street, Island Eastern Corridor, Eastern Harbour Crossing, Lei Yue Mun Road, Kwun Tong Road, Hip Wo Street, Hiu Kwong Street and Sau Ming Road.

Tîmetable

From Sau Mau Ping

From Admiralty

Frequency minutes

6.20 a.m. - 7.32 p.m.

6.30 a.m. - 7.32 p.m.

10/20

Faretable

Non air-conditioned hus services

\$6.20 per single journey (\$3.10 on leaving Eastern Harbour Tunnel)

Air-conditioned bus services

\$8.00 per single journey (\$4.50 on leaving Eastern Harbour Tunnel)
(From Hennessy Road near Fenrick Street to Sau Mau Ping (Central) - \$7.50)

Journey time

55 minutes

#### Cross Harbour Urban Route No. 603

Route--15.6 km

Lam Tin (North) to Central: via Tak Tin Street, Lin Tak Road, Pik Wan Road, Ko Chiu Road, Ko Long Road, Lei Yue Mun Road, Eastern Harbour Crossing, Island Eastern Corridor, Victoria Park Road, Gloucester Road, Harcourt Road, and Connaught Road Central.

Central to Lam Tin (North): via Connaught Road Central, Rumsey Street, Des Voeux Road Central, Queensway, Hennessy Road, Fleming Road, Wanchai Road, Morrison Hill Road, Leighton Road, Canal Road West, Canal Road Flyover, Gloucester Road, Victoria Park Road, Island Eastern Corridor, Eastern Harbour Crossing, Lei Yue Mun Road, Ko Chiu Road, Pik Wan Road, Lin Tak Road, Tak Tin Street and On Tin Street,

Timetable

From Central From Lam Tin (North) Frequency minutes

> Mondays to Saturdays Only (No Service on Sundays and Public Holidays)

7.00 a.m. - 9.05 a.m.8.05 a.m. - 9.45 a.m. 7/204.35 p.m. - 7.05 p.m. 4.30 p.m. - 8.00 p.m.12/15

Faretable

\$8.50 per single journey (\$4.50 on leaving the Eastern Harbour Crossing)

Jounrey time 55 minutes

## Cross Harbour Urban Route No. 606

#### Route-19.3 km

Choi Wan to Siu Sai Wan Estate: via Fung Shing Street, Clear Water Bay Road, Kwun Tong Road, Wai Yip Street, Kai Cheung Road, Wang Chiu Road, Sheung Yuet Road, Sheung Yee Road, flyover, Ngau Tau Kok Road, Elegance Road, Kwun Tong Road, Lei Yue Mun Road, Eastern Harbour Crossing, Island Eastern Corridor, Tai On Street, Shau Kei Wan Road, King's Road, Kornhill Road, King's Road, Greig Road, Yau Man Street, King's Road, Shau Kei Wan Road, Chai Wan Road, Wan Tsui Road, Chai Wan Road and Siu Sai Wan Road.

Siu Sai Wan Estate to Choi Wan: via Siu Sai Wan Road, Chai Wan Road, Wan Tsui Road, Chai Wan Road, Shau Kei Wan Road, King's Road, Kornhill Road, King's Road, Greig Road, Yau Man Street, King's Road, Shau Kei Wan Road, Tai Hong Street, Island Eastern Corridor, Eastern Harbour Crossing, Lei Yue Mun Road, Kwun Tong Road, Hip Wo Street, Tung Yan Street, Yue Man Square, Hong Ning Road, Ngau Tau Kok Road, flyover, Sheung Yee Road, Sheung Yuet Road, Wang Chiu Road, Kai Cheung Road, Wai Yip Street, Kwun Tong Road, Clear Water Bay Road, New Clear Water Bay Road and Fung Shing Street.

Timetable

From Choi Wan From Chai Wan East Frequency minutes 12/20

6.30 a.m. - 7.22 p.m.6.30 a.m. - 7.22 p.m.

Faretable

Non air-conditioned bus services

\$6.20 per single journey (\$3.10 on leaving Eastern Harbour Crossing)

Air-conditioned bus services

\$8.00 per single journey (\$4.50 on leaving Eastern Harbour Crossing)

Journey time

## Cross Harbour Urban Route No. 619

Route-18.6 km

Shun Lee to Central (Macau Ferry): via Lee On Road, San Lee Street, Shun Ching Street, Shun King Street, Lee On Road, Shun On Road, Shun Tin Bus Terminus, Shun On Road, Sau Mau Ping Road, Hip Wo Street, Hong Ning Road, Chun Wah Road, Ngau Tau Kok Road, Elegance Road, Kwun Tong Road, Lei Yue Mn Road, Eastern Harbour Crossing, Island Eastern Corridor, Man Hong Street, King's Road, Tsing Fung Street, Victoria Park Road, Gloucester Road, Harcourt Road, Connaught Road Central and Macau Ferry Pier access Road.

Central (Macau Ferry) to Shun Lee: via Macau Ferry Pier access road, Connaught Road Central, Rumsey Street, Des Voeux Road Central, Queensway, Hennessy Road, Fleming Road, Wan Chai Road, Morrison Hill Road, Leighton Road, Canal Road West, Victoria Park Road, Wing Hing Street, King's Road, Man Hong Street, Island Eastern Corridor, Eastern Harbour Crossing, Lei Yue Mun Road, Kwun Tong Road, Hip Wo Street, Tung Yan Street, Yue Man Square, Hong Ning Road, Ngau Tau Kok Road, Chun Wah Road, Hong Ning Road, Hip Wo Street, Sau Mau Ping Road, Shun On Road and Lee On Road.

Timetable

From Shun Lee

From Central

Frequency minutes

Mondays to Saturdays only (No Service on Sundays and Public Holidays)

6.43 a.m. - 7.43 p.m.

6.43 a.m. - 7.43 p.m.

10/18

Faretable

Non air-conditioned bus services

\$6,20 per single journey (\$3.10 on leaving the Eastern Harbour Crossing)

Air-conditioned bus services

\$8.00 per single journey (\$4.50 on leaving the Eastern Harbour Crossing) (From Hennessy Road to Shun Lee - \$7.50)

Journey time

65 minutes

## Cross Harbour Express Route No. 641

Route-18.0 km

Kai Yip to Central (Macau Ferry): via Wang Chiu Road, Wang Kwong Road, Sheung Yuet Road, Sheung Yee Road, Ngau Tau Kok Road, Elegance Road, Kwun Tong Road, Lei Yue Mun Road, Eastern Harbour Crossing, Island Eastern Corridor, Victoria Park Road, Gloucester Road, Harcourt Road, Cotton Tree Drive slip road, Cotton Tree Drive, flyover, Queensway, Des Voeux Road Central, Hillier Street, Connaught Road Central and Macau Ferry Pier access road.

Central (Macau Ferry) to Kai Yip: via Macau Ferry Pier access road, Connaught Road Central, Rumsey Street, Des Voeux Road Central, Queensway, Hennessy Road, Fleming Road, Convention Avenue, Hung Hing Road, flyover, Gloucester Road, Victoria Park Road, Island Eastern Corridor, Eastern Harbour Crossing, Lei Yue Mun Road, Hip Wo Street, Tung Yan Street, Yue Man Square, Hong Ning Road, Ngau Tau Kok Road, Sheung Yee Road, Sheung Yuet Road, Wang Kwong Road and Wang Chiu Road.

Timetable From Kai Yip

From Central (Macau Ferry)

Frequency minutes

Mondays to Saturdays only
(No Service on Sundays and Public Holidays)

(No Service on Sundays and Public Holiday

7.00 a.m. - 8.22 a.m.

7.00 a.m. - 8.22 a.m.

7/8

4,45 p.m. - 8,10 p.m.

4.45 p.m. - 8.10 p.m.

10/13

#### Faretable

Non air-conditioned bus services

\$7.00 per single journey

(Direction: to Central - after Eastern Harbour Crossing - \$3.10) (Direction: to Kai Yip - after Eastern Harbour Crossing - \$3.10)

Air-conditioned bus services

\$8.50 per single journey

(Direction: to Central - after Eastern Harbour Crossing - \$4.50) (Direction: to Kai Yip - after Eastern Harbour Crossing - \$4.50)

Journey time

a.m. 45 minutes p.m. 50 minutes

## New Territories Cross Harbour Route No. 680

#### Route-32.3 km

Lee On to Central (Macau Ferry Pier): via Lee On Estate access road, Kam Ying Road, Ma On Shan Road, Sai Sha Road, Hang Hong Street, Ma On Shan Road, slip road, Sai Sha Road, Hang Tak Street, A Kung Kok Street, Shek Mun Interchange, Tai Chung Kiu Road, Siu Lek Yuen Road, Tate's Cairn Tunnel, Kwun Tong Bypass, Lei Yue Mun Road, Eastern Harbour Crossing, Island Eastern Corridor, Man Hong Street, King's Road, Causeway Road, Irving Street, Pennington Street, Yee Wo Street, Hennessy Road, Queensway, Des Voeux Road Central, Hiller Street, Connaught Road Central and Macau Ferry Pier access road.

Central (Macau Ferry Pier) to Lee On: via Macau Ferry Pier access road, Connaught Road Central, Rumsey Street, Des Voeux Road Central, Queensway, Hennessy Road, Yee Wo Street, Causeway Road, King's Road, Man Hong Street, Island Eastern Corridor, Eastern Harbour Crossing, Lei Yue Mun Road, Kwun Tong Bypass, Tate's Cairn Tunnel, Sha Tin Wai Road, Shu Lek Yuen Road, Tai Chung Kiu Road, Shek Mun Interchange, A Kung Kok Street, Hang Shun Street, slip road, Ma On Shan Road, Hang Hong Street, Sai Sha Road, Ma On Shan Road, Kam Ying Road and Lee On Estate access road.

7	imetabl	ı

 From Lee On
 From Central (Macau Ferry Pier)
 Frequency minutes

 Mondays to Saturdays only
 6.15 a.m. - 10.35 p.m.
 6.30 a.m. - 10.35 p.m.
 13/20

 Sundays and Public Holidays
 6.50 a.m. - 10.35 p.m.
 16/20

- \* Special trips are operated from Ma On Shan Town Centre Bus Terminus to Central (Macau Ferry Pier) via Shek Mun Interchange and Tate's Cairn Highway direct to omit Tai Chung Kiu Road and Siu Lek Yuen Road, at 7.20 a.m., 7.30 a.m. and 7.40 a.m. on weekdays except nublic holidays.
- \*\* Special trips are operated from Chevalier Garden Bus Terminus to Central (Macau Ferry Pier) via Shek Mun Interchange and Tate's Cairn Highway direct to omit Tai Chung Kiu Road and Siu Lek Yuen Road, at 7.20 a.m., and 7.35 a.m. on weekdays except public holidays.

Air-conditioned buses should not be despatched consecutively during the operation period from 6.50 a.m. to 7.55 p.m.

#### Faretable

Lee On

Non air-conditioned bus services

\$11.00 Eastern Harbour Crossing Toll Plaza \$11.00 \$6.20 After Eastern Harbour Crossing

\$11.00 \$6.20 \$3.10 Central (Macau Ferry Pier)

## Air-conditioned bus services

#### Inward

Lee On \$15,50 City One Shatin \$15.50 \$13.00 Eastern Harbour Crossing Toll Plaza \$15.50 \$13.00 \$8.00 After Eastern Harbour Crossing \$15.50 \$13.00 \$8.00 \$4.50 Central (Macau Ferry Pier)

#### Outward

Central (Macau Ferry Pier) \$11.00 After Eastern Harbour Crossing \$11.00 \$6.20 After Tate's Cairn Tunnel \$11.00 \$6.20 \$3.50 Lee On

## Outward

Central (Macau Ferry Pier) \$15.50 After Eastern Harbour Crossing \$15.50 \$8.00 After Tate's Caim Tunnel \$15.50 \$8.00 \$4.50 Lee On

Below Scale fare authorized under section 13(4)(b), Public Bus Services Ordinance

Journey time

70 minutes

## New Territories Cross Harbour Route No. 690

## Route-21.5 km

Hong Shing to Central (Macu Ferry): via Lam Shing Road, Po Lam Road North, Road L2, Yan King Road, Po Fung Road, Po Hong Road, Tseung Kwan O Tunnel Road, Tseung Kwan O Tunnel, Tseung Kwan O Tunnel Road, Tseung Kwan Road, Kai Tin Road, Lei Yue Mun Road, Eastern Harbour Crossing, Island Eastern Corridor, Man Hong Street, King's Road, Causeway Road, Irving Street, Pennington Street, Yee Wo Street, Hennessy Road, Queensway, Des Voeux Road Central, Hillier Street, Connaught Road Central and Macau Ferry Pier access road.

Central (Macau Ferry) to Hong Sing Garden: via Macau Ferry Pier access road, Connaught Road Central, Rumsey Street, Des Voeux Road Central, Queensway, Hennessy Road, Yee Wo Street, Causeway Road, King's Road, Man Hong Street, Island Eastern Corridor, Eastern Harbour Crossing, Lei Yue Mun Road, Tseung Kwan O Road, Tseung Kwan O Tunnel Road, Tseung Kwan O Tunnel, Tseung Kwan O Tunnel Road, Po Shun Road, Po Lam Road North and Lam Shing Road.

Timetable From Hong Sing Garden	From Central (Macau Ferry)	Frequency minutes
	Mondays to Saturdays only	
6.35 a.m 11.00 p.m.	6.35 a.m 11.00 p.m.	10/20
	Sundays and Public Holidays	
7.00 a.m 8.00 p.m.	7.00 a.m 8.00 p.m.	15/20
Faretable		

Non air-conditioned bus services

inwara	Outwara		
Hong Sing Garden \$9.00 After Tseung Kwan O Tunnel \$9.00 \$6.20 After EHC \$9.00 \$6.20 \$3.10 Central (Macau Ferry )	Central (Macau Ferry Pier) \$9.00 After EHC \$9.00 \$3.10 Hong Sing Garden		

Below scale fare authorized under section 13(4)(b), Public Bus Services Ordinance

Air-conditioned bus services

Inward	Outward
Hong Sing Garden \$13.00 After Tseung Kwan O Tunnel \$13.00 \$9.50 EHC Toll Plaza \$13.00 \$9.50 \$8.00 After EHC	Central (Macau Ferry) \$13.00 After EHC \$13.00 \$4.50 Hong Sing Garden
\$13.00 \$9.50 \$8.00 \$4.50 Central (Macau Ferry)	
Below scale fare authorized under section 13(4)(b)	Public Bus Services Ordinance

Below scale fare authorized under section 13(4)(b). Public Bus Services Ordinance

Journey time 65 minutes

#### New Territories Air-conditioned Cross Harbour Route No. 691

Route-20.6 km

Hang Hau (North) to Central (Macau Ferry): via Po Ning Road, Hang Hau Road roundabout, Po Ning Road, Sheung Ning Road, Chung Wa Road, Pui Shing Road, Sheung Ning Road, Po Ning Road, Po Lam Road North, Yan King Road, Po Lam Bus Terminus, Yan King Road, Po Fung Road, Po Hong Road, Tseung Kwan O Tunnel Road, Tseung Kwan O Tunnel Road, Tseung Kwan O Tunnel Road, Tseung Kwan O Road, Kai Tin Road, Lei Yue Mun Road, Eastern Harbour Crossing, Island Eastern Corridor, Man Hong Street, King's Road, Causeway Road, Irving Street, Pennington Street, Yee Wo Street, Hennessy Road, Queensway, Des Voeux Road Central, Hillier Street, Connaught Road Central and Macau Ferry Pier access road.

Central (Macau Ferry) to Hang Hau (North): via Macau Ferry Pier access road, Connaught Road Central Rumsey Street, Des Voeux Road Central, Queensway, Hennessy Road, Yee Wo Street, Causeway Road, King's Road, Man Hong Street, Island Eastern Corridor, Eastern Harbour Crossing, Lei Yue Mun Road, Tseung Kwan O Road, Tseung Kwan O Tunnel Road, Tseung Kwan O Tunnel, Tseung Kwan O Tunnel Road, Po Hong Road, Po Fung Road, Yan King Road, Po Lam Road North, Po Ning Road, Sheung Ning Road, Chung Wa Road, Pui Shing Road, Sheung Ning Road and Po Ning Road.

Timetable

From Hang Hau (North) From Central Frequency minutes

Mondays to Saturdays

(No Service on Sundays and Public Holidays)

Faretable

Inward Outward

Hang Hau (North)

\$13.00 After Tseung Kwan O Tunnel
\$13.00 \$9.50 Eastern Harbour Crossing
Toll Plaza

Central
\$13.00 After Eastern Harbour Crossing
\$13.00 \$4.50 Hang Hau (North)

\$13.00 \$9.50 \$8.00 After Eastern Harbour Crossing \$13.00 \$9.50 \$8.00 \$4.50 Central (Macau Ferry)

Below scale fare authorized under section 13(4)(b), Public Bus Services Ordinance

Journey time 70 minutes

#### Sha Tin Race Course Cross Harbour Route No. 802

Route-24.2 km

Sha Tin Race Course to Shau Kei Wan: vai Race Course access road, (Tai Po Road, Sha Tin Road, Sha Tin Wai Road, Tate's Cairn Tunnel,)\* Kwun Tong Bypass, Lei Yue Mun Road, Eastern Harbour Crossing, Island Eastern Corridor, Man Hong Street, King's Road, Shau Kei Wan Road, Aldrich Street and Nam On Street.

\*Journeys may be diverted via Tai Po Road, Yuen Wo Road, Fo Tan Road, Tai Chung Kiu Road, Siu Lek Yuen Road and Tate's Cairn Tunnel non-stop depending on traffic condition.

Timetable

Operated on the occasion of Race Days at Sha Tin only

From Sha Tin Race Course

Buses will stand-by at the Race Course from approximately one hour before the last race until approximately one hour after the last race and depart from the Race Course when fully loaded.

Service may be cancelled or curtailed at short notice.

Frequency may be adjusted to suit traffic requirements.

Faretable

Sha Tin Race Course

\$30 After Eastern Harbour Crossing

\$30 \$5.00 Shau Kei Wan

Journey time

#### Sha Tin Race Course Cross Harbour Route No. 811.

#### Route-27.8 km

Sha Tin Race Course to Central (Macau Ferry): via Race Course access road, (Tai Po Road, Sha Tin Road, Sha Tin Wai Road, Tate's Cairn Tunnel,)\* Kwun Tong Bypass, Lei Yui Mun Road, Eastern Harbour Crossing, Island Eastern Corridor, Man Hong Street, King's Road, Causeway Road, Irving Street, Pennington Street, Yee Wo Street, Hennessy Road, Queenseay, Des Voeux Road Central, Hillier Street Connaught Road Central and Macau Ferry Pier access road.

\*Journeys may be diverted via Tai Po Road, Yuen Wo Road, Fo Tan Road, Tai Chung Kiu Road, Siu Lek Yuen Road and Tate's Cairn Tunnel non-stop depending on traffic condition.

#### Timetable

## Operated on the occasion of Race Days at Sha Tin only

From Sha Tin Race Course

Buses will stand by at the Race Course from approximately one hour before the last race until approximately one hour after the last race and depart from the Race Course when fully loaded. Service may be cancelled or curtailed at short notice.

Frequency may be adjusted to suit traffic requirements.

## Faretable

Sha Tin Race Course

\$30 After Eastern Harbour Crossing

\$30 \$5.00 Central (Macau Ferry)

Journey time

## (vi) New Lantao Bus Routes

# NEW LANTAO BUS COMPANY (1973) LIMITED SERVICES

## Lantau Island Route No. 1

Route-21.4 km

Timetable

Mui Wo to Tai O: via South Lantau Road, Keung Shan Road and Tai O Road.

Tai O to Mui Wo: via Tai O Road, Keung Shan Road and South Lantau Road.

From Mu	i Wo		From 7	Tai O
		Mondays to Saturdays (Public Holidays excepted)		
	6.00 a.m.		0	5.15 a.m.
٥	6.15 a.m.		٥	6.00 a.m.
	6.45 a.m.		۰	7.00 a.m.
T °	7.00 a.m.		Т°	7.10 a.m.
Ť°	7.50 a.m.		•	7.30 a.m.
٠.	8.15 a.m.		۰	8.00 a.m.
D	8.20 a.m.		Т°	8.15 a.m.
Т°	9.00 a.m.		*	8.30 a.m.
,	9.30 a.m.		Ď	9.05 a.m.
a	10.00 a.m.			9.30 a.m.
	10.30 a.m.		Τ°	10.00 a.m.
#	10.30 a.m.		-	10.30 a.m.
T o	11.00 a.m.		Т°	11.00 a.m.
•	11.30 a.m.		•	11.30 a.m.
#	11.30 a.m.		á	12.00 noon
т"	12.00 noon			12.30 p.m.
•	12.30 p.m.		Т°	1.00 p.m.
٥	12.50 p.m.		•	1.30 p.m.
	1.30 p.m.		Т°	2.00 p.m.
6	2.00 p.m.		•	2.30 p.m.
	2.30 p.m.		٥	3.00 p.m.
Т°	3.05 p.m.			3.30 p.m.
•	3.30 p.m.		#	3.30 p.m.
٥	4.00 p.m.		T o	4.00 p.m.
	4.30 p.m.		•	4.15 p.m.
Т°	5.00 p.m.			4.30 p.m.
	5.30 p.m.		#	4.30 p.m.
۰	6.30 p.m.		Τô	5.00 p.m.
o	7.30 p.m.		۰.	5.30 p.m.
٥	8.30 p.m.		٥	6.30 p.m.
٠	9.35 p.m.		٥	8.00 p.m.
O	10.15 p.m.		٥	9.00 p.m.
Х°	11.15 p.m.		0	10.15 p.m.
o	12.30 p.m.			
٥	1.30 p.m.			
	•	Sundays and Public Holidays		
	6.00 a.m.		٥	5.15 a.m.
۰	6.15 a.m.		۰	6.00 a.m.
	6.45 a.m.		0	7.00 a.m.
ް	7.00 a.m.		Τ°	7.10 a.m.
•	8.15 a.m.			7.15 a.m.
W	8.30 a.m.		•	8.00 a.m.
Т°	9.00 a.m.		Τ°	8.15 a.m.
W	9.15 a.m.		W	8.30 a.m.
	9.30 a.m.		. 0	9.05 a.m.
W	9.45 a.m.		W	9.15 a.m.

From M	lui Wo	From	Tai O
q	10.00 a.m.		9.30 a.m.
w	10.15 a.m.	W	9.45 a.m.
**	10.30 a.m.	T	10.00 a.m.
#	10.30 a.m.	w	10.15 a.m.
w	10.45 a.m.	***	10.30 a.m.
T"	11.00 a.m.	w	10.45 a.m.
w	11.15 a.m.	T°	11.00 a.m.
VV	11.30 a.m.	w	11.15 a.m.
w	11.45 a.m.	#	11.15 a.m.
T o	12.00 noon	"	11.30 a.m.
w	12.15 p.m.	w	11.45 a.m.
#	12.30 p.m.	,	12.00 noon
ır	12.30 p.m.	w	12.15 p.m.
T°	1.00 p.m.	***	12.30 p.m.
w	1.15 p.m.	W	12.45 p.m.
**	1.30 p.m.	T'°	1.00 p.m.
w	1.45 p.m.	*#	1.15 p.m.
т"	2.00 p.m.	,,	1.30 p.m.
#	2.00 p.m.	W	1.45 p.m.
w	2.15 p.m.	T'°	2.00 p.m.
"	2.30 p.m.	w	2.15 p.m.
w	2.45 p.m.	**	2.30 p.m.
T'	3.00 p.m.	w	2.45 p.m.
w	3.15 p.m.	#	2.45 p.m.
• • • • • • • • • • • • • • • • • • • •	3.30 p.m.	ő	3.00 p.m.
#	3.30 p.m.	w	3.15 p.m.
w	3.45 p.m.	•	3.30 p.m.
"	4.00 p.m.	w	3.45 p.m.
W	4.15 p.m.	T	4.00 p.m.
***	4.30 p.m.	w	4.15 p.m.
w	4.45 p.m.	#	4.15 p.m.
τ̈́°	5.00 p.m.	"	4.30 p.m.
w	5.15 p.m.	w	4.45 p.m.
"	5.30 p.m.	T.	5.00 p.m.
т°	6.00 p.m.	w	5.15 p.m.
۰	6.30 p.m.	•	5.30 p.m.
٥	7.30 p.m.	W	5.45 p.m.
۰	9.00 p.m.		6.00 p.m.
Φ	10.00 p.m.	W	6.15 p.m.
٥	11.15 p.m.		6.30 p.m.
۰	12.30 a.m.	٠	7.00 p.m.
ø	1.30 a.m.	•	8.00 p.m.
	1 4.111.	w	8.00 p.m.
		,,	9.00 p.m.
		o	10.15 p.m.
	W Weather p	ermitting.	F
		, , , , , , , , , , , , , , , , , , ,	

- Journeys with two-way section fares.
  X Journeys diverted via Ma Po Ping.
- Air-conditioned coach service.

# Air-conditioned cozen of via Mui Wo Old Town Additional journeys may be operated to meet traffic requirements.

## Faretable

(A) For journeys under the one-man-operation system

Mondays to Saturdays (Public Holidays excepted) \$6.80 per single journey

Direction: to Tai O	after Pui O	\$6.00
	after San Shek Wan	\$4.80
	after Tong Fuk	\$3.30
	after Shek Pik	\$2.50
	after Keung Shan	\$1.20
	atter verification	44.20

Direction: to Mui Wo — after Keung Shan	\$6.00
after Shek Pik	\$4.80
after Shui Hau	\$3.30
after Cheung Sha V	illage \$2.50
after Pui O	\$2.10
after Nam Shan	\$1.20
Sundays and Public Holidays \$11.00 per single journey	
Direction: to Tai O — after Pui O	\$9.60
after San Shek Wan	\$8.00
after Tong Fuk	\$6.50
after Shek Pik	\$3.70
after Keung Shan	\$2.60
Direction: to Mui Wo — after Keung Shan after Shek Pik after Shui Hau after Cheung Sha V after Pui O after Nam Shan	\$9.60 \$8.00 \$6.50 \$111age \$3.70 \$3.50 \$2.60

(B) For journeys with two-way section fares

Mondays to Saturdays (Public Holidays excepted)

Section No.

```
Mui Wo
    $1.20 Mui Wo Town
    $1,20 $1,20 Nam Shan
    $2.10 $2.10
               $1.20 Pui O
    $2.50 $2.50
               $1.20 $1.20 Shan Shek Wan
    $2.50 $2.50 $2.10 $1.20 $1.20 Cheung Sha Village
    $3,30 $3,30 $2,50 $2,10 $1,20
                                   $1.20 Cheung Sha Beach
6
7
    $3.30 $3.30
                $3.30 $2.50 $2.10
                                   $1.20
                                         $1.20 Tong Fuk
8
    $3.30 $3.30
                $3.30 $3.30 $2.50 $2.10 $1.20 $1.20 Shui Hau
9
    $4.80 $4.80
               $4.80 $3.30 $3.30 $3.30 $2.50 $2.10 $1.20
10
    $6.00 $6.00 $4.80 $4.80 $3.30 $3.30 $3.30 $2.50
                                                     $2.10
                                                            $1.20 Keung Shan
11
    $6.80 $6.80
                $6.00 $4.80 $4.80 $3.30
                                         $3.30 $3.30
                                                     $2.50
                                                            $2.10 $1.20 Ngau Kwo Tin
12
    $6.80 $6.80 $6.80 $6.00 $4.80 $4.80 $4.80 $3.30 $3.30 $2.50 $1.20 $1.20 Tai O
```

## Sundays and Public Holidays

#### Section No.

```
Mui Wo
    $ 2.60 Mai We Town
   $ 2.60 $ 2.60 Nam Shan
    $ 3.50 $ 3.50 $ 2.60 Pui O
    $ 3.70 $ 3.70 $ 2.60 $2.60
                               Shan Shek Wan
    $ 3,70 $ 3,70 $ 3,70 $2,60
                               $2.60
                                      Cheung Sha Village
    $ 6.50 $ 6.50 $ 3.70 $3.70 $2.60
                                      $2.60 Cheung Sha Beach
    $ 6.50 $ 6.50 $ 6.50 $3.70 $3.70
                                      $2.60 $2.60 Tong Fuk
    $ 6,50 $ 6,50 $ 6,50 $6,50 $3,70
                                      $3.70 $2.60
                                                   $2.60
                                                          Shui Hau
   $ 8.00 $ 8.00 $ 8.00 $6.50 $6.50
                                      $6.50 $3.70
                                                   $3.70
                                                          $2.60
                                                                Shek Pik
10 $ 9.60 $ 9.60 $ 8.00 $8.00 $6.50
                                      $6.50 $6.50
                                                                $2.60 Keung Shan
                                                   $3.70
                                                          $3.70
    $11.00 $11.00 $ 9.60 $8.00 $8,00
                                      $6.50 $6.50 $6.50
                                                                $3.70 $2.60 Ngau Kwo Tin
                                                         $3.70
   $11.00 $11.00 $11.00 $9.60 $8.00
                                      $8.00 $8.00 $6.50 $6.50 $3.70 $2.60 $2.60 Tai O
```

#### Air-conditioned coach

Mondays to Saturdays (Public Holidays excepted) \$10.00 per single journey

Direction: to Tai O — after Pui O after San Shek Wan after Tong Fuk after Shek Pik after Keung Shan  Direction: to Mui Wo — after Keung Shan after Shek Pik after Shek Pik after Shui Hau after Cheung Sha Village after Pui O	\$ 9.00 \$ 7.00 \$ 4.80 \$ 3.60 \$ 1.80 \$ 9.00 \$ 7.00 \$ 4.80 \$ 3.60 \$ 2.80
Sundays and Public Holidays \$16.00 per single journey	
Direction: to Tai O — after Pui O after San Shek Wan after Tong Fuk after Shek Pik after Keung Shan	\$14.30 \$11.70 \$ 9.50 \$ 5.30 \$ 3.90
Direction: to Mui Wo — after Keung Shan after Shek Pik after Shui Hau after Cheung Sha Village after Pui O	\$14.30 \$11.70 \$ 9.50 \$ 5.30 \$ 4.40

Journeys time 45 minutes

## Lantau Island Route No. 2

## Route-20 km

Mui Wo to Ngong Ping: via South Lantau Road, Keung Shan Road, Sham Wat Road and Ngong Ping Road.

Ngong Ping to Mui Wo: via Ngong Ping Road, Sham Wat Road, Keung Shan Road and South Lantau Road.

## Timetable

T THE LINE	***			
From M	ui Wo		From I	Vgong Ping
		Mondays to Saturdays		
		(Public Holidays excepted)		
	8.20 a.m.			7.00 a.m.
	9.35 a.m.			8.30 a.m.
	10.35 a.m.			9.30 a.m.
#	10.35 a.m.			10.30 a.m.
	11.35 a.m.			11.30 a.m.
#	11.35 a.m.	•	#	11.30 a.m.
	12.35 p.m.		-"	12.30 p.m.
#	12.35 p.m.		#	12.30 p.m.
"	1.35 p.m.		"	1.30 p.m.
#	1.35 p.m.		#	1.30 p.m.
	2.35 p.m.		"	2.30 p.m.
#	2.35 p.m.		#	2.30 p.m.
"	3.35 p.m.		11	3.30 p.m.
	4.35 p.m.		#	3.30 p.m.
	4.35 p.m.	•	11"	4.30 p.m.
	5.35 p.m.			5.30 p.m.
	6.35 p.m.			5.30 p.m.
				6.30 p.m.
				7.30 p.m.

<sup>#</sup> Additional air-conditioned departures to be operated between April and October.

		*	-	
	8.20 a.m.			7.00 a.m.
+	8.30 a.m.			8.30 a.m.
†	8.45 a.m.			9.30 a.m.
E	9.00 a.m.		†	9.45 a.m.
†	9.15 a.m.		,	10.00 a.m.
1	9.30 a.m.		t	10.15 a.m.
+	9.45 a.m.		'	10.30 a.m.
† #	10.00 a.m.		#	10.45 a.m.
"	10.00 a.m.			11.00 a.m.
۰	10.00 a.m.		†	11.15 a.m.
†	10.15 a.m.		'	11.30 a.m.
'	10.30 a.m.		t	11,45 a.m.
†	10.45 a.m.		•	12.00 noon
,	11.00 a.m.		#	12.15 p.m.
0	11.00 a.m.		t	12.15 p.m.
†	11.15 a.m.		,	12.30 p.m.
'	11.30 a.m.		†	12.45 p.m.
#	11.30 a.m.		'	1.00 p.m.
†	11.45 a.m.		†	1.15 p.m.
- 1	12.00 noon			1.30 p.m.
	12.30 p.m.		†	1,45 p.m.
†	12.45 p.m.			2.00 p.m.
'	1.00 p.m.		#	2.15 p.m.
+	1.15 p.m.		†	2.15 p.m.
† #	1.30 p.m.			2.30 p.m.
	1.30 p.m.		†	2.45 p.m.
Ť	1.45 p.m.		•	3.00 p.m.
	2.00 p.m.		†	3.15 p.m.
†	2.15 p.m.			3.30 p.m.
•	2.30 p.m.		· #	3.45 p.m.
†	2.45 p.m.		· #	3.45 p.m.
#	3.00 p.m.			4,00 p.m.
	3.00 p.m.		†	4.15 p.m.
†	3.15 p.m.			4.30 p.m.
	3.30 p.m.		†	4.45 p.m.
†	3.45 p.m.			5.00 p.m.
	4.00 p.m.		†	5.15 p.m.
+	4.15 p.m.			5.30 p.m.
	4.30 p.m.		† †	5.45 p.m.
†	5.00 p.m.		†	6.00 p.m.
	5.30 p.m.			6.30 p.m.
	6.30 p.m.		*	6.45 p.m.
				7.30 p.m.

† Operation subject to demand.

# Air-conditioned coach service.

Special departures operating from Pui O to Ngong Ping.

Additional journeys may be operated to meet traffic requirements.

## Faretable

## Mondays to Saturdays (Public Holidays excepted)

#### 

## Single decker

Outward	Inward
Mui Wo \$14.50 Tong Fuk \$14.50 \$9.60 Shek Pik \$14.50 \$9.60 \$7.50 Keung Shan \$14.50 \$9.60 \$7.50 \$4.80 Ngong Ping	Ngong Ping \$ 4.80 Keung Shan \$14.50 \$9.60 Shek Pik \$14.50 \$9.60 \$8.00 Shui Hau \$14.50 \$9.60 \$8.00 \$6.50 Cheung Sha Village \$14.50 \$9.60 \$8.00 \$6.50 \$3.70 Pui O \$14.50 \$9.60 \$8.00 \$6.50 \$3.70 \$3.50 Mui Wo
Air-conditioned coach	
Mondays to Saturdays (Public Holidays exce	epted)
\$13.00 per single journey	
Direction: to Ngong Ping — after Tong after Shek after Keun	Pik \$6.00
Direction: to Mui Wo — after Keun after Shek after Shui after Cheu after Pui O	Pik       \$7.00         Hau       \$4.80         ng Sha Village       \$3.60
Sundays and Public Holidays	
\$21.00 per single journey	
Direction: to Ngong Ping — after Tong	Fuk \$14.30 Pik \$11.00

\$11.00 after Shek Pik after Keung Shan \$ 7.60 after Keung Shan after Shek Pik Direction: to Mui Wo \$14.30 \$11.70 after Shui Hau \$ 9.50 \$ 5.30 \$ 4.40 after Cheung Sha Village after Pui O

Special departure operating from Pui O to Ngong Ping \$14.50 per single journey. (Below scale fare authorized under section 13(4)(b) of Public Bus Services Ordinance)

Journey time

Single decker - 45 minutes

Air-conditioned coach - 45 minutes

#### Lantau Island Route No. 3

Route---17.5 km

Mui Wo to Tung Chung: via South Lantau Road and Tung Chung Road. Tung Chung to Mui Wo: via Tung Chung Road and South Lantau Road.

Timetable

From Mui Wo From Tung Chung Mondays to Saturdays (Public Holidays excepted)

6.40 a.m.	6.00 a.m.
7.50 a.m.	7.20 a.m.
9.35 a.m.	8.35 a.m.
10.35 a.m.	10.30 a.m.

From Mui Wo		From Tung Chung
11.35 a.m.		11.30 a.m.
1.35 p.m.		1.30 p.m.
2.35 p.m.		2.30 p.m.
3.35 p.m.		3.30 p.m.
4.35 p.m.		4.30 p.m.
5.35 p.m.		5.30 p.m.
6.35 p.m.		6.30 p.m.
0.50 F		7.15 p.m.
	Sundays and Public Holidays	
6.40 a.m.		6.00 a.m.
7.50 a.m.		7.20 a.m.
9.35 a.m.		8.35 a.m.
10.35 a.m.		10.30 a.m.
11.35 a.m.		11.30 a.m.
1.35 p.m.		1.30 p.m.
2.35 p.m.		2.30 p.m.
3.35 p.m.		3.30 p.m.
4.35 p.m.		* 4.00 p.m.
5.35 p.m.		4.30 p.m.
6.35 p.m.		5.30 p.m.
•		6.30 p.m.
		7.15 p.m.

## \* Weather permitting.

Faretable

## Mondays to Saturdays (Public Holidays excepted)

		Outward		Inward				
Mui W	70			Tung C	Chung			
\$6.00	Pui O			\$3.30	South 1	Lantau F	Iospital	
\$6.00	\$4.80	South Lantau Hos	pital	\$6.00	\$2.50	Pui O	-	
\$6.00	\$4.80	\$3.30 Shek Mur	Kap	\$6.00	\$2.50	\$2.10	Mui Wo	
\$6.00	\$4.80	\$3.30 \$1.20 T	ung Chung					

## Sundays and Public Holidays

Outward				Inward						
	Mui We					Tung Chung				
\$9.60	Pui O				\$6.50	South	Lantau F	lospital		
\$9.60	\$8.00	South 1	Lantau H	Hospital	\$9.60	\$3.70	Pui O	•		
\$9.60	\$8.00	\$6.50	Shek M	Aun Kap	\$9.60	\$3.70	\$3.50	Mui Wo		
\$9.60	\$8.00	\$6.50	\$2.60	Tung Chung						
Journe	v time									

## Journey time

45 minutes

## Lantau Island Route No. 4

Route-10.1 km

Mui Wo to Tong Fuk: via South Lantau Road. Tong Fuk to Mui Wo: via Tung Chung Road.

```
Timetable
                                                       From Tong Fuk
From Mui Wo
                          Mondays to Saturdays
                       (Public Holidays excepted)
           6.00 a.m.
                                                                  5.30 a.m.
           7.00 a.m.
                                                                  6.30 a.m.
           7.35 a.m.
                                                            \# (a) 6.35 a.m.
                                                            # (a) 7.40 a.m.
     #(b) 8.15 a.m.
           8.45 a.m.
                                                                  8.00 a.m.
           9.30 a.m.
                                                            \#(a) 8.50 a.m.
                          Mondays to Saturdays
                       (Public Holidays excepted)
          10.30 a.m.
                                                                  9.15 a.m.
     \#(c)11.30 \text{ a.m.}
                                                                10.00 a.m.
          12.30 p.m.
                                                                11.00 a.m.
           1.30 p.m.
                                                                12.00 noon
           2.30 p.m.
                                                                 1.00 p.m.
           3.30 p.m.
                                                                 2.00 p.m.
           4.30 p.m.
                                                                 3.00 p.m.
           5.30 p.m.
                                                                 4.00 p.m.
           6.30 p.m.
                                                            \#(d) 5.00 p.m.
           7.30 p.m.
                                                                 6.00 p.m.
           8.30 p.m.
                                                                 7.00 p.m.
          10.15 p.m.
               # (a) 6.35 a.m., 7.40 a.m. and 8.50 a.m. from Shui Hau to Mui Wo.
                # (b) 8.15 a.m. from Mui We to Shui Hau via Ma Po Ping Prison.
                #(c) 11.30 a.m. from Mui Wo to Ma Po Ping Prison.
               #(d) 5.00 p.m. (4.55 p.m. from Ma Po Ping Prison) to Mui Wo via Tong Fuk.
                        (Mondays to Fridays except Public Holidays)
                      Sundays and Public Holidays
           7.30 a.m.
                                                            # (a) 6.25 a.m.
                                                            # (a) 7.30 a.m.
     #(b) 8.15 a.m.
           9.00 a.m.
                                                                 8.00 a.m.
           9.30 a.m.
                                                            # (a) 8.50 a.m.
          10.00 a.m.
                                                                 9.30 a.m.
          10.30 a.m.
                                                                10.00 a.m.
          11.00 a.m.
                                                                10.30 a.m.
         11.30 a.m.
                                                                11.00 a.m.
         12.00 noon
                                                                11.30 a.m.
         12.30 p.m.
                                                                12.00 noon
          1.00 p.m.
                                                                 1.00 p.m.
                                                                 1.30 p.m.
           1.30 p.m.
                                                                 2.00 p.m.
          2.00 p.m.
          2.30 p.m.
                                                                 2.30 p.m.
                                                                 3.00 p.m.
           3.00 p.m.
           3.30 p.m.
                                                                 3,30 p.m.
           4.00 p.m.
                                                                 4.00 p.m.
           4.30 p.m.
                                                                 4.30 p.m.
                                                                 5.00 p.m.
           5.00 p.m.
           5.30 p.m.
                                                                 5.30 p.m.
                                                                 6.00 p.m.
           6.00 p.m.
                                                                 6.30 p.m.
           6.30 p.m.
                                                                 7.00 p.m.
          7.30 p.m.
                                                                 9.30 p.m.
          9.00 p.m.
         10.00 p.m.
               #(a) 6.25 a.m., 7.30 a.m. and 8.50 a.m. from Shui Hau to Mui Wo.
```

#(b) 8.15 a.m. from Mui Wo to Shui Hau via Ma Po Ping Prison.

Additional journeys may be operated to meet traffic requirements.

## Faretable

## Mondays to Saturdays (Public Holidays excepted)

	(Public Holia	iys excepted)					
	Outward		Inward				
Mui Wo \$3.30 Pui O \$3.30 \$2.50 \$3.30 \$2.50	Cheung Sha Village	\$3.30 \$2.50	Sha Village				
	Sundays and P	ublic Holidays					
	Outward		Inward				
Mui Wo \$6.50 Pui O \$6.50 \$3.70 \$6.50 \$3.70	Cheung Sha Village \$2.60 Tong Fuk/Shui Hau	\$6.50 \$3.70 \$6.50 \$3.70	Sha Village				
	Mondays to (Public Holid						
Outward Inward							
Mui Wo \$4.80 Pui O \$4.80 \$3.60 \$4.80 \$3.60	Cheung Sha Village	\$4.80 \$3.60	Hau Sha Village Pui O \$2.80 Mui Wo				
V	Sundays and P		<b>11.1.</b> 1. <b>1</b>				
		•	_				
Mui Wo \$9.50 Pui C \$9.50 \$5.30 \$9.50 \$5.30 Journey time 25 minutes	Cheung Sha Village	Tong Fuk/Shui I \$9.50 Cheung \$9.50 \$5.30	Inward Hau Sha Village Pui O \$4.40 Mui Wo				
ZJ IIIII.							
	Lantau Island	l Route No. 5					
Route—15.3 l	rm						
	hek Pik: via South Lantau Road ar	d Keung Shan Road.					
	Mui Wo: viz Keung Shan Road and	-					
Timetable	-						
From Mui Wo		From Shek Pik					
	Mondays to Saturdays (Public Holidays excepted	i)					
# (d) 10. # (b) 11. 12. 1. # (d) 2. 3. # (d) 4.	30 a.m. 30 a.m. 30 a.m. 30 p.m. 30 p.m. 30 p.m. 30 p.m.	* 5.30 # (a) 6.15 # (c) 8.50 10.00 # (a) 11.10 # (c) 12.50 # (e) 1.45 # (a) 2.30 3.30 # (a) 4.50	a.m. a.m. a.m. p.m. p.m. p.m. p.m.				

## From Mui Wo

## From Shek Pik

#(d) 7.30 p.m. 7.00 p.m. 9.30 p.m. #(a) 8.15 p.m	6.30 p.m. # (d) 7.30 p.m. 9.30 p.m.	•	5.20 p.m. 7.00 p.m. 8.15 p.m.
--	---	---	-------------------------------------

- # (a) from Shek Pik to Mui Wo via Sha Tsui Detention Centre.
- # (b) from Mui Wo to Sha Tsui Detention Centre via Shek Pik.
- # (c) from Sha Tsui Detention Centre to Mui Wo via Shek Pik.
- # (d) from Mui We to Shek Pik via Sha Tsui Detention Centre.
- # (e) 1.45 p.m. from Shek Pik to Mui Wo via Sha Tsui Detention Centre and Ma Po Ping Prison.
- \* Special departure operates from Shui Hau.

## From Mui Wo

## From Shek Pik

## Sundays and Public Holidays

#(b) 8.15 a.m.	* 5.30 a.m.
9.00 a.m.	# (a) 6.15 a.m.
9.30 a.m.	#(c) 8.50 a.m.
10.00 a.m.	9.40 a.m.
10.30 a.m.	10.00 a.m.
11.00 a.m.	10.40 a.m.
# (d)11.30 a.m.	11.10 a.m.
12.30 p.m.	11.40 a.m.
1.00 p.m.	12.10 p.m.
1.30 p.m.	1.10 p.m.
2.00 p.m.	# (a) 1.40 p.m.
2.30 p.m.	2.10 p.m.
3.00 p.m.	2.40 p.m.
3.30 p.m.	3.10 p.m.
4.00 p.m.	3.40 p.m.
# (d) 4.30 p.m.	4.10 p.m.
5.00 p.m.	# (a) 4.40 p.m.
5.30 p.m.	* 4.45 p.m.
6.00 p.m.	5.10 p.m.
6.00 p.m.	5.40 p.m.
6.30 p.m.	
7.30 p.m.	, vito piani
	6.10 p.m.
	6.40 p.m.
	7.00 p.m.
	8.15 p.m.

<sup>\*</sup> Special departure operates from Shui Hau.

- #(a) from Shek Pik to Mui Wo via Sha Tsui Detention Centre.
- # (b) 8.15 a.m. from Mui We to Sha Tsui Detention Centre via Shek Pik.
- #(c) 8.50 a.m. from Sha Tsui Detention Centre to Mui Wo via Shek Pik. #(d) from Mui Wo to Shek Pik via Sha Tsui Detention Centre.

Additional journeys may be operated to meet traffic requirements.

## Faretable

## Mondays to Saturdays (Public Holidays excepted)

Outward			Inward .				
Mui Wo				Shek Pik (Sha Tsui)			
\$4.80	Puí O		\$4.80	Shui H	au		
\$4.80	\$3.30	Cheung Sha Village	\$4.80	\$3.30	Cheung	Sha Vi	illage
\$4.80	\$3.30	\$3.30 Shui Hau	\$4.80	\$3.30	\$2.50	Pui O	
\$4.80	\$3.30	\$3.30 \$1.20 Shek Pik (Sha Tsui)	\$4.80	\$3.30	\$2.50	\$2.10	Mui Wo

Outward			Inward
Mui W	0		Shek Pik
\$8.00	Pui O		\$8.00 Shui Hau
\$8.00	\$6.50	Cheung Sha Village	\$8.00 \$6.50 Cheung Sha Village
\$8.00	\$6.50	\$6.50 Shui Hau	\$8.00 \$6.50 \$3.70 Pui O
\$8.00	\$6.50	\$6.50 \$2.60 Shek Pik	\$8.00 \$6.50 \$3.70 \$3.50 Mui Wo

Air-conditioned coach

## Mondays to Saturdays (Public Holidays excepted)

Outward				Inward					
Mui W	Mui Wo					Shek Pik (Sha Tsui)			
\$7.00	Pui O			\$7.00	Shui H	au			
\$7.00	\$4.80	Cheung	Sha Village	\$7.00	\$4.80	Cheung	Sha Vi	illage	
\$7.00	\$4.80	\$4.80	Shui Hau	\$7.00	\$4.80	\$3.60	Pui O	-	
\$7.00	\$4.80	\$4.80	\$1.80 Shek Pik (Sha Tsui)	\$7.00	\$4.80	\$3.60	\$2.80	Mui Wo	

## Sundays and Public Holidays

Inward
Shek Pik (Sha Tsui)
\$11.70 Shui Hau
\$11.70 \$9.50 Cheung Sha Village
\$11.70 \$9.50 \$5.30 Pui O
\$11.70 \$9.50 \$5.30 \$4.40 Mui Wo

Journey time 30 minutes

## Lantau Island Route No. 7

Route-4.3 km

Mui Wo to Pui On (Chi Ma Wan Road: via South Lantau Road.

Pui O (Chi Ma Wan Road) to Mul Wo: via Chi Ma Wan Road and South Lantau Road.

Timetable

From Mui Wo From Pui O (Chi Ma Wan Road)

Mondays to Saturdays (Public Holidays excepted)

8.15 a.m.	6.40 a,m,
9.30 a.m.	8.10 a.m.
10.30 a.m.	8.45 a.m.
11.30 a.m.	10.00 a.m.
12.30 р.т.	11.00 a.m.
1.30 p.m.	12.05 p.m.
2.30 p.m.	1.00 p.m.
3.30 p.m.	2.00 p.m.
4.30 p.m.	3.00 p.m.
5.30 p.m.	4.00 p.m.
6.30 p.m.	5.05 p.m.
7.30 p.m.	5.00 p.z

<sup>\* 8.30</sup> p.m.

<sup>\* 9.30</sup> p.m.

<sup>\*</sup> On Saturdays only.

From Mui Wo	From Pui O (Chi Ma Wan Road) Sundays and Public Holidays
8.15 a.m.	8.30 a.m.
9.00 a.m.	9.15 a.m.
9.30 a.m.	9.45 a.m.
* 10,00 a.m.	* 10.15 a.m.
10.30 a.m.	10.45 a.m. * 11.15 a.m.
* 11.00 a.m. 11.30 a.m.	11.45 a.m.
* 12.00 noon	12.15 p.m.
12.30 p.m.	12.45 p.m.
* 1.00 p.m.	* 1.15 p.m.
1.30 p.m.	1.45 p.m.
* 2.00 p.m.	* 2.15 p.m.
2.30 p.m.	2.45 p.m.
* 3.00 p.m.	* 3.15 p.m.
3.30 p.m.	3.45 p.m.
* 4.00 p.m.	* 4.15 p.m.
4.30 p.m.	4.45 p.m.
* 5.00 p.m.	* 5.15 p.m.
5.30 p.m.	5.45 p.m.
* 6.00 p.m. 6.30 p.m.	* 6.15 p.m.
7.30 p.m.	urneys may be suspended in the event of inclement weather.
	minoys may be suspended in the event of molement weather.
Faretable	

Faretable				
	to Saturdays lidays excepted	d)		
Outward	, ,	,	Inward	i
Section No.	Se	ction No	`	
Mui Wo	50	Pui O	,	
1 \$2.10 Nam Shan	1	\$2.10	Nam S	han
2 \$2.10 \$1.20 Pui O	$\ddot{2}$	\$2.10	\$1.20	
(Below scale fare authorized under section 13			ervices (	Ordinance)
Sunaays ana	Public Holida	23/5		
Outward			Inwara	<i>!</i>
Section No.	Se	ction No	).	
Mui Wo		Pui O		
1 \$3.50 Nam Shan	1	\$3.50	Nam S	han
2 \$3.50 \$2.60 Pui O	2	\$3.50	\$2.60	Mui Wo
Air-conditioned coach				
	to Saturdays	<del>1</del> )		

Outward	Inward
Section No.	Section No.
Mui Wo	Pui O
1 \$2.80 Nam Shan	1 \$2.80 Nam Shan
2 \$2.80 \$1.80 Pui O	2 \$2.80 \$1.80 Mui Wo

			Outward				Inward	•
Sec	tion No.				Se	ction No	٠.	
	Mui Wo					Pui O		
1	\$4.40 N	Nam S	han		1	\$4.40	Nam S	han
2	\$4.40 \$	3.90	Pui O		2	\$4.40	\$3.90	Mui Wo

Journey time
13 minutes

## Lantau Island Route No. 21

Route-7.8 km

Tai O to Ngong Ping: via Tai O Road, Keung Shan Road, Sham Wat Road and Ngong Ping Road. Ngong Ping to Tai O: via Ngong Ping Road, Shum Wat Road, Keung Shan Road and Tai O Road.

Timetable
-----------

From Tai O		From Ngong Ping
	Mondays to Saturdays (Public Holidays excepted)	
7.45 a.m. 10.00 a.m. 11.00 a.m. 12.00 noon 1.00 p.m. 2.00 p.m. 3.00 p.m.		7.30 a.m. 10.15 p.m. 11.15 a.m. 12.15 p.m. 1.15 p.m. 2.15 p.m. 3.15 p.m. 5.00 p.m.
	Sundays and Public Holidays	•
7.45 a.m. 10.00 a.m. 11.00 a.m. 12.00 noon 1.00 p.m. 2.00 p.m. 3.00 p.m.		7.30 a.m. 10.15 p.m. 11.15 a.m. 12.15 p.m. 1.15 p.m. 2.15 p.m. 3.15 p.m. 4.15 p.m. 5.00 p.m.

#### Faretable

## Mondays to Saturdays (Public Holidays excepted)

	(Publ	ic Holidays excepted)
	Outward	Inward
Tai O \$3.70	Keung Shan	Ngong Ping \$3.70 Keung Shan
\$3.70	\$2.50 Ngong Ping	\$3.70 \$1.20 Tai O
Air-cor	iditioned coach	
	Outward	Inward
Tai O		Ngong Ping
\$5.30	Keung Shan	\$5.30 Keung Shan
\$5.30	\$3.60 Ngong Ping	\$5.30 \$1.80 Tai O

(Below scale fare authorized under section 13(4)(b) of Public Bus Services Ordinance)

Outward	Inward
Tai O \$7.50 Keung Shan	Ngong Ping \$7.50 Keung Shan
\$7.50 \$4.80 Ngong Ping	\$7.50 \$2.60 Tai O
Air-conditioned coach	

Outward	I	nward

Tai O	Ngong Ping
\$11.00 Keung Shan	\$11.00 Keung Shan
\$11.00 \$7.00 Ngong Ping	\$11.00 \$3.90 Tai O

Journey time 18 minutes

#### Lantau Island Route No. 23

### Route-21.7 km

Tung Chung to Ngong Ping: via Tung Chung Road, South Lantau Road, Keung Shan Road, Shum Wat Road and Ngong Ping Road.

Ngong Ping to Tung Chung: via Ngong Ping Road, Shum Wat Road, Keung Shan Road, South Lantau Road and Tung Chung Road.

#### Timetable

From Tung Chung

## From Ngong Ping

## Sundays and Public Holidays

10.15 a.m.	11.20 a.m.
11.15 a.m.	12.20 p.m.
12,15 p.m.	1.20 a.m.
1.15 p.m.	2.20 p.m.
2.15 p.m.	3.20 p.m.

Additional journeys may be operated to meet traffic requirements.

## Faretable

## Sundays and Public Holidays

## Outward

Se	ction No					
	Tung C	hung				
1	\$14.50	Cheun	g Sha Bi	idge		
2	\$14.50	\$9.60	Shek P	ik		
3	\$14.50	\$9.60	\$7.50	Keung	Shan	
	\$14.50		\$7.50		Ngong	Pine

## Inward

# Section No.

Ngong Ping

- 1 \$14.50 Keung Shan 2 \$14.50 \$9.60 Shek Pik
- 2 \$14.50 \$9.00 Shek Fik
- 3 \$14.50 \$9.60 \$8.00 Shui Hau 4 \$14.50 \$9.60 \$8.00 \$6.50 Shek
- 4 \$14.50 \$9.60 \$8.00 \$6.50 Shek Mun Kap 5 \$14.50 \$9.60 \$8.00 \$6.50 \$2.60 Tung Chung

## Journey time

#### GREEN MINIBUS SERVICES

## I. HONG KONG ISLAND GREEN MINIBUS ROUTES

## Hong Kong Island Green Minibus Route No. 1

#### Route-8.1 km

The Peak (Public Transport Terminus) to Central (HMS Tamar): via Peak Road, \*(Guildford Road, Mansfield Road, Guildford Road), Peak Road, Magazine Gap Road, Garden Road, Lower Albert Road, Ice House Street, Queen's Road Central, Pedder Street, Connaught Road Central and #(Edinburgh Place).

#On Sundays and public holidays, the route call at Star Ferry concourse en-route via Edinburgh Place west, Star Ferry concourse, Edinburgh Place central, Connaught Road Central to Edinburgh Place east (HMS Tamar).

Central (HMS Tamar) to the Peak (Public Transport Teminus): via Edinburgh Place, Harcourt Road, Cotton Tree Drive, Garden Road, Magazine Gap Road, Peak Road, \*(Guildford Road, Mansfield Road, Guildford Road), Peak Road, \*(Mount Kellett Road) and Peak Road.

#### Timetable

From the Peak

From Central (HMS) Tamar)

Frequency minutes

Mondays to Saturdays
(Public Holidays excepted)

7.10 a.m. - 12.25 a.m.\*

6.30 a.m. - 12.00 midnight\*

5/12

\*On Mondays to Saturdays, service is not operated to Guildford Road and Mansfield Road after 10.25 p.m. unless so requested by passengers.

Sundays and Public Holidays

\*7.00 a.m. - 12.00 midnight\*

7.25 a.m. - 12.25 a.m.\*

4/12

\*On Sundays and Public Holidays, service is not operated to Guildford Road, Mansfield Road before 9.06 a.m. and after 1.00 p.m. and to Mount Kellett Road between 1.00 p.m. and 7.00 p.m. unless so requested by passengers.

Additional journeys may be operated on festival days to meet passenger demands.

#### Faretable

\$6.50 per single journey

(\$3.00 per single journey from Peak Road/Guildford Road junction to HMS Tamar)

Journey time

24 minutes

## Hong Kong Island Public Light Bus (Scheduled) Route No. 1A

#### Route-4.5 km

Central (Star Ferry) to MacDonnell Road (Circular): via Edinburgh Place, Connaught Road Central, Harcourt Road, Cotton Tree Drive, Garden Road, MacDonnell Road, Kennedy Road, Garden Road, Lower Albert Road, Ice House Street, Queen's Road Central, Pedder Street, Connaught Road Central and Edinburgh Place.

Timetable

From Central (Star Ferry)	Frequency minutes
Mondays to Saturdays (Public Holidays excepted)	
7.00 a.m. – 7.30 p.m.	10/15
Sundays and Public Holidays	
7.00 a.m. + 7.30 p.m.	15/20

Additional journeys are operated by the deployment of one additional vehicle during 7.30 a.m. to 9.00 a.m. and 4.30 p.m. to 7.00 p.m. on Mondays to Fridays and during 7.30 a.m. to 9.00 a.m. on Saturdays.

Faretable

\$3.30 per single journey

(\$0.50 per single journey from Pedder Street to Edinburgh Place)

Journey time

18 minutes

## Hong Kong Island Green Minibus Route No. 2

Route-7.9 km

Central (HMS Tamar) to Old Peak Road (Circular): via Edinburgh Place, Harcourt Road, Cotton Tree Drive, Garden Road, Magazine Gap Road, May Road, Tregunter Path, Old Peak Road, May Road, Magazine Gap Road, Garden Road, Lower Albert Road, Ice House Street, Queen's Road Central, Pedder Street, Connaught Road Central and Edinburgh Place.

#### Timetable

From Central (HMS Tamar)	Frequency minutes
Mondays to Fridays (Public Holidays excepted)	
7.00 a.m. – 7.00 p.m.	15/30
Saturdays (Public Holidays excepted)	
8.00 a.m. – 2.00 p.m.	15/30

Faretable

\$4.30 per single journey

Journey time

23 minutes

## Hong Kong Island Green Minibus Route No. 3

## Route-4.7 km

Central (HMS Tamar) to Po Shan Road: via Edinburgh Place, Harcourt Road, Cotton Tree Drive, Garden Road, Robinson Road, Glenealy, Conduit Road and Po Shan Road.

Po Shan Road to Central (HMS Tamar): via Po Sha Road, Conduit Road, Glenealy, Robinson Road, Albany Road, Glenealy, Lower Albert Road, Ice House Street, Queen's Road Central, Pedder Street, Connaught Road Central and Edinburgh Place.

Timetable From Central (HMS Tamar)	From Po Shan Road	Frequency minutes
	Mondays to Saturdays (Public Holidays excepted)	
7.10 a.m 12.00 midnight	7.25 a.m. – 12.15 a.m.	6/30
From Central (HMS Tamar)	From Po Shan Road	Frequency minutes
	Sundays and Public Holidays	
7.45 a.m. – 8.00 p.m.	8.00 a.m 8.15 p.m.	20

#### Faretable

\$4.30 per single journey (From Conduit Road o/s Hse No. 11 to Po Shan Road: - \$2.00) (From Po Shan Road to Conduit Road o/s Hse No. 20: - \$3.00) (From Conduit Road o/s Hse No. 20 to Central: - \$2.00)

Journey time 12 minutes

## Hong Kong Island Green Minibus Route No. 3A

#### Route-4.1 km

Central (HMS Tamar) to \*Conduit Road: via Edinburgh Place, Harcourt Road, Cotton Tree Drive, Garden Road, Robinson Road, Glenealy and Conduit Road.

\*Conduit Road to Central (HMS Tamar): via Conduit Road, Glenealy, Robinson Road, Albany Road, Glenealy, Lower Albert Road, Ice House Street, Queen's Road Central, Pedder Street, Connaught Road Central and Edinburgh Place.

\* Turning round at Conduit Road/Kotewall Road junction

Timetable From Central (HMS Tamar)	From Conduit Road	Frequency minutes
Ā	Mondays to Saturdays (Peak Only) (Public Holidays excepted)	
7.00 a.m. – 10.00 a.m. 4.00 p.m. – 7.00 p.m.	7.12 a.m. – 10.12 a.m. 4.12 a.m. – 7.12 p.m.	7/8 7/8

## Faretable

\$4.30 per single journey
(From Conduit Road o/s Hse No. 11 to Conduit Road/Kotewall Road junction: - \$2.00)
(From Conduit Road/Kotewall Road junction to Conduit Road o/s Hse No. 20: - \$3.00)
(From Conduit Road o/s Hse No. 20 to Central: - \$2.00)

# Journey time

## Hong Kong Island Green Minibus Route No. 4A

#### Route-8.6 km

Aberdeen (Shek Pai Wan) to Causeway Bay (Lockhart Road): via Yue Kwong Road, Aberdeen Reservoir Road, Lok Yeung Street, Chengtu Road, Nam Ning Street (northern section), Fung Tin Street, Aberdeen Main Road (eastbound), Aberdeen Praya Road, Wong Chuk Hang Road, Aberdeen Tunnel, Wong Nai Chung Road, Morrison Hill Road, Wan Chai Road, Fleming Road, Hennessy Road, Percival Street, Marsh Road and Lockhart Road.

Causeway Bay (Lockhart Road) to Aberdeen (Shek Pai Wan): via Lockhart Road, Cannon Street, Jaffe Road, Percival Street, Lockhart Road, Fleming Road, Thomson Road, Burrows Street, Wan Chai Road, Morrison Hill Road, Wong Nai Chung Road, Aberdeen Tunnel, Wong Chuk Hang Road, Aberdeen Praya Road, flyover, Aberdeen Main Road, Lok Yeung Street, Chengtu Road, Sai On Street, Aberdeen Main Road, Aberdeen Reservoir Road and Yue Kwong Road.

#### Timetable

From Aberdeen (Shek Pai Wan)	From Causeway Bay (Lockhart Road)	Frequency minutes
	Daily	
6.00 a.m 12.00 midnight *12.00 midnight 6.00 a.m.	6.40 a.m. – 12.00 midnight *12.00 midnight – 6.40 a.m.	8/10 20

## \*all night service

#### Faretable

		Oun	vara				inw	ara		
Shek P	ai Wan				Cause	way Ba	y			
\$1.00	Nam N	ing Stre	et		\$6.00	Wan C	hai Roa	ıd		
\$6.00	\$6.00	Wong	Chuk Ha	ang Road	\$6.00	\$5.00	Morris	on Hill	Road	
\$6.00	\$6.00	\$4.50	Wong	Nai Chung Road	\$6.00	\$5.00	\$4.00	Wong	Chuk Hang	
\$6.00	\$6.00	\$4.50	\$2.00	Causeway Bay/				Road	_	
				Wan Chai	\$6.00	\$5.00	\$4.00	\$2.50	Sai On Stree	et
					\$6.00	\$5.00	\$4.00	\$2.50	\$2,00 Shek	Pai
									Wan	

\$7.00 per single journey on all night.

Journey time 30 minutes

#### Hong Kong Island Green Minibus Route No. 4B

## Route-15.9 km

Aberdeen (Shek Pai Wan) to Wan Chai (Circular): via Yue Kwong Road, Aberdeen Reservoir Road, Lok Yeung Street, Chengtu Road, Nam Ning Street (northern section), Fung Tin Street, Aberdeen Main Road, (eastbound), Aberdeen Praya Road, Wong Chuk Hang Road, Aberdeen Tunnel, Wong Nai Chung Road, Morrison Hill Road, Wan Chai Road, Fleming Road, Thomson Road, Johnston Road, Hennessy Road, Fleming Road, Wan Chai Road, Morrison Hill Road, Wong Nai Chung Road, Aberdeen Tunnel, Wong Chuk Hang Road, Aberdeen Praya Road, flyover, Aberdeen Main Road, Lok Yeung Street, Chengtu Road, Sai On Street, Aberdeen Main Road, Aberdeen Reservoir Road and Yue Kwong Road.

Timetable	

	From Aberdeen (Shek Pai Wan)		Frequency minutes	
	Daily	,		
	7.00 a.m 10.00 p.m. 10.00 a.m 4.00 p.m. 4.00 p.m 7.30 p.m.		8 10 8	
Faretab	le			
	Outward		Inward	
Shek Pa	ni Wan	Wan Cha		
\$1.00	Nam Ning Street	\$6.00 W	Van Chai Road	
\$6.00	\$6,00 Wong Chuk Hang Road	\$6.00 \$3	5.00 Morrison Hill Road	
\$6.00 \$6.00	\$6.00 \$4.50 Wong Nai Chung Road \$6.00 \$4.50 \$2.00 Wan Chai	\$6.00 \$3	5.00 \$4.00 Wong Chuk Hang Road	
ψ0.00	50.00 \$7.50 \$5.00 Will Cital		5.00 \$4.00 \$2.50 Sai On Street 5.00 \$4.00 \$2.50 \$2.00 Shek Pa Wan	i

Journey time 50 minutes

## Hong Kong Island Green Minibus Route No. 4C

## Route-7.8 km

Aberdeen (Shek Pai Wan) to Causeway Bay (Lockhart Road): via Yue Kwong Road, Aberdeen Reservoir Road, Lok Yeung Street, Chengtu Road, Nam Ning Street (northern section), Fung Tin Street, Aberdeen Main Road (eastbound), Aberdeen Praya Road, Wong Chuk Hang Road, Aberdeen Tunnel, Wong Nai Chung Road, Morrison Hill Road, Tin Lok Lane, Marsh Road and Lockhart Road.

Causeway Bay (Lockhart Road) to Aberdeen (Shek Pai Wan): via Lockhart Road, Cannon Street, Jaffe Road, Percival Street, Leighton Road, Morrison Hill Road, Wong Nai Chung Road, Aberdeen Tunnel, Wong Chuk Hang Road, Aberdeen Praya Road, flyover, Aberdeen Main Road, Lok Yeung Street, Chengtu Road, Sai On Street, Aberdeen Main Road, Aberdeen Reservoir Road and Yue Kwong Road

Supplementary trips will be operated between Nam Ning Street and Causeway Bay during the morning and evening peak periods to meet passenger demand.

Journeys are routed via Wong Chuk Hang Estate from 12.00 midnight to 6.00 a.m.

imetable

From Aberdeen (Shek Pai Wan)	From Causeway Bay (Lockhart Road)	Frequency minutes
	Daily	
6.00 a.m. – 12.00 midnight *12.00 midnight – 6.00 a.m. *all night service	6.00 a.m. – 12.00 midnight *12.00 midnight – 6.00 a.m.	5 30

#### Faretable

Outward	Inward			
Shek Pai Wan \$1.00 Nam Ning Street \$6.00 \$6.00 Wong Chuk Hang Road \$6.00 \$6.00 \$4.50 Wong Nai Chung Road	Causeway Bay \$6.00 Morrison Hill Road \$6.00 \$4.00 Wong Chuk Hang Road \$6.00 \$4.00 \$2.50 Sai On Street			
\$6.00 \$6.00 \$4.50 \$2.00 Causeway Bay	\$6.00 \$4.00 \$2.50 \$2.00 Shek Pai Wan			
\$7.00 per single journey on all night service.				

Journey time

25 minutes

## Hong Kong Island Green Minibus Route No. 5

## Route-9.5 km

Aberdeen (Nam Ning Street) to Causeway Bay (Tang Lung Street): via Nam Ning Street (northern section), Fung Tin Street, Aberdeen Main Road (eastbound), Aberdeen Praya Road, Wong Chuk Hang Road, \*(Shouson Hill Road, Shouson Hill Road East), \*(Nam Fung Road), Deep Water Bay Road, Wong Nai Chung Gap Road, Tai Hang Road, Blue Pool Road, #(Ventris Road, Broadwood Road, Link Road, Caroline Hill Road), Leighton Road, Pennington Street, Yee Wo Street, Hennessy Road, Canal Road East and Tang Lung Street.

#During football matches, journeys are operated via Wong Nai Chung Road and Morrison Hill Road to Leighton Road instead.

Causeway Bay (Tang Lung Street) to Aberdeen (Nam Ning Street): via Tang Tung Street, Hennessy Road, Canal Road East, Sports Road, Wong Nai Chung Road, Bine Pool Road, Tai Hang Road, Wong Nai Chung Gap Road, Deep Water Bay Road, \*(Shouson Hill Road East, Shouson Hill Road), \*(Nam Fung Road), Wong Chuk Hang Road, Aberdeen Praya Road, flyover, Aberdeen Main Road, Lok Yeung Street, Chengtu Road and Nam Ning Street (northern section).

## Timetable

From Aberdeen (Nam Ning Street)

A ... Y

From Causeway Bay (Tang Lung Street)

T.... . ..... 3

Frequency minutes

## Daily

6.15 a.m. - 11.00 p.m.

6.45 a.m. - 11.30 p.m.

7/15

\*Journeys leaving Aberdeen after 7.30 p.m. and Causeway Bay after 8.00 p.m. are operated via Nam Fung Road; service for Shouson Hill are operated at 30-minute headway.

#### Faretable

	Outward	Inwara				
Aberdeen		Causeway Bay				
\$6.00	Wong Nai Chung Gap Road	\$6.00 Tai Hang Road/Wong Nai Chung				
\$6.00	\$5.00 Blue Pool Road/	Gap Road junction				
	Green Lane junction	\$6.00 \$5.00 Wong Chuk Hang Road				
\$6.00	\$5.00 \$3.00 Causeway Bay	\$6.00 \$5.00 \$2.50 Aberdeen				

Journey time 26 minutes

## Hong Kong Island Green Minibus Route No. 6

#### Route-12.1 km

Ocean Park/Shouson Hill to Central (Star Ferry): via \*(Ocean Park Road, Wong Chuk Hang Road), Shouson Hill Road, Shouson Hill Road East, Deep Water Bay Road, Deep Water Bay Drive, Deep Water Bay Road, Wong Nai Chung Gap Road, Tai Hang Road, Blue Pool Road, Sing Woo Road, Village Road, Wang Tak Street, Village Road, Wong Nai Chung Road, Morrison Hill Road, Wan Chai Road, Johnston Road, Hennessy Road, Luard Road, Gloucester Road, Harcourt Road, Tamar Street, Drake Street, Rodney Street, Harcourt Road, Cotton Tree Drive slip-road, Connaught Road Central and Edinburgh Place.

Central (Star Ferry) to Ocean Park/Shouson Hill: via Edinburgh Place, Connaught Road Central, Harcourt Road, Cotton Tree Drive slip-road, Queensway, Rodney Street, Drake Street, Tamar Street, Queensway, Hennessy Road, Fenwick Street, Johnston Road, Wan Chai Road, Morrison Hill Road, Leighton Road, Wong Nai Chung Road, Blue Pool Road, Tai Hang Road, Wong Nai Chung Gap Road, Deep Water Bay Road, Deep Water Bay Drive, Deep Water Bay Road, Shouson Hill Road East, Shouson Hill Road, \*(Wong Chung Hang Road and Ocean Park Road).

#### Timetable

From Ocean Park/Shouson Hill	From Central (Star Ferry)	Frequency minutes
	Mondays to Fridays (Public Holidays excepted)	
7.30 a.m 6.00 p.m.*	8.00 a.m 6.30 p.m.*	15/30
	Saturdays (Public Holidays excepted)	
7.30 a.m 10.00 a.m.*	8.00 a.m 9.30 a.m.*	15/25

<sup>\*</sup>Journeys leaving Shouson Hill before 10.00 a.m. and Central before 9.30 a.m. terminate at Shouson Hill Road and are not operated to and from Ocean Park

An empty despatch will depart from Glendale, Deep Water Bay Drive at 8.00 a.m. on Mondays to Saturdays (except public holidays).

Additional journeys may be operated to meet passenger demands.

#### Faretable

		Outv	vara				Inward	
Ocean	Park/Sh	ouson H	i11		Central			
\$7.50	Wong	Nai Chu	ng Gap l	Road	\$7.50	Wan C	hai Roa	1
	\$5.00	Sing W	oo Roa	ď	\$7.50	\$6.00	Tai Ha	ng Road/
<b>\$7.50</b>	\$5.00	\$4.00	Morris	on Hill Road			Wong	Nai Chung
\$7.50	\$5.00	\$4.00	\$2.00	Central			Gap Re	oad junction
					\$7.50	\$6.00	\$5.00	OceanPark/
					7			Shouson Hill

(\$2.00 from Wong Chuk Hang Road to Ocean Park)

Journey time

## Hong Kong Island Green Minibus Route No. 7

Route-8.6 km

Mount Nicholson Gap to Central (Star Ferry): via Mount Nicholson Road, Stubbs Road, \*(Tai Hang Road, Blue Pool Road, Sing Woo Road, King Kwong Street, Shan Kwong Road, Wong Nai Chung Road, Morrison Hill Road, Wan Chai Road, Fleming Road, Hennessy Road, Luard Road, Gloucester Road, Harcourt Road, Cotton Tree Drive slip-road, Cotton Tree Drive, flyover, Queensway), Queen's Road Central, Pedder Street, Connaught Road Central and Edinburgh Place.

Central (Star Ferry) to Mount Nicholson Gap: via Edinburgh Place, Connaught Road Central, Harcourt Road, Cotton Tree Drive slip-road, Queensway, Rodney Street, Drake Street, Tamar Street, Queensway, Hennessy Road, Fenwick Street, Johnston Road, Wan Chai Road, Morrison Hill Road, Leighton Road, Wong Nai Chung Road, Blue Pool Road, Tai Hang Road, Stubbs Road and Mount Nicholson Road.

#### Timetable

From Mount Nicholson Gap	From Central (Star Ferry)	Frequency minutes
	Mondays to Fridays (Public Holidays excepted)	
7.30 a.m 6.40 p.m.	8.00 a.m 6.10 p.m.	30/60
	Saturdays (Public Holidays excepted)	
7.30 a.m. – 1.10 p.m.	8.00 a.m. – 1.40 p.m.	30/60

\*Journeys departing from Mount Nicholson Gap at 7.30 a.m., 8.00 a.m., 8.30 a.m., 5.10 p.m. and 5.40 p.m. are operated via Coombe Road, Magazine Gap Road, Garden Road, Lower Albert Road, Ice House Street.

#Last journey from Mount Nicholson Gap is operated via Blue Pool Road, Ventris Road, Broadwood Road, Link Road, Caroline Hill Road and Leighton Road to terminate at Causeway Bay (Yun Ping Road).

## Faretable

Outward	Inward				
Mount Nicholson Gap	Central				
\$6.50 Stubbs Road	\$6.50 Wan Chai Road				
\$6.50 \$6.00 Sing Woo Road	\$6.50 \$6.00 Blue Pool Road				
\$6.50 \$6.00 \$4.00 Morrison Hill Road	\$6.50 \$6.00 \$3.00 Mount Nicholson				
\$6.50 · \$6.00 \$4.00 \$2.00 Central	Gap				

#### Journey time

via Happy Valley 27 minutes via Magazine Gap Road 22 minutes

## Hong Kong Island Green Minibus Route No. 8

#### Route-9.1 km

Baguio Villas (Lower) to Central (Star Ferry): via Baguio Villas (lower) access road, Victoria Road, Sasson Road, Pok Fu Lam Road, flyover, Bonham Road, Caine Road, Old Bailey Street, Hollywood Road, Wyndham Street, Lower Albert Road, Ice House Street, Queen's Road Central, Pedder Street, Connaught Road Central and Edinburgh Place.

Central (Star Ferry) to Baguio Villas (Lower): via Edinburgh Place, Connaught Road Central, Harcourt Road, Cotton Tree Drive, Upper Albert Road, Caine Road, Bonham Road, Pok Fu Lam Road, Sasson Road, Victoria Road, Baguio Villas (upper) access road, Victoria Road and Baguio Villas (lower) access road.

Timetable From Baguio Villas (Lower)	From Central (Star Ferry)	Frequency minutes	
	Mondays to Saturdays (Public Holidays excepted)		
6.30 a.m 10.30 p.m.	6.56 a.m. – 11.00 p.m.	4/30	
	Saturdays and Public Holidays		
6.30 a.m 10.30 p.m.	7.00 a.m 11.00 p.m.	15/30	

# Faretable

Outward	Inward
Baguio Villas (lower)	Central
\$6.50 Telegraph Bay	\$6.50 Caine Road
\$6.50 \$5.00 Pedder Street	\$6.50 \$5.50 Sassoon Road
\$6.50 \$5.00 \$1.00 Central	\$6.50 \$5.50 \$3.00 Victoria road
	\$6.50 \$5.50 \$3.00 \$1.00 Baguio Villas
	(lower)

Special concessionary fares will be permitted at the following sections: Central to Pok Fu Lam Road \$6.00 Telegraph Bay to Queen Mary Hospital \$3.00

Journey time

24 minutes

# Hong Kong Island Green Minibus Route No. 9

# Route-6.6 km

Central (Star Ferry) to Bowen Road (Circular): via Edinburgh Place, Connaught Road Central, Harcourt Road, Cotton Tree Drive, Garden Road, Magazine Gap Road, Bowen Road, Borrett Road, Kennedy Road, Garden Road, Queen's Road Central, Pedder Street, Connaught Road Central and Edinburgh Place.

#### Timetable

From Central (Star Ferry)	Frequency minutes
Mondays to Saturdays (Public Holidays excepted)	
7.00 a.m. – 8.20 p.m.	12/20
From Central (Star Ferry)	Frequency minutes
Sundays and Public Holidays	
7.20 a.m 7.20 p.m.	20/30

# Faretable

\$4.40 per single journey (\$0.50 per single journey from Pedder Street to Edinburgh Place)

Journey time

# Hong Kong Island Green Minibus Route No. 10

# Route--11.2 km

Causeway Bay (Lockhart Road) to Scenic Villas/Sandy Bay: via Lockhart Road, Cannon Street, Gloucester Road, Percival Street, Lockhart Road, Arsenal Street, Harcourt Road, Tamar Street, Drake Street, Rodney Street, Harcourt Road, Cotton Tree Drive slip-road, Cotton Tree Drive, Upper Albert Road, Caine Road, Bonham Road, Pok Fu Lam Road, Bisney Road, Victoria Road, \*Scenic Villa Drive, Victoria Road, Sha Wan Drive and Sandy Bay Road.

Sandy Bay to Causeway Bay (Lockhart Road): via Sandy Bay Road, Victoria Road, Consort Rise, Bisney Road, Pok Fu Lam Road, flyover, Bonham Road, Caine Road, Old Bailey Street, Hollywood Road, Wyndham Street, Lower Albert Road, Garden Road, flyover, Queensway, Rodney Street, Drake Street, Tamar Street, Queensway, Arsenal Street and Lockhart Road.

Four special despatches are arranged to depart from Bisney Road at 7.50 a.m., 8.05 a.m., 8.20 a.m. and 8.30 a.m. on Mondays to Saturdays (public holidays excepted)

#### Timetable

From Causeway Bay (Lockhart Road)	From Scenic Villas*	From Sandy Bay	Frequency minutes
	Mondays to Satur (Public Holidays ex		
6.30 a.m 9.00 p.m.	7.04 a.m 8.44 p.m.	7.10 a.m 8.50 p.m.	6/20
	Saturdays and Public	Holidays	
7.00 a.m 8.00 p.m.	7.34 a.m 7.54 p.m.	7.40 a.m 8.00 p.m.	6/20

<sup>\*</sup> Passengers may board at Scenic Villas for onward journeys beyond Sandy Bay Supplementary trips will be operated between Sandy Bay and Causeway Bay to meet passenger demand.

#### Faretable

		Qun	war <b>a</b>				inw	ara
Causev	vay Bay				Scenic	Villas/	Sandy E	Зау
\$8.00	Admir	alty MT	R Station	ħ	\$8.00	Queen	Mary H	lospital
\$8.00	\$7.50	Čaine	Road (C	aritas Centre)	\$8.00	\$6.00	Caine	Road/High Street
\$8.00	\$7.50	\$5.00	Queen	Mary Hospial			Juncti	On .
\$8.00	\$7.50	\$5.00	\$3.50	Scenic Villas/	\$8.00	\$6.00	\$5.00	Admiralty MTR
				Sandy Bay				Station
				, ,	\$8.00	\$6.00	\$5.00	\$4.00 Causeway Bay

Journey time 40 minutes

# Hong Kong Island Green Minibus Route No. 10A

#### Route-6.8 km

Central (Wellington Street) to Scenic Villas/Sandy Bay: via Wellington Street, Lyndhurst Terrace, Hollywood Road, Arbuthnot Road, Caine Road, Bonham Road, Pok Fu Lam Road, Bisney Road, Victoria Road, \*Scenic Villa Drive, Victoria Road, Sha Wan Drive and Sandy Bay Road.

Sandy Bay to Central (Wellington Street): via Sandy Bay Road, Victoria Road, Consort Rise, Bisney Road, Pok Fu Lam Road, flyover, Bonham Road, Caine Road, Old Baily Street, Hollywood Road, Wyndham Street and Wellington Street.

$\tau$	imete	ahla

From Central (Wellington Street)

From Scenic Villas\*

From Sandy Bay

Frequency minutes

Mondays to Saturdays (Public Holidays excepted)

8.00 a.m. - 8.00 p.m.

8.00 a.m. - 8.00 p.m.

8.06 a.m. - 8.06 p.m.

10/15

\*Passengers may board at Scenic Villas for onward journeys beyond Sandy Bay

#### Faretable

Outward

Inward

	gton Stre					Sandy Bay Road/High Street
	Caine I \$5.00		Mary Hospital	\$0.00	Junctio	
\$6.00	\$5.00	\$3.50	Scenic Villas/ Sandy Bay	\$6.00	\$5.00	Wellington Street

Journey time 25 minutes

# Hong Kong Island Green Minibus Route No. 11

# Route-13.9 km

Tin Wan (Ka Wo Street) to Causeway Bay (Jaffe Road): via Ka Wo Street, Hing Wo Street, Shek Pai Wan Road, Tin Wan Street, Tin Wan Hill Road, Aberdeen Praya Road, Shek Pai Wan Road, Wah Fu Road, Wah Lam Path, Wah King Street, Wah Lok Path, Wah Fu Road, Shek Pai Wan Road, Victoria Road, Bisney Road, Consort Rise, Bisney Road, Pok Fu Lam Road, Third Street, Western Street, High Street, Eastern Street, Hospital Road, Caine Road, Old Bailey Street, Hollywood Road, Wyndham Street, Lower Albert Road, Garden Road, flyover, Queensway, Rodney Street, Drake Street, Tamar Street, Queensway, Arsenal Street, Lockhart Road, Cannon Street and Jaffe Road.

Causeway Bay (Jaffe Road) to Tin Wan (Ka Wo Street): via Jaffe Road, Percival Street, Lockhart Road, Luard Road, Gloucester Road, Harcourt Road, Tamar Street, Drake Street, Rodney Street, Harcourt Road, Cotton Tree Drive slip-road, Cotton Tree Drive, Upper Albert Road, Caine Road, Bonham Road, Pok Fu Lam Road, Bisney Road, Victoria Road, Shek Pai Wan Road, Wah Fu Road, Wah Lam Path, Wah Fu Road, Shek Pei Wan Road, Tin Wan Street and Ka Wo Street.

#### Timetable

From Tin Wan (Ka Wo Street)

From Causeway Bay (Jaffe Road)

Frequency minutes

Daily

6.40 a.m. - 8.00 p.m.

7.32 a.m. - 8.00 p.m.

15

#### Faretable

# Outward

# Inward

Tin Wa	₽D				Causev	vay Bay		
\$7.50	Queen	Mary H	ospital		\$7.50	Caine:	Road (C	aritas Centre)
\$7.50	\$6.00	Caine	Road/Hi	gh Street	\$7.50	\$5.00	Queen	Mary Hospital
		junctio		<b>-</b>	\$7.50	\$5.00	\$3.50	Tin Wan
\$7.50	\$6.00	\$5.00	Admir	alty MTR Station				
\$7.50	\$6.00	\$5.00	\$4.00	Čauseway Bay				

# Journey time

# Hong Kong Island Green Minibus Route No. 12

# Route-6.2 km

Kwun Lung Lau to Sai Ying Pun (Circular): via Lung Wah Street, Smithfield, Forbes Street, Davis Street, Belcher's Street, Queen's Road West, Hill Road, Des Voeux Road West, Centre Street, Connaught Road West, Western Street, High Street, Eastern Street, Second Street, Centre Street, Queen's Road West, Belcher's Street, Smithfield and Lung Wah Street.

Timetable

From Kwun Lung Lau	Frequency minutes	
Mondays to Saturdays (Public Holidays excepted)		
6.40 a.m 11.30 p.m.	6/10	
Sundays and Public Holidays		
7.00 a.m 11.30 p.m.	7/10	

Additional journeys may be operated between Kwun Lung Lau and Ka Wai Man Road via Victoria Road to meet passenger demands.

# Faretable

\$2.80 per single journey (From Kwun Lung Lau to Second Street \$2.80) (From Second Street to Kwun Lung Lau \$2.80) (From Smithfield to Kwun Lung Lau \$1.70)

Journey time 30 minutes

# Hong Kong Island Green Minibus Route No. 13

# Route-5 km

Ka Wai Man Road to Sai Ying Pun (Circular): via Ka Wai Man Road, Victoria Road, Cadogan Street, Catchick Street, Davis Street, Hau Wo Street, Smithfield, Pokfield Road, Pok Fu Lam Road, Queen's Road West, Belcher's Street, Victoria Road and Ka Wai Man Road.

# Timetable

From Ka Wai Man Road	Frequency minutes
Mondays to Saturdays (Public Holidays excepted)	
6.35 a.m. – 11.35 p.m.	6/10
Sundays and Public Holidays	
6.35 a.m 11.35 p.m.	10

Additional journeys may be operated between Kai Wai Man Road and Kwun Lung Lau via Smithfield and Lung Wah Street to meet passenger demands.

# Faretable

\$2.30 per single journey

Journey time 24 minutes

# Hong Kong Island Green Minibus Route No. 14M

#### Route-6.6 km

Causeway Bay (Pak Sha Road) to Moorsom Road (Circular): via Pak Sha Road, Lee Garden Road, Hysan Avenue, Sunning Road, Leighton Road, Caroline Hill Road, Link Road, Broadwood Road, Tai Hang Road, Tai Hang Drive, Chun Fai Road, Moorsom Road, Perkins Road, #(Purves Road, Wilson Road, Cooper Road, Creasy Road, Perkins Road), Tai Hang Road, Broadwood Road, \*(Link Road, Caroline Hill Road), Leighton Road, Yun Ping Road and Pak Sha Road.

Short-working Circular journeys are operated between Causeway Bay and Villa Lotto at a 15-minute frequency from 7.45 a.m. to 9.00 a.m. and from 11.30 a.m. to 12.30 p.m. on Mondays to Saturdays (public holidays excepted) and between Causeway Bay and Villa Rocha from 7.45 a.m. to 7.30 p.m. daily.

Special despatches will depart from 8-10 Chun Fai Road to Causeway Bay from 8.10 a.m. to 8.38 a.m. at a 7-minutes headway on Mondays to Saturdays (public holidays excepted).

#Short-working journeys omitting Purves Road, Wilson Road, Cooper Road, Creasy Road and Perkins Road are operated to meet passengers demand.

\*During football matches, journeys are operated via Wong Nai Chung Road and Morrison Hill Road to Leighton Road instead.

#### Timetable

From Causeway Bay (Pak Sha Road)	Frequency minutes
Mondays to Saturdays (Public Holidays excepted)	
7.00 a.m. – 11.30 p.m.	3/10
Sundays and Public Holidays	
7.30 a.m 11.30 p.m.	10

Faretable

\$3.30 per single journey (\$2.80 from Broadwood Road to Causeway Bay)

Journey time

25 minutes

# Hong Kong Island Green Minibus Route No. 15

# Route-4.1 km

Stanley Village to Stanley Fort: via Stanley Beach Road, Stanley Village Road, Wong Ma Kok Road and Stanley Fort access road.

Stanley Fort to Stanley Village: via Stanley Fort access road, Wong Ma Kok Road, Stanley Village Road, Stanley Mound Road and Stanley Beach Road.

Timetable

From Stanley Village

From Stanley Fort

Frequency minutes

Mondays to Saturdays
(Public Holidays excepted)

6.10 a.m. - 10.20 p.m.

6.30 a.m. - 10.40 p.m.

5/60

Additional journeys may be operated to meet passenger demand.

Additional trips will be operated from Stanley Fort at 12.00 noon and 12.10 p.m. every Saturday except public holidays.

Faretable

\$3.20 per single journey

Journey time

12 minutes

# Hong Kong Island Green Minibus Route No. 16A

Route-4.2 km

Stanley Village to Ma Hang (Circular): via Stanley Beach Road, Stanley Village Road, Stanley Cap Road, Chung Hom Kok Road, Cape Road, Ma Hang Estate access road, Cape Road, Chung Hom Kok Road, Stanley Cap Road, Stanley Village Road and Stanley Beach Road.

m		

From Ma Hang	From Stanley Village	Frequency minutes
	Daily	
6.00 a.m 10.00 p.m.	6.40 a.m. – 10.50 p.m.	30

Faretable

\$2.50 per single journey

Journey time 10 minutes

# Hong Kong Island Green Minibus Route No. 16M

Route-14.3 km

MTR Chai Wan Station to Stanley Village/Ma Hang/Chung Hom Kok: via MTR Chai Wan Station, Kut Shing Street, Chai Wan Road, Wan Tsui Road (eastern section), Lin Shing Road, Cape Collinson Road, Shek O Road, Tai Tam Road, Stanley Village Road, Stanley Beach Road, Stanley Village Road, Stanley Gap Road, Chung Hom Kok Road, Cape Road, Ma Hang Estate access road, Cape Road and Chung Hom Kok Road.

Chung Hom Kok/Ma Hang/Stanley Village to MTR Chai Wan Station: via Chung Hom Kok Road, Cape Road, Ma Hang Estate access road, Cape Road, Chung Hom Kok Road, Stanley Gap Road, Stanley Village Road, Stanley Beach Road, Stanley Village Road, Tai Tam Road, Chai Wan Road, Island Eastern Corridor slip-road, Ning Foo Street and MTR Chai Wan Station.

# Timetable

From MTR Chai Wan Station	From Chung Hom Kok/ Ma Hang/Stanley Village	Frequency minutes
	Daily	
6.30  a.m. - 11.00  p.m.	7.00 a.m 11.30 p.m.	15/30

A short working service may be operated between MTR Chai Wan Station and Stanley Village to meet passenger demand.

On Saturdays, Sundays and public holidays, a short working service is operated between MTR Chai Wan Station and Turtle Cove according to the following time table:

From MTR Chai Wan Station	From Turtle Cove Frequency minutes
	Saturdays
1.00 p.m 7.45 p.m.	1.15 p.m. – 8.00 p.m.
Si	ındays and Public Holidays
10.00 a.m. – 7.45 p.m.	10.15 a.m. – 8.00 p.m.
Faretable	
Outward	Inward
MTR Chai Wan Station \$4.00 Tai Tam Gap \$5.00 \$4.00 Stanley Village \$7.00 \$4.00 \$2.50 Chung Hon Ma Hang	Chung Hom Kok/Ma Hang \$2.50 Stanley Village \$4.00 \$4.00 Tai Tam Gap a Kok/ \$7.00 \$5.00 \$4.00 MTR Chai Wan Station

Journey time 32 minutes

# Hong Kong Island Green Minibus Route No. 18M

Route-4.7 km

MTR Chai Wan Station to Cape Collinson (Correctional Institution): via MTR Chai Wan Station, Kut Shing Street, Chai Wan Road, Wan Tsui Road (eastern section), Lin Shing Road, Cape Collinson Road and Cape Collinson Correctional Institution access road.

Cape Collinson (Correctional Institution) to MTR Chai Wan Station: via Cape Collinson Correctional Institution access road, Cape Colinson Road, Lin Shing Road, Wan Tsui Road (eastern section), Chai Wan Road, Island Eastern Corridor slip-road, Ning Foo Street and MTR Chai Wan Station.

# Timetable

From MTR Chai Wan Station	(Correctional Institution)		
Daily			
7.55 a.m.	8.15 a.m.		
10.00 a.m.	10.20 a.m.		
11.30 a.m.	11.50 a.m.		
12.15 p.m.	12.35 p.m.		
2.00 p.m.	2.20 p.m.		
4.45 p.m.	5.00 p.m.		
6.15 p.m.	6.35 p.m.		

From Cane Collinson

Additional journeys may be operated to meet passenger demands.

Faretable

\$4.00 per single jouney

Journey time

# Hong Kong Island Green Minibus Route No. 20

Route--5 km

Chai Wan Ferry to Sai Wan Ho Ferry: via Chai Wan Ferry concourse, Sheung On Street, Chai Wan Road, Shau Kei Wan Road, Holy Cross Path, Sai Wan Ho Street, Tai Lok Street, Tai Hong Street, Lei King Road, Tai On Street and Sai Wan Ho Ferry concourse.

Sai Wan Ho Ferry to Chai Wan Ferry: via Sai Wan Ho Ferry concourse, Tai On Street, Shau Kei Wan Road, Chai Wan Road, Wing Tai Road and Chai Wan Ferry concourse.

Timetable

From Chai Wan Ferry From Sai Wan Ho Ferry Frequency

Mondays to Fridays (Public Holidays excepted)

6.00 a.m. - 11.30 p.m. 6.20 a.m. - 11.40 p.m. 4/15

Saturdays, Sundays and Holidays

6.00 a.m. – 12.30 a.m. 6.20 a.m. – 12.45 a.m. 5/15

Journeys may be extended to and from Chai Wan East via Sheung On Street, Fung Yip Street, Sun Yip Street and Chai Wan Road to meet passenger demands.

Faretable

\$3.20 per single jouney

Journey time

19 minutes

# Hong Kong Island Green Minibus Route No. 20M

Route-3.3 km

Chai Wan Ferry to Hing Man Estate: via Chai Wan Ferry concourse, Sheung On Street, Chai Wan Road, Island Eastern Corridor slip-road, Ning Foo Street, MTR Chai Wan Station, Kut Shing Street, Chai Wan Road, Tai Tam Road and Hing Man Estate access road.

Hing Man Estate to Chai Wan Ferry: via Hing Man Estate access road, Tai Tam Road, Chai Wan Road, Island Eastern Corridor slip-road, Ning Foo Street, MTR Chai Wan Station, Kut Shing Street, Chai Wan Road, Wing Tai Road and Chai Wan Ferry concourse.

Timetable

From Chai Wan Ferry

From Hing Man Estate

Frequency minutes

Daily

6.15 a.m. - 12.35 a.m.

6.30 a.m. - 12.15 a.m.

4/15

Journeys amy be extended to and from Chai Wan East via Sheung On Street, Fung Yip Street, Sun Yip Street and Chai Wan Road to meet passenger demands.

Additional short-working journeys may be operated between Chai Wan MTR Station and Hing Man Estate and between Chai Wan MTR Station and Chai Wan Ferry to meet passenger demands.

Faretable

\$2.30 per single jouney

Journey time

# Hong Kong Island Green Minibus Route No. 21A

#### Route-3.6 km

Causeway Bay (Lan Fong Road) to Lai Tak Tsuen (Circular): via Lan Fong Road, Yun Ping Road, Pak Sha Road, Lee Garden Road, Hysan Avenue, Sunning Road, Leighton Road, Pennington Street, Yee Wo Street, Tung Lo Wan Road, Tai Hang Road, Lai Tak Tsuen Road, Tai Hang Road, Tung Lo Wan Road, Moreton Terrace, Causeway Road, Leighton Road, Yun Ping Road, Pak Sha Road, Lee Garden Road and Lan Fong Road.

#### Timetable

From Causeway Bay	Frequency minutes
Daily	
8.00 a.m 9.00 p.m. 9.00 p.m 11.30 p.m.	5/6 7/10

Faretable

\$2.30 per single jouney

Journey time

13 minutes

# Hong Kong Island Green Minibus Route No. 21M

#### Route-6.2 km

Causeway Bay (Lan Fong Road) to Tai Hang Drive (Circular): via Lan Fong Road, Yun Ping Road, Pak Sha Road, Lee Garden Road, Hysan Avenue, Sunning Road, Leighton Road, Pennington Street, Yee Wo Street, Tung Lo Wan Road, Tai Hang Road, Lai Tak Tsuen Road, Tai Hang Road, Fuk Kwan Avenue, Tai Hang Road, Tung Lo Wan Road, Moreton Terrace, Causeway Road, Leighton Road, Yun Ping Road, Pak Sha Road, Lee Garden Road and Lan Fong Road,

# Timetable

From Causeway Bay	Frequency minutes
Mondays to Saturdays (Public Holidays excepted)	
6.30 a.m. – 11.30 p.m.	5/15
Sundays and Public Holidays	
7.00 p.m. – 11.30 p.m.	5/6

Faretable

\$2.80 per single jouney

Journey time

18 minutes

# Hong Kong Island Green Minibus Route No. 22

#### Route-9.4 km

Pok Fu Lam Gardens to Central (Star Ferry): via Claymore Avenue, \*(Chi Fu Road, (southern interchange)), Pok Fu Lam Road, flyover, Bonham Road, Caine Road, Old Bailey Street, Hollywood Road, Wyndham Street, Lower Albert Road, Garden Road, flyover, Cotton Tree Drive slip-road, Lambeth Walk, Chater Road, Jackson Road, Connaught Road Central and Edinburgh Place.

Central (Star Ferry) to Pok Fu Lam Gardens: via Edinburgh Place, Connaught Road Central, Harcourt Road, Cotton Tree Drive slip-road, Cotton Tree Drive, Upper Albert Road, Caine Road, Bopham Road, Pok Fu Lam Road, \*(Chi Fu Road – southern interchange) and Claymore Avenue.

# Timetable

From Pok Fu Lam Gardens	From Central (Star Ferry)	Frequency minutes
	Mondays to Saturdays (Public Holidays excepted)	
6.25 a.m 11.29 p.m.	6.50 a.m 11.57 midnight	4/10
	Sundays and Holidays	
6.55 a.m 11.28 p.m.	7.30 a.m 11.58 midnight	4/10

<sup>\*</sup>Journeys leaving Pok Fu Lam Gardens from 9.45 a.m. and Central from 9.50 a.m. on Mondays to Saturdays and all journeys on Sundays and public holidays are extended to Chi Fu Fa Yuen via Chi Fu Road.

# Faretable

Outward	Inward
Pok Fu Lam Gardens	Central
\$6.00 Po Fu Lam Road	\$6.00 Caine Road
(Queen Mary Hospital)	(Caritas Centre)
\$6.00 \$4.50 Pok Fu Lam Road	\$6.00 \$4.50 Pok Fu Lam Road
(Chui Sheung School)	(Queen Mary Hospital)
\$6.00 \$4.50 \$4.00 Central	\$6.00 \$4.50 \$3.00 Pok Fu Lam Gardens

Journey time 29 minutes

# Hong Kong Island Green Minibus Route No. 23

# Route-11.3 km

Kennedy Town (Hau Wo Street) to Pok Fu Lam (Circular): via Hau Wo Street, Smithfield, Pokfield Road, Pok Fu Lam Road, (northern interchange), Chi Fu Road, (southern interchange), Pok Fu Lam Road, Shek Pai Wan Road, Wah Fu Road, Wah Lam Path, Wah Lok Path, Shek Pai Wan Road, Pok Fu Lam Road, (southern interchange), Chi Fu Road, flyover (northern interchange), Pok Fu Lam Road, Pokfield Road, Smithfield, Forbes Street, Davis Street, Belcher's Street, Cadogan Street, Catchick Street, Davis Street and Hau Wo Street.

#### Timetable

From Kennedy Town (Hau Wo Street)	Frequency minutes
Mondays to Saturdays (Public Holidays excepted)	
5.45 a.m. – 11.00 p.m.	4/5
Sundays and Public Holidays	
7.00 p.m 11.00 p.m.	4/5

# Faretable

\$4.30 per single journey

(\$3.00 per single journey from Queen Mary Hospital to Wah Fu Estate or Kennedy Town; and \$3.00 per single journey between Chi Fu Fa Yuen and Wah Fu Estate)

# Journey time

# Hong Kong Island Green Minibus Route No. 24A

Route-6.7 km

MTR Admiralty Station to Shiu Fai Terrace (Circular): via Drake Street, Rodney Street, Harcourt Road, Cotton Tree Drive slip-road, Queensway, Hennessy Road, Fenwick Street, Johnston Road, Lee Tung Street, Queen's Road East, Stubbs Road, Shiu Fai Terrace, Stubbs Road, Queen's Road East, Tai Wong Street East, †Luard Road, Gloucester Road, Harcourt Road, Tamar Street and Drake Street.

†Journey may be extended to Arsenal Street on request of the passengers.

Timetable

From MTR Admiralty Station	Frequency minutes
Daily	
*7.00 a.m. – 10.00 a.m.	*10
4.00 p.m. – 7.30 p.m.	10

<sup>\*</sup>Journeys are extended to Lingnan College (Circular) via Stubbs Road, turnround at Lingnan College, Stubbs Road, Shiu Fai Terrace and Stubbs Road at 12-minute frequency during 7.00 a.m. to 8.00 a.m. on Mondays to Fridays (public holidays excepted)

Faretable

\$3.70 per single jouney

Journey time

28 minutes

# Hong Kong Island Green Minibus Route No. 24M

#### Route-8.1 km

Mount Butler to MTR Admiralty Station: via Mount Butler Road, Henderson Road, Perkins Road, Tai Hang Road, Stubbs Road, \*(Shiu Fai Terrace, Stubbs Road), Queen's Road East, Tai Wong Street East, Luard Road, Lockhart Road, Arsenal Street, Gloucester Road, Harcourt Road, Tamar Street and Drake Street.

MTR Admiralty Station to Mount Butler: via Drake Street, Rodney Street, Harcourt Road, Cotton Tree Drive slip-road, Queensway, Queen's Road East, Stubbs Road, \*(Shiu Fai Terrace, Stubbs Road), Tai Hang Road, Perkins Road, Henderson Road and Mount Butler Road.

\*During 7.00 a.m. to 10.00 a.m. and 4.00 p.m. to 7.00 p.m., journeys omit Shiu Fai Terrace.

#### Timetable

From Mount Butler	From MTR Admiralty Station	Frequency minutes
	Mondays to Saturdays (Public Holidays excepted)	
6.30 a.m. – 10.30 p.m.	7.00 a.m. – 11.00 p.m.	12/20
	Sundays and Public Holidays	
6.30 a.m 10.30 p.m.	7.00  a.m. - 11.00  p.m.	15/20

Frequency

# Faretable

Outward		Inward					
Mount	Butler			MTR Admiralty Station		n	
\$5.00	Tai Ha	ng Road	/upper Blue Pool	\$5.00	Wan C	hai Mar	ket
		unction		\$5.00	\$3.40	Tai Ha	ing Road/upper Blue
			hai Market				load juction
\$5.00	\$3.40	\$2.80	MTR Admiralty Station	\$5.00	\$3,40	\$2.80	Mount Butler

Journey time 23 minutes

# Hong Kong Island Green Minibus Route No. 25

# Route-7 km

Upper Braemar Hill to MTR Admiralty Station: via Braemar Hill Bus Terminus, Braemar Hill Road, Cloud View Road, Yee King Road, Lai Tak Tsuen Road, Tai Hang Road, Tung Lo Wan Road, Moreton Terrace, Causeway Road, Leighton Road, Yun Ping Road, Kai Chiu Road, Russeil Street, Percival Street, Leighton Road, Morrison Hill Road, Wan Chai Road, Fleming Road, Lockhart Road, †Luard Road, Gloucester Road, Harcourt Road, Tamar Street and Drake Street.

MTR Admiralty Station to Upper Braemar Hill: via Drake Street, Rodney Street, Harcourt Road, Cotton Tree Drive slip-road, Queensway, Hennessy Road, Fleming Road, Wan Chai Road, Morrison Hill Road, Leighton Road, Hysan Avenue, Sunning Road, Leighton Road, Pennington Street, Yee Wo Street, Tung Lo Wan Road, Tai Hang Road, Lai Tak Tsuen Road, Yee King Road, Cloud View Road, Braemar Hill Road, Hau Yuen Path and Braemar Hill Bus Terminus.

†Journey may be extended to Arsenal Street on request of the passengers.

~	im	- 4 -	. Е. 3	۱.

From Upper Braemar Hill

minutes	2 TOTA SPEZZE TEATHER GROUP OF SERVICE	Trom opper Bruenas IIII
	Mondays to Saturdays (Public Holidays excepted)	
4/10	6.50 a.m 12.00 midnight	6.20 a.m 11.30 p.m.
	Sundays and Public Holidays	
10	7.40 a.m 12.00 midnight	7.00 a.m 11.30 p.m.

From MTR Admiralty Station

# Faretable

Outward	Inward
Upper Braemar Hill \$5.00 Lai Tak Tsuen \$5.00 \$2.80 MTR Admiralty Station	MTR Admiralty Station \$5.00 Leighton Centre \$5.00 \$3.40 Lai Tak Tsuen \$5.00 \$3.40 \$2.80 Upper Braemar Hill

Journey time 25 minutes

# Hong Kong Island Green Minibus Route No. 25A

Route-7.2 km

Kingsford Gardens to MTR Admiralty Station: via Tin Hau Temple Road, Po Luen Path, Tin Hau Temple Road, Braemar Hill Road, Cloud View Road, Yee King Road, Lai Tak Tsuen Road. Tai Hang Road, Tung Lo Wan Road, Moreton Terrace, Causeway Road, Leighton Road, Yun Pint Road, Kai Chiu Road, Russell Street, Percival Street, Leighton Road, Morrison Hill Road, Wan Chai Road, Fleming Road, Lockhart Road, †Luard Road, Gloucester Road, Harcourt Road, Tamar Street and Drake Street.

MTR Admiralty Station to Kingsford Gardens: via Drake Street, Rodney Street, Harcourt Road, Cotton Tree Drive slip-road, Queensway, Hennessy Road, Fleming Road, Wan Chai Road, Morrison Hill Road, Leighton Road, Hysan Avenue, Sunning Road, Leighton Road, Pennington Street, Yee Wo Street, Tung Lo Wan Road, Tai Hang Road, Lai Tak Tsuen Road, Yee King Road. Cloud View Road, Braemar Hill Road, Tin Hau Temple Road, Po Luen Path and Tin Hau Temple Road.

†Journey may be extended to Arsenal Street on request of the passengers.

and .		
Timeta.	h	io

Timetable From Kingsford Gardens	From MTR Admiralty Station	Frequency minutes
	Mondays to Saturdays (Public Holidays excepted)	
7.00 a.m. – 7.45 p.m.	7.00  a.m. - 7.45  p.m.	15/20
	Sundays and Public Holidays	
7.00 a.m. – 7.45 p.m.	7.00 a.m 7.45 p.m.	20

**Faretable** 

Outward Inward

Kingsford Gardens MTR Admiralty Station \$5.00 Lai Tak Tsuen \$5.00 Leighton Centre \$5.00 \$2.80 MTR Admiralty Station \$5.00 \$3.40 Lai Tak Tsuen \$5,00 \$3,40 \$2,80 Kingsford Gardens

Journey time 28 minutes

# Hong Kong Island Green Minibus Route No. 25M

Route-10.1 km

Upper Braemar Hill to MTR Quarry Bay Station (Circular): via Braemar Hill Bus Terminus, Braemar Hill Road, Cloud View Road, Tin Hau Temple Road, Pak Fuk Road, Healthy Street Central, Tsat Tsz Mui Road, Tin Chiu Street, Marble Road, Shu Kuk Street, Java Road, King's Road, Model Lane, Tsat Tsz Mui Road, Healthy Street West, Pak Fuk Road, Tin Hau Temple Road, Cloud View Road, Braemar Hill Road, Hau Yuen Path and Braemar Hill Bus Terminus.

Timetable

From Upper Braemar Hill

Frequency minutes

Mondays to Saturdays (Public Holidays excepted)

7.00 a.m. - 11.00 p.m.

Faretable

\$3.50 per single journey

Journey time

26 minutes

# Hong Kong Island Green Minibus Route No. 27

Route-3 km

Ap Lei Chau (Wai Fung Street) to Aberdeen (Sai On Street): via Wai Fung Street, Ap Lei Chau Main Street, Lee Chi Road, Ap Lei Chau Bridge Road, Aberdeen Praya Road, flyover, Aberdeen Main Road, Lok Yeung Street, Chengtu Road and Sai On Street.

Aberdeen (Sai On Street) to Ap Lei Chau (Wai Fung Street): via Sai On Street, Tung Sing Road, Lok Yeung Street, Chengtu Road, Nam Ning Street (northern section), Fung Tin Street, Aberdeen Main Road (eastbound), Aberdeeen Praya Road, Ap Lei Chau Bridge Road, Lee Chi Road, Ap Lei Chau Main Street, Ping Lan Street, San Shi Street and Wai Fung Street.

#### Timetable

From Ap Lei Chau (Wai Fung Street)

From Aberdeen (Sai On Street)

5.00 a.m. - 12.16 a.m.

Frequency minutes

Daily

5.10 a.m. - 12.06 a.m.

4/20

\*Journeys are extended to Ap Lei Chau Estate as an all night Circular service with a single terminal point in Aberdeen via Aberdeen Praya Road, Ap Lei Chau Bridge Road, Lee Chi Road, Ap Lei Chau Main Street, Ping Lan Street, San Shi Street, Wai Fung Street, Ap Lei Chau Main street, Lee Chi Road, Ap Lei Chau Bridge Road, Ap Lei Chau Estate, Ap Lei Chau Bridge Road and Aberdeen Praya Road at a 20-minutes frequency during 12.30 a.m. to 4.40 a.m. (journey distance: 7.2 km; journey time: 17 minutes).

Faretable

\$2.50 per single journey

\*\$3.00 per single journey on all night service

Journey time

7 minutes

# Hong Kong Island Green Minibus Route No. 28

Route-14.7 km

Baguio Villas (upper) to Causeway Bay (Yun Ping Road): via Baguio Villas (upper) access road, Victoria Road, Sassoon Road, Pok Fu Lam Road, flyover, Bonham Road, Caine Road, Old Bailey Street, Hollywood Road, Wyndham Street, Lower Albert Road, Ice House Street, \*(Chater Road, Murray Road, service road off Queensway), Cotton Tree Drive slip-road, Cotton Tree Drive, Kennedy Road, Queen's Road East, Morrison Hill Road, Leighton Road, Hysan Avenue and Yun Ping Road.

\*When Chater Road/Ice House Street pedestrian precinct is in force during 7.00 a.m. to 12.00 midnight on Sundays and public holidays, journeys are diverted via Queen's Road Central, Pedder Street, Connaught Road Central and Harcourt Road.

Causeway Bay (Yun Ping Road) to Baguio Villas (upper): via Yun Ping Road, Pak Sha Road, Lee Garden Road, Foo Ming Street, Percival Street, Leighton Road, Morrison Hill Road, Queen's Road East, Kennedy Road, Upper Albert Road, Caine Road, Bonham Road, Pok Fu Lam Road, Sassoon Road, Victoria Road, Baguio Villas (lower) access road, Victoria Road and Baguio Villas (upper) access road.

Timetable From Baguio Villas (upper)	From Causeway Bay (Yun Ping Road)	Frequency minutes
	Mondays to Saturdays (Public Holidays excepted)	
6.15 a.m. – 10.20 p.m.	7.10 a.m. – 11.30 p.m.	5/15
	Sundays and Public Holidays	
7.00 a.m. – 10.15 p.m.	7.45 a.m. – 11.00 p.m.	15
Faretable		

		Outw	ard				Inwa	urd		
Baguio	Villas (1	upper)			Causev	ray Bay				
\$7.00			ligh Street junc	ction	\$7.00	Upper.	Albert F	toad		
\$7.00	\$5.00		Barracks		\$7.00	\$5.50	Bonha	m Road	/	
\$7.00	\$5.00	\$4.50	Causeway Bay	7			Seymo	ur Road	d juncti	on
					\$7.00	\$5.50	\$4.50	Baguio	Villas (	(lower)
					\$7.00	\$5.50	\$4.50	\$4.00	Sassoc	n Road
					\$7.00	\$5.50	\$4.50	\$4.00	\$3.00	Baguio
										Villas
										(upper)

Journey time 42 minutes

# Hong Kong Island Green Minibus Route No. 29

Route-3.1 km

Ap Lei Chau Estate to Wong Chuk Hang (Heung Yip Road): via Ap Lei Chau Bridge Road, Wong Chuk Hang Road, Oceanarium interchange and Heung Yip Road.

Wong Chuk Hang (Heung Yip Road) to Ap Lei Chau Estate: via Heung Yip Road, Wong Chuk Hang Road and Ap Lei Chau Bridge Road.

Timetable From Wong Chuk Hang From Ap Lei Chau Estate (Heung Yip Road) Frequency minutes Daily 6.00 a.m. - 11.45 p.m. 5.15 a.m. - 12.00 midnight 10/15

Journeys may be extended to Grantham Hospital and additional journey may be operated to meet passenger demand.

Faretable

\$3.00 per single journey

Journey time 8 minutes

# Hong Kong Island Green Minibus Route No. 29A

Route-5.2 km

Ap Lei Chau Estate to Ocean Park (Tai Shue Wan): via Ap Lei Chau Bridge Road, \*(Lee Chi Road, Ap Lei Chau Main Street, Ping Lan Street, San Shi Street, Wai Fung Street, Ap Lei Chau Main Street, Lee Chi Road, Ap Lei Chau Bridge Road), Wong Chuk Hang Road, Oceanarium interchange, Heung Yip Road, Nam Long Shan Road, Shum Wan Road, Shum Wan Pier Drive, Shum Wan Road and access road to Ocean Park second entrance.

Ocean Park (Tai Shue Wan) to Ap Lei Chau Estate: via access road to Ocean Park second entrance, Shum Wan Road, Shum Wan Pier Drive, Shum Wan Road, Nam Long Shan Road, Heung Yin Road, Wong Chuk Hang Road, \*(Ap Lei Chau Bridge Road, Lee Chi Road, Ap Lei Chau Main Street, Ping Lan Street, San Shi Street, Wai Fung Street, Ap Lei Chau Main Street, Lee Chi Road) and Ap Lei Chau Bridge Road.

# Timetable

From Ap Lei Chau Estate	From Ocean Park (Tai Shue Wan)	Frequency minutes
	Mondays to Saturdays (Public Holidays excepted)	
8.45 a.m. – 9.30 a.m. 4.45 p.m. – 5.30 p.m.	9.05 a.m. – 9.50 a.m. 5.05 p.m. – 5.50 p.m.	45 45

# Faretable

Outward	Inward
Ap Lei Chau Estate	Tai Shue Wan/Shum Wan Pier Drive
\$3.00 Wai Fung Street	\$3.00 Heung Yip Road
\$4.50 \$3.00 Tai Shue Wan/	\$4.50 \$3.00 Ap Lei Chau Estate
Shum Wan Pier Drive	•

Journey time 14 minutes

# Hong Kong Island Green Minibus Route No. 30

Route-2.5 km

Causeway Bay (Lee Garden Road) to Happy Valley (Holly Road): via Lee Garden Road, Lan Fong Road, Yun Ping Road, Kai Chiu Road, Russell Street, Percival Street, Leighton Road, Wong Nai Chung Road, Sing Woo Road and Holly Road.

Happy Valley (Holly Road) to Causeway Bay (Lee Garden Road): via Holly Road, Hawthorn Road, Sing Woo Road, Village Road, Shan Kwong Road, \*(Yik Yam Street, Sing Woo Road, Tsoi Tak Street, Blue Pool Road, Ventris Road, Broadwood Road, Link Road, Čaroline Hill Road, Hoi Ping Road), Hysan Avenue, Yun Ping Road, Pak Sha Road and Lee Garden Road.

\*During football matches, journeys are operated via Wong Nai Chung Road, Morrison Hill Road and Leighton Road to Hysan Avenue instead.

777				7
Tii	me	217	20	50

Timetable		
From Causeway Bay	From Happy Valley	
(Lee Garden Road)	(Holly Road)	Frequency minutes
	Mondays to Saturdays (Public Holidays excepted)	
7.00 a.m 10.15 p.m.	7.15 a.m. – 10.30 p.m.	8
	Sundays and Public Holidays	
8.00 a.m. – 10.15 p.m.	8.15 a.m 10.30 p.m.	8

Faretable

\$3.00 per single journey

Journey time

13 minutes

# Hong Kong Island Green Minibus Route No. 30A

#### Route-7.1 km

Causeway Bay (Lee Garden Road) to Watford Road: via Lee Garden Road, Lan Fong Road, Yun Ping Road, Kai Chiu Road, Russell Street, Percival Street, Leighton Road, Wong Nai Chung Road, Sing Woo Road, Blue Pool Road, Tai Hang Road, Stubbs Road, Peak Road, Guildford Road and Watford Road.

Watford Road to Causeway Bay (Lee Garden Road): via Watford Road, Guildford Road, Peak Road, Stubbs Road, Tai Hang Road, Blue Pool Road, Sing Woo Road, Village Road, Shan Kwong Road, \*(Yik Yam Street, Sing Woo Road, Tsoi Tak Street, Blue Pool Road, Ventris Road, Broadwood Road, Link Road, Caroline Hill Road, Hoi Ping Road), Hysan Avenue, Yun Ping Road, Pak Sha Road and Lee Garden Road.

\*During football matches, journeys are operated via Wong Nai Chung Road, Morrison Hill Road and Leighton Road to Hysan Avenue instead.

# Timetable

From Causeway Ray

(Lee Garden Road)		From Watford Road
(Po	Mondays to Fridays ublic Holidays excepted)	
7.30 a.m.		8.00 a.m.
7,45 a.m.		8.15 a.m.
5.30 p.m.		6.00 p.m.
6.00 p.m.		6.30 p.m.
- (P:	Saturdays ublic Holidays excepted)	•
7.30 a.m.		8.00 a.m.
7.45 a.m.		8.15 a.m.
12.30 p.m.		1.00 p.m.
		-

Faretable

\$6.00 per single journey

Journey time

24 minutes

# Hong Kong Island Green Minibus Route No. 31

# Route-12.5 km

Tin Wan (Ka Wo Street) to Causeway Bay (Jaffe Road): via Ka Wo Street, Hing Wo Street, Shek Pai Wan Road, Tin Wan Street, Tin Wan Hill Road, Aberdeen Praya Road, Shek Pai Wan Road, Wan Fu Road, Wah Lam Path, Wah King Street, Wah Lok Path, Wah Fu Road, Shek Pai Wan Road, Pok Fu Lam Road, flyover, Bonham Road, Caine Road, Upper Albert Road, Garden Road, flyover, Queensway, Rodney Street, Drake Street, Tamar Street, Queensway, Arsenal Street, Lockhart Road, Cannon Street and Jaffe Road.

Causeway Bay (Jaffe Road) to Tin Wan (Ka Wo Street): via Jaffe Road, Percival Street, Lockhart Road, Arsenal Street, Harcourt Road, Tamar Street, Drake Street, Rodney Street, Harcourt Road, Cotton Tree Drive slip-road, Cotton Tree Drive, Upper Albert Road, Caine Road, Bonham Road, Pok Fu Lam Road, Shek Pai Wan Road, Wah Fu Road, Wah Lam Path, Wah Fu Road, Shek Pai Wan Road, Tin Wan Street and Ka Wo Street.

Tim	eta	ы	ó

From Tin Wan (Ka Wo Street)	From Causeway Bay (Jaffe Road)	Frequency minutes
	Daily	
6.20 a.m 11.20 p.m. *11.20 p.m 6.20 a.m.	7.07 a.m. – 12.07 a.m. *12.07 a.m. – 7.07 a.m.	5/10 20

<sup>\*</sup> All night service

# Faretable

Fareta	bie								
		Out	vard		Inward				
Tin W	an				Causer	way Bay			
\$7.50	Chi Fu	Fa Yue	o.		\$7.50	Caine	Road (C:	aritas Centre)	
\$7.50	\$6.00	Caine	Road/		\$7.50	\$5.00	Queen	Mary Hospital	
		High S	treet ju	nction	\$7.50	\$5.00	\$3.50	Tin Wan	
\$7.50	\$6.00	\$5.00	Admir	alty MTR Station					
\$7.50	\$6.00	\$5.00	\$4.00	Causeway Bay					
(\$10.5	0 per sin	gle jour	ney on a	all night service)					
Journe	y time								

# Journey time 37 minutes

# Hong Kong Island Green Minibus Route No. 32

# Route-3.9 km

Kornhill to MTR Shau Kei Wan Station: via Hong Shing Street, Hong Yue Street, Greig Road, Yau Man Street, King's Road, Shau Kei Wan Road, Factory Street, Aldrich Street and Po Man Street.

MTR Shau Kei Wan Station to Kornhill: via Mong Lung Street, Factory Street, Shau Kei Wan Road, King's Road, Greig Road, Hong Yue Street and Hong Shing Street.

# Timetable

From Kornhill Development	From MIR Shau Kei Wan Station	Frequency minutes
	Mondays to Saturdays (Public Holidays excepted)	
6.20 a.m. – 11.00 p.m.	6.35 a.m 11.15 p.m.	6/15
S	undays and Public Holidays	
6.20 a.m 11.15 p.m.	6.35 a.m 11.15 p.m.	8/15

# Faretable

		Outv	vard			Inward
Kornhi	11			MTR S	hau Kei	Wan Station
\$3.10	Nam F	ung Sun	Chuen	\$3.10	Greig 1	Road
\$3.10	\$2.50	King's	Road	\$3.10	\$2.00	Kornhill
\$3.10	\$2.50	\$2.00	MTR Shau Kei Wan			
			Station			

Journey time 14 minutes

# Hong Kong Island Green Minibus Route No. 32A

# Route-2.3 km

Mount Parker Lodge to King's Road (City Plaza) (Circular): via Mount Parket Lodge access road, Greig Road, Yau Man Street, King's Road, Hong On Street, Kornhill Road, King's Road, Greig Road and Mount Parker Lodge access road.

# Timetable

From Mount Parker Lodge	Frequency minutes		
Mondays to Saturdays			
6.48 a.m 11.46 p.m.	3/5		
Sundays and Public Holidays			
7.00 p.m. – 11.40 p.m.	4/5		

Faretable

\$2.00 per single journey

Journey time

7 minutes

# Hong Kong Island Green Minibus Route No. 33

# Route--3.73 km

Kornhill to North Point (Marble Road): via Hong Shing Street, Hong Yue Street, Greig Road, Yau Man Street, King's Road, Model Lane, Tsat Tsz Mui Road, Tin Chiu Street and Marble Road.

North Point (Marble Road) to Kornhill: via Marble Road, Shu Kuk Street, Java Road, King's Road, Greig Road, Hong Yue Street and Hong Shing Street.

#### Timetable

From Kornhill Development	From North Point (Marble Road)	Frequency minutes	
	Daily		
6.20 a.m 11.30 p.m.	6.35 a.m 11.45 p.m.	3/15	

#### Faretable

Outward	Inward
Kornhill	North Point
\$3.10 Nam Fung Sun Chuen	\$3.10 Greig Road
\$3.10 \$2.50 King's Road	\$3.10 \$2.00 Kornhill
\$3.10 \$2.50 \$2.30 North Point	

# Journey time

# Hong Kong Island Green Minibus Route No. 33M

Route-1.9 km

Kornhill Development to MTR Tai Koo Station (Circular): via Hong Shing Street, Hong Yue Street, Hong On Street, Kornhill Development Commercial II, Hong On Street, Hong Yue Street, and Hong Shing Street.

Timetable

From Kornhill Development Frequency minutes

Daily

7.30 a.m. – 11.45 p.m. 2/4

Faretable

\$2.00 per single journey

Journey time

5 minutes

# Hong Kong Island Green Minibus Route No. 35M

Route-8.2 km

Aberdeen (Nam Ning Street) to Wan Chai (Lun Fat Street): via Nam Ning Street (northern section), Fung Tin Street, Aberdeen Main Road (eastbound), Aberdeen Praya Road, Wong Chuk Hang Road, Aberdeen Tunnel, Wong Nai Chung Road, Queen's Road East, Spring Garden Lane, Johnston Road, Anton Street, Queen's Road East and Lun Fat Street.

Wan Chai (Lun Fat Street) to Aberdeen (Nam Ning Street): via Lun Fat Street, Johnston Road, Wan Chai Road, Morrison Hill Road, Wong Nai Chung Road, Aberdeen Tunnel, Wong Chuk Hang Road, Aberdeen Praya Road, flyover, Aberdeen Main Road, Lok Yeung Street, Chengtu Road, Sai On Street, Aberdeen Main Road, Aberdeen Reservoir Road, Yue Kwong Road, Aberdeen Reservoir Road, Lok Yeung Street, Chengtu Road and Nam Ning Street (northern section).

Timetable

From Aberdeen (Nam Ning Street)	From Wan Chai (Lun Fat Street)	Frequency minutes
	Daily	
6.30 a.m 10,00 p.m.	6.40 a.m. + 10.10 p.m.	4/10

Faretable

		Outw	ard .	Inward					
Nam N	ing Stre	et		Wan C	hai				
\$6.00	Wong	Chuk Ha	ng Road	\$6.00	Wan C	hai Roa	d		
\$6.00	\$4.50	Wong 1	Nai Chung Road	\$6.00	\$5.00	Morris	lliH no	Road	
\$6.00	\$4.50	\$2.00	Wan Chai	\$6.00	\$5.00	\$4.00	Aberd	een Tunnel	
							Acces	s Road (Wong	
							Chuk :	Hang)	
				\$6.00	\$5.00	\$4.00	\$2.50	Nam Ning	
								Street	

Journey time 27 minutes

# Hong Kong Island Green Minibus Route No. 36

#### Route-12.2 km

Ap Lei Chau (Ping Lan Street) to Wan Chai (Stewart Road): via Ping Lan Street, San Shi Street, Wai Fung Street, Ap Lei Chau Main Street, Lee Chi Road, Ap Lei Chau Bridge Road, \*(Ap Lei Chau Drive, Ap Lei Chau Praya Road, Ap Lei Chau Bridge Road) Wong Chuk Hang Road, Nam Fung Road, Deep Water Bay Road, Wong Nai Chung Gap Road, Stubbs Road, Queen's Road East, Morrison Hill Road, Leighton Road, Hysan Avenue, Yun Ping Road, Kai Chiu Road, Lee Garden Road, Hennessy Road, Tonnochy Road, Lockhart Road, Stewart Road.

Wan Chai (Stewart Road) to Ap Lei Chau (Ping Lan Street): via Stewart Road, Hennessy Road, Percival Street, Leighton Road, Morrison Hill Road, Queen's Road East, Stubbs Road, Wong Nai Chung Gap Road, Deep Water Bay Road, Nam Fung Road, Wong Chuk Hang Road, Ap Lei Chau Bridge Road, \*(Ap Lei Chau Drive, Ap Lei Chau Praya Road, Ap Lei Chau Bridge Road) Lee Chi Road, Ap Lei Chau Main Street and Ping Lan Street.

#### Timetable

From Ap Lei Chau (Ping Lan Street)

From Wan Chai (Stewart Road)

Frequency minutes

# Daily

6.15 a.m. - 11.00 p.m.

6.45 a.m. - 11.30 p.m.

10/13

\*Additional journeys via boatyards during 7.00 a.m. to 9.00 a.m. and 4.00 p.m. to 7.00 p.m. at 20-minute headway.

#### Faretable

# Outward

Ap Lei Chau, Ping Lan Street/Boatyards \$6.00 Ap Lei Chau Bridge Road/Boatyards

\$6.00 \$5.50 Wong Chuk Hang Road house no.1

\$6,00 \$5.50 \$4.50 Nam Fung Road

\$6.00 \$5.50 \$4.50 \$4.00 Stubbs Road, Lingnan College

\$6.00 \$5.50 \$4.50 \$4.00 \$3.50 Queen's Road East, Queen Elizabeth Stadium

\$6.00 \$5.50 \$4.50 \$4.00 \$3.50 \$2.50 Wan Chai (Stewart Road)

#### Inward

Wan Chai (Steward Road)

\$6.00 Hennessy Road/Percival Street Junction

\$6.00 \$5.50 Queen's Road East/Stubbs Road Junction

\$6.00 \$5.50 \$4.50 Nam Fung Road

\$6.00 \$5.50 \$4.50 \$3.50 Wong Chuk Hang Road & Boatyards

\$6.00 \$5.50 \$4.50 \$3.50 \$2.50 Ap Lei Chau (Ping Lan Street)

# Journey time

45 minutes

# Hong Kong Island Green Minibus Route No. 36A

# Route-11.5 km

Ap Lei Chau (Ping Lan Street) to Wan Chai (Stewart Road): via Ping Lan Street, San Shi Street, Wai Fung Street, Ap Lei Chau Main Street, Lee Chi Road, Ap Lei Chau Bridge Road, (westbound) Ap Lei Chau Bridge Road (eastbound), Ap Lei Chau Drive, Lee Tung Estate Road, Ap Lei Chau Drive, Ap Lei Chau Bridge Road, Wong Chuk Hang Road, Aberdeen Tunnel, Wong Nai Chung Road, Morrison Hill Road, Leighton Road, Hysan Avenue, Yun Ping Road, Kai Chiu Road, Lee Garden Road, Hennessy Road, Tonnochy Road, Lockhart Road and Stewart Road.

Wan Chai (Stewart Road) to Ap Lei Chau (Ping Lan Street): via Stewart Road, Hennessy Road, Percival Street, Leighton Road, Morrison Hill Road, Wong Nai Chung Road, Aberdeen Tunnel, Wong Chuk Hang Road, Ap Lei Chau bridge Road, Ap Lei Chau Drive, Lei Ting Estate Road. Ap Lei Chau Drive, Ap Lei Chau Bridge Road (westbound), Ap Lei Chau Bridge Road (eastbound), Lee Chi Road, Ap Lei Chau Main Street and Ping Lan Street.

From Ap Lei Chau (Ping Lan Street)

From Wan Chai (Stewart Road)

Frequency minutes

Daily

12.00 midnight ~ 5.00 a.m.

12.30 a.m. - 5.00 a.m.

15

Faretable

Outward

Inward

Ap Lei Chau \$6.50 Wong Nai Chung Road

\$6.50 \$2.50 Wan Chai

Wan Chai \$6.50 Aberdeen Tunnel Access Road

(Wong Chuk Hang) \$6.50 \$2.50 Ap Lei Chau

Journey time 31 minutes

# Hong Kong Island Green Minibus Route No. 37

Route 4.8 km

Ap Lei Chau (Ping Lan Street) to Lei Tung Estate/Ap Lei Chau Estate (Circular): via Ping Lan Street, San Shi Street, Wai Fung Street, Ap Lei Chau Main Street, Lee Chi Road, Ap Lei Chau Bridge Road (eastbound) \*(access road to boatyards), Road A, Road B, Road C, Road B, Road A, Ap Lei Chau Bridge Road (westbound), Ap Lei Chau Bridge Road (eastbound), Lee Chi Road, Ap Lei Chau Main Street and Ping Lan Street.

Timetable

From Ping Lan Street

Frequency minutes

Daily

6.00 a.m. - 11.00 p.m.

4/8

\*Additional journeys via boatyards during 7,00 a.m. to 7.00 p.m. at 30-minutes headway. Additional journeys are operated via Ap Lei Chau Estate to Lei Tung Estate (Circular) with the route no. 37A

Faretable

\$2.30 per single journey

Journey time

# Hong Kong Island Green Minibus Route No. 38

#### Route-6 km

Lei Tung Estate to Aberdeen (Sai On Street) (Circular): via Lei Tung Estate Road, Ap Lei Chau Drive, Ap Lei Chau Bridge Road, Aberdeen Praya Road, flyover, Aberdeen Main Road, Lok Yeung Street, Chengtu Road, Sai On Street, Aberdeen Main Road, Lok Yeung Street, Chengtu Road, Nam Ning Street (northern section), Fung Tin Street, Aberdeen Main Road (eastbound), Aberdeen Praya Road, Ap Lei Chau Bridge Road, Ap Lei Chau Drive and Lei Tung Estate Road.

Timetable

From Lei Tung Estate Frequency minutes

Daily

12,00 midnight - 4.45 a.m.

15

Faretable

\$3.30 per single journey

Journey time 16 minutes

# Hong Kong Island Green Minibus Route No. 39M

#### Route—14 km

Yne On Court (Ap Lei Chau) to Tin Hau MTR Station: via Yue On Court access road, Lei Tung Estate Road, Ap Lei Chau Drive, Ap Lei Chau Bridge Road, Wong Chuk Hang Road, Aberdeen Tunnel, Wong Nai Chung Road, Morrison Hill Road, Leighton Road, Pennington Street, Yee Wo Street, Causeway Road, Hing Fat Street and Tin Hau MTR Station.

Tin Hau MTR Station to Yue On Court (Ap Lei Chau): via King's Road, Ngan Mok Street, Lau Li Street, King's Road, Causeway Road, Yee Wo Street, Hennessy Road, Canal Road East, Morrison Hill Road, Wong Nai Chung Road, Aberdeen Tunnel, Wong Chuk Hang Road, Ap Lei Chau Bridge Road, Ap Lei Chau Drive, Lei Tung Estate Road, Yue On Court access road.

Timetable

From Yue On Court Shau Tin Hau MTR Station Frequency minutes

Daily

6.30 a.m. – 11.45 p.m. 6.30 a.m. – 12.00 midnight

Outward

8/12

Faretable

ORINATA								inva	ru
Yue On	Court					Tin Ha	u		
\$6.00	Wong (	Chuk Ha	ng Roa	d		\$6.00	Morris	on Hill l	Road
\$6.00	\$4.50	Aberde	en Tum	nel Access	Rozd	\$6.00	\$4.00	Wong	Chuk Hang Road
		(Wong	Chuk F	Iang)		\$6.00	\$4.00	\$2.00	Yue On Čourt
\$6.00	\$4.50	\$4.00	Wong	Nai Chun	g Road				
\$6.00	\$4.50	\$4.00	\$2.00	Tin Hau	•				

Journey time

# Hong Kong Island Green Minibus Route No. 40

Route-12.8 km

Stanley Village to Causeway Bay: via Stanley Beach Road, Stanley Village Road, Stanley Gap Road, Repulse Bay Road, Island Road, Wong Chuk Hang Road, flyover, Aberdeen Tunnel, Wong Nai Chung Road, Morrison Hill Road, Leighton Road, Pennington Street, Yee Wo Street, Hennessy Road, Canal Road East and Tang Lung Street.

Causeway Bay to Stanley Village: via Tang Lung Street, Hennessy Road, Canal Road East, Wong Nai Chung Road, Aberdeen Tunnel, flyover, Wong Chuk Hang Road, Island Road, Repulse Bay Road, Stanley Gap Road, Stanley Village Road, Tung Tau Wan Road, Stanley Village Road, Stanley Mound Road and Stanley Beach Road.

			•	٠
Tim	e	$\alpha$	7	l

Timetable From Stanley Village	Shau Causeway Bay	Frequency minutes
	Daily	
6.30 a.m 11.45 p.m.	6.30 a.m. – 11.45 p.m.	15/20

# Faretable

		Outward			Inward
Stanley	Village	:	Cause	way Bay	y
\$8.00	Repuls	e Bay	\$8.00	Morris	on Hill Road
\$8,00	\$6.00	Wong Nai Chung Road	\$8.00	\$6.00	Aberdeen Tunnel access road
\$8.00	\$6.00	\$1.00 Causeway Bay			(Wong Chuk Hang)
		•	\$8.00	\$6.00	\$4.00 Stanley Village Road
					northern junction with
					Stanley Beach Road
			\$8.00	\$6.00	\$4.00 \$2.00 Stanley Village

Journey time 35 minutes

# Hong Kong Island Green Minibus Route No. 43M

#### Route—3 km

Fung Wah Estate to MTR Chai Wan Station (Circular): via Fung Ha Road, Fei Tsui Road, Wan Tsui Road (eastern section), Island Eastern Corridor slip road, Ning Foo Street, MTR Chai Wan Station, Kut Shing Street, Chai Wan Road, Wan Tsui Road (eastern section), Fei Tsui Road and Fung Ha Road.

#### Timetable

From Fung Wah Estate	Frequency minutes	
	Daily	
635 am - 12 15 am		5/8

Faretable

\$2.00 per single journey

Journey time

# Hong Kong Island Green Minibus Route No. 44M

#### Route-4 km

MTR Chai Wan Station to Siu Sai Wan Estate (Circular): via MTR Chai Wan Station, Kut Shing Street, Chai Wan Road, Wing Tai Road, Ka Yip Street, Sheung On Street, Chai Wan Road, Siu Sai Wan Road, Hui Tsui Street, Ming Tsui Street, Hui Tsui Street, Siu Sai Wan Road, Chai Wan Road, Island Eastern Corrider slip road, Ning Foo Street and Chai wan MTR Station.

#### Timetable

From MTR Chai Wan Station	Frequency minutes
Daily	
12.00 midnight - 6.00 a.m.	15

Faretable

\$3.00 per single journey

Journey time 15 minutes

# Hong Kong Island Green Minibus Route No. 45

#### Route-10 km

Sai Ying Pun to Star Ferry (Connaught Place) (Circular): via Connaught Place, Connaught Road Central, Harcourt Road, Cotton Tree Drive, Garden Road, Robinson Road, Park Road, Bonham Road, Hill Road, Des Voeux Road West, Centre Street, Connaught Road West, Western Street, Bonham Road, Caine Road, Old Baily Street, Hollywood Road, Wyndham Street, Ice House Street, Queen's Road Central, Pedder Street, Connaught Road Central and Connaught Place.

\*Three empty despatches are arranged to depart from Lyttelton Road at 8.10 a.m., 8.20 a.m. and 8.40 a.m. from Mondays to Saturdays (except Public Holidays) and operate via Park Road, Babington Path, Honington Road, Bonham Road, Caine Road, Old Baily Street, Hollywood Road, Wyndham Street, Ice House Street, Queen's Road Central, Peddar Street, Connaught Road Central and Connaught Place.

# Timetable

From Star Ferry (Connaught Place)	Frequency minutes
Mondays to Fridays (Public Holidays excepted)	
7.00 a.m. – 7.45 p.m.	15/30
Saturdays (Public Holidays excepted)	
7.00 a.m. – 2.00 p.m.	15/30

Faretable

\$4.80 per single journey

Journey time

# Hong Kong Island Green Minibus Route No. 45A

Route-3.8 km

Mid-Levels (Lyttelton Road) to Western District (Centre Street) (Circular): via Lyttelton Road, Breezy Path, Bonham Road, Hospital Road, Second Street, Centre Street, First Street, Western Street, Bonham Road, Park Road, Robinson Road, Oaklands Avenue and Lyttelton Road.

Timetable

From Mid-Levels (Lyttelton Road) Headway minutes

Mondays to Saturdays
(No service on Sundays and Public Holidays)

7.00 a.m. - 6.30 p.m.

12/60

Faretable

Lyttelton Road \$1.50 Centre Street -- \$3.00 Lyttelton Road

Journey time 20 minutes

# Hong Kong Island Green Minibus Route No. 47M

Route-5.1 km

Chai Wan MTR Station to Siu Sai Wan Phase 3 (Circular): via Chai Wan MTR Station, Kut Shing Street, Chai Wan Road, San Ha Street, Wing Ping Street, Chai Wan Road, Wing Tai Road, Ka Yip Street, Sheung On Street, Fung Yip Street, Sun Yip Street, Chai Wan Road, Siu Sai Wan Road, Chai Wan Road, Wing Ping Street, San Ha Street, Chai Wan Road, Island Eastern Corrider slip road, Ning Foo Street and Chai Wan MTR Station.

\*Short working journeys are operated at a 10-minutes headway between Hui Tsui Street and Chai Wan MTR Station from 7.30 a.m. to 9.00 a.m. daily.

Timetable

From Chai Wan MTR Station Frequency minutes

Daily

6.00 a.m. - 1.01 a.m. 2/15

Faretable

\$2.50 per single journey

Journey time 16 minutes

# Hong Kong Island Green Minibus Route No. 48M

# Route-2 km

Pamela Youde Hospital to Chai Wan MTR Station (Lee Chung Street): via Pamela Youde Hospital access road, Lok Man Road, Cheung Man Road, Tai Man Road, Hong Man Street, Cheung Lee Street, Kut Shing Street, Chai Wan Road, Island Eastern Corridor slip road, Ning Foo Street, Lee Chung Street.

Chai Wan MTR Station (Lee Chung Street) to Pamela Youde Hospital: via Lee Chung Street, Hong Man Street, Tai Man Street, Cheung Man Street, Lok Man Road and Pamela Youde Hospital access road.

Timetable

From Pamela Youde From Chai Wan MTR Station Frequency
Nethersole Eastern Hospital Daily

6.25 a.m. - 11.55 p.m.

6.15 a.m. - 12.00 midnight

3/10

Faretable

\$2.50 per single journey

Journey time

7.5 minutes

# Hong Kong Island Green Minibus Route No. 49M

# Route-7.1 km

Tin Hau MTR Station to Braemar Hill (Circular): via Tin Hau MTR Station, King's Road, Ngan Mok Street, Lau Li Street, King's Road, Tin Hau Temple Road, Cloud View Road, Braemar Hill Road, Hau Yuen Path, Braemar Hill Bus Terminus, Braemar Hill Road, Tin Hau Temple Road, Po Luen Path, Tin Hau Temple Road, Fortress Hill Road, Power Street, Electric Road, Tin Chong Street, King's Road, Hing Fat Street and Tin Hau MTR Station.

#### Timetable

From Tin Hau MTR Station	Frequency minutes
Mondays toSaturdays (Public Holidays excepted)	
6.30 a.m. – 11.33 p.m.	4/8
Sundays and Public Holidays	
6.30 a.m 11.30 p.m.	7/8

Journeys before 8.00 a.m. and after 9.00 p.m. are operated to omit Po Luen Path

Faretable

\$3.50 per single journey

A concessionary fare of \$3.00 is offered to Students wearing uniform.

Journey time

21 minutes

# Hong Kong Island Green Minibus Route No. 50

# Route-3.3 km

Yiu Tung Estate to Sai Wan Ho (Circular): via Yiu Hing Road, Sun Sing Street, Sai Wan Ho Street, Tai Lok Street, Tai Hong Street, Hong Cheung Street, Tai On Street, Shing On Street and Yiu Hing Road.

Timetable

From Yiu Tung Estate	Frequency minutes
Mondays to Saturdays (Public Holidays excepted)	
6.00 a.m. – 1.00 p.m.	2/5
Sundays and Public Holidays	
6.00 a.m 1.00 p.m.	4/5

Faretable

\$2.50 per single journey

Journey time 12 minutes

# Hong Kong Island Green Minibus Route No. 51

Route-2.9 km

Wah Kwai Estate to Tin Wan (Circular): via Tin Wan Praya Road, flyover, Shek Pai Wan Road, Tin Wan Street, Tin Wan Hill Road, flyover and Tin Wan Praya Road.

Timetable

From Wah Kwai Estate	Frequency minutes
Mondays to Saturdays (Public Holidays excepted)	
5.00 a.m 12.00 midnight	6/15
Sundays and Public Holidays	
5.00 a.m 12.00 midnight	8/15

Faretable

\$2.20 per single journey

Journey time

9 minutes

# Hong Kong Island Green Minibus Route No. 52

# Route-11.5 km

Aberdeen (Shek Pai Wan) to Ma Hang: via Yue Kwong Road, Aberdeen Reservoir Road, Aberdeen Main Road, Aberdeen Praya Road, Wong Chuk Hang Road, Island Road, Repulse Bay Road, Chung Hom Kok Road, Cape Road and Ma Hang Estate access road.

Ma Hang to Aberdeen (Shek Pai Wan): via Ma Hang Estate access road, Cape Road, Chung Hom Kok Road, Repulse Bay Road, Island Road, Wong Chuk Hang Road, Aberdeen Praya Road, flyover, Aberdeen Main Road, Aberdeen Reservoir Road and Yue Kwong Road.

Timetable

From Aberdeen Shau Ma Hang Estate Frequency (Yue Kwong Road) Daily

5.30 a.m. ~ 11.30 p.m.

6.00 a.m. - 12.00 midnight

8/15

# Faretable

Outward	Inward
Shek Pai Wan Estate	Ma Hang Estate
\$6.50 Wong Chuk Hang Road	\$6.50 Repulse Bay
\$6.50 \$5.50 Deep Water Bay	\$6.50 \$5.00 Deep Water Bay
\$6.50 \$5.50 \$4.50 Repulse Bay	\$6.50 \$5.00 \$4.50 Shouson Hill
\$6.50 \$5.50 \$4.50 \$3.50 Chung Hom	\$6.50 \$5.00 \$4.50 \$3.50 Wong Chuk
Kok	Hang
\$6.50 \$5.50 \$4.50 \$3.50 \$2.00 Ma Hang	\$6.50 \$5.00 \$4.50 \$3.50 \$2.50 Aberdeen
Estate	\$6.50 \$5.00 \$4.50 \$3.50 \$2.50 \$2.00
	Shek Pai
	Wan
	Estate

Special concessionary fares are permitted at the following section: Between Nam Long Hospital and Shek Pai Wan Estate - \$3.00 Shek Pai Wan Estate to Repluse Bay - \$5.00

Journey time 30 minutes

# Hong Kong Island Green Minibus Route No. 53

# Route-11.1 km

Wah Kwai Estate to Central (Pier Road): via Tin Wan Praya Road, Aberdeen Praya Road, Shek Pai Wan Road, Victoria Road, Sassoon Road, Pok Fu Lam Road, Hill Road flyover, Connaught Road West, Connaught Road Central (eastbound), Connaught Road Central (westbound), Rumsey Street and Pier Road.

Central (Pier Road) to Wab Kwai Estate: via Pier Road, Gilman Street, Connaught Road Central, Queen Victoria Street, Queen's Road Central, Queen's Road West, Pok Fu Lam Road, Second Street, Western Street, Bonham Road, Pok Fu Lam Road, Sassoon Road, Victoria Road, Shek Pai Wan Road, flyover and Tin Wan Praya Road.

# Timetable

From Wah Kwai Estate Shau Central (Pier Road)		Frequency minutes
	Mondays to Saturdays (Public Holidays excepted)	
6.30 a.m. – 11.30 p.m.	7.00 a.m 12.00 midnight	5/8
	Sundays and Public Holidays	
6.30 a.m. – 11.30 p.m.	7.00 a.m 12.00 midnight	8/10

# Faretable

		Outward	Inward
Wah K	wai Est	ate	Central (Pier Road)
\$6.50	Victor	ia Road	\$6.50 Connaught Road Central/
\$6.50	\$5.00	Pok Fu Lam Road/	Pottinger Street Junction
		Sassoon Road Junction	\$6.50 \$5.00 Queen's Road West
\$6.50	\$5.00	\$4.00 Central (Pier Road)	\$6.50 \$5.00 \$4.00 Pok Fu Lam Road/
			Sassoon Road Junction
			\$6.50 \$5.00 \$4.00 \$2.00 Wah Kwai Estate

Journey time 28 minutes

# Hong Kong Island Green Minibus Route No. 54

# Route-9 km

Pok Fu Lam (Old Pok Fu Lam Road) to Central (Ferry Piers): via Old Pok Fu Lam Road, Pok Fu Lam Road, Mount Davis Road, Victoria Road, Belcher's Street, Queen's Road West, Hill Road, Des Voeux Road West, Connaught Road West, Connaught Road Central' Queen Victoria Street, Des Voeux Road Central, Pedder Street, Connaught Place, Road D5 and Road D3.

Central (Ferry Piers) to Pok Fu Lam (Old Pok Fu Lam Road): via Road D3, Road D5, Harbour View Street, Connaught Road Central, Queen Victoria Street, Des Voeux Road Central, Pedder Street, Connaught Road Central, Jubilee Street, Queen's Road Central, Queen's Road West, Beicher's Street, Victoria Road, Mount Davis Road, Pok Fu Lam Road and Old Pok Fu Lam Road.

Timetable	
-----------	--

From Pok Fu Lam (Old Pok Fu Lam Road)	From Central (Ferry Piers)	Frequency minutes
	Mondays to Saturdays (Public Holidays excepted)	
6.30 a.m 11.00 p.m.	7.05 a.m 11.15 p.m.	15/20
	Sundays and Public Holidays	
7.00 a.m 11.00 p.m.	7.35 a.m 11.25 p.m.	15/20

# Faretable

		Qui	ward			Inwai	rd	
Old Po	k Fu La	m Road	1	Centra	ıl (Ferry	Piers)		
\$5.50	Mount	Davis I	Road	\$2.00	Des V	oeux Ros	ad Cent	tral/
	J/W V	ictoria F	Road		Queen	Victoria	Street	
\$5.50	\$4.00	Hill Re	oad J/W	\$5.50	\$5.50	Queen'	s Road	Central
		Des Vo	oeux Road West	\$5.50	\$5.50	\$4.00	Queen'	s Road West
\$5.50	\$4.00	\$3.00	Des Voeux Road Central/	\$5.50	\$5.50	\$4.00 5	\$3.00	Old Pok Fu
			Queen Victoria Street					Lam Road
\$5.50	\$4.00	\$3.00	\$2.00 Central (Freey Pier)					

Note: Old Pok Fu Lam Road, Mount Davis Road to Western District - \$3.00

Journey time 35 minutes

# Hong Kong Island Green Minibus Route No. 55

# Route--6.9 km

Queen Mary Hospital to Central (Ferry Piers): via Queen Mary Hospital access road, Pok Fu Lam Road, Third Street, Water Street, Des Voeux Road West, Connaught Road West, Connaught Road Central, Queen Victoria Street, Des Voeux Road Central, Pedder Street, Connaught Place, Road D5 and Road D3.

Central (Ferry Piers) to Queen Mary Hospital: via Road D3, Road D5, Harbour View Street, Connaught Road Central, Queen Victoria Street, Des Voeux Road Central, Pedder Street, Connaught Road Central, Jubilee Street, Queen's Road Central, Queen's Road West, Pok Fu Lam Road and Queen Mary Hospital access road.

Timetable From Queen Mary Hospital	From Central (Ferry Piers)	Frequency minutes
	Daily	
6.30 a.m 11.10 p.m.	6.55 a.m 11.25 p.m.	10/20

# Faretable

		Out	tward			Inward
Oueen	Mary H	ospital		Centra	l (Ferry	Piers)
	Po Fu		ad	\$2.00	Des Vi	eux Road Central/
	(Chiu	Sheung	School)			Victoria Street
\$5.00	\$4.00	Des V	oeux Road West	\$5.00	\$5.00	Pok Fu Lam Road
		Water				(West of University of Hong
\$5.50	\$4.00	\$3.00	Des Voeux Road Central/			Kong access road)
			Queen Victoria Street	\$5.00	\$5.00	\$3.00 Queen Mary Hospital
\$5.50	\$4.00	\$3.00	\$2.00 Central (Ferry Piers)			_
Journe	y time					

28 minutes

# Hong Kong Island Green Minibus Route No. 56

#### Route-9.2 km

Mid-levels (Robinson Road) to North Point (Marble Road): via Robinson Road, Oaklands Lane, Lyttelton Road, Park Road, Babington Path, Honiton Road, Bonham Road, Caine Road, Upper Albert Road, Garden Road, Queensway, Queen's Road East, Morrison Hill Road, Leighton Road, Pennington Street, Yee Wo Street, Causeway Road, King's Road, Ngan Mok Street, Lau Li Street, King's Road, Shell Street, Merlin Street, Electric Road, Java Road, Tin Chiu Street and Marble Road.

North Point (Marble Road) to Mid-levels (Robinson Road): via Marble Road, Kam Hong Street, King's Road, Causeway Road, #(Leighton Road, Morrison Hill Road, Queen's Road East), Queensway, Cotton Tree Drive, Garden Road, Robinson Road, Oaklands Lane, Lyttelton Road, Babington Path and Robinson Road.

#During events of road closures for race meetings and functions held at Hong Kong Stadium, journeys are operated via Causeway Road, Irving Street, Pennington Street, Yee Wo Street and Hennessy Road to Queensway instead.

~	40				т	
7	77	1	0	711	n	le

From Mid-Levels

From North Point

Frequency minutes

Mondays to Saturdays

7.00 a.m. - 7.30 p.m.

6.30 a.m. - 7.00 p.m.

12/20

(No services on Sundays and public holidays)

# Faretable

Outward
---------

Inward

North Point (Marble Road)

Mid-le	vels (Ro	binson l	Road)
\$6.00	Caine l	Road	-
\$6.00	\$5.00	Leight	on Road
\$6.00	\$5.00	\$3.00	North Point
			(Marble Road)

\$6.00 Leighton Road \$6.00 \$5.00 Queensway \$6.00 \$5.00 \$4.00 Mid-levels (Robinson Road)

Journey time

# Hong Kong Island Green Minibus Route No. 57M

Route-3 km

Shau Kei Wan MTR Station to A Kung Ngam (Circular): via Po Man Street, Mong Lung Street, Factory Street, Chai Wan Road, A Kung Ngam Road, A Kung Ngam Village Road, unnamed access road, A Kung Ngam Road, Chai Wan Road, Aldrich Street and Po Man Street.

Timetable

From Shau Kei Wan MTR Station	Frequency minutes
Daily	
7.15 a.m. – 7.45 a.m.	15/30

Faretable \$3.00 per single journey Journey time 14 minutes

#### II. KOWLOON GREEN MINIBUS ROUTES

# Kowloon Green Minibus Route No. 1

#### Route-1.9 km

Star Ferry to Tsim Sha Tsui East (Granville Square): via Salisbury Road, Science Museum Road, Granville Road, Granville Square.

Tsim Sha Tsui East (Granville Square) to Star Ferry: via Granville Road, Chatham Road South, Salisbury Road and Star Ferry Concourse.

#### Timetable

From Star Ferry	From Tsim Sha Tsui East	Frequency minutes
7.20 a.m. – 10.20 p.m.	7.30 a.m 10.30 p.m.	3/10

#### Faretable.

\$2.80 (Star Ferry to Granville Square)

\$2.50 (Granville Square to Star Ferry)\*

\*Passengers boarding between Science Museum Road and Granville Square may continue their journeys on departure from Granville Square to Star Ferry without changing vehicle and for an inclusive \$2.50 fare.

Journey time

II minutes

# Kowloon Green Minibus Route No. 2

#### Route-7.4 km

Hung Hom (Whampoa Garden) to Tat Chee Avenue (City Polytechnic): via Tak Hong Street, Hung Hom Road, Tak Man Street, Dock Street, Bulkeley Street, Marsh Street, Wuhu Street, Ma Tau Wai Road, San Lau Street, Chatham Road North, Ma Tau Wai Road, Ma Tau Chung Road, Fu Ning Street, Argyle Street, Lomond Road, Prince Edward Road West, Embankment Road, Boundary Street, Tai Hang Tung Road, Tong Yam Street, To Yuen Street and Tat Chee Avenue.

Tat Chee Avenue (City Polytechnic) to Hung Hom (Whampoa Garden): via Tat Chee Avenue, To Yuen Street, Lung Chu Street, Tai Hang Tung Road, Boundary Street, Prince Edward Road West, Ma Tau Chung Road, Ma Tau Wai Road, Chatham Road North, Pak Kung Street, Gillies Avenue North, Hok Yuen Street, Ma Tau Wai Road, Wuhu Street, Tak Man Street, Tak On Street and Tak Ting Street.

#### Timetable

From Hung Hom (Whampoa Garden)	From Tat Chee Avenue (City Polytechnic)	Frequency minutes
	Mondays to Saturdays (Public Holidays excepted)	
6.45 a.m 8.33 a.m.	6.48 a.m 8.36 a.m.	4/5
8.33 a.m 9.33 a.m.	8.36 a.m 9.36 a.m.	7/8
9.33 a.m 12.33 p.m.	9.36 a.m. – 12.36 p.m.	10
12.33 p.m. – 2.33 p.m.	12.36 p.m. – 2.36 p.m.	15
2.33 p.m. – 10.33 p.m.	2.36 p.m 10.36 p.m.	10

# Sundays and Public Holidays

7.30 a.m 10.30 a.m.	7.45 a.m. – 10.45 a.m.	12
10.30 a.m 7.30 p.m.	10.45  a.m. - 7.45  p.m.	10
7.30 p.m. – 10.00 p.m.	7.45 p.m. – 10.15 p.m.	15

Faretable

Outward

Tat Chee Avenue (City Polytechnic) \$5.00 Prince Edward Road/Junction Road \$5.00 \$2.80 Hung Hom (Whampoa Garden) Hung Hom (Whampoa Garden)

\$4.50 Ma Tau Wai Road/Ma Tau Chung
Road (Ma Tau Wai Wai Estate)

\$4.50 \$2.50 Tat Chee Avenue (City
Polytechnic)

Inward

Journey time 25 minutes

#### Kowloon Green Minibus Route No. 3

#### Route-4.2 km

Tsim Sha Tsui (Ashley Road) to Tai Tung Sun Chuen: via Ashley Road, Middle Road, Hankow Road, Peking Raod, Kowloon Park Drive, Canton Road, \*(Jordan Road, Canton Road, Public Square Street, Reclamation Street, Argyle Street, Tong Mi Road, Larch Street, Fir Street) Ivy Street, Tai Kok Tsui Street and Chung Wui Street.

Tai Tung Sun Chuen to Tsim Sha Tsui (Ashley Road): via Chung Wui Street, Lok Kwan Street, Wai On Street, Tai Kok Tsui Road, Fuk Tsun Street, Mong Kok Road, Shanghai Street, Jordan Road, Canton Road, Salisbury Road, Hankow Road, Peking Road and Ashley Road.

Timetable

From Tsim Sha Tsui (Ashley Road) From Tai Tung Sun Chuen Frequenc minute
---

6.34 a.m. - 11.32 p.m.

6.08 a.m. - 11.16 p.m.

3/12

6 vehicles are deployed to operate via Canton Road, Ferry Street, Cherry Street and Tai Kok Tsui Road on journeys to Tai Tung Sun Chuen between 7.00 a.m. and 10.00 a.m. daily at 4 minute frequency.

Faretable

Tsim Sha Tsui (Ashley Road)

\$3.40 Reclamation Street/Waterloo Road
\$3.40 \$2.20 Tai Tung Sun Chuen

Tai Tung Sun Chuen

\$3.40 Shanghai Street/Waterloo Road
\$3.40 \$2.20 Tsim Sha Tsui (Ashley Road)

Journey time 22 minutes

## Kowloon Green Minibus Route No. 5M

# Route-2.7 km

Waterloo Hill (Hok Yu Lane) to Argyle MTR Station (Circular): via Hok Yu Lane, Man Fuk Road, Man Wan Road, Man Fuk Road, Piu Ching Road, Soares Avenue, Argyle Street, Sai Yeung Choi Street South, Shantung Street, Yim Po Fong Street, Waterloo Road, Pui Ching Road, Man Fuk Road and Hok Yu Lane.

Timetable

From Waterloo Hill (Hok Yu Lane)	Frequency minutes
Mondays to Saturdays (Public Holidays excepted)	
7.00 a.m 11.02 p.m.	6/12
Sundays and Public Holidays	
7,00 a.m 11.00 p.m.	12

Faretable

\$2.30 per single journey

Journey time

20 minutes

# Kowloon Green Minibus Route No. 6

Route-4.3 km

Hung Hom (Whampoa Garden) to Tsim Sha Tsui (Ashley Road): via Tak Hong Street, Shung King Street, Hung Hom Road, Tak Man Street, Dock Street, Bulkeley Street, Ming On Street, Baker Street, Gillies Avenue South, Cheong Wan Road, Austin Road, Canton Road, Kowloon Park Drive, Salisbury Road and Hankow Road.

Tsim Sha Tsui (Ashley Road) to Hung Hom (Whampoa Garden): via Hankow Road, Peking Road, Kowloon Park Drive, Canton Road, Austin Road, Cheong Wan Road, On Wan Road, Cheong Wan Road, Gillies Avenue South, Wuhu Street Tak Man Street, Tak On Street and Tak Ting Street.

Timetable

From Hung Hom (Whampoa Garden)	From Tsim Sha Tsui (Hankow Road)	Frequency minutes
	ndays to Saturdays ic Holidays excepted)	
6.30 a.m. – 11.30 p.m.	6.45 a.m. – 11.57 p.m.	2/4
Sunday	vs and Public Holidays	
7.20 a.m 11.20 p.m.	7.30 a.m 11.58 p.m.	3/4

Faretable

\$3.80 per single journey

Journey time 24 minutes

# Kowloon Green Minibus Route No. 7

Route-10.5 km

Kowloon City (Wyler Gardens) to Tsim Sha Tsui East (Science Museum Square) (Circular): via Wai King Street, Kwei Chow Street, To Kwa Wan Road, Ma Tau Wai Road, Gillies Avenue South, San Wai Street, Chatham Road North, Chatham Road South, Cameron Road, Carnarvon Road, Nathan Road, Salisbury Road, Science Museum Road, Science Museum Road, Mody Road, Chatham Road South, Cheong Wan Road, Hong Tai Path, Hong Chong Road, Chatham Road North, Ma Tau Wai Road, Chi Kiang Street, To Kwa Wan Road, San Ma Tau Street and Wai King Street.

#### Timetable

From Kowloon City (Wyler Gardens)	Frequency minutes
Mondays to Saturdays (Public Holidays excepted)	
7.00 a.m 10.30 p.m.	7/12
Sundays and Public Holidays	
8.00 a.m 10.00 p.m.	7/12

#### Faretable |

\$4.80 per single journey
(From Kowloon City (Wyler Gardens) to Tsim Sha Tsui East (Science Museum Square) - \$4.80)
(From Tsim Sha Tsui East (Science Museum Square) to Kowloon City (Wyler Gardens) - \$4.80)

Journey time
38 minutes

# Kowloon Green Minibus Route No. 8

# Route-7.2 km

Tsim Sha Tsui (Middle Road) to Ho Man Tin Estate: via \*(Middle Road, Hankow Road, Peking Road, Ashley Road, Middle Road, Kowloon Park Drive, Salisbury Road, Chatham Road South, Cheong Wan Road, On Wan Road, Cheong Wan Road, Gillies Avenue, Wuhu Street, Ma Tau Wai Road, Fat Kwong Street, Chung Hau Street,) Fat Kwong Street, Sheung Foo Street, Sheung Shing Street, Sheung Lok Street and Sheung Wo Street.

Ho Man Tin Estate to Tsim Sha Tsui (Middle Road): via Sheung Wo Street, Sheung Lok Street, Sheung Shing Street, Sheung Foo Street, Fat Kwong Street, \*(Chung Hau Street, Fat Kwong Street, Ma Tau Wai Road, Wuhu Street, Dock Street, Bulkeley Street, Ming On Street, Baker Street, Gillies Avenue, Cheong Wan Road, On Wan Road, Cheong Wan Road, Chatham Road South, Granville Road, unnamed road, Granville Road, Chatham Road South, Salisbury Road, Nathan Road, Peking Road, Ashley Road and Middle Road.

# Timetable

From Tsim Sha Tsui	From Ho Man Tin Estate	Frequency minutes
	Mondays to Saturdays (Public Holidays excepted)	
7.00 a.m 11.36 p.m.	6.30 a.m 11.30 p.m.	4/8
	Sundays and Public Holidays	
8.30 a.m. – 10.30 a.m.	8.00 a.m. – 10.00 a.m.	10

\*Journeys are operated between Chung Hau Street and Tsim Sha Tsui (Middle Road) with 7 vehicles between 7.00 a.m. and 10.02 a.m. daily (except Sundays and Public Holidays) at 7-minutes headway.

# Faretable

Outward	Inward
Tsim Sha Tsui \$3.80 Ma Tau Wai Road \$3.80 2.50 Ho Man Tin Estate	Ho Man Tin Estate/Chung Hau Street \$3.80 Ma Tau Wai Road \$3.80 \$2.50 Tsim Sha Tsui
Chung Hau Street	

Journey time

30 minutes

### Kowloon Green Minibus Route No. 9M

Route-2.1 km

Upper Pak Tin Estate to Shek Kip Mel MTR Station (Circular): via Pak Wan Street, Pak Tin Street, Berwick Street, Shek Kip Met Street, Woh Chai Street, Wai Chi Street, Nam Cheong Street and Pak Wan Street.

Timetable

From Shek Kip Mei MTR Station

Frequency minutes

6.30 a.m. -- 10.36 p.m.

3/4

Faretable

\$1.80 per single journey

Journey time

14 minutes

#### Kowloon Green Minibus Route No. 10M

Route-6.1 km

Sham Shui Po Reclamation (Nam Cheong Estate) to Tai Hang Tung (Lung Chu Street) (Circular): via Cheung San Lane, Yen Chow Street, Lai Chi Kok Road, Nam Cheong Street, Berwick Street, Shek Kip Met Street, Woh Chai Street, Tai Hang Tung Road, To Yuen Street, Lung Chu Street, Tai Hang Tung Road, Tai Hang Sai Street, Nam Cheong Street, Un Chau Street, Yen Chow Street and Cheung San Lane.

Timetable

From Sham Shui Po Reclamation (Nam Cheong Estate)

Frequency minutes

7.00 a.m. - 8.08 p.m.

7/15

Faretable

Inward

Outward

\$3.30 \$2.70 Sham Shui Po Reclamation

(Nam Cheong Estate)

Tai Hang Tung \$3.30 Un Chau Street

Sham Shui Po Reclamation (Nam Cheong Estate)

\$3.30 Nam Cheong Street (junction with

Fuk Wa Street)

\$3.30 \$2.70 Tai Hang Tung (Lung Chu Street)

Journey time

31 minutes

#### Kowloon Green Minibus Route No. 11M

Route-3.6 km

Cheung Sha Wan MTR Station to So UK (Circular): via Cheung Sha Wan MTR Station, Cheung Sha wan Road, Wing Lung Street, Fuk Wing Street, Tonkin Street, Shun Ning Road, Hing Wah Street, Po On Road, Cheung Fat Street, Lilac Street, Larkspur Street, Orchid Street, Lilac Street, Cheung Fat Street, Po On Road, Hing Wah Street, Un Chau Street, Cheung Wah Street, Cheung Sha Wan Road and Cheung Sha Wan MTR Station.

In addition, special short-working journeys will be operated between Hing Wah Street and So UK according to the following routeing:

Hing Wah Street to So Uk (Circular): via Hing Wah Street, Po On Road, Cheung Fat Street, Lilac Street, Larkspur Street, Orchid Street, Lilac Street, Cheung Fat Street, Po On Road, Wing Hong Street, Kwong Shing Street, Castle Peak Road and Hing Wah Street.

Timetable

	Frequency minutes
Mondays to Saturdays (Public Holidays excepted)	
6.30 a.m. – 10.40 p.m.	4/8
Sundays and Public Holidays	
8.00 a.m 10.00 p.m.	6
Short-working Service (Mondays to Sundays)	
9.00 a.m 12.00 noon 4.00 p.m 8.00 p.m.	

## Faretable

\$2.80 per single journey (From So Uk to Cheung Sha Wan MTR Station—\$2.80) (From Cheung Sha Wan MTR Station to So UK—\$2.80)

Shortworking Journeys (From So Uk to Hing Wah Street—\$2.30) (From Hing Wah Street to So Uk—\$2.30)

Journey time 20 minutes

### Kowloon Green Minibus Route No. 12

Route-5.7 km

Pak Tin to Tai Tung Sun Chuen: via Pak Wan Street, Pak Tin Street, Nam Cheong Street, Tai Hang Sai Street, Tai Hang Tung Road, Boundary Street, Knight Street, Prince Edward Road West, Sai Yee Street, Argyle Street, Luen Wan Street, \*(Mong Kok KCR Station PLB 'Scheduled' Service Terminus, Luen Wan Street, Bute Street, Sai Yee Street, Argyle Street, Tong Mi Road, Larch Street, Fir Street, Ivy Street, Tai Ching Street and Tai Tsun Street.)

Tai Tung Sun Chuen to Pak Tin: via \*(Tai Tsun Street, Tai Kok Tsui Road, Fuk Tsun Street, Mong Kok Road, Nathan Road, Fife Street, Tung Choi Street, Argyle Street, Luen Wan Street, Mong Kok KCR Station PLB 'Scheduled' Service Terminus), Luen Wan Street, Bute Street, Sai Yee Street, Prince Edward Road West, Tung Choi Street, Boundary Street, Tai Hang Tung Road, Tong Yam Street, Tai Hang Tung Road, Tai Hang Sai Street, Nam Cheong Street, Pak Tin Street and Pak Wan Street.

Timetable

From Tai Tung Sun Chuen Frequency From Pak Tin minutes

5.50 a.m. - 11.36 p.m.

6.00 a.m. - 11.51 p.m.

12/15

\*Shortworking journeys are operated by 3 vehicles plying between Mong Kok KCR Station and Tai Tung Sun Chuen from 6.00 a.m. to 11.00 p.m. daily at 10 minutes headway.

Faretable

Outward

Inward

Pak Tin \$3.00 Mong Kok (Argyle Street/ Fife Street)

\$3.00 \$1.60 Tai Tung Sun Chuen

Tai Tung Sun Chuen \$3.00 Mong Kok (Argyle Street/ Fife Street) \$3.00 \$1.60 Pak Tin

Journey time 30 minutes

#### Kowloon Green Minibus Route No. 13

Route---6.5 km

Kowloon Tong (Broadcast Drive) to Hung Hom Ferry Concourse: via Broadcast Drive, Junction Road, Fu Mei Street, Fu Keung Street, Wang Tau Hom Central Road, Wang Tau Hom East Road, Junction Road, Prince Edward Road West, Lomond Road, Argyle Street, Tin Kwong Road, Ma Tau Wai Road, Sheung Heung Road, To Kwa Wan Road, Ma Tau Wai Road, Wuhu Street, Tak Man Street, Tak On Street, Shung King Street and unnamed access road.

Hung Hom Ferry Concourse to Kowloon Tong (Broadcast Drive): via unnamed access road, Hung Hom Road, Tak Man Street, Dock Street, Bulkeley Street, Marsh Street, Wuhu Street, Ma Tau Wai Road, To Kwa Wan Road, Ma Tau Kok Road, Pau Chung Street, Ma Hang Chung Road, Tin Kwong Road, Argyle Street, Lomond Road, Prince Edward Road West, Junction Road, Wang Tau Hom East Road, Wang Tau Hom South Road, Fu Keung Street, Fu Mei Street, Junction Road and Broadcast Drive.

Timetable

From Kowloon Tong (Broadcast Drive)	From Hung Hom Ferry Concourse	Frequency minutes
	Mondays to Saturdays (Public Holidays excepted)	
7.30 a.m. – 10.20 p.m.	7.00 a.m. – 10.00 p.m.	15/20
	Sundays and Public Holidays	
8.30 a.m 10.30 p.m.	8.00 a.m 10.00 p.m.	20

Faretable

Outward

Inward

Kowloon Tong (Broadcast Drive) \$5.00 Ma Tau Wai Road \$5.00 \$3.00 Hung Hom Ferry Concourse

Hung Hom Ferry Concourse \$5.00 Ma Hang Chung Road \$5.00 \$3.00 Wang Tau Hom East Road \$5.00 \$3.00 \$2.20 Kowloon Tong (Broadcast Drive)

Journey time 30 minutes

10

## Kowloon Green Minibus Route No. 13A

Route-0.9 km

Kowloon Tong (Broadcast Drive) to Lok Fu Centre: via Broadcast Drive, Junction Road, Fu Mei Street, Fu Keung Street, Wang Tau Hom Central Road, Wang Tau Hom East Road.

Lok Fu Centre to Kowloon Tong (Broadcast Drive): via Wang Tau Hom East Road, Wang Tau Hom South Road, Fu Keung Street, Fu Mei Street, Junction Road and Broadcast Drive.

Timetable

From Kowloon Tong From Lok Fu Centre Prequency (Broadcast Drive)

Mondays to Saturdays

7.30 a.m. - 11.00 p.m. 7.30 a.m. - 11.00 p.m. 6/10

Sundays and Public Holidays

8.00 a.m. - 11.00 p.m.

8.00 a.m. – 11.00 p.m.

Faretable

\$2,20 per single journey

Journey time 5 minutes

### Kowloon Green Minibus Route No. 15

Route-8.5 km

Kai Tak Airport Passenger Terminal to Kowloon Bay MTR Station (Wai Yip Street) (Circular): via Airport Passenger Terminal, Concorde Road, Eastern Road, Cargo Circuit, Kai Shing Street, Kai Wah Street, Wang Kwong Road, Lam Wah Street, Wang Kwun Road, Sheung Yuet Road, Sheung Yee Road, Wai Yip Street, Kai Cheung Road, Wang Kwong Road, Kai Shun Road, Kai Shing Street, Cargo Circuit, Eastern Road, Concorde Road and Airport Passenger Terminal.

Timetable

From Airport Passenger Terminal to Kowloon Bay MTR Station (Wai Yip Street)

Frequency minutes

Mondays to Saturdays

6.30 a.m. - 11.45 p.m.

10/15

(No service on Sundays and Public Holidays)

Faretable

\$4.50 per single journey
(Airport Passenger Terminal to Cargo Circuit - \$3.00)
(Cargo Circuit to Wai Yip Street - \$2.20)
(Wai Yip Street to Cargo Circuit - \$2.20)
(From Cargo Circuit to Airport Passenger Terminal - \$3.00)

Journey time

15 minutes

### Kowloon Green Minibus Route No. 15A

### Route-4.8 km

Kowloon City Ferry to Air Cargo Terminal: via San Ma Tau Street, To Kwa Wan Road, Sung Wong Toi Road, Olympic Avenue, Airport Passenger Terminal, Concorde Road, Eastern Road and Cargo Circuit.

Timetable

From Kowloon City Ferry to Air Cargo Terminal Frequency minutes

Mondays to Saturdays

One departure at 8.25 a.m. (No service on Sundays and Public Holidays)

Faretable

Kowloon City Ferry \$4.00 Airport Passenger Terminal \$4.00 \$3.00 Air Cargo Terminal

Journey time 13 minutes

### Kowloon Green Minibus Route No. 16

### Route-2.7 km

Jat's Incline (Choi Wan Estate) to Ping Shek Estate (Circular): via Ngau Chi Wan Street, Jat's Incline, Clear Water Bay Road, Lung Cheung Road, Clear Water Road, Fung Shing Street and Ngau Chi Wan Street.

Timetable

From Jat's Incline	Frequency minutes
Mondays to Saturdays (Public Holidays excepted)	
6.00 a.m 1.00 a.m.	1/4
Sundays and Public Holidays	
7.00 a.m 1.00 a.m.	3

### Faretable

Outward	Inward
Jat's Incline	Ping Shek Estate
\$1.80 Choi Wan Commercial Complex	\$1.80 Choi Wan Commercial Complex
\$1.80 \$1.60 Ping Shek Estate	\$1.80 \$1.60 Jat's Incline
Journey time	
12 minutes	

### Kowloon Green Minibus Route No. 17M

## Route-4.5 km

Kowloon Hospital to Prince Edward MTR Station (Circular): via Kowloon Hospital, Argyle Street, Lomond Road, Prince Edward Road West, Sai Yeung Choi Street South, Mong Kok Road, Sai Yee Street, Argyle Street and Kowloon Hospital.

### Timetable

	Frequency minutes
Mondays to Saturdays	
6.30 a.m. – 8.15 p.m.	13

Faretable

\$3.00 per single journey (Kowleon Hospital to Prince Edward MTR Station - \$3.00) (Prince Edward MTR Station to Kowleon Hospital - \$3.00)

Journey time

13 minutes

### Kowloon Green Minibus Route No. 18

#### Route-1.7 km

Wong Tai Sin (North) to Tsz Wan Shan (North): via Upper Wong Tai Sin Estate access road, Wong Tai Sin Road, Nga Chuk Street, Chuk Yuen Road, Shatin Pass Road and Tsz Wan Shan Road.

Tsz Wan Shan (North) to Wong Tai Sin (North): via Tsz Wan Shan Road, Shatin Pass Road, Chuk Yuen Road, Nga Chuk Street, Wong Tai Sin Road and Upper Wong Tai Sin Estate access road.

#### Timetable

From Wong Tai Sin (North)	From Tsz Wan Shan (North)	Frequency minutes
	Mondays to Saturdays (Public Holidays excepted)	
6.05 a.m. – 12.35 a.m.	6.00 a.m. ~ 12.30 a.m.	2/8
	Sundays and Public Holidays	
6.05 a.m. – 12.35 a.m.	6.00 a.m. – 12.30 a.m.	3/8

Faretable

\$1.80 per single journey

Journey time

3.5 minutes

### Kowloon Green Minibus Route No. 19

### Route-6 km

San Po Kong to Tsz Wan Shan (Shatin Pass Estate): via Yip Lun Street, Hong Keung Street, Shung Ling Street, Tseuk Luk Street, Choi Hung Road, Po Kong Village Road, Fung Tak Road, Lung Poon Street, Tai Hom Road, Sheung Yuen Street, Fung Tak Road, Hammer Hill Road, Po Kong Village Road and Tsz Wan Shan Road.

Tsz Wan Shan (Shatin Pass Estate) to San Po Kong: via Tsz Wan Shan Road, Po Kong Village Road, Hammer Hill Road, Fung Tak Road, Po Kong Village Road, Choi Hung Road, Tai Yau Street, Tseuk Luk Street, Hong Keung Street, Sheung Wing Street and Yi Lun Street.

Timetable

From San Po Kong

From Tsz Wan Shan (Shatin Pass Estate)

Frequency minutes

Mondays to Saturdays (Public Holidays excepted)

7.00 a.m. - 10.30 p.m.

6.45 a.m. - 10.15 p.m.

Sundays and Public Holidays

7.00 a.m. - 10.30 p.m.

7.15 a.m. - 10.15 p.m.

7/8

6/12

Faretable.

Outward

Inward

San Po Kong \$3.20 Diamond Hill MTR Station \$3.20 \$2.20 Tsz Wan Shan

Tsz Wan Shan \$3.20 Diamond Hill MTR Station \$3.20 \$2.20 San Po Kong

Journey time 20 minutes

#### Kowloon Green Minibus Route No. 20

## Route-3.6 km

San Po Kong to Tsz Wan Shan (North): via Hong Keung Street, Shung Ling Street, Tseuk Luk Street, Tai Shing Street, Tung Tau Tsuen Road, Shatin Pass Road, Choi Hung Road, Po Kong Village Road, flyover, Po Kong Village Road, Fung Tak Road, Shatin Pass Road, Ming Fung Street, Sheung Fung Street, Wan Wah Street, Tsz Wan Shan Road, Wai Wah Street and Wan Wah Street.

Tsz Wan Shan (North) to San Po Kong: via Wan Wah Street Shung Wah Street, Sheung Fung Street, Fung Tak Road, Po Kong Village Road, flyover, Po Kong Village Road, Choi Hung Road, Shatin Pass Road, Choi Hung Road, Tai Yau Street, Tseuk Luk Street and Hong Keung Street.

San Po Kong to Tsz Wan Shan (South) (Supplementary Service): via Hong Keung Street, Shung Ling Street, Tseuk Luk Street, Tai Shing Street, Tung Tau Tsuen Road, Shatin Pass Road, Choi Hung Road, Po Kong Village Road, flyover, Po Kong Village Road, Fung Tak Road, Shatin Pass Road, Ming Fung Street, Sheung Fung Street, Wan Wah Street, Yuk Wah Street and Yuk Wah Crescent.

Tsz Wan Shan (South) to San Po Kong (Supplementary Service): via Yuk Wah Crescent, Yuk Wah Street, Wan Wah Street, Shung Wah Street, Sheung Fung Street, Fung Tak Road, Po Kong Village Road, flyover, Po Kong Village Road, Choi Hung Road, Shatin Pass Road, Choi Hung Road, Tai Yau Street, Tseuk Luk Street and Hong Keung Street.

Timetable

From San Po Kong

From Tsz Wan Shan (North)

Frequency minutes

Mondays to Saturdays (Public Holidays excepted)

7.15 a.m. - 10.46 p.m.

7.00 a.m. - 10.31 p.m.

8/15

Sundays and Public Holidays

7.20 a.m. - 9.58 p.m.

7.11 a.m. - 9.49 p.m.

8/15

Supplementary Service between San Po Kong and Tsz Wan Shan (South)

From San Po Kong

From Tsz Wan Shan (South)

7.00 a.m. - 9.45 p.m.

7.00 a.m. - 9.45 p.m.

12

Faretable

\$3.50 per single journey
(Between Wong Tai Sin MTR Station and San Po Kong - \$2.40)

Journey time 16 minutes

### Kowloon Green Minibus Route No. 20M

Route-0.8 km

San Po Kong to Wong Tai Sin MTR Station: via Hong Keung Street, Shung Ling Street, Tseuk Luk Street, Tai Shing Street, Tung Tau Tsuen Road and Ching Tak Street.

Wong Tai Sin MTR Station to San Po Kong: via Ching Tak Street, Shatin Pass Road, Choi Hung Road, Ning Yuen Street, Shung Ling Street, Tseuk Luk Street and Hong Keung Street.

Timetable

From San Po Kong	From Wong Tai Sin MTR Station	Frequency minutes
7.00 a.m 11.00 p.m.	7.00 a.m 11.00 p.m.	6

Faretable
\$2.40 per single journey
Journey time
5 minutes

## Kowloon Green Minibus Route No. 21K

## Route-5.4 km

Tai Kok Tsui (Ivy Street) to Mong Kok KCR Station (Circular): via Ivy Street, Kok Cheung Street, Pok Man Street, Tai Kok Tsui Road, Cherry Street, Palm Street, Anchor Street, Tong Mi Road, Ferry Street, Waterloo Road, Dundas Street, Kwong Wa Street, Yim Po Fong Street, Luen Wan Street, Mong Kok KCR Station, Bute Street, Sai Yee Street, Prince Edward Road West, Tung Chau Street, Tai Kok Tsui Road and Ivy Street.

Timetable

From Tai Kok Tsui (Ivy Street)	Frequency minutes	
Mondays to Saturdays (Public Holidays excepted)		
7.00 a.m. – 11.00 p.m.	7/10	
Sundays and Public Holidays		
7.00 a.m 11.00 p.m.	10	

Faretable
\$3.00 per single journey

Journey time 30 minutes

### Kowloon Green Minibus Route No. 22M

Route-3 km

Lok Wah Estate to Kwun Tong MTR Station (Circular): via Lok Wah Estate access road, Chun Wah Road, Hong Ning Road, Mut Wah Street, Hip Wo Street, Tung Yan Street, Yue Man Square, Hong Ning Road, Chun Wah Road and Lok Wah Estate access road.

Timetable

Frequency minutes	From Lok Wah Estate
2/4	6.30 a.m 12.00 midnight

Faretable

\$1.80 per single journey (From Kwun Tong MTR Station to Lok Wah Estate - \$1.80) (From Lok Wah Estate to Kwun Tong MTR Station - \$1.80)

Journey time 14 minutes

## Kowloon Green Minibus Route No. 23

#### Route-4.1 km

Kwun Tong (Wan Hon Street) to Cha Kwo Ling: via Wan Hon Street, Hip Wo Street, Kwun Tong Road, Hoi Yuen Road, Kwun Tong Ferry Concourse access road, Kwun Tong Ferry Terminus, Wai Yip Street and Cha Kwo Ling Road.

Cha Kwo Ling to Kwun Tong (Wan Hon Street): via Cha Kwo Ling Road, Wai Yip Street, Kwun Tong Ferry Terminus, Wai Yip Street, King Yip Street, Shing Yip Street, Hou Yuen Road, Kwun Tong Road, Hip Wo Street, Wan Hon Street, Shui Wo Street, Shui Ning Street and Wan Hon Street.

770	-4-	L7.
Tim	ега	Die

From Kwun Tong (Wan Hon Street)	From Cha Kwo Ling	Frequency minutes
	Mondays to Saturdays (except Public Holidays)	
6.00 a.m. – 10.00 p.m.	5.45 a.m. – 9.45 p.m.	$7\frac{1}{2}/15$
S	undays and Public Holidays	
6.45 a.m 10.00 p.m.	6.30 a.m 9.45 p.m.	15

Faretable 1 4 1

\$2.50 per single journey

Journey time

13 minutes

#### Kowloon Green Minibus Route No. 23R

Route-3.2 km

Special Service Route no. 23M between Yan Oi Court and Lam Tin MTR Station-2.6 km.

Yan Oi Court to Cha Kwo Ling: via Yan Oi Court, Tung Yan Street, Yue Man Square, Hong Ning Road, Kwun Tong Road, Lei Yue Mun Road, Wai Fat Street, Cha Kwo Ling Road, Yau Hong Street, Laguna City Public Transport Terminus, Cha Kwo Ling Road, Sin Fat Road and Cha Kwo Ling Road.

Cha Kwo Ling to Yan Oi Court: via Cha Kwo Ling Road, Sin Fat Road, Cha Kwo Ling Road, Lei Yue Mun Road, Kwun Tong Road, Hip Wo Street, Tung Yan Street, Yue Man Square, Hong Ning Road, Mut Wah Street, Fu Yan Street and Yan Oi Court.

Special trips numbered as Route No. 23M are operated between Yan Oi Court and Lam Tin MTR Station from 6.12 a.m. to 12.20 a.m. daily at a peak frequency of 7 minutes as follows:—

Yan Oi Court to Lam Tin MTR Station: via Yan Oi Court, Tung Yan Street, Yue Man Square, Hong Ning Road, Kwun Tong Road, Lei Yue Mun Road, Wai Fat Street, Cha Kwo Ling Road, Yau Hong Street, Laguna City Public Transport Terminus, Cha Kwo Ling Road and Sin Fat Road.

Lam Tin MTR Station to Yan Oi Court: via Sin Fat Road, Cha Kwo Ling Road, Lei Yue Mun Road, Kwun Tong Road, Hip Wo Street, Tung Yan Street, Yue Man Square, Hong Ning Road, Mut Wah Street, Fu Yan Street and Yan Oi Court.

•	r.	$m_{i}$	-1/	ιbι	0

From Yan Oi Court

		minutes
	Mondays to Saturdays (except Public Holidays)	
6.12 a.m 12,20 a.m.	6.00 a.m. – 12.30 a.m.	4/10
	Sundays and Public Holidays	
7.30 a.m 12.20 a.m.	7.15 a.m. – 12.30 a.m.	7/10
Special service route no. 23M bet	ween Yan Oi Court and Lam Tin MTR Sta	tion

From Yan Oi Court From Lam Tin MTR Station Frequency minutes

6.12 a.m. - 12.20 a.m.

Outward

6.12 a.m. - 12.20 a.m.

Inward

From Cha Kwo Ling

7

Frequency

Faretable

 Yan Oi Court
 Cha Kwo Ling

 \$1.70
 Sin Fat Road outside
 \$1.70
 Sin Fat Road outside

 Lam Tin MTR Station
 Lam Tin MTR Station

 \$2.50
 \$1.70
 Cha Kwo Ling
 \$2.50
 \$1.70
 Yan Oi Court

Speical service route no. 23M between Yan Oi Court and Lam Tin MTR Station

\$1.70 per single journey

(From Kwun Tong (Yan Oi Court) to Lam Tin MTR Station - \$1.70)

(From Lam Tin MTR Station to Kwun Tong (Yan Oi Court) - \$1.70)

Journey time

10 minutes

Special service route no. 23M between Yan Oi Court and Lam Tin MTR Station 10 minutes

### Kowloon Green Minibus Route No. 24M

Route-5.5 km

Supplementary Service-3.1 km

Lam Tin (South) to Sam Ka Tsuen Ferry: via On Tin Street, Leung Tin Lane, Tak Tin Street, Lin Tak Road, Pik Wan Road, Ko Chiu Road, Lei Yue Mun Road, Yau Tong Road, Yan Wing Street, Ko Chiu Road, Cha Kwo Ling Road, Ko Fai Road, Tung Yuen Street.

Sam Ka Tsuen Ferry to Lam Tin (South): via Tung Yuen Street, Shung Shun Street, Cha Kwo Ling Road, Ko Chiu Road, Yan Wing Street, Yau Tong Road, Lei Yue Mun Road, Ko Chiu Road, Pik Wan Road, Lin Tak Road, Tak Tin Street and On Tin Street.

In addition, supplementary journeys will be operated between Sam Ka Tsuen Ferry and Lam Tin MTR Station according to the following routeing:

Lam Tin MTR Station to Sam Ka Tsuen Ferry: via Lei Yue Mun Road, Yau Tong Road, Yan Wing Street, Ko Chiu Road, Cha Kwo Ling Road, Ko Fai Road, Tung Yuen Street.

Sam Ka Tsuen Ferry to Lam Tin MTR Station: via Tung Yuen Street, Shung Shun Street, Cha Kwo Ling Road, Ko Chiu Road, Yan Wing Street, Yau Tong Road, Lei Yue Mun Road, Tseung Kwan O Road, slip road, Tseung Kwan O Road, Lei Yue Mun Road and Lam Tin Transport Interchange.

### Timetable

From Lam Tin (South)	From Sam Ka Tsuen Ferry	Frequency minutes
	Mondays to Saturdays (except Public Holidays)	
5.45 a.m. – 11.15 p.m.	6.00 a.m 11.30 p.m.	10/15
	Sundays and Public Holidays	
7.00 a.m. – 10.00 p.m.	7.10 a.m. – 10.40 p.m.	10/15
Supplementary Service		
From Lam Tin MTR Station	From Sam Ka Tsuen Ferry	Frequency minutes
6.12 a.m 11.57 p.m.	6.12 a.m. – 11.57 p.m.	7/10

Faretable

\$2.70 per single journey

Supplementary Service

\$2.50 per single journey

Journey time

15 minutes

Supplementary Service

8 minutes

#### Kowloon Green Minibus Route No. 25M

### Route---4.6 km

Kowloon City (Sa Po Road) to Kowloon Tong (Dorset Crescent): via Sa Po Road, Nga Tsin Wai Road, Tak Ku Ling Road, Carpenter Road, Junction Road, Prince Edward Road West, La Salle Road Hereford Road, Renfrew Road, Junction Road, Waterloo Road, Cornwall Street, Kent Road, To Fuk Road, York Road, Waterloo Road and Dorset Crescent.

Kowloon Tong (Dorset Crescent) to Kowloon City (Sa Po Road): via Dorset Crescent, Devon Road, Cornwall Street, Waterloo Road, Junction Road, Renfrew Road, Hereford Road, La Salle Road, Boundary Street, Grampian Road, Nga Tsin Wai Road, Tak Ku Ling Road, Carpenter Road, Lok Sin Road and Sa Po Road.

Timetable

Frequency minutes

6.45 a.m. - 10.30 p.m.

12

Faretable

Outward

Inward

Kowloon City (Sa Po Road) \$3.00 Hereford Road

Kowloon Tong (Dorset Crescent)

\$3.00 Hereford Road

\$4,00 \$3.00 Kowloon Tong (Dorset Crescent)

\$4.00 \$3.00 Kowloon City (Sa Po Road)

Journey time 25 minutes

## Kowloon Green Minibus Route No. 27M

#### Route-4.2 km

Lok Man Sun Chuen (Maidstone Road) to Mong Kok MTR Station: via Maidstone Road, Kiang Su Street, Kau Pui Lung Road, Chi Kiang Street, Ko Shan Road, Shun Yung Street, Fat Kwong Street, Pui Ching Road, Soares Avenue, Argyle Street, Hak Po Street, Nelson Street, Sai Yee Street, Prince Edward Road West, Sai Yeung Choi Street, Bute Street, Nathan Road and Fife Street.

Mong Kok MTR Station to Lok Man Sun Chuen (Maidstone Road): via Fife Street, Tung Choi Street, Argyle Street, Yim Po Fong Street, Waterloo Road, Pui Ching Road, Fat Kwong Street, Shun Yung Street, Ko Shan Road Chi Kiang Street, Kau Pui Lung Road, Maidstone Lane and Maidstone Road.

Timetable

From Lok Man Sun Chuen

From Mong Kok MTR Station

Frequency minutes

Mondays to Saturdays (Public Holidays excepted)

6.45 a.m. - 12.00 midnight

7.00 a.m. - 12.00 midnight

7/15

Sundays and Public Holidays

7.30 a.m. - 12.00 midnight

7.45 a.m. - 12.00 midnight

7/15

Faretable

Outward

Inward

Lok Man Sun Chuen (Maidstone Road) \$4.20 Valley Road Estate (Fat Kwong Street)

(Fat Kwong Street) \$4.20 \$2.50 Lok Man Sun Chuen

Mong Kok MTR Station \$4.20 Ho Man Tin Estate

\$4.20 \$2.50 Mong Kok MTR Station

(Maidstone Road)

Journey time

16 minutes

### Kowloon Green Minibus Route No. 28M

### Route-4.26 km

Kowloon City (Wai Hang Cheong Sun Chuen) to Mong Kok MTR Station: via Wai King Street, Kwei Chow Street, To Kwa Wan Road, Ma Tau Kok Road, Pau Chung Street, Ma Hang Chung Road, Tin Kwong Road, Sheung Shing Street, Sheung Foo Street, Fat Kwong Street, Pui Ching Road, Soares Avenue, Argyle Street, Reclamation Street, Mong Kok Road, Nathan Road and Fife Street.

Mong Kok MTR Station to Kowloon City (Wai Hang Cheong Sun Chuen): via Fife Street, Tung Choi Street, Argyle Street, Yim Po Fong Street, Waterloo Road, Pui Ching Road, Fat Kwong Street, Sheung Foo Street, Sheung Shing Street, Tin Kwong Road, Ma Tau Wai Road, Sheung Heung Road, To Kwa Wan Road, San Ma Tau Street and Wai King Street.

### Timetable

From Kowloon City (Wai Hang Cheong Sun Chuen)	From Mong Kok MTR Station	Frequency minutes
	Mondays to Saturdays ublic Holidays excepted)	
6.40 a.m 12.00 midnight	6.50 a.m 12.00 midnight	8/15
Sun	days and Public Holidays	
7.30  a.m. - 12.00  midnight	7.45  a.m. - 12.00  midnight	10/15

#### Faretable

Outward	Inward
Kowloon City (Wai Hang Cheong Sun Chuen)	Mong Kok MTR Station
\$4.20 He Man Tin Estate	\$4.20 Ho Man Tin Estatee
\$4.20 \$2.50 Mong Kok MTR Station	\$4.20 \$2.50 Kowloon City (Wai Hang Cheong Sun Chuen)

Journey time 16 minutes

### Kowloon Green Minibus Route No. 29

#### Route-3.3 km

Broadcast Drive to Beacon Hill: via Broadcast Drive, Junction Road, Waterloo Road, Cornwall Street, Kent Road, Suffolk Road, (Kowloon Tong MTR Station). Waterloo Road, Cornwall Street, Ede Road and Beacon Hill Road.

Beacon Hill to Broadcast Drive: via Beacon Hill Road, Ede Road, Cornwall Street, Kent Road, Suffolk Road (Kowloon Tong MTR Station), Waterloo Road, Somerset Road, Devon Road, Cornwall Street, Waterloo Road, Junction Road and Broadcast Drive.

#### Timetable

From Broadcast Drive	From Beacon Hill	Frequency minutes
	Mondays to Saturdays (Public Holidays excepted)	
7.00 a.m. – 11.45 p.m.	7.15 a.m. – 11.45 p.m.	7/15
	Sundays and Public Holidays	
8.00 a.m. – 11.45 p.m.	8.15 a.m 11.45 p.m.	7/15

\$3.00 per single journey

Journey time

13 minutes

#### Kowloon Green Minibus Route No. 30A

Route-4.8 km

Chak On Estate to Mong Kok MTR Station: via Chak On Estate access road, roundabout, Nam Cheong Street, Woh Chai Street, Shek Kip Mei Street, Tai Po Road, Poplar Street, Cheung Sha Wan Road, Nathan Road and Fife Street.

Mong Kok MTR Station to Chak On Estate: via Fife Street, Sai Yee Street, Prince Edward Road West, Portland Street, Yu Chau Street, Wong Chuk Street, Tai Po Road, Un Chau Street, Nam Cheong Street, Berwick Street, Shek Kip Mei Street, Woh Chai Street, Wai Chi Street, Nam Cheong Street and Chak On Estate access road.

#### Timetable

From Chak On Estate From Mong Kok MTR Station Frequency minutes

6.30 a.m. - 10.45 p.m. 6.30 a.m. - 11.00 p.m. 7/15

Faretable

\$4.50 per single journey between Chak On Estate and Mong Kok MTR Station

Outward	Inward
Chak On Estate	Mong Kok MTR Station
\$4.50 Nam Cheong Street	\$4.50 Berwick Street
\$4.50 \$3.50 Mong Kok MTR Station	\$4.50 \$3.50 Chak On Estat

Journey time 20 minutes

## Kowloon Green Minibus Route No. 30M

#### Route-4.8 km

Caldecott Road to Mong Kok MTR Station: via Caldecott Road, Tai Po Road, (\*Lung Cheung Road, Nam Cheong Street, Chak On Estate access road, roundabout, Nam Cheong Street, Woh Chai Street, Shek Kip Mei Street, Tai Po Road), Poplar Street, Cheung Sha Wan Road, Nathan Road and Fife Street.

Mong Kok MTR Station to Caldecott Road: via Fife Street, Sai Yee Street, Prince Edward Road West, Portland Street, Yu Chau Street, Wong Chuk Street, (\*Tai Po Road, Un Chau Street, Nam Cheong Street, Berwick Street, Shek Kip Mei Street, Woh Chai Street, Wai Chi Street, Nam Cheong Street, Chak On Estate access road, Nam Cheong Street, Lung Cheung Road), Tai Po Road and Caldecott Road.

### Timetable

Mondays to Fridays		
From Caldecott Road	From Fife Street	Frequency minutes
7.30 a.m 7.00 p.m.	7.30 a.m 7.00 p.m.	10/60
	Saturdays	
7.30 a.m 7.00 p.m.	7.30 a.m 7.00 p.m.	10/60

From Caldecott Road

## From Fife Street

Frequency minutes

## Sundays and Public Holidays

8.00 a.m. - 7.00 p.m.

7.40 a.m. - 7.00 p.m.

60

- \* During the period from 9.00 a.m. to 7.00 p.m. from Mondays to Saturdays and the whole operating period on Sundays and public holidays, the service will be diverted to operate via Nam Cheong Street and Chak On Estate.
- @May operate via Chak On Estate if there is spare capacity available on departures at 8,00 a.m. and 8,10 a.m. from Caldecott Road.

### Faretable

Outward

Inward

Caldecott Road \$4,80 Nam Cheong Street \$4,80 \$3.50 Mong Kok MTR Station Mong Kok MTR Station \$4.80 Berwick Street

\$4.80 \$3.50 Caldecott Road

Journey time 20 minutes

### Kowloon Green Minibus Route No. 32M

#### Route 4.5 km

Lung Ping Road THA to Shek Kip Mei (MTR) Station (Circular): via Lung Ping Road, Nam Cheong Street, (\*Chak On Estate access road, roundabout, Nam Cheong Street\*), Berwick Street, Shek Kip Mei Street, Woh Chai Street, Wai Chi Street, Nam Cheong Street and Lung Ping Road.

Timetable

From Lung Ping Road THA

Frequency minutes

6.30 a.m. - 10.30 p.m.

6/15

\*During the period from 10.00 a.m. to 4.00 p.m. daily, the service will be diverted to operate via Nam Cheong Street, Chak On Estate access raod, roundabout and Nam Cheong Street in lieu of Nam Cheong Street and Berwick Street on journeys to Shek Kip Mei MTR Station.

### Faretable

\$3.40 per single journey

(From Lung Ping Road THA to Shek Kip Mei (MTR) Station - \$3.40) (From Chak On Estate to Shek Kip Mei (MTR) Station - \$2.80)

(From Shek Kip Mei (MTR) Station to Lung Ping Road THA - \$3.40)

Journey time

25 minutes

### Kowloon Green Minibus Route No. 33

### Route-7.4 km

Fu Shan to Kowloon City Ferry: via Fung Shing Street, Po Kong Village Road, Po Kong Interchange, Lung Cheung Road, Fung Mo Street, Tung Tau Tsuen Road, Tung Tsing Road, Sa Po Road, Nga Tsin Wai Road, Lion Rock Road, Prince Edward Road West, Ma Tau Chung Road, Mok Cheong Street, To Kwa Wan Road and San Ma Tau Street.

Kewloon City Ferry to Fu Shan: via San Ma Tau Street, To Kwa Wan Road, Ma Tau Kok Road, Ma Tau Chung Road, Prince Edward Road West, Grampian Road, Nga Tsin Wai Road, Tak Ku Ling Road, Lok Sin Road, Tung Lung Road, Tung Tau Tsuen Road, Fung Mo Street, Eastbound slip road of Fung Mo Interchange, Lung Cheung Road, Po Kong Interchange, Po Kong Village Road and Fung Shing Street.

Timetable

From Fu Shan

From Kowloon City Ferry

Frequency minutes

6.18 a.m. - 11.08 p.m.

6.34 a.m. - 11.19 p.m.

5.50/15

Faretable |

Outward

Inward

Fu Shan Kowloon City Ferry \$4.40 Fung Mo Street \$4.40 Nga Tsin Wai Road \$4.40 \$3.80 Nga Tsin Wai Road

\$4.40 \$3.80 \$3.30 Kowloon City Ferry

\$4.40 \$3.80 Fung Mo Street \$4.40 \$3.80 \$2.60 Fung Shing Street (Fu Shan Estate)

\$4.40 \$3.80 \$2.60 \$1.50 Fung Shing Street (Hilltop Garden)

Journey time 27 minutes

### Kowloon Green Minibus Route No. 33M

Route-2.9 km

Fu Shan to Wong Tai Sin MTR Station: via Fung Shing Street, Po Kong Village Road, Lung Cheung Road and Ching Tak Street.

Wong Tai Sin MTR Station to Fu Shan: via Ching Tak Street, Tung Tau Tsuen Road, Shatin Pass Road, Choi Hung Road, Po Kong Village Road and Fung Shing Street.

Timetable

From Fu Shan

From Wong Tai Sin MTR Station

Frequency minutes

6.25 a.m. - 12.31 a.m.

6.00 a.m. - 12.31 a.m.

1.5/7

Faretable

Outward

Inward

\$2.60 per single journey

Wong Tai Sin MTR Station \$2.60 Fung Shing Street (Fu Shan Estate) \$2.60 \$1.50 Fung Shing Street

(Hilltop Garden)

Journey time 11 minutes

### Kowloon Green Minibus Route No. 34M

Route-4.2 km

Lower Sau Mau Ping to Kwun Tong (Yue Man Square) (Circular): via Hiu Yuk Path, Hiu Kwong Street, Hip Wo Street, Tung Yan Street, Yue Man Square, Hong Ning Road, Mut Wah Street, Hip Wo Street, Hiu Kwong Street and Hiu Yuk Path.

Timetable

From Lower Sau Mau Ping

Frequency minutes

6.30 a.m. - 11.30 p.m.

8/10

\$2.20 per single journey

(Lower Sau Man Ping to Kwun Tong (Yue Man Square) - \$2.20)

(Kwun Tong (Yue Man Square to Lower Sau Mau Ping) - \$2.20)

Journey time

20 minutes

### Kowloon Green Minibus Route No. 35

Route-4.3 km

Choi Ha Estate to Hong Lee Court: via Choi Ha Estate access road, Choi Ha Road, Jordan Valley North Road, Ngau Tau Kok Road, Hong Ning Road, Kung Lok Road and Hong Kee Road.

Hong Lee Court to Choi Ha Estate: via Hong Lee Road, Kung Lok Road, Tung Ming Street, Ngau Tau Kok Road, On Shin Road, On Tak Road, Ngau Tau Kok Road, Chun Wah Road, Choi Ha Road, Jordan Valley North Road, Choi Ha Road and Choi Ha Estate access road.

Timetable

From Choi Ha Estate

From Hong Lee Court

Frequency minutes

6.29 a.m. - 11.01 p.m.

6.30 a.m. - 11.50 p.m.

7/10

Faretable

\$2.20 per single journey

Journey time

17 minutes

#### Kowloon Green Minibus Route No. 36

Route-3.4 km

Ngok Yuz Shan (Hong Lee Court) to Kwun Tong Ferry: via Hong Lee Road, Kung Lok Road, Hong Ning Road, Mut Wah Street, Hip Wo Street, Kwun Tong Road, Hoi Yuen Road and Kwun Tong Ferry Concourse access road.

Kwun Tong Ferry to Ngok Yue Shan (Hong Lee Court): via Wai Yip Street, King Yip Street, Shing Yip Street, Hoi Yuen Road, Kwun Tong Road, Hip Wo Street, Tung Yan Street, Yue Man Square, Hong Ning Road, Kung Lok Road and Hong Lee Road.

Timetable

From Ngok Yue Shan (Hong Lee Court)

From Kwun Tong Ferry

Frequency minutes

Mondays to Saturdays (except Public Holidays)

6.15 a.m. - 11.35 p.m.

6.30 a.m. - 11.30 p.m.

15/20

Sundays and Public Holidays

7.00 a.m. - 10.45 p.m.

7.15 a.m. - 10.30 p.m.

15

Faretable

\$2.20 per single journey

(Ngok Yue Shan (Hong Lee Court) to Kwun Tong Ferry - \$2.20)

(Kwun Tong Ferry to Ngok Yue Shan (Hong Lee Court) - \$2.20)

6

Journey time
13 minutes

### Kowloon Green Minibus Route No. 36A

Route-3 km

Ngok Yue Shan (Hong Lee Court) to Yue Man Square (Circular): via Hong Lee Road, Kung Lok Road, Hong Ning Road, Mut Wah Street, Hip Wo Street, Tung Yan Street, Yue Man Square, Hong Ning Road, Kung Lok Road and Hong Lee Road.

Timetable

Frequency minutes	From Ngok Yue Shan (Hong Lee Court)
4/6	6.30 a.m 11.30 p.m.

Faretable

\$2.20 per single journey (Ngok Yue Shan (Hong Lee Court) to Yue Man Square - \$2.20) (Yue Man Square to Ngok Yue Shan (Hong Lee Court) - \$2,20)

Journey time 16 minutes

### Kowloon Green Minibus Route No. 37M

Route-1.9 km

Wong Tai Sin MTR Station to Tsz Wan Shan (North): via Shatin Pass Road, Ming Fung Street, Sheung Fung Street, Wan Wah Street and Tsz Wan Shan Road.

Tsz Wan Shan (North) to Wong Tai Sin MTR Station: via Tsz Wan Shan Road, Yuk Wah Street, Wan Wah Street, Shung Wah Street, Sheung Fung Street, Fung Tak Road and Shatin Pass Road.

Wong Tai Sin MTR Station to Tsz Lok Estate (Circular) (Supplementary Service): via Shatin Pass Road, Ming Fung Street, Sheung Fung Street, Wan Wah Street, Sheung Fung Street, Fung Tak Road and Shatin Pass Road.

Timetable

From Tsz Wan Shan (North)

From Wong Tai Sin MTR Station
Frequency
minutes

Mondays to Saturdays
(Public Holidays excepted)

6.30 a.m. - 12.08 a.m.
6.30 a.m. - 12.16 a.m.
1.6/4

Sundays and Public Holidays

7.00 a.m. - 12.08 a.m.
7.00 a.m. - 12.16 a.m.
4

Supplementary Service between Wong Tai Sin MTR Station and Tsz Lok Estate (Circular)

From Wong Tai Sin MTR Station
7.00 a.m. - 12.12 a.m.

Faretable

\$2.30 per single journey

Journey time

12 minutes

### Kowloon Green Minibus Route No. 38M

#### Route-2.0 km

Chuk Yuen (North) Estate to Wong Tai Sin MTR Station (Shatin Pass Road): via Wing Chuk Street, Chuk Yuen Road, Nga Chuk Street, Wong Tai Sin Road, Shatin Pass Road, Ming Fung Street, Sheung Fung Street, Fung Tak Road and Shatin Pass Road.

Wong Tai Sin MTR Station (Shatin Pass Road) to Chuk Yuen (North) Estate: via Shatin Pass Road, Wong Tai Sin Road, Nga Chuk Street, Chuk Yuen Road and Wing Chuk Street.

Timetable

From Chuk Yuen (North) Estate	From Wong Tai Sin MTR Station (Shatin Pass Road)	Frequency minutes
6.30 a.m 12.04 a.m.	6.30 a.m 12.04 a.m.	2/10

Faretable

\$2.00 per single journey (Chuk Yuen Market to Chuk Yuen (North) Estate - \$1.00)

Journey time 6 minutes

### Kowloon Green Minibus Route No. 39M

#### Route-4.3 km

Lok Fu to Tung Tau (Circular): via Wang Tau Hom South Road, Fu Keung Street, Wang Tau Hom Central Road, Wang Tau Hom East Road, Junction Road, Tung Tau Tsuen Road, Tung Lung Road, link road, Tung Kwong Road, Lok Sin Road, Choi Hung Road, Tai Shing Street, Tung Tau Tsuen Road, Fung Mo Street, Fu Mei Street, Wang Tau Hom East Road and Wang Tau Hom South Road.

Timetable

From Lok Fu	Frequency minutes
6.30 a.m 10.40 p.m.	13/15

Faretable

\$2.00 per single journey
(Lok Fu MTR Station to Tung Tau - \$2.00)
(Tung Tau to Lok Fu MTR Station - \$2.00)

Journey time 17 minutes

### Kowloon Green Minibus Route No. 40M

## Route- 4.2 km

Diamond Hill MTR Station (Lung Poon Street) to Fung Tak Estate (Circular): via Lung Poon Street, Fung Tak Road, Fung Tak Estate unnamed road, Po Kong Village Road, slip road, Tai Hom Road and Lung Poon Street.

Timetable

From Diamond Hill MTR Station (Lung Poon Street)		Frequency minutes
7.00  a.m. - 10.00  a.m.		6
5.00 p.m 8,30 p.m.		6

Faretable

\$2.00 per single journey
(Diamond Hill MTR Station to Fung Tak Estate - \$2.00)
(Fung Tak Estate to Diamond Hill MTR Station - \$2.00)

Journey time

5 minutes

## Kowloon Green Minibus Route No. 41M

### Route-5.3 km

Yau Yat Chuen to Shek Kip Mei MTR Station (Circular): via Tat Chee Avenue, Tai Hang Tung Road, Woh Chai Street, Wai Chi Street, Nam Cheong Street, Berwick Street, Shek Kip Mei Street, Woh Chai Street, Tai Hang Tung Road and Tat Chee Avenue.

Timetable

From Yau Yat Chuen	Frequency minutes
7.00 a.m 8.00 p.m.	8/10

## Faretable

\$2.00 per single journey (From Yau Yat Chuen to Berwick Street - \$2.00) (From Berwick Street to Yau Yat Chuen - \$2.00)

Journey time 20 minutes

## Kowloon Green Minibus Route No. 42

### Route-4.6 km

Cheung Sha Wan (Tai Nan West Street) to Chak On Estate: via Tai Nan West Street, Castle Peak Road, Hing Wah Street, Po On Road, Tonkin Street, Castle Peak Road, Tai Po Road, Pei Ho Street, Berwick Street, Nam Cheong Street, Woh Chai Street, Pak Tin Street, Pak Wan Street, Nam Cheong Street and Chak On Estate access road.

Chak On Estate to Cheung Sha Wan (Tai Nan West Street): via Chak On Estate access road, Nam Cheong Street, Lung Cheung Road, slip road, Tai Po Road, Castle Peak Raod, Yen Chow Street, Un Chau Street, Camp Street, Po On Road, Wing Hong Street and Tai Nan West Street.

## Timetable

From Cheung Sha Wan	Frequency
(Tai Nan West Street)	minutes
6.00 a.m 9.00 p.m.	8/15

### Faretable

\$3.80 per single journey

Journey time 23 minutes

### Kowloon Green Minibus Route No. 47

### Route-7.2 km

Shun Lee to Tsui Ping (Kai Lim Road) (Circular): via Lee On Road, San Lee Street, Shun Ching Street, Shun King Street, Lee On Road, Shun On Road, Sau Mau Ping Road, Hip Wo Street, Tsui Ping Road, Fuk Tong Road, Tsui Ping Road, Kai Lim Road, Tsui Ping Road, Hip Wo Street, Sau Mau Ping Road, Shun On Road and Lee On Road.

#### Timetable

From Shun Lee	Frequency minutes
7.00 a.m 9.00 p.m.	12/15

Faretable

\$4.00 per single journey (From Shun Lee to Tsui Ping (Kai Lim Road) - \$4.00) (From Tsui Ping (Kai Lim Road) to Shun Lee - \$4.00)

Journey time
32 minutes

### Kowloon Green Minibus Route No. 48

#### Route-9.8 km

Shun Lee to Kowloon Bay (Circular): via Lee On Road, San Lee Street, Shun Ching Street, Shun King Street, Lee On Road, Shun On Road, Sau Mau Ping Road, Hip Wo Street, Hong Ning Road, Chun Wah Road, Ngau Tau Kok Road, flyover, Kai Cheung Road, Wang Kwong Road, Sheung Yuet Road, Wang Kwun Road, Kam Lok Street, Kowloon Bay Public Transprot Terminus, Sheung Yuet Road, Wang Chiu Road, Kai Cheung Road, flyover, Ngau Tau Kok Road, Chun Wah Road, Hong Ning Road, Hip Wo Street, Sau Mau Ping Road, Shun On Road and Lee On Road.

## Timetable

From Shun Lee	Frequency minutes
7.00 a.m 11.00 p.m.	4/20

Faretable

\$4.40 per single journey (Shun Lee to Kowloon Bay - \$4.40) (Kowloon Bay to Shun Lee - \$4.40)

Journey time 30 minutes

### Kowloon Green Minibus Route No. 49

## Route-13.2 km

Kowloon City Ferry to Shun Lee (Circular): via San Ma Tau Street, To Kwa Wan Road, Ma Tau Kok Road, Ma Tau Chung Road, Prince Edward Road East, Clear Water Bay Road, New Clear Water Bay Road, Shun Ching Street, Shun King Street, Lee On Road, New Clear Water Bay Road, Clear Water Bay Road, Prince Edward Road East, Ma Tau Chung Road, Mok Cheong Street, To Kwa Wan Road and San Ma Tau Street.

## Timetable

From Kowloon City Ferry	Frequency minutes
7.30 a.m 8.30 p.m.	12/15

#### Faretable

\$4.60 per single journey
(Kowioon City Ferry to Shun Lee – \$4.60)
(Shun Lee to Kowloon City Ferry – \$4.60)
(From Ping Shek (Clear Water Bay Road outside Ngau Chi Wan Water Pumping Station) to Shun Lee – \$2.50)

Journey time 50 minutes

### Kowloon Green Minibus Route No. 51M

### Route--4.4 km

Richland Gardens to Kowloon Bay MTR Station (Circular): via Richland Gardens access road, Kai Yan Street, Kai Lai Road, Wang Chiu Road, Kai Lok Street, Wang Chiu Road, Kai Cheung Road, flyover, Wai Yip Street, flyover, Telford Gardens access road, Wai Yip Street, Kai Cheung Road, Wang Chiu Road, Kai Lok Street, Wang Chiu Road, Kai Lai Road, Kai Yan Street and Richland Gardens access road.

#### Timetable

From Richland Gardens	Frequency minutes
Mondays to Saturdays (Public Holidays excepted)	•
6.20 a.m. – 12.20 a.m.	1.5/4
Sundays and Public Holidays	
7.00 a.m. ~ 12.20 a.m.	3/4

### Faretable

\$1.80 per single journey (Richland Gardens to Telford Gardens - \$1.80) (Telford Gardens to Richland Gardens - \$1.80) (Kai Yip Estate to Telford Gardens - \$1.80) (Telford Gardens to Kai Yip Estate - \$1.80)

## Journey time

12 minutes

### Kowloon Green Minibus Route No. 52

## Route-3.2 km

Chuk Yuen Estate to San Po Kong: via Ngan Chuk Lane, Choi Chuk Street, Chuk Yuen Road, Ma Chai Hang Road, Wong Tai Sin Road, Shatin Pass Road, Fung Tak Road, Po Kong Village Road, Choi Hung Road, Tai Yau Street, Tseuk Luk Street and Hong Keung Street.

San Po Kong to Chuk Yuen Estate: via Hong Keung Street, Shung Ling Street, Tseuk Luk Street, Tai Shing Street, Tung Tau Tsuen Road, Fung Mo Street, Fung Mo Interchange, Ma Chai Hang Road, Chuk Yuen Road, Choi Chuk Street and Ngan Chuk Lane.

Timetable	
-----------	--

From Chuk Yuen Estate	From San Po Kong	Frequency minutes
	Mondays to Saturdays	
6.30 a.m 10.30 p.m.	6.30 a.m. – 10.30 p.m.	4/12
	Sundays and Public Holidays	
6.30 a.m. – 10.30 p.m.	6.40 a.m. – 10.30 p.m.	12
Faretable \$2.80 per single journey		

Journey time

12 minutes

#### Kowloon Green Minibus Route No. 53M

### Route-3.1 km

Tin Ma Court to Lok Fu MTR Station (Circular): via Kam Chuk Lane, Chuk Yuen Road, Ma Chai Hang Road, Fung Mo Interchange, Fung Mo Street, Fu Mei Street, Wang Tau Hom East Road, Wang Tau Hom South Raod, Fu Keung Street, Wang Tau Hom Central Road, Wang Tau Hom East Road, Fu Mei Street, Fung Mo Interchange, Ma Chai Hang Road, Chuk Yuen Road and Kam Chuk Lane.

### Timetable

From Tin Ma Court	Frequency minutes
Mondays to Saturdays	
7.00 a.m. – 12 midnight	4/8
Sundays and Public Holidays	
7.00 a.m 10.30 p.m.	8

### Faretable

\$1.80 per single journey (Tin Ma Court to Lok Fu MTR Station - \$1.80) (Lok Fu MTR Station to Tin Ma Court - \$1.80)

## Journey time 10 minutes

### Kowloon Green Minibus Route No. 54

Route-8.3 km

Shun Tin to Lok Fu: via Shun On Road, Lee On Road, New Clear Water Bay Roa, Clear Water Bay Road, Lung Cheung Road, Hammer Hill Road, Choi Hung Road, Shatin Pass Road, Tung Tau Tsuen Road, Fung Mo Street, Fu Mei Street, Fu Keung Street and Wang Tau Hom Central Road, Wang Tau Hom East Road, Fu Mei Street East and access road.

Lok Fu to Shun Tin: via access road, Fu Mei Street East, Wang Tau Hom East Road, Junction Road, Chuk Yuen Road, Fu Mei Street, Fung Mo Street, Tung Tau Tsuen Road, Shatin Pass Road, Choi Hung Road, Hammer Hill Road, Lung Cheung Road, Clear Water Bay Road, New Clear Water Bay Road, San Lee Street, Lee On Road, Shun On Road, Shun Lee Tsuen Road, Sau Mau Ping Road and Shun On Road.

Timetable

From Shun Tin From Lok Fu Frequency minutes

7.00 a.m. - 10.40 p.m.

7.00 a.m. - 10.04 p.m.

8/12

Faretable

\$5.30 per single journey

(From San Po Kong (Choi Hung Road opposite house No. 206-208) to Shun Tin - \$3.70)

(From Ping Shek (Clear Water Bay Road outside Ngau Chi Wan Water Pumping Station) to Shun Tin - \$2.50)

Journey time

27 minutes

### Kowloon Green Minibus Route No. 56

Route-3,5 km

Richland Gardens to Shung Yan Street: via Richland Gardens access road, Kai Yan Street, Kai Lai Road, Wang Chiu Road, Kai Cheung Road, flyover, Ngau Tau Kok Road, Hong Ning Road, Mut Wah Street, Fu Yan Street and Shung Yan Street.

Shung Yan Street to Richland Gardens: via Shung Yan Street, Shui Wo Street, Fu Yan Street, Shung Yan Street, Hong Ning Road, Yee On Street, Tung Ming Street, Ngau Tau Kok Road, flyover, Kai Cheung Road, Wang Chiu Road, Kai Lai Road, Kai Yan Street and Richland Gardens access road.

Timetable

From Richland Gardens From Shung Yan Street Frequency minutes

Mondays to Saturdays (except Public Holidays)

6.24 a.m. – 11.24 p.m. 6.24 a.m. – 11.24 p.m. 10/12

Sundays and Public Holidays

7.00 a.m. - 11.24 p.m. 7.00 a.m. - 11.24 p.m. 12

Faretable 5 4 1

\$3.50 per single journey

Journey time

20 minutes

## Kowloon Green Minibus Route No. 57M

Route-0.8 km

Jordan MTR Station (Nanking Street) to Queen Elizabeth Hospital: via Nanking Street, Chi Wo Street, Jordan Road, unnamed road and Queen Elizabeth Hospital.

Queen Elizabeth Hospital to Jordan MTR Station (Nanking Street): via Queen Elizabeth Hospital, unnamed road, Gascoigne Road, Pak Hoi Street, Nathan Road and Nanking Street.

Timetable

From Jordan MTR Station

From Queen Elizabeth Hospital

Frequency minutes

7.30 a.m. - 9.36 p.m.

7.38 a.m. - 9.44 p.m.

5/15

Faretable

\$2.20 per single journey

Journey time

5 minutes

### Kowloon Green Minibus Route No. 59

Route-3.3 km

Tsui Ping Estate (Phase 7) to Hip Wo Street (Circular): via Estate access road, Tsui Ping Road, Hip Wo Street, Kwun Tong Road, Tsui Ping Road and Estate access road.

Timetable

From Tsui Ping Estate (Phase 7)

Frequency minutes

6.30 a.m. - 11.47 p.m.

3/5

Faretable

\$2.20 per single journey

(From Tsui Ping Estate (Phase 7) to Hip Wo Street - \$2.20)

(From Hip Wo Street to Tsui Ping Estate (Phase 7) - \$2.20)

Journey time

12 minutes

### Kowloon Green Minibus Route No. 60

Route---10.8 km

Lam Tin Estate to Shun Lee Estate (Circular): via Leung Tin Lane, Tak Tin Street, Lin Tak Road, flyover, Sau Mau Ping Road, Hiu Kwong Street, Sau Ming Road, Sau Mau Ping Road, Shun On Road, Lee On Road, San Lee Street, Shun Ching Street, Shun King Street, Lee On Road, Shun On Road, Sau Mau Ping Road, Sau Ming Road, Hiu Kwong Street, Sau Mau Ping Road, flyover, Lin Tak Road, Tak Tin Street, Kai Tin Road, Ping Tin Street and Leung Tin Lane.

Timetable

From Lam Tin Estate

Frequency minutes

6.45 a.m. - 10.45 p.m.

5/10

\$3.20 per single journey (Lam Tin to Sau Mau Ping - \$2.00) (Sau Mau Ping to Shun Lee - \$2.00)

Journey time 25 minutes

### III. NEW TERRITORIES GREEN MINI BUS ROUTES

## New Territories PLB (Scheduled) Service Route No. 1

## Route-15.1 km

Sai Kung to Kowloon Bay (Telford Gardens): via Fuk Man Road, Po Tung Road, Hiram's Highway, Clear Water Bay Road, Lung Cheung-Road, Kwun Tong Road, Wai Yip Street and Telford Gardens access road.

Kowloon Bay (Telford gardens) to Sai Kung: via Telford Gardens access road, Tai Yip Street, Hong Tak Road, Kwun Tong Road, Clear Water Bay Road, Hiram's Highway, Po Tung Road and Fuk Man Road.

Sai Kung to Choi Hung Public Transport Terminus (Short-Working): via Fuk Man Road, Po Tung Road, Hiram's Highway, Clear Water Bay Road, Lung Cheung Road, Hammer Hill Road, Choi Hung roundabout, Choi Hung Road and Choi Hung Public Transport Terminus.

Choi Hung Public Transport Terminus to Sai Kung (Short-Working): via Choi Hung Public Transport Terminus, Choi Hung Road, Choi Hung Roundabout, \*(Hammer Hill Road, Lung Cheung Road), Clear Water Bay Road, Hiram's Highway, Po Tung Road and Fuk Man Road.

\* journeys may be operated via Choi Hung access road, Prince Edward Road East and Lung Cheung Road between 7.00 a.m. and 9.00 p.m. daily.

#### Note:

- \* (i) Short-working journeys between Sai Kung and Choi Hung Public Transport Terminus may be operated daily from 6.15 a.m. to 12.30 a.m. at 3 minutes intervals. The journeys are permitted to operate via Choi Hung access road between 7.00 a.m. and 9.00 p.m.
  - (ii) Short-working journeys from Pak Sha Wan to Ping Shek will be operated daily at 7.30 a.m., 8.00 a.m. and 8.30 a.m.

### All -night service

Sai Kung and Choi Hung Public Transport Terminus: via Fuk Man Road, Po Tung Road, Hiram's Highway, Clear Water Bay Road, Lung Cheung Road, Hammer Hill Road, Choi Hing roundabout, Choi Hung Road and Choi Hung Public Transport Terminus.

Choi Hung Public Transport Terminus to Sai Kung: via Choi Hung Public Transport Terminus, Choi Hung Road, Choi Hung roundabout, Hammer Hill Road, Lung Cheung Road, Clear Water Bay Road, Hiram's Highway, Po Tung Road and Fuk Man Road.

PT-	17
IImea	me

From Sai Kung	From Kowloon Bay	Frequency minutes
	Mondays to Saturdays	
6.30 a.m. – 10.10 p.m.	7.10 a.m. – 10.10 p.m.	10/20
	Sundays and Public Holidays	•
6.30 a.m 10.10 p.m.	7.15 a.m. – 10.15 p.m.	20
All-night service between Sai Kung	and Choi Hung Public Transport Terminus:	
From Sai Kung	From Choi Hung Public Transport Terminus	Frequency minutes
12.30 a.m 6.10 p.m.	12.30 a.m 6.10 p.m.	10

#### Faretable

Outward	Inward
Sai Kung Tseng Lan Shue \$3.50 Telford Gardens	Telford Gardens \$6.80 Tseng Lan Shue \$6.80 \$3.50 Sai Kung

Short-working journeys between Sai Kung and Choi Hung Public Transport Terminus:

Outward

Inward

Sai Kung Choi Hung Public Transport Terminus \$6.80 Tseng Lan Shue \$6.80 \$3.50 Sai Kung \$3,50 Tseng Lan Shue \$6.80 \$3.50 Choi Hung Public Transport Terminus

All-night service between Sai Kung and Choi Hung Public Transport Terminus:

Outward

Inward

Sai Kung Choi Hung Public Transport Terminus \$4.50 Tseng Lan Shue \$7.50 Tseng Lan Shue \$7.50 \$4.50 Choi Hung Public \$7.50 \$4.50 Sai Kung Transport Terminus

Journey time Outward 35 minutes Inward 30 minutes

All-night service between Sai Kung and Choi Hung Public Transport Terminus:

30 minutes

## New Territories PLB (Scheduled) Service Route No. 2

Route-5.2 km

Sai Kung to Ho Chung: via Man Nin Street, Yi Chun Street, Man Nin Street, Po Tung Road, Hiram's Highway and Ho Chung Road.

He Chung to Sai Kung: via Ho Chung Road, Hiram's Highway, Po Tung Road, and Man Nin Street.

Timeable

From Sai Kung From Ho Chung Frequency minutes Mondays to Saturdays 8/20 5.28 a.m. - 8.00 p.m. 5.28 a.m. - 8.08 p.m. Sundays and Public Holidays 8/20 5.32 a.m. - 8.08 p.m.

Faretable

\$3.50 per single journey

5.28 a.m. - 7.56 p.m.

Journey time 10 minutes

## New Territories PLB (Scheduled) Service Route No. 3A

## Route-3.3 km

Sai Kung to Nam Shan San Tsuen: via Man Nin Street, Yi Chun Street, Man Nin Street, Po Tung Road, Hiram's Highway, Po Lo Che Road and Nam Shan San Tsuen Road.

Nam Shan San Tsuen to Sai King: via Nam Shan San Tsuen Road Po Lo Che Road, Hiram's Highways, Po Tung Road and Man Nin Street.

Timetable From Sai Kung	From Nam Shan San Tsuen	Frequency minutes
	Daily	
6.00 a.m 10.30 a.m. 12.30 p.m 1.30 p.m. 3.50 p.m 7.50 p.m.	6.00 a.m 10.30 a.m. 12.30 p.m 1.30 p.m. 3.50 p.m 7.50 p.m.	20 20 20

7 minutes

Inward

Nam Shan San Tsuen
\$3.30 Po Lo Che
\$3.30 \$2.40 Sai Kung

Journey time

Outward

\$3.30 per single journey

## New Territories PLB (Scheduled) Service Route No. 3

#### Route-2.2 km

Sai Kung to Po Lo Che: via Man Nin Street, Yi Chun Street, Man Nin Street, Po Tung Road, Hiram's Highway, Po Lo Che Road and Tan Cheung Road.

Po Lo Che to Sai Kung: via Tan Cheung Road, Po Lo Che Road, Hiram's Highway, Po Tung Road and Man Nin Street.

750	nec	ble	
1 51	1164	$\nu \sim$	

From Sai Kung	From Po Lo Che	Frequency minutes
	Mondays to Saturdays	
5.54 a.m. – 11.06 p.m.	5.48 a.m 11.00 p.m.	6/20
	Sundays and Public Holidays	
6.54  a.m. - 11.06  p.m.	6.48 a.m 11.00 p.m.	6/20

### Faretable

\$2.40 per single journey

Journey time

5 minutes

## New Territories PLB (Scheduled) Service Route No. 4

### Route-2 km

Sai Kung to Tui Min Hoi: via Man Nin Street, Yi Chun Street, Man Nin Street, Po Tung Road, Hiram's Highway and Hong Kin Road.

Tui Min Hol to Sai Kung: via Hong Kin Road, Hiram's Highway, Po Tung Road and Man Nin Street.

Timetable

From Sai Kung

From Tui Min Hoi

Frequency

minutes

Daily

6.00 a.m. - 11.16 p.m.

6.00 a.m. - 11.16 p.m.

2/10

Faretable

\$2.20 per single journey

Journey time

6 minutes

## New Territories PLB (Scheduled) Service Route No. 4A

Route-2.7 km

Sai Kung to Tui Min Hoi (Seaside Villas): via Man Nin Street, Yi Chun Street, Man Nin Street, Po Tung Road, Hiram's Highway and Hong Kin Road.

Tui Min Hoi (Seaside Villas) to Sai Kung : via Hong Kin Road, Hiram's Highway, Po Tung Road and Man Nin Street.

Timetable

From Sai Kung

From Tui Min Hoi

Frequency

minutes

Daily

7.20 a.m. ~ 9.20 p.m.

7.00 a.m. - 9.00 p.m.

20

Faretable |

Inward

Outward

Tui Min Hoi (Seaside Villas) \$2.40 Fisherman Housing Estate

\$2.40 \$2.20 Sai Kung

\$2.40 per single journey

Journey time

9 minutes

## New Territories PLB (Scheduled) Service Route No. 7

Route-8.9 km

Pak Tam Chung to Hoi Ha: via Tai Mong Tsai Road, Pak Tam Road and Hoi Ha Road. Hoi Ha to Pak Tam Chung: via Hoi Ha Road, Pak Tam Road and Tai Mong Tsai Road.

Timeable

From Pak Tam Chung

From Hoi Ha

Frequency minutes

Sundays and Public Holidays only (Weather Permitting)

8.30 a.m. - 6.30 p.m.

9.00 a.m. - 7.00 p.m.

20

Additional trips between Pak Tam Chung and Hoi Ha may be operated to meet traffic requirements.

\$5.00 per single journey

Journey time

20 minutes

### New Territories PLB (Scheduled) Service Route No. 9

Route-10.6 km

Lady MacLehose Holiday Village to Sai Kung: via access road to Lady MacLehose Holiday Village, Pak Tam Road, Tai Mong Tsai Road, Po Tung Road and Fuk Man Road.

Sai Kung to Lady MacLebose Holiday Village: via Fuk Man Road, Po Tung Road, Tai Mong Tsai Road, Pak Tam Road and access road to Lady MacLebose Holiday Village.

### Note:

In addition to the scheduled trips, additional trips may be operated between fixed locations within Sai Kung Country Parks on a contract hire basis with the contract hire charges to be fixed between the operator and the hirer. No contract hire services will be operated beyond Po Tung Road at its junction with Fuk Man Road, Sai Kung

#### Timetable

From Lady MacLehose Holiday Villa	ge From Sai Kung	Frequency minutes
Mondays to	Saturdays (Public Holidays Excepted)	
7.00 a.m. – 8.30 a.m. 6.30 p.m. – 9.00 p.m.	6.30 a.m 8.00 a.m. 6.00 p.m 8.30, p.m	30 30
• •	undays and Public Holidays	
7.00 a.m 9.00 p.m.	7.00  a.m. - 9.00  p.m.	30

Additional journeys will be operated from Tai Mong Tsai to Sai Kung at 6.50 a.m., 6.55 a.m. and 7.00 a.m. except Sundays and public holidays.

Faretable

\$5.00 per single journey

Journey time

25 minutes

### New Territories PLB (Scheduled) Service Route No. 10A

### Route-6.4 km

Kwun Tong (Yan Oi Court) to Tiu Keng Leng (via Sau Mau Ping Road): via Yan Oi Court, Tung Yan Street, Kwun Tong Road, Hip Wo Street, Hiu Kwong Street, Sau Mau Ping Road, Po Lam Road and Po Lam Road South.

Tiu Keng Leng to Kwun Tong (Yan Oi Court) (via Sau Mau Ping Road): via Po Lam Road South, Po Lam Road, Sau Mau Ping Road, Hiu Kwong Street, Hip Wo Street, Tung Yan Street, Yue Man Square, Fu Yan Street and Yan Oi Court.

## Timetable

From Kwun Tong	From Tiu Keng Leng	Frequency minutes
	Daily	
6.30 a.m 12.00 midnight	6.15 a.m 12.10 a.m.	5/10

Outward

Tiu Keng Leng

Kwun Tong

\$4.50 Po Lam Road/Sau Mau Ping

Road junction \$4.50 \$3.00 Tiu Keng Leng \$4.50 Po Lam Road/Sau Mau Ping

Inward

Road junction \$4.50 \$2.50 Kwun Tong

Journey time

16 minutes

## New Territories PLB (Scheduled) Service Route No. 11

Route-20.4 km (round trip)

Hang Hau to Ping Shek (Circular): via Hang Hau Village Carpark, Ting Wo Lane, Chap Fuk Road, Ying Yip Road, Po Ning Road, Hang Hau Road, Clear Water Bay Road, Lung Cheung Road, Clear Water Bay Road, Hang Hau Road, Po Ning Road, Ying Yip Road, Chap Fuk Road, Ting Wo Lane and Hang Hau Village Carpark.

### Timeable

From Hang Hau	Frequency minutes
Mondays to Saturdays	
6.00 a.m. – 11.20 p.m.	5/10
Sundays and Public Holidays	•
6.00 a.m. – 11.20 p.m.	5/10

Faretable

\$4.70 per single journey (\$3.00 from Tseng Lan Shue to Hang Hau)

Journey time

54 minutes (round trip)

## New Territories PLB (Scheduled) Service Route No. 12

## Route-22.8 km

Sai Kung to Po Lam: via Fuk Man Road, Po Tung Road, Hiram's Highway, Clear Water Bay Road, University Road, Clear Water Bay Road, New Clear Water Bay Road, Shun Lee Tsuen Road, Sau Mau Ping Road, Po Lam Road, Po Lam Road North and Po Fung Road.

Po Lam to Sai Kung: via Road L2, Yan King Road, Po Fung Road, Po Lam Road North, Po Lam Road, Sau Mau Ping Road, Shun Lee Tsuen Road, San Shun Street, New Clear Water Bay Road, Clear Water Bay Road, University Road, Clear Water Bay Road, Hiram's Highway, Po Tung Road and Fuk Man Road.

Timetable

From Po Lam Frequency From Sai Kung minutes

Daily

5.50 a.m. - 9.20 p.m. 6.20 a.m. - 10.20 p.m.

15/20

Inward Outward Po Lam

Sai Kung \$4.50 Tseng Lan Shue \$4.50 Tseng Lan Shue \$7.50 \$4.50 Sai Kung \$7.50 \$4.50 Po Lam

Journey time 40 minutes

## New Territories PLB (Scheduled) Service Route No. 13

### Route-5.9 km

Hong Sing Garden to Kwun Tong (Yan Oi Court): via Lam Shing Road, Po Lam Road North. Po Lam Road, Sau Mau Ping Road, Hiu Kwong Street, Hip Wo Street, Tung Yan Street, Yue Man Square, Hong Ning Road, Mut Wah Street, Fu Yan Street and Yan Oi Court.

Kwun Tong (Yan Oi Court) to Hong Sing Garden: via Yan Oi Court, Tung Yan Street, Kwun Tong Road, Hip Wo Street, Hiu Kwong Street, Sau Mau Ping Road, Po Lam Road, Po Lam Road North and Lam Shing Road.

Timetable

From Kwun Tong From Hong Sing Garden Freauency minutes

6.30 a.m. - 11.02 p.m.

6.45 a.m. - 11.07 p.m.

10/16

**Faretable** 

Inward Outward

Hong Sing Garden Kwun Tong \$4.50 Po Lam Road North/ \$4.50 Po Lam Road North/Sau Mau Ping Sau Mau Ping Road junction Road junction \$4.50 \$2.50 Hong Sing Garden \$4.50 \$2.50 Kwun Tong

Journey time 15 minutes

### New Territories PLB (Scheduled) Service Route No. 15

### Route-5.9 km

Hang Hau to Hong Sing Garden: via Po Ning Road, Hang Hau Road roundabout, Po Ning Road, Sheung Ning Road, Po Ning Road, Po Lam Road North, Tsui Lam Road, Po Lam Road North and Lam Shing Road.

Hong Sing Garden to Hang Hau: via Lam Shing Road, Po Lam Road North, Tsui Lam Road, Po Lam Road North, Po Fung Road, Yan King Road, Po Lam Road North, Po Ning Road, Sheung Ning Road, Chung Wa Road, Pui Shing Road, Sheung Ning Road and Po Ning Road.

Timetable

From Hang Hau From Hong Sing Frequency minutes

6.30 a.m. - 10.30 p.m.

6.45 a.m. - 10.45 p.m.

7/15

Outward

Inward

\$2.80 per single journey

Hong Sing Garden \$2.80 Po Lam Road North /Po Hong Road junction

\$2.80 \$2.50 Hang Hau

Journey time
14 minutes

## New Territories PLB (Scheduled) Service Route No. 16

#### Route-13 km

Po Lam to Po Toi O: via Road L2, Yan King Road, Po Fung Road, Po Lam Road North, Po Ning Road, Sheung Ning Road, Chung Wa Road, Pui Shing Road, Sheung Ning Road, Po Ning Road, Hang Hau Road, Clear Water Bay Road, Tai Au Mun Road and Po Toi O Chuen Road.

Po Toi O to Po Lam: via Po Toi O Chuen Road, Tai Au Mun Road, Clear Water Bay Road, Hang Hau Road, Po Ning Road, Sheung Ning Road, Chung Wa Road, Pui Shing Road, Sheung Ning Road, Po Ning Road, Po Lam Road North and Po Fung Road.

Timetabe

From Po Lam

From Po Toi O

Frequency minutes

6.00 a.m. - 8.00 p.m.

6.30 a.m. - 8.30 p.m.

30

### Faretable

	Outward	Inward
Po Lan	<u>n</u>	Po Toi O
\$3.00	Clear Water Bay Road/Hang Hau	\$3.00 Clear Water Bay Road/Tai Au
	Road junction	Mun Road junction
\$5.50	\$5.50 Clear Water Bay Road/	\$5.50 \$5.50 Clear Water Bay Road/
	Tai Au Mun Road junction	Hang Hau Road junction
\$5.50	\$5.50 \$3.00 Po Tai O	\$5.50 \$5.50 \$3.00 Po Lam
Journe	v time	

# 27 minutes

### New Territories PLB (Scheduled) Service Route No. 17

### Route-7.9 km

Tsui Lam to Lam Tin MTR Station: via Tsui Lam Road, Po Lam Road North, Po Fung Road, \*(Yan King Road, Po Lam Road North, Po Fung Road), Po Hong Road, Tseung Kwan O Tunnel Road, Tseung Kwan O Tunnel Road, Tseung Kwan O Tunnel Road, Tseung Kwan O Raod and Lei Yue Mun Road.

Departures between 7.00 a.m. and 9.00 a.m. from Mondays to Saturdays except Sundays and Public holidays will not be operated via Yan Kang Road, Po Lam North and Po Fung Road.

Lam Tin MTR Station to Tsui Lam: via Lei Yue Mun Road, Kai Tin Road roundabout, Lei Yue Mun Road, Tseung Kwan O Road, Tseung Kwan O Tunnel Road, Tseung Kwan O Tunnel, Tseung Kwan O Tunnel Road, Po Hong Road, Po Fung Road, Po Lam Road North and Tsui Lam Road.

Timetable

From Tsui Lam

From Lam Tin MTR Station

Frequency minutes

6.00 a.m. – 11.15 p.m.

6.15 a.m. - 11.45 p.m.

3/10

Faretable

Outward

Inward

Lam Tin MTR Station

\$4.00 After Tseung Kwan O Tunnel \$4.00 per single journey \$4.00 \$2.80 Tsui Lam

Journey time

18 minutes

## New Territories PLB (Scheduled) Service Route No. 18

Route-19.5 km

Hang Hau (North) to North Point: via Po Ning Road, Hang Hau Road roundabout, Po Ning Road, Sheung Ning Road, Chung Wa Road, Pui Shing Road, Sheung Ning Road, Po Ning Road, Po Lam Road North, Po Hong Road, Tseung Kwan O Tunnel Road, Tseung Kwan O Tunnel, Tseung Kwan O Tunnel Road, Tseung Kwan O Road, Lei Yue Mun Road, Eastern Harbour Crossing, Island Eastern Corridor, Tai On Street, Shau Kei Wan Road, Kornhill Road, King's Road, Healthy Street West and Park Fuk Road.

North Point to Hang Hau (North): via Pak Fuk Road, Healthy Street Central, Tsat Tsz Mui Road, Tin Chiu Street, King's Road, Kornhill Road, Shau Kei Wan Road, Tai Hong Street, Island Eastern Corridor, Eastern Harbour Crossing, Lei Yue Mun Road, Tseung Kwan O Road, Tseung Kwan O Tunnel Road, Tseung Kwan O Tunnel, Tseung Kwan O Tunnel Road, Po Hong Road, Po Lam Road North, Po Ning Road, Sheung Ning Road, Chung Wa Road, Piu Shing Road, Sheung Ning Road and Po Ning Road.

Timetable

From Hang Hau (North)

From North Point

Frequency minutes

6.00 a.m. - 11.30 p.m.

6.00 a.m. - 11.30 p.m.

12/15

Faretable

Outward

Inward

Hang Hau (North) \$10.00 After Island Eastern Corridor \$10.00 \$2.50 North Point

North Point

\$10.00 After Eastern Harbour Crossing \$10.00 \$3.50 After Tseung Kwan O

Tunnel

\$10.00 \$3.50 \$2.50 Hang Hau (North)

Journey time 38 minutes

> Hang Hau (North) to Causeway Bay (All-night Service) New Territories PLB (Scheduled) Service Route No. 198

Route-21.0 km

Hang Hau (North) to Causeway Bay: via Po Ning Road, Hang Hau Road roundabout, Po Ning Road, Sheung Niang Road, Chung Wa Road, Pui Shing Road, Sheung Ning Road, Po Ning Road, Po Lam Road North, Po Lam Road, Sau Mau Ping Road, Hip Wo Street, Kwun Tong Road, Lei Yue Mun Road, Eastern Harbour Crossing, Island Eastern Corridor, Man Hoang Street, King's Road, Causeway Road, Yee Wo Street, Hennessy Road, Canal Road East, Leighton Road and Hoi Ping Road.

Causeway Bay to Hang Hau (North): via Hoi Ping Road, Hysan Avenue, Sunning Road, Leighton Road, Morrison Hill Road, Tin Lok Lane, Hennessy Road, Yee Wo Street, Causeway Road, King's Road, Ngan Mok Street, Lau Li Street, King's Road, Man Hong Street, Island Eastern Corridor, Eastern Harbour Crossing, Lei Yue Mun Road, Kwun Tong Road, Hip Wo Street, Sau Mau Ping Road, Po Lam Road, Po Lam Road North, Po Ning Road, Sheung Ning Road, Chung Wa Road, Pui Shing Road, Sheung Ning Road and Po Ning Road.

#### Timetable

From Hang Hau (North)

From Causeway Bay

Frequency minutes

12.00 midnight - 5.30 a.m.

12.00 midnight - 5.30 a.m.

15/20

#### Faretable .

Outward

Inward

Hang Hau (North) \$13.00 After Island Eastern Corridor \$13.00 \$3.00 Causeway Bay Causeway Bay \$13.00 After Eastern Harbour Crossing \$13.00 \$5.50 Hang Hau (North)

Journey time 40 minutes

## New Territories PLB (Scheduled) Service Route No. 20K

### Route-7.2 km

Tai Po KCR Station to Sam Mun Tsai: via Road B200, Road A100, Nam Wan Road, Wan Tau Street, Heung Sze Wui Street, Po Heung Street, Wai Yi Street, On Fu Road, Po Yick Street, Po Heung Street, Po Heung Bridge, On Cheung Road, On Chee Road, Ting Kok Road and Sam Mun Tsai Road.

Sam Mun Tsai to Tai Po KCR Station: via Sam Mun Tsai Road, Ting Kok Road, On Chee Road, On Cheung Road, Po Heung Bridge, Po Heung Street, Nam Shing Street, On Fu Road, Kwong Fuk Road, Wan Tau Street, Nam Wan Road and Road B200.

### Notes:

- (i) The service may terminate at Tai Po Market instead of Tai Po KCR Station in the early morning but should observe Tai Po KCR Station 5 minutes before commencement of KCR service.
- (ii) Supplementaary services should be operated between Tai Po KCR Station and Tung Tsz; between Tai Po KCR Station and Pinehill Village according to the timetable and faretable shown below.

#### Timetable

From Tai Po KCR Station	From Sam Mun Tsai	Frequency minutess
	Mondays to Saturdays	
3.35 a.m. – 12.30 a.m.	3.26 a.m. – 12.30 a.m.	4/15
	Sundays and Public Holidays	
6.30 a.m 12.30 a.m.	6.30 a.m. – 12.30 a.m.	12/20
Supplementary services between Ta	i Po KCR Station and Tung Tsz	
From Tai Po KCR Station	From Tung Tsz	Frequency minutes
6.00 a.m 7.45 p.m.	6.30 a.m. – 7.45 p.m.	30/60

Supplementary services between Tai Po KCR Station and Pinehill Village
From Tai Po KCR Station From Pinehill Village

rom Tai Po KCR Station From Pinehill Village Frequency minutes

6.00 a.m. – 10.09 p.m. 6.09 a.m. – 10.00 p.m. 9/15

**Faretable** 

Tai Po KCR Station \$3.30 Ting Kok Road outside Tai Po Industrial Estate \$3.80 \$3.30 Sam Mun Tsai

Supplementary services between Tai Po KCR Station and Tung Tsz \$4.50 per single journey

Supplementary services between Tai Po KCR Station and Pinehill Village \$3.30 per single journey

Journey time 20 minutes

# New Territories PLB (Scheduled) Service Route No. 21K

#### Route-5.6 km

Tai Po KCR Station to Wai Tau: via Road B200, Nam Wan Road, Kwong Fuk Road, Wan Tau Street, Heung Sze Wui Street, Po Heung Street, Wai Yi Street, On Fu Road, Po Yick Street, Po Heung Street, Po Heung Bridge, Tai Po Tai Wo Road, Ting Kok Road L6, Tai Po Road Tai Wo and access road to Wai Tau.

Wai Tau to Tai Po KCR Station: via access road to Wai Tau, Tai Po Road Tai Wo, Road L6, Ting Kok Road, Tai Po Tai Wo Road, Po Heung Bridge, Po Heung Street, Nam Shing Street, On Fu Road, Kwong Fuk Road, Wan Tau Street, Nam Wan Road and Road B200.

### Notes:

Additional Shortworking trips should be operated between Tai Po KCR Station and Tai Po Tau according to the timetable and faretable shown below.

#### Timetabale

Frequency minutes	From Wai Tau	From Tai Po KCR Station
15/20	6.15 a.m 9.30 n.m.	6.00 a.m. – 9.30 p.m.

Supplementary services between Tai Po KCR Station and Tai Po Tau

From Tai Po KCR Station	From Tai Po Tau	Frequency minutes
6.00 a.m 9.30 p.m.	6.15 a.m. – 9.30 p.m.	15/20

Faretable

Tai Po KCR Station \$2.20 Tai Po Market \$3.30 \$2.80 Tai Po Tau \$3.80 \$3.80 Wai Tau

Journey time

# New Territories PLB (Scheduled) Service Route No. 22K

## Route-2.3 km

Tai Po KCR Station to Kam Shan: via Road B200, Nam Wan Road, Kwong Fuk Road, Wan Tau Street, Heung Sze Wui Street, Po Heung Street, Wai Yi Street, Shung Tak Street, Yan Hing Street, Pak Shing Street and Kam Shan Road.

Kam Shan to Tai Po KCR Station: via Kam Shan Road, Pak Shing Street, Yan Hing Street, Shung Tak Street, On Fu Road, Kwong Fuk Road, Wan Tau Street, Nam Wan Road and Road B200.

### Timetable

From Tai Po KCR Station	From Kam Shan	Frequency minutes
7.00 a.m. – 9.00 a.m.	7.20 a.m. — 9.20 a.m.	40
5.00 p.m. – 7.00 p.m.	5.20 p.m. — 7.20 p.m.	40

#### Faretable

Tai Po KCR Station \$2.20 Tai Po Market \$2.80 \$2.20 Kam Shan

Journey time

9 minutes

## New Territories PLB (Scheduled) Service Route No. 23K

#### Route-3.4 km

Tai Po KCR Station to San Uk Ka: via Road B200, Road A100, Nam Wan Road, Tat Wan Road, access road to Wun Yiu and access road to San Uk Ka.

San Uk Ha to Tai Po KCR Station: via access road to San Uk Ka, access road to Wun Yiu, Tat Wan Road, Nam Wan Road, Road B200, Tai Po KCR Station Public Light Bus (Scheduled Service) Terminus, Road B200, Road A100, Nam Wan Road, Wan Tau Street, Heung Sze Wui Street, Po Heung Street, Nam Shing Street, On Fu Road, Kwong Fuk Road, Wan Tau Street, Nam Wan Road and Road B200.

#### Notes:

- (a) Additional journeys should be operated from Ta Tit Yan to Tai Po KCR Station at 9.00 a.m., 11.00 a.m., 2.30 p.m. and 4.30 p.m.
- (b) Additional trips should be operated from Lai Chi Shan to Tai Po KCR Station at 7.30 a.m., 8.00 a.m. and 8.30 a.m.

## Timetable

From Tai Po KCR Station	From San Uk Ka	Frequency minutes
	Mondays to Saturdays	
6.00 a.m. – 10.20 p.m.	6.12 a.m. – 10.20 p.m.	12/20
	Sundays and Public Holidays	
6.45 a.m. – 10.00 p.m.	6.45 a.m. ~ 10.00 p.m.	15/20

## Faretable

Tai Po KCR Station \$3.30 Sheung Wun Yiu \$3.80 Ta Tit Yan

Journey time

## New Territories PLB (Scheduled) Service Route No. 25K

#### Route-7.3 km

Tai Po Market to Ng Tung Chai: via Wai Yan Street, Tsing Yuen Street, Kwong Fuk Road, On Fu Road, Po Yick Street, Po Heung Street, Po Heung Bridge, Tai Po Tai Wo Road, Ting Kok Road, Road L6, Tai Po Road Tai Wo, Lam Kam Road Interchange and Lam Kam Road.

Ng Tung Chai to Tai Po Market: via Lam Kam Road, Lam Kam Road Interchange, Tai Po Road Tai Wo, Road L6, Ting Kok Road, Tai Po Tai Wo Road, Po Heung Bridge, Po Heung Street, Nam Shing Street, On Fu Road and Wai Yan Street.

#### Notes:

- (i) Additional services should be operated between Tai Po KCR Station and Nam Wa Po/Tai Hang and according to the timetable and faretable shown below.
- (ii) Additional services should be operated between Tai Po KCR Station and Kau Lung Hang according to the timetable and faretable shown below.
- (iii) Additional services should be operated between Tai Po KCR Station and Tai Po Market according to the timetable and fareable shown below.
- (iv) Additional tips should be operated between Chung Uk Tsuen and Tai Po Market between 7.00 a.m. and 9.00 a.m. at 20 minutes' frequency.
- (v) Additional tips should be operated between Tai Wo KCR Station and Ng Tung Chai between 5.00 p.m. and 7.00 p.m. at 20 minutes' frequency.

#### Timetable

From Tai Po Market	From Ng Tung Chai	Frequency minutes
	Mondays to Saturdays	
6.00 a.m 9.30 p.m.	5.45  a.m. - 9.15  p.m.	7/10
	Sundays and Public Holdiays	
8.30 a.m 9.30 p.m.	8.15 a.m 9.15 p.m.	7/10

## Supplementary Service between Tai Po KCR Station and Nam Wa Po/ Tai Hang

From Tai Po KCR Station	From Nam Wa Po/Tai Hang	Frequency minutes
	Daily	
6.10 a.m. – 9.00 p.m.	5.30 a.m 9.00 p.m.	20/60

## Supplementary Service between Tai Po KCR Station and Kau Lung Hang

From Tai Po KCR Station	From Kau Lung Hang	Frequency minutes
	Daily	
7.00  a.m. - 7.30  p.m.	6.45 a.m 7.45 p.m.	30/60

# Supplementary Service between Tai Po KCR Station and Tai Po Market

From Tai Po KCR Station	From Kau Lung Hang	Frequency minutes
9.00 a.m 9.00 p.m.	9.10 a.m 9.10 p.m.	20

# Faretable

\$3.50 per single journey

Supplementary Service between Tai Po KCR Station and Nam Wa Po/Tai Hang \$3.50 per single journey

Supplementary Service between Tai Po KCR Station and Kau Lung Hang \$4.00 per single journey

Supplementary Service between Tai Po KCR Station and Tai Po Market \$1.50 per single journey

Journey time

13 minutes

# New Territories PLB (Scheduled) Service Route No. 31

Route-7 km

Yuen Long (Hong King Street) to Tong Yan San Tsuen (Circular): via Hong King Street, Yuen Long Hong Lok Road, Castle Peak Road (Yuen Long), Castle Peak Road (Ping Shan), Tong Yan San Tsuen Road, Castle Peak Road (Ping Shan), Castle Peak Road (Yuen Long), Tung Lok Street, Yuen Long On Ning Road, Sai Tai Street, Kuk Ting Street, Tai Tong Road, Yu King Square, Hong King Street, Yuen Long Hong Lok Road and Hong King Street.

\*Special trips may be operated to the Kam Lan Temple on special occasion.

Timetable

From Yuen Long

Frequency minutes

6.00 a.m. - 9.00 p.m.

10/15

Note: Short-working trips to be operated from Yuen Long (Hong King Street) to Tong Yan San Tsuen from 9.15 p.m. to 10.00 p.m. at 15-minutes interval.

Faretable

\$3.50 per single journey

Journey time

30 minutes

# New Territories PLB (Scheduled) Service Route No. 32

Route—5 km

Yuen Long (Hong King Street) to Tan Kwei Tsuen: via Hong King Street, Yuen Long Hong Lok Road, Castle Peak Road (Yuen Long), Castle Peak Road (Ping Shan) and Tan Kwei Tsuen Road.

Tan Kwei Tsuen to Yuen Long (Hong King Street): via Tan Kwei Tsuen Road, Castle Peak Road (Ping Shan), Castle Peak Road (Yuen Long), Tung Lok Street, Yuen Long On Ning Road, Sai Tai Street, Kuk Ting Street, Tai Tong Road, Yu King Square, Hong King Street, Yuen Long Hong Lok Road and Hong King Street.

Timetable

From Yuen Long

From Tan Kwei Tsuen

Frequency minutes

6.00 a.m. - 9.00 p.m.

6.15 a.m. - 9.15 p.m.

15

Faretoble

Inward Outward \$4.00 per single journey Yuen Long

Yuen Long \$4.00 Hung Shui Kiu \$4.00 \$2.50 Tan Kwei Tsuen

Journey time

# New Territories PLB (Scheduled) Service Route No. 33

#### Route-15.2 km

Yuen Long (Tai Fung Street) to Ha Pak Nai: via Yuen Long Tung Tai Street, Tai Lee Street, Wang Chau Road, Yuen Long On Ning Road, Ma Miu Road, Castle Peak Road, Ping Ha Road, Lau Fau Shan Road, Deep Bay Road (Pak Nai) and Nim Wan Road.

Ha Pak Nai to Yuen Long (Tai Fung Street): via Nim Wan Road, Deep Bay Road (Pak Nai), Lau Fau Shan Road, Ping Ha Road, Castle Peak Road, Tung Lok Street, Yuen Long On Ning Road, Sai Tai Street and Tai Fung Street.

Note: Short-working trips to be operated between Sheung Pak Nai and Yuen Long (Tai Fung Street) from 6.00 a.m. to 8.00 a.m. at 9-minute interval.

## Timetable

From Yuen Long	From Ha Pak Nai	Frequency minutes
6.00 a.m. – 9.30 p.m.	5.45 a.m. – 9.30 p.m.	10/15

## Faretable

-				
111	17.4	10	14	А

Ha Pak Nai \$2.30				
\$1.30 (Children) \$2.90	Long Chok Hang \$2,30			
\$1.70 (Children) \$5.00	\$1.30 (Children) \$4.00	Pak Nai \$3.00		
\$2.90 (Children) \$7.40	\$2.30 (Children)	\$1.50 (Children)	Lau Fau Shan	
\$5.00 (Children)	\$6.80 \$4.50 (Children)	\$5.50 \$4.00 (Children)	\$4.00 Yuen Long	
Outward				
Yuen Long \$4.00 \$5.50	Lau Fau Shan \$3,00			
\$4.00 (Children)	\$1.50 (Children)	Pak Nai		
\$6.80	\$4.00	\$2.30		
\$4.50 (Children) \$7.40	\$2.30 (Children) \$5.00	\$1.30 (Children) \$2.90	Long Chok Hang \$2.30	
\$5.00 (Children)	\$2.90 (Children)	\$1.70 (Children)	\$1.30 (Children)	Ha Pak Nai

## Journey time

# New Territories PLB (Scheduled) Service Route No. 34

## Route-7.6 km

Yuen Long (Fai Fung Street) to Lau Fau Shan: via Yuen Long Tung Tai Street, Tai Lee Street, Wang Chau Road, Yuen Long On Ning Road, Ma Miu Road, Castle Peak Road, Ping Ha Road and Lau Fau Shan Road.

Lau Fau Shan to Yuen long (Tai Fung Street): via Lau Fau Shan Road, Ping Ha Road, Castle Peak Road, Tung Lok Street, Yuen Long On Ning Road, Sai Tai Street and Tai Fung Street.

Timetable

 From Yuen Long
 From Lau Fau Shan
 Frequency minutes

 6.00 a.m. - 10.06 p.m.
 6.00 a.m. - 10.06 p.m.
 7/12

Faretable

\$4.00 per single journey

Journey time

16 minutes

# New Territories PLB (Scheduled) Service Route No. 35

### Route-13.4 km

Yuen Long (Tai Fung Street) to Sha Kiu (Tsim Bei Tsui): via Yuen Long Tung Tai Street, Tai Lee Street, Wang Chau Road, Yuen Long On Ning Road, Ma Miu Road, Castle Peak Road, Ping Ha Road, Lau Fau Shan Road, Deep Bay Road (Tsim Bei Tsui), unnamed access road to Mong Tseng Wai and Deep Bay Road (Tsim Bei Tsui).

Sha Kiu (Tsim Bei Tsui) to Yuen Long (Tai Fung Street): via Deep Bay Road (Tsim Bei Tsui), unnamed access road to Mong Tseng Wai, Deep Bay Road (Tsim Bei Tsui), Lau Fau Shan Road, Ping Ha Road, Castle Peak Road, Tung Lok Street, Yuen Long On Ning Road, Sai Tai Street and Yuen Long Tai Fung Street.

## Note:

Additional shortworking trips to be operated between Mong Tseng Wai and Yuen Long (Tai Fung Street) from 6.00 a.m. to 8.30 a.m. at 13/14-minute interval.

Timetable

From Yuen Long	From Sha Kiu	Frequency minutes
6.00 a.m 9.30 p.m.	5.28 a.m. – 9.30 p.m.	8/15

# Faretable

	Inward		Outward	
Sha Kiu \$3.00 \$1.50 (Children) \$5.70 \$4.00 (Children)	Lau Fau Shan \$4.00 Yuen Long	Yuen Long \$4.00 \$5.70 \$4.00 (Children)	Lau Fau Shan \$3.00 \$1.50 (Children)	Sha Kiu

Journey time

# New Territories PLB (Scheduled) Service Route No. 36

## Route-7.5 km

Yuen Long (Fook Hong Street) to Tai Shang Wai Rural Office: via Sau Fu Street, Tung Lok Street, Fook Tak Street, Fook Hong Street, Castle Peak Road (Yuen Long), Long Yat Road, Castle Peak Road, Pok Oi Hospital forecourt, Castle Peak Road, Au Tau roundabout, Castle Peak Road, Fairview Park Boulevard, unnamed access road to Man Yuen Chuen, Fairview Park Boulevard and unnamed access Road to Tai Shang Wai.

Tai Shang Wai Rural Office to Yuen Long (Fook Hong Street): via unnamed access road to Tai Shang Wai, Fairview Park Boulevard, unnamed access road to Man Yuen Chuen, Fairview Park Boulevard, Castle Peak Road, Au Tau roundabout, Castle Peak Road (Yuen Long), Kik Yeung Road, Yuen Long On Ning Road, Sau Fu Street, Tung Lok Street and Fook Tak Street.

# Timetable

From Yuen Long	From Tai Shang Wai Rural Office	Frequency minutes
6.00 a.m 9.00 p.m.	6.00 a.m 9.15 p.m.	10/15

#### Foretable

Yuen I	ong		
\$3.50	Au Tau		
\$3.50	\$3.50	Pok Wai	
\$4.00	\$4.00	\$3.50 J/6	Fairview Park Boulevard and Castle Peak Road
\$4.50	\$4.50	\$3.50 \$3	00 J/O Man Yuen Tsuen road and Fairview Park Boulevard
\$5.00	\$4,50	\$3.50 \$3	00 \$2.50 Tai Shang Wai Rural Office

# Journey time

20 minutes

# New Territories PLB (Scheduled) Service Route No. 37

#### Route-8.4 km

Yuen Long (Fook Hong Street) to Yau Tam Mel Village Office: via Sau Fu Street, Tung Lok Street, Fook Tak Street, Fook Hong Street, Castle Peak Road (Yuen Long), Long Yat Road, Castle Peak Road, Pok Oi Hopital forecourt, Castle Peak Road, Au Tau roundabout, Castle Peak Road, San Tam Road and Ngau Tam Mei Road.

Yau Tam Mei Village Office to Yuen Long (Fook Hong Street): via Ngau Tam Mei Road, San Tam Road, Castle Peak Road, Au Tau roundabout, Castle Peak Road (Yuen Long), Kik Yeung Road, Yuen Long On Ning Road, Sau Fu Street, Tung Lok Street and Fook Tak Street.

#### Note:

Additional short working trips are operated between Wai Chai Tsuen and Yuen Long (Fook Hong Street) from 6.30 a.m. to 8.30 a.m. at 20-minutes interval.

# Timetable

From Yuen Long	From Yau Tam Mei Village Office	Frequency minutes
5.45 a.m 9.00 p.m.	5.45 a.m. – 9.15 p.m.	12/15

### Faretable

I IN CITE	/¢C		
Yuen L	ong		
\$3.50	Au Tau		
\$3.50	\$3.50	Pok Wai	
\$4.00	\$4.00	\$3.50 J/O Ngau Tam Mei and San Tam Road	
\$4.50	\$4.50	\$3.50 \$3.00 Wai Chai Tsuen	
\$5.00	\$4.50	\$3.50 \$3.00 \$2.50 Yau Tam Mei Village Offi	ce

Journey time
22 minutes

# New Territories PLB (Scheduled) Service Route No. 38

#### Route-8.0 km

Yuen Long (Fook Hong Street) to Ha Chuk Yuen (near Ho Sang Farm): via Sau Fu Street, Tung Lok Street, Fook Tak Street, Fook Hong Street, Castle Peak Road (Yuen Long), Long Yat Road, Castle Peak Road (Yuen Long), Pok Oi Hospital forecourt, Castle Peak Road, Au Tau roundabout, Castle Peak Road, San Tam Road and access road to Ha Chuk Yuen.

Ha Chuk Yuen (near Ho Sang Farm) to Yuen Long (Fook Hong Street): via access road to Ha Chuk Yuen, San Tam Road, Castle Peak Road, Au Tau rondabout, Castle Peak Road (Yuen Long), Kik Yeung Road, Yuen Long On Ning Road, Sau Fu Street, Tung Lok Street and Fook Tak Street.

#### Note:

Additional short working trips are operated between Ha Chuk Yuen (Tin Lung Store) and Yuen Long (Fook Hong Street) from 6.30 a.m. to 8.30 a.m. at 20-minutes interval.

## Timetable

From Yuen Long	From Ha Chuk Yuen	Frequency minutes
6.00 a.m 9.00 p.m.	5.50 a.m 9.15 p.m.	10/15

# Faretable

 Yuen Long

 \$3.50
 Au Tau

 \$3.50
 \$3.50
 Po Wai

 \$4.00
 \$4.00
 \$3.50
 J/O access road to Chuk Yuen and San Tam Road

 \$4.50
 \$4.50
 \$3.50
 \$3.00
 Vegetable Station at Chuk Yuen

 \$5.00
 \$4.50
 \$3.50
 \$3.00
 \$2.50
 Ha Chuk Yuen

Journey time 20 minutes

# New Territories PLB (Scheduled) Service Route No. 39

## Route-4.5 km

Kung Um to Yuen Long (Fung Cheung Road): via Kung Um Road, Ma Tin Road, Kau Yuk Road, Tai Tong Road, Hop Yick Road and Fung Cheung Road.

Yuen Long (Fung Cheung Road) to Kung Um: via Fung Cheung Road, Hop Yick Road, Hop Choi Street, Fau Tsoi Street, Tai Tong Road, Kan Yuk Road, Ma Tin Road and Kung Um Road.

#### Timetable

From Yuen Long	From Kung Um	Frequency minutes
5.20 a.m 9.45 p.m.	5.35 a.m 10.00 p.m.	5/10

# Faretable

Inward	Outward		
Kung Um	Yuen Long (Fung Cheung Road)		
\$3.60 Lung Tin Tsuen	\$3.00 Lung Tin Tsuen		
\$3.60 \$3.00 Yuen Long (Fung Cheung Road)	\$3.60 \$3.60 Kung Um		

Journey time 15 minutes

# New Territories PLB (Scheduled) Service Route No. 41

#### Route-5.1 km

Golden Beach to Tuen Mun Ferry Pier: via access road to Gold Coast Hotel, Castle Peak Road. Họi Wing Road, Tuen Mun Heung Sze Wui Road, Họi Chu Road, Họi Wong Road, Wu King Road and Wu Tsui Road.

Tuen Mun Ferry Pier to Golden Beach: via Wu Tsui Road, Wu King Road, Hoi Wong Road, Hoi Chu Road, Tuen Mun Heung Sze Wui Road, Hoi Wing Road, Castle Peak Road and access road to Gold Coast Hotel.

## Timetable

From Golden Beach	From Tuen Mun Ferry Pier	Frequency minutes
	Mondays to Fridays	
7.00 a.m 8.00 p.m.	7,00 a.m. – 8.00 p.m.	12/15
Sta	urdays, Sundays and Public Holidays	
8.00 a.m. – 9.00 p.m.	8.00 a.m. – 9.00 p.m.	12/15
Faretable		
\$3.50 per single journey		

\$3.50 per single journey

Journey time 15 minutes

## New Territories PLB (Scheduled) Service Route No. 42

# Route-8.3 km

Castle Peak Hospital to Tuen Mun Town Centre (Circular): via San Tsing Path, Tsing Chung Koon Road, Tsing Lun Road, access road in Tuen Mun Hospital, Tsing Lun Road, Tsing Chung Koon Road, Tsun Wen Road, Pui To Road, Ho Pong Street, Yan Ching Street, Tuen Mun Heung Sze Wui Road, Tuen Lung Street, Tuen Shun Street, Tuen Wui Street, Tuen Mun Heung Sze Wui Road, Tuen Hing Road, Castle Peak Road, Pui To Road, Tsun Wen Road, Tsing Chung Koon Road, Tsing Lun Road, access road in Tuen Mun Hospital, Tsing Lun Road, Tsing Chung Koon Road and San Tsing Path.

## Timetable

From Castle Peak Hospital	Frequency minutes
6.30 a.m 9.02 p.m.	12/16

Faretable \$3.50 per single journey

Journey time 30 minutes

# New Territories PLB (Scheduled) Service Route No. 43

## Route--6.6 km

Tuen Mun Town Centre (Ho Pong Street) to So Kwun Wat: via Ho Pong Street, Tuen Mun Heung Sze Wui Road, Tuen Hing Road, Castle Peak Road, Golden Coast Estate Road, Castle Peak Road and So Kwun Wat Road.

So Kwun Wat to Tuen Mun Town Centre (San Tsing Street): via So Kwun Wat Road, Castle Peak Road, Gold Coast Estate Road, Castle Peak Road, Tuen Hing Road, Tuen Mun Heung Sze Wui Road, Tsing Yin Street, San Tsing Street and Ho Pong Street.

## Timetable

From Tuen Mun Town Centre (Ho Pong Street)	From So Kwun Wat	Frequency minutes	
6.00 a.m 9.00 p.m.	6.20 a.m 9.20 p.m.	12/15	

## Faretable

1 11 0							
		Inward			Ou	tward	
So Kw	un Wat		Ho Por	ng Street	t		
\$2.50	Gold C	Coast	\$3.50	Sam Si			
\$4.80	\$4.00	Tsing Yung Street	\$3.50	\$3.50	Tsing '	Yung Stre	eet
\$4.80	\$4.00	\$3.50 Ho Pong Street	\$4.80	\$4.00	\$4.00	Gold C	oast
		_	\$4.80	\$4.00	\$4.00	\$2.50	So Kwun Wat
Journe	y time						
22 mir	utes						

## New Territories PLB (Scheduled) Service Route No. 43A

#### Route-4.2 km

Tuen Mun Town Centre (Ho Pong Street) to Tsing Yung Street: via Ho Pong Street, Tuen Mun Heung Sze Wui Road, Tuen Hing Road, Castle Peak Road and Tsing Yung Street.

Tsing Yung Street to Tuen Mun Town Centre (San Tsing Street): via Tsing Yung Street, Castle Peak Road, Tuen Hing Road, Tuen Mun Heung Sze Wui Road, Tsing Yin Street, San Tsing Street and Ho Pong Street.

#### Timetable

From Tuen Mun Town Centre (Ho Pong Street)	From Tsing Yung Street	Frequency minutes
6.30 a.m. – 8.10 p.m.	6.30 a.m 8.10 p.m.	10/12

Faretable

\$3.50 per single journey

Journey time
16 minutes

# New Territories PLB (Scheduled) Service Route No. 43B

## Route—20.2 km (round trip)

Tuen Mun Town Centre (Ho Pong Street) to Tai Lam Chung (Circular): via Ho Pong Street, Tuen Mun Heung Sze Wui Road, Tuen Hing Road, Castle Peak Road, Hong Fai Road, Castle Peak Road, Tai Lam Chung Road, Tai Lam Turnround Area, Castle Peak Road, Tuen Hing Road, Tuen Mun Heung Sze Wui Road, Tsing Yin Street, San Tsing Street and Ho Pong Street.

## Timetable

From Tuen Mun Town Centre
(San Tsing Street)
Frequency
minutes
6.00 a.m. - 8.30 p.m. 20/30

\*2 special departures are operated from Tuen Mun Town Centre (Ho Pong Street) to Siu Lam at 6.15 a.m. and 4.20 p.m.

## Faretable

Outward	Inward
San Tsing Street	Tai Lam
\$5.50 Sam Shing	\$3.00 Marine Police Base
\$5.50 \$4.50 Marine Police Base	\$5.50 \$4.50 Siu Sau
\$5.50 \$4.50 \$3.00 Tai Lam	\$5.50 \$4.50 \$4.00 Tsing Yung Street
	\$5.50 \$4.50 \$4.00 \$3.50 San Tsing Street

## Journey time

54 minutes (round trip)

# New Territories PLB (Scheduled) Service Route No. 46M

## Route-5 km

Lai King Headland to Lai King MTR Station (Circular): via Lai Kong Street, Lai Chi Ling Road, Lim Cho Street, King Cho Road, Lai King Hill Road, Joint Street, Lai Cho Road, Lai Yiu Street, Wah Yiu Road, Lai Chi Ling Road and Lai Kong Street.

# Timetable

From Lai King Headland	Frequency minutes
Mondays to Saturdays (Public Holidays expected)	
7.30 a.m. – 8.30 a.m.	15
5.00 p.m. – 8.00 p.m.	15

Faretable

\$2.50 per single journey

Journey time

12 minutes

# New Territories PLB (Scheduled) Service Route No. 47M

## Route-8.4 km

Wonderland Villas to Lai King MTR Station (Circular): via Wah King Shan Road, Tai Wo Interchange, Wah Yiu Road, Lai Yiu Street, Lai Cho Road, Joint Street, Lai King Hill Road, King Cho Road, Lim Cho Street, Lai Chi Ling Road, Wah Yiu Road, Tai Wo Interchange and Wah King Shan Road.

## Timetable

From Wonderland Villas	Frequency minutes
6.30 a.m 11.45 p.m.	6/10

Faretable \$3.00 per single journey

Journey time 25 minutes

# New Territories PLB (Scheduled) Service Route No. 47S

(All Night Service)

Route-37.6 km

Tuen Mun Pier-Head to Mong Kok: via Wu Chui Road, Wu King Road, Wu Shan Road, Lung Mun Road, Tsing Wun Road, Ming Kun Road, Tin King Road, Leung King Bus Terminus, Tin King Road, Tsing Tin Road, Tsun Wen Road, Shek Pai Tau Road, Ming Kum Road, Tsing Wun Road, Wong Chu Road, Hoi Wong Road, Hoi Chu Road, Tuen Mun Heung Sze Wui Road, Tuen Hing Road, Tuen Mun Road, Tsuen Wan Road, Kwai Chung Road, Cheung Sha Wan Road, Nam Cheong Street, Lai Chi Kok Road, Shanghai Street and Bute Street.

Mong Kok to Tuen Mun Pier-Head: via Bute Street, Nathan Road, Cheung Sha Wan Road, Lai Chi Kok Road, Kwai Chung Road, Tsuen Wan Road, Tuen Mun Road, Wong Chu Road, Hoi Wong Road, Hoi Chu Road, Tuen Mun Heung Sze Wui Road, Pui To Road, Tsun Wen Road, Tsing Tin Road, Tin King Road, Leung King Bus Terminus, Tin King Road, Ming Kum Road, Tsing Wun Road, Lung Mun Road and Wu Chui Road.

Timetable

From Tuen Mun Pier-head

From Mong Kok

Frequency minutes

12.10 a.m. - 4.30 p.m.

12.10 a.m. - 5.30 p.m.

26/30

Faretable

\$15.00 per single journey

Journey time 49 minutes

# New Territories PLB (Scheduled) Service Route No. 48S

(All Night Service)

Route-35.4 km

Leung King Estate to Mong Kok: via Tin King Road, Tsing Tin Road, Tsuen Wen Road, Shek Pai Tau Road, Ming Kum Road, Tsing Wun Road, Lung Mun Road, Wu Chui Road, Tuen Mun Pier-head Transport Interchange, Wu Chui Road, Wu King Road, Hoi Wong Road, Hoi Chu Road, Tuen Mun Heung Sze Wui Road, Tuen Hing Road, Tuen Mun Road, Tsuen Wan Road, Kwai Chung Road, Cheung Sha Wan Road, Nam Cheong Street, Lai Chi Kok Road, Shanghai Street and Bute Street.

Mong Kok to Leung King Estate: via Bute Street, Nathan Road, Cheung Sha Wan Road, Lai Chi Kok Road, Kwai Chung Road, Tsuen Wan Road, Tuen Mun Road, Tuen Hi Road, Tuen Lung Street, Tuen Mun Heung Sze Wui Road, Hoi Chu Road, Hoi Wong Road, Wu King Road, Wu Chui Road, Lung Mun Road, Tsing Wun Road, Ming Kum Road, Shek Pai Tau Road, Tsuen Wen Road, Tsing Tin Road and Tin King Road.

Timetable

From Leung King Estate

From Mong Kok

Frequency minutes

12.00 midnight - 4.15 a.m.

12.00 midnight - 5.15 a.m.

26/30

\$15.00 per single journey

Journey time

47 minutes

# New Territories PLB (Scheduled) Service Route No. 50K

Route-5.1 km

Sheung Shui KCR Station to Hang Tau: via San Wan Road, Lung Sum Avenue, San Fung Avenue, Po Wan Road, Po Shek Wu Road, Fan Kam Road, Castle Peak Road, Road SR7, Hang Tau Road and access road to Hang Tau Village.

Hang Tau to Sheung Shui KCR Station: via access road to Hang Tau Village, Hang Tau Road, Road SR7, Castle Peak Road, Fan Kam Road, Po Shek Wu Road, Po Wan Road, San Fung Avenue, Tsun Fu Street, San Tsoi Street, San Fat Street, Lung Sum Avenue and Lung Wan Street.

#### Timetable

From Sheung Shui From Hang Tau

Frequency minutes

6.00 a.m. - 9.30 p.m.

6.00 a.m. - 9.30 p.m.

5/10

Note:

Additional journeys are operated between Sheung Shui KCR Station and Kwu Tung (South) during the period from 6.00 a.m. to 8.30 p.m. daily at a frequency of 10/15 minutes.

#### **Faretable**

Hang Tau

\$2.50 Castle Peak Road/Road SR7

\$3.50 \$2.50 Sheung Shui KCR Station

Student concessionary fare: \$3.00

Kwun Tung (South)

\$2,50 Castle Peak Road/Road SR7

\$3.50 \$2.50 Sheung Shui KCR Staion

Journey time

15 minutes

# New Territories PLB (Scheduled) Service Route No. 51K

### Route--5.4 km

Sheung Shui KCR Station to Ho Sheung Heung: via San Wan Road, San Fung Avenue, Po Wan Road, Po Shek Wu Road, Fan Kam Road, Castle Peak Road and access road to Ho Sheung Heung. Ho Sheung Heung to Sheung Shui KCR Station: via access road to Ho Sheung Heung, Castle Peak Road, Fan Kam Road, Po Shek Wu Road, Po Wan Road, San Fung Avenue, Tsun Fu Street, San Tsoi Street, San Fat Street, Lung Sum Avenue and Lung Wan Street.

Timetable

From Sheung Shui KCR Station

From Ho Sheung Heung

Frequency minutes

5.45 a.m. - 10.45 p.m.

5.45 a.m. - 10.45 p.m.

7/15

Ho Sheung Heung

\$2.50 Castle Peak Road j/w access road to Ho Sheung Heung

\$4.00 \$2.80 Sheung Shui KCR Station

Student concessionary fare: \$3.00

Journey time 15 minutes

# New Territories PLB (Scheduled) Service Route No. 52A

Route-1.8 km

Fauling KCR Station to Wing Fuk Centre: via Fanling KCR Station Forecourt, Sha Tau Kok Road (Lung Yeuk Tau), Fan Leng Lau Road, Wo Muk Road, Wo Tai Street and Wo Mun Street. Wing Fuk Centre to Fanling KCR Station: via Wo Mun Street, Luen On Street, Wo Muk Road, Fan Leng Lau Road, Sha Tau Kok Road (Lung Yeuk Tau), San Wan Road and Fanling KCR Station Forecourt.

Timetable

From Fanling KCR Station

From Wing Fuk Centre

Frequency minutes

7.00 a.m. - 11.30 p.m.

7.00 a.m. - 11.30 p.m

7/15

**Faretable** 

\$2.00 per single journey

Journey time

10 minutes

## New Territories PLB (Scheduled) Service Route No. 54A

Route-1.8 km

Fanling KCR Station to Wing Fuk Centre: via Fanling KCR Station Forecourt, Sha Tau Kok Road (Lung Yeuk Tau), Fan Leng Lau Road, Wo Muk Road, Wo Tai Street and Wo Mun Street. Wing Fuk Centre to Fanling KCR Station: via Wo Mun Street, Luen On Street, Wo Muk Road, Fan Leng Lau Road, Sha Tau Kok Road (Lung Yeuk Tau), San Wan Road and Fanling KCR Station Forecourt.

Timetable

From Fanling KCR Station From Wing Fuk Centre Frequency minutes

7.10 a.m. - 11.30 p.m.

7.00 a.m. - 11.20 p.m.

20

Faretable

\$2.00 per single journey

Journey time

## New Territories PLB (Scheduled) Service Route No. 52K

#### Route-7 km

Fanling KCR Station to Ping Che: via Fanling KCR Station Forecourt, Sha Tau Kok Road (Lung Yeuk Tau), Fan Leng Lau Road, Wo Tai Street, Luen Hing Street, Wo Lung Street, Luen Shing Street, Wo Tai Street, Luen On Street, Sha Tau Kok Road (Lung Yeuk Tau) and Ping Che Road.

Ping Che to Fanling KCR Station: via Ping Che Road, Sha Tau Kok Road (Lung Yeuk Tau), Luen On Street, Luen Wo Road, Luen Fat Street, Wo Tai Street, Fan Leng Lau Road, Sha Tau Kok Road (Lung Yeuk Tau), San Wan Road and Fanling KCR Station Forecourt.

## Timetable

From Fanling KCR Station

<del>-</del>		minutes
5.50 a.m 11.35 p.m.	5.30 a.m 11.35 p.m	4/10

From Wing Fuk Centre

Frequency

#### Notes:

Additional journeys are operated between:

- Fanling KCR Station and Hok Tau during the period 5.00 a.m. to 8.00 p.m. daily at a frequency of 10 minutes.
- Fanling KCR Station and Fu Tei Pai during the period 6.00 a.m. to 8.15 p.m. daily at a frequency of 8/10 minutes.
- Fanling KCR Station and Kwan Tei (North) during the period 6.30 a.m. to 8.45 p.m. daily at a frequency of 25/30 minutes.
- 4. Fanling KCR Station and Luen Wo Hui (Circular) during the period 7.00 a.m. to 10.00 p.m. daily at a frequency of 7 minutes. This short working should have at least 3 vehicles.
- Fanling KCR Station and Siu Hang Tsuen during the period 7.00 a.m. to 7.00 p.m.at a frequency of 30/60 minutes.

## Faretable

Ping Che

\$3.30 Luen Wo Hui

\$3.80 \$2.00 Fanling KCR Station

(\$3.50 per single journey between Fanling KCR Station and Hok Tau, \$3.50 per single journey between Fanling KCR Station and Fu Tei Pai and \$3.50 per single journey between Fanling KCR Station and Kwan Tei (North)).

Journey time

20 minutes

# New Territories PLB (Scheduled) Service Route No. 53K

## Route-6.1 km

Fan Leng Wai to Luen Wo Hui via Fanling KCR Station (Circular): via Fan Leng Nam Wai, San Wan Road, Fanling KCR Station Forecourt, Sha Tau Kok Road (Lung Yeuk Tau), Fan Leng Lau Road, Wo Tai Street, Road 19/1, Road 19/2, Luen On Street, Wo Tai Street, Luen Cheong Street, Luen Wo Road, Luen Fat Street, Wo Tai Street, Fan Leng Lau Road, Sha Tau Kok Road (Lung Yeuk Tau) San Wan Road, Fanling KCR Station Forecourt, San Wan Road, Pik Fung Road, Jockey Club Road, Fan Leng Pak Wai access road and Fan Leng Nam Wai.

Timetable

From Fan Leng Wai	Frequency minutes
7.00 a.m. – 9.00 a.m.	20
5.00 p.m. – 7.00 p.m	20

**Faretable** 

Fan Leng Wai

\$2.50 Fanling KCR Station

\$2.50 \$2.00 Luen Wo Hui

Journey time

20 minutes

# New Territories PLB (Scheduled) Service Route No. 54K

# Route-7 km

Fanling KCR Station to Lung Yeuk Tau (Circular): via Fanling KCR Station Forecourt, Sha Tau Kok Road, (Lung Yeuk Tau), Fan Leng Lau Road, Wo Tai Street, Luen Cheong Street, Luen Wo Road, Luen Fat Street, Wo Tai Street, Fan Leng Lau Road, Lok Yip Road, On Chuen Street, access road to Shum Him Tong, Ma Wat Wai, Lo Wai, Tsz Tong Tsuen and Tung Kok Wai, Uturn, access road to Tung Kok Wai, access road to Wing Ning Tsuen, First Bridge, Sha Tau Kok Road (Lung Yeuk Tau), Luen On Street, Luen Wo Road, Luen Fat Street, Wo Tai Street, Road L8, Sha Tau Kok Road (Lung Yeuk Tau), San Wan Road and Fanling KCR Station Forecourt.

Timetable

From Fanling KCR Station	Frequency minutes
6.00 a.m 10.30 p.m.	10/20

Faretable

Fanling KCR Station \$2.00 Luen Wo Hui \$3.00 \$3.00 Lung Yeuk Tau

Journey time 25 minutes

# New Territories PLB (Scheduled) Service Route No. 55K

# Route-14.9 km

Sheung Shui KCR Station to Sha Tau Kok (Shun Lung Street): via San Wan Road, Lung Sum Avenue, Jockey Club Road, Sha Tau Kok Road, Road L8, Wo Tai Street, Luen Hing Street, Wo Lung Street, Luen Shing Street, Wo Tai Street, Luen On Street, Sha Tau Kok Road and Shun Lung Street.

Sha Tau Kok (Shun Lung Street) to Sheung Shui KCR Station: via Shun Lung Street, Sha Tau Kok Road, Luen On Street, Luen Wo Road, Luen Fat Street, Wo Tai Street, Road L8, Sha Tau Kok Road, Jockey Club Road, Fu Hing Street, San Fat Street, Lung Sum Avenue and Lung Wan Street.

Timetable

From Sheung Shui KCR Station From Sha Tau Kok Frequency minutes

6.30 a.m. - 11.00 p.m.

6.00 a.m. - 10.30 p.m.

4/10

#### Note:

Additional journeys are operated between Sheung Shui KCR Station and Luen Wo Hui during the period 6.00 a.m. to 8.00 p.m. daily at a frequency of 12 minutes.

#### Faretable

Journey time

35 minutes

# New Territories PLB (Scheduled) Service Route No. 56A

Route-1.8 km

Fanling KCR Station to Wing Fuk Centre: via Fanling KCR Station Forecourt, Sha Tau Kok Road (Lung Yeuk Tau), Fan Leng Lau Road, Wo Muk Road, Wo Tai Street and Wo Mun Street.

Wing Fuk Centre to Fanling KCR Station: via Wo Mun Street, Luen On Street, Wo Muk Road, Fan Leng Lau Road, Sha Tau Kok Road (Lung Yeuk Tau), San Wan Road and Fanling KCR Station forecourt.

Timetable

From Fanling KCR Station

From Wing Fuk Centre

Frequency minutes

7.00 a.m. - 8.00 p.m.

7.00 a.m. - 8.00 p.m.

7/15

Faretable

\$2.00 per single journey

Journey time

10 minutes

## New Territories PLB (Scheduled) Service Route No. 56K

### Route-11.4 km

Fanling KCR Station to Luk Keng: via Fanling KCR Station Forecourt, Sha Tau Kok Road, Fan Leng Lau Road, Wo Tai Street, Luen Hing Street, Wo Lung Street, Luen Shing Street, Wo Tai Street, Luen On Street, Sha Tau Kok Road and Luk Keng Road.

Luk Keng to Fanling KCR Station: via Luk Keng Road, Sha Tau Kok Road, Luen On Street, Luen Wo Road, Luen Fat Street, Wo Tai Street, Fan Leng Lau Road, Sha Tau Kok Road, San Wan Road and Fanling KCR Station Forecourt.

(Special journeys are operated via Luk Keng Road, Sha Tau Kok Road, Shun Lung Street, Road Li and Sha Tau Kok Market during the period form 6.30 a.m. to 9.30 a.m.)

### Timetable

From Fanling KCR Station From Luk Keng Frequency minutes

6.00 a.m. - 7.00 p.m.

6.30 a.m. - 7.00 p.m.

20

### Notes:

Additional journeys are operated between:

- Fanling KCR Station and Kwai Tau Leng during the period 6.30 a.m. to 7.00 p.m. daily at a frequency of 30 minutes;
- Fanling KCR Station and Man Uk Bin during the period 6.30 a.m. to 8.00 p.m. daily at a frequency of 20 minutes;
- Fanling KCR Station and Wo Hang during the period 6.30 a.m. to 7.00 p.m. daily at a frequency of 20 minutes; and
- Fanling KCR Station and Luen Wo Hui (Circular) during the period 7.00 a.m. to 8.00 p.m. daily at a frequency of 20 minutes.
- Fanling KCR Station and Siu Hang Tsuen during the period 7.00 a.m. to 7.00 p.m. daily at a frequency of 30/60 minutes.

### Faretable

Luk Keng

\$3.30 Luk Keng Road/Sha Tau Kok Road

\$6,00 \$5.50 Fanling KCR Station

(\$2.00 per single journey between Fanling KCR Station and Luen Wo Hui and Wing Fuk Centre, \$3.50 per single journey between Fanling KCR Station and Siu Hang Tsuen, \$4.40 per single journey between Luk Keng and Sha Tau Kok Market, and \$5.50 per single journey between Fanling KCR Station and Kwai Tau Leng, Man Uk Bin and Wo Hang)

Journey time

30 minutes

# New Territories PLB (Scheduled) Service Route No. 57K

# Route--5.5 km

Sheung Shui KCR Station To Tong Kung Leng: via San Wan Road, Lung Sum Avenue, San Fung Avenue, San Tsoi Street, Fu Hing Street, San Fung Avenue, Po Wan Road, Po Shek Wu Road, Fan Kam Road and access road to Tong Kung Leng.

Tong Kung Leng to Sheung Shui KCR Station: via access road to Tong Kung Leng, Fan Kam Road, Po Shek Wu Road, Po Wan Road, San Fung Avenue, San Tsoi Street, Fu Hing Street, San Fung Avenue, Lung Sum Avenue and Lung Wan Street.

#### Timetable

From Sheung Shui KCR Station

From Tong Kung Leng

Frequency minutes

6.00 a.m. - 8.30 p.m.

6.00 a.m. - 8.30 p.m.

8/18

## Note:

Additional journeys are operated between Sheung Shui KCR Station and Tsiu Keng between the period 6.00 a.m. and 8.30 p.m. daily at a frequency of 8/18 minutes.

## Faretable

\$3.40 per single journey

Journey time

# New Territories PLB (Scheduled) Service Route No. 58K

Route—3.5 km

Sheung Shui KCR Station to Ping Kong: Via San Wan Road, Lung Sum Avenue, San Fung Avenue, San Tsoi Street, Fu Hing Street, San Fung Avenue, Po wan Road, Po Shek Wu Road, Fan Kam Road and access road to Ping Kong.

Ping Kong to Sheung Shui KCR Station: Via San access road to Ping Kong, Fan Kam Road, Po Shek Wu Road, Po Wan Road, San Fung Avenue, San Tsoi Street, Fu Hing Street, San Fung Avenue, Lung Sam Avenue and Lung Wan Street.

Timetable

From Sheung Shui KCR Station

From Ping Kong

Frequency minutes

6.00 a.m. - 8.36 p.m.

6.14 a.m. - 8.38 p.m.

10/18

Faretable

\$3.00 per single journey

Journey time

10 minutes

## New Territories PLB (Scheduled) Service Route No. 58S

(All Night Service)

Route-32 km

Mong Kok MTR Station to Sheung Shui KCR Station: Via Mong Kok Road, Sai Yeung Choi Street South, Argyle Street, Waterloo Road, Lion Rock Tunnel, Lion Rock Tunnel Road, Sha Tin Road, Tolo Highway, Kwong Fuk Road, Wan Tau Street, Heung Sze Wui Road, Po Heung Street, Po Heung Bridge, On Cheung Road, On Chee Road, Ting Kok Road, Tai Po Tai Wo Road, Tai Po Road Tai Wo, Lam Kam Interchange, Tai Wo Service Road West, Wo Hop Shek Interchange, Jockey Club Road, San Wan Road, Sha Tau Kok Road, Feng Leng Lau Road, Wo Tai Street, Luen Cheong Street, Luen Wo Road, Luen Fat Street, Wo Tai Street, Feng Leng Lau Road, Sha Tau Kok Road, Jockey Club Road, Fu Hing Street, San Fung Avenue, Lung Sum Avenue, Lung Sum Avenue and Lung Wan Street.

Sheung Shui KCR Station to Mong Kok MTR Station: via San Wan Road, Lung Sum Avenue, Jockey Club Road, Fu Hing Street, San Fung Avenue, Lung Sum Avenue, Jockey Club Road, Sha Tau Kok Road, Feng Leng Lau Road, Wo Tai Street, Luen Cheong Street, Luen Wo Road, Luen Fat Street, Wo Tai Street, Feng Leng Lau Road, Sha Tau Kok Road, San Wan Road Jockey Club Road, Wo Hop Shek Interchange, Tai Wo Service Road West, Lam Kam Interchange, Tai Po Road Tai Wo, Tai Po Tai Wo Road, Ting Kok Road, On Chee Road, On Cheung Road, Po Heung Bridge, Po Heung Street, Kwong Fuk Road, Tolo Highway, Sha Tin Road, Lion Rock Tunnel Road, Lion Rock Tunnel, Waterloo Road, Prince Edward Road West, Sai Yee Street and Mong Kok Road.

Timetable

From Sheung Shui KCR Station

From Mong Kok MTR Station

Frequency minutes

12.00 midnight - 4.20 a.m.

12.00 midnight – 4.20 a.m.

10/15

Note:

Additional journeys are operated between Mong Kok MTR Station and Tai Po (Ting Kok Road) during the period 12.40 a.m. and 4.00 a.m. daily at a frequency of 10/15 minutes. During this period, the regular services between Mong Kok MTR Station and Sheung Shui KCR Station will omit the section of journey between Kwong Fuk Road and Tai Po Road and will observe the section of Tolo Highway between Island House Interchange and Lam Kam Road Interchange.

Mong Kok MTR Station

\$12.50 Tai Po

\$14.50 \$4.50 Luen Wo Hui

\$14.50 \$4.50 \$2.80 Sheung Shui KCR Station

Journey time

45 minutes

## New Territories PLB (Scheduled) Service Route No. 59K

## Route-13.1 km

Sheung Shui KCR Station to Lin Ma Hang: via San Wan Road, Lung Sum Avenue, San Shing Avenue, San Fung Avenue, Jockey Club Road, Man Kam To Road, Lin Ma Hang Road and access road to Lin Ma Hang.

Lin Ma Hang to Sheung Shui KCR Station: via access road to Lin Ma Hang, Lin Ma Hang Road, Man Kam To Road, Jockey Club Road, Po Shek Wu Road, Po Wan Road, San Fung Avenue, San Tsoi Street, Fu Hing Street, San Fung Avenue, Lung Sum Avenue and Lung Wan Street.

#### Timetable

From Sheung Shui KCR Station	From Lin Ma Hang	Frequency minutes
7.00 a.m 8.30 p.m.	6.30 a.m 8.00 p.m	30

#### Notes:

Additional journeys are operated between:

- Sheung Shui KCR Station and Nga Yiu during the period 6.30 a.m. to 8.00 p.m. daily at a frequency of 25/30 minutes.
- (2) Sheung Shui KCR Station and San Uk Ling during the period 6.30 a.m. to 10.35 a.m. daily at a frequency of 20/25 minutes.
- (3) Sheung Shui KCR Station and Heung Yuen Wai Village during the period 11.00 a.m. to 7.20 p.m. daily at a frequency of 30 minutes.

## Faretable

Sheung Shui KCR Station

\$3.50 San Uk Ling

\$4.00 \$3.50 Nga Yiu/Ta Kwu Ling Police Station

\$4.50 \$3.50 \$3.50 Heung Yuen Wai

\$5.00 \$4.00 \$3.50 \$3.50 Lin Ma Hang

Journey time

30 minutes

# New Territories PLB (Scheduled) Service Route No. 60K

#### Route-4.6 km

Sha Tin KCR Station To Fo Tan Cottage Area: via Shatin Station Circuit, Sha Tin Rural Committee Road, Yuen Wo Road, Wo Che Street, Fung Shun Street, Tak Hau Street, Yuen Wo Road, Fo Tan Road, Tsung Tau Ha Road, Au Pui Wan Street, Kwei Tei Street, Wong Chuk Yeung Street and Kwai Tei Sun Chuen Road.

Fo Tau Cottage Area to Sha Tin KCR Station: via Kwai Tei Sun Chuen Road, Wong Chuk Yeung Street, Kewi Tei Street, Fo Tan Road, Tsung Tau Ha Road, Au Pui Wan Street, Min Fong Street, Fo Tan Road, Yuen Wo Road, Sha Tin Rural Committee Road and Shatin Station Circuit.

Journeys are diverted via Sha Tin Station Circuit, Sha Tin Rural Committee Road, Tai Po Road and Fo Tan Road from 8.00 a.m. to 9.45 a.m. on weekdays except public holidays.

#### Notes:

(1) Short-wroking service is operated as Route 60P between Sha Tin KCR Station and Kwei Tei Street according to the following routeing:

Sha Tin KCR Station to Kwei Tei Street: via Sha Tin Station Circuit, Sha Tin Rural Committee Road, Yuen Wo Road, Wo Che Street, Fung Shun Street, Tak Hau Street, Yuen Wo Road, Fo Tan Road, Tsung Tau Ha Road, Au Pui Wan Street and Kwei Tei Street.

Kwei Tei Street to Sha Tin KCR Station: via Wong Chuk Yeung Street, Sui Wo Road, Fo Tan Road, Yuen Wo Road, Sha Tin Rural Committee Road and Sha Tin Station Circuit.

Journeys are diverted via Sha Tin Station Circurit, Sha Tin Rural Committee Road, Tai Po Road and Fo Tan Road from 8.00 a.m. to 9.45 a.m. on weekdays except public holidays.

- (2) Special short-working service is operated between Fung Shun Street and Fo Tan Cottage area from 8.00 a.m. to 9.45 a.m. on weekdays except public holidays at a frequency of 5 to 10 minutes.
- (3) Additional recreation service is operated between Sha Tin KCR Station and Sha Tin Racecourse (Penfold Park) from 10,00 a.m. to 6.00 p.m. on non-racing Sundays and public holidays at a fequency of 15 minutes.

### Timetable

From Sha Tin KCR Station	From Fo Tan Cottage Area	Frequency minutes
	Mondays to Saturdays	
6.06 a.m 12.06 a.m.	6.00 a.m. – 12.00 midnight	3/5
	Sundays and Public Holidays	
6.06 a.m. – 12.06 a.m.	6.00 a.m 12.00 midnight	. 5
Short-working service Route 60P	between Sha Tin KCR Station and Kwei Tei St	reet
From Sha Tin KCR Station	From Kwei Tei Street	Frequency minutes

## **Faretable**

\$3.30 per single journey

 $\cdot$  7.00 a.m. - 8.00 p.m.

(Au Pui Wan Street to Fo Tan Cottage Area- \$2.20)

Special morning service between Fung Shun Street and Fo Tan Cottage area—\$3.30 per single journey

7.00 a.m. - 8.00 p.m.

Additional recreation service between Sha Tin KCR Station and Sha Tin Racecourse (Penfold Park)—\$3.30 per single journey

Short-working service Route 60P between Sha Tin KCR Station and Kwei Tei Street

\$3.30 per single journey

Journey time

17 minutes

# New Territories PLB (Scheduled) Service Route No. 61M

### Route-5.3 km

World-wide Gardens to Kowloon Tong MTR Station: via Lung Pak Street, Chung Pak Road, Hung Mui Kuk Road, Lion Rock Tunnel Road, Lion Rock Tunnel, Waterloo Road, Cornwall Street, Kent Road and Suffolk Road.

Kowloon Tong MTR Station to World-wide Gardens: via Suffolk Road, Waterloo Road, Lion Rock Tunnel, Lion Rock Tunnel Road, Hung Mui Kuk Road, Chung Pak Road and Lung Pak Street.

All-night service between Lek Yuen/Wo Che and Mong Kok MTR Station (Circular): via Tak Hau Street, Yuen Wo Road, Sha Tin Rural Committee Road, Sha Tin Wai Road, Sha Kok Street, Tai Chung Kiu Road, Lion Rock Tunnel Road, Lion Rock Tunnel, Waterloo Road, Prince Edward Road West, Sai Yee Street, Mong Kok Road, Sai Yeung Choi Street, Argyle Street, Waterloo Road, Lion Rock Tunnel, Lion Rock Tunnel Road, Tai Chung Kiu Road, Sha Kok Street, Sha Tin Wai Road, Sha Tin Rural Committee Road, Yuen Wo Road, Wo Che Street, Fung Shun Street and Tak Hau Street.

Timetable

From World-wide Gardens

From Kowloon Tong MTR Station

Frequency minutes

Daily

6.45 a.m. - 11.50 p.m.

7.00 a.m. - 11.10 p.m.

15/30

All-night service between Lek Yuen/Wo Che and Mong Kok MTR Station (Circular)

From Lek Yuen/Wo Che

12.30 a.m. - 5.00 a.m.

15/30 minutes

**Faretable** 

\$6.00 per single journey

All-night service between Lek Yeun/Wo Che and Mong Kok MTR Station (Circular) \$9.00 per single journey

Journey time

15 minutes

## New Territories PLB (Scheduled) Service Route No. 62K

Route-6.0 km

Sha Tin KCR Station to Shatin Lodge: via Sha Tin Station Circuit, Sha Tin Rural Committee Road, Yuen Wo Road, Wo Che Street, Fung Shun Street, Tak Hau Street, Yuen Wo Road, Fo Tan Road, Tsung Tau Ha Road, Lok Lam Road, Lok Kwai Path, Lok Lam Road and Lok Fung Path.

Shatin Lodge to Sha Tin KCR Station: via Lok Fung Path, Lok Lam Road, Tsung Tau Ha Road, Au Pui Wan Street, Min Fong Street, Fo Tan Road, Yuen Wo Road, Sha Tin Rural Committee Road and Sha Tin Station Circuit.

Timetable
-----------

From Sha Tin KCR Station	From Shatin Lodge	Frequency minutes
	Mondays to Saturdays	
6.05 a.m. – 11.15 p.m.	6.20 a.m. – 11.30 p.m.	5/10
	Sundays and Public Holidays	
6.10 a.m 11.15 p.m.	6.25 a.m 11.30 p.m.	10/12

Faretable .

\$3.30 per single journey
(Tsung Tau Ha Road to Shatin Lodge—\$2.20)

Journey time
14 minutes

# New Territories PLB (Scheduled) Service Route No. 63K

Route-4.0 km

Pak Tin (Mui Lee T.H.A.) to Tai Wai KCR Station (Tsuen Nam Road) (Circular): via Heung Fan Liu Street, Mei Tin Road, Tai Po Road, Tai Wai Road, Chik Chuen Street, Shing Ho Road, Chik Fuk Street, Chik Luk Lane, Tsuen Nam Road, Tai Wai Raod, Tai Po Road, Mei Tin Road and Heung Fan Liu Street.

Special circular trips are operated as Route 63P between Mei Tin Road and Tai Wai KCR Station (Tsuen Nam Road) via May Shing Court between 7.30 a.m. and 9.30 a.m. at a frequency of 6 minutes.

All-night service between Pak Tin (Mui Lee T.H. A.) and Mong Kok MTR Station (Circular): via Heung Fan Liu Street, Mei Tin Road, Che Kung Miu Road, Hin Keng Street, Fu Kin Street, Tin Sam Street, Hung Mui Kuk Road, Lion Rock Tunnel Road, Lion Rock Tunnel, Waterloo Road, Prince Edward Road West, Sai Yee Street, Mong Kok Road, Sai Yeung Choi Street, Argyle Street, Waterloo Road, Lion Rock Tunnel Road, Hung Mui Kuk Road, Tin Sam Street, Fu Kin Street, Hin Keng Street, Che Kung Miu Road, Mei Tin Road and Heung Fan Liu Street.

Timetable

From Pak Tin (Mui Lee T.H.A.)	Frequency minutes
Daily	
6.30 a.m 11.34 p.m.	8/10

Special service Route 63P between Mei Tin Road and Tai Wai KCR Station (Tsuen Nam Road) (Circular):

From Mei Tin Road	Frequency minutes
7.30 a.m. – 9.30 a.m.	6

All-night service between Pak Tin (Mui Lee T.H.A.) and Mong Kok MTR Station (Circular):

From Pak Tin (Mui Lee T.H.A.)
Frequency
minutes

12.30 a.m. - 5.00 a.m. 15/30

Faretable

\$2.20 per single journey
Special service Route 63P between Mei Tin Road and Tai Wai KCR Station (Tsuen Nam Road)
(Circular)
\$2.20 per single journey

All-night service between Pak Tin (Mui Lee T.H.A.) and Mong Kok MTR Station (Circular): \$9.00 per single journey

Journey time
18 minutes

# New Territories PLB (Scheduled) Service Route No. 64K

Route-2.5 km

Fu Shan to Tai Wai KCR Station: via Lower Shing Mun Road, Tai Po Road, Tai Wai Road, Chik Chuen Street, Shing Ho Road, Chik Fuk Street, Chik Luk Lane, Tsuen Nam Road, Tai Wai Road, Chik Fai Street, Mei Tin Road, Che Kung Miu Road and Tai Wai Interim Transport Interchange.

Tai Wai KCR Station to Fu Shan: via Tai Wai Interim Transport Interchange, Mei Tin Road, Chik Wan Street and Lower Shing Mun Road.

Timetable

From Fu Shan From Tai Wai KCR Station Frequency minutes

Daily

6.30 a.m. - 11.30 p.m. 6.30 a.m. - 11.30 p.m. 15/20

Faretable

\$2.50 per single journey

Journey time

7 minutes

# New Territories PLB (Scheduled) Service Route No. 65K

Route-9.6 km

Wong Nai Tau to Fo Tan KCR Station: via Siu Lek Yuen Road, Kwong Sin Street, unnamed road, Ngau Pei Sha Street, Chap Wai Kon Street, Siu Lek Yuen Road, Tai Chung Kiu Road, Sha Tin Rural Committee Road, Yuen Wo Road, Tam Kon Po Street, Sha Tin Centre Street, Wang Pok Street, Yeun Wo Road, Sha Tin Rural Committee Road, Tai Po Road, Fo Tan Road, Tsung Tau Ha Road, Au Pui Wan Street, Min Fong Street, Wo Shing Street, Wo Heung Street and Au Pui Wan Street.

Fo Tan KCR Station to Wong Nai Tau: via Au Pui Wan Street, Min Fong Street, Fo Tan Road. Tai Po Road, Sha Tin Rural Committee Road, Yuen Wo Road, Tam Kon Po Street, Sha Tin Centre Street, Wang Pok Street, Yuen Wo Road, Sha Tin Rural Committee Road, Tai Chung Kiu Road, Siu Lek Yuen Road, Chap Wai Kon Street, Ngau Pei Sha Street, unnamed road, Kwong Sin Street and Siu Lek Yuen Road.

All-night service between Wong Nai Tau and Mong Kok MTR Station (Circular): via Siu Lek Yuen Road, Kwong Sin Street, unnamed road, Ngau Pei Sha Street, Chap Wai Kon Street, Ngan Shing Street, Siu Lek Yuen Road, Tai Chung Kiu Road, Lion Rock Tunnel Road, Lion Rock Tunnel, Waterloo Road, Prince Edward Road West, Sai Yee Street, Mong Kok Road, Sai Yeung Choi Street, Argyle Street, Waterloo Road, Lion Rock Tunnel, Lion Rock Tunnel Road, Tai Chung Kiu Road, Siu Lek Yuen Road, Ngan Shing Street, Chap Wai Kon Street, Ngau Pei Sha Street, unnamed road, Kwong Sin Street and Sin Lek Yuen Road.

PET+	7 7
Timeta	

From Wong Nai Tau Frequency From Fo Tan KCR Station minutes Mondays to Saturdays 4/10 5.57 a.m. – 11.20 p.m. 6.06 a.m. - 11.20 p.m. Sundays and Public Holidays 10

6.00 a.m. - 11.00 p.m.

6.10 a.m. - 11.10 p.m.

All-night service between Wong Nai Tau and Mong Kok MTR Station (Circular):

From Wong Nai Tau

12.30 a.m. - 5.00 a.m.

20/30 minutes

Faretable

\$4.00 per single journey

(Wong Nai Tau to Sha Tin Town Centre - \$3.20)

(Sha Tin Town Centre to Fo Tan KCR Station - \$2.80)

(Fo Tan KCR Station to Sha Tin Town Centre - \$2.80)

(Sha Tin Town Centre to Wong Nai Tau - \$3.20)

All-night service between Wong Nat Tau and Mong Kok MTR Station (Circular)

\$8.00 per single journey

Journey time
25 minutes

# New Territories PLB (Scheduled) Service Route No. 66K

#### Route-5.6 km

Kau To to Sha Tin KCR Station: via Ma Ling Path, Ma Lok Path, Kau To Shan Road, Tai Po Road, Sha Tin Rural Committee Road, Yuen Wo Road, Tam Kon Po Street, Sha Tin Centre Street, Wang Pok Street, Yuen Wo Road, Sha Tin Rural Committee Road and Sha Tin Station Circuit.

Sha Tin KCR Station to Kau To: via Sha Tin Station Circuit, Sha Tin Rural Committee Road, Yuen Wo Road, Tam Kon Po Street, Sha Tin Centre Street, Wang Pok Street, Yuen Wo Road, Sha Tin Rural Committee Road, Tai Po Road, Kau To Shan Road, Ma Lok Path and Ma Ling Path.

Timetable

From Kay To

From Sha Tin KCR Station

Frequency

minutes

Mondays to Saturdays

6.30 a.m. - 11.00 p.m.

6.45 a.m. - 10.45 p.m.

10/15

Sundays and Public Holidays

6.30 a.m. - 11.00 p.m.

6.45 a.m. - 10.45 p.m.

15

Faretable

\$4.00 per single journey

Journey time

15 minutes

## New Territories PLB (Scheduled) Service Route No. 67K

# Route-6.0 km

A Kung Kok to Sha Tin KCR Station: via A Kung Kok Street, Sha Tin Hospital, A Kung Kok Street, A Kung Kok Shan Road, A Kung Kok Street, Shek Mun Interchange, Tai Chung Kiu Road, Sha Tin Rural Committee Road and Sha Tin Station Circuit.

Sha Tin KCR Station to A Kung Kok: via Sha Tin Station Circuit, Sha Tin Rural Committee Road, Tai Chung Kiu Road, Shek Mun Interchange, A Kung Kok Street, Sha Tin Hospital and A Kung Kok Street.

Timetabl	e

From A Kung Kok	From Sha Tin KCR Station	Frequency minutes
	Mondays to Saturdays	
6.30 a.m 11,00 p.m.	6.30 a.m 11.00 p.m.	10/15
	Sundays and Public Holidays	
6.30 a.m 11.00 p.m.	6.30  a.m. - 11.00  p.m.	10/15

\$3.40 per single journey (Sha Tin KCR Station to Ravana Garden - \$2.50) (Ravana Garden to Sha Tin KCR Station - \$2.50) (Sha Tin KCR Station to A Kung Kok Shan Road - \$3.40)

Journey time 15 minutes

## New Territories PLB (Scheduled) Service Route No. 68K

## Route-4.9 km

Sha Tin KCR Station (Pai Tau Street) to Julimount Garden: via Pai Tau Street, Sha Tin Rural Committee Road, Yuen Wo Road, Tam Kon Po Street, Sha Tin Centre Street, Pak Hok Ting Street, Sha Tin Centre Street, Lion Rock Tunnel Road, Che Kung Miu Road, Tai Wai KCR Transport Interchange, Mei Tin Road, Hung Mui Kuk Road, Tin Sam Street, Fu Kin Street, Hin Hong Street and Hin Tai Street.

Julimount Garden to Sha Tin KCR Station (Pai Tau Street): via Hin Tai Street, Hin Hong Street, Fu Kin Street, Tin Sam Street, Hung Mui Kuk Road, Che Kung Miu Road, Tai Wai KCR Transport Interchange, Mei Tin Road, Che Kung Miu Road, Lion Rock Tunnel Road, Sha Tin Centre Street, Wang Pok Street, Yuen Wo Road, Sha Tin Rural Committee Road and Pai Tau Street.

#### Note:

Additional short-working trips are operated between Julimount Garden and Tai Wai KCR Transport Interchange from 6.30 a.m. to 11.36 p.m. at a 5 to 8 minutes frequency.

#### Timetable

From Sha Tin KCR Station (Pai Tau Street)	From Julimount Garden	Frequency minutes
	Daily	
6.30 a.m 11.36 p.m.	6.30 a.m 11.36 p.m.	10/12

#### Faretable

\$3.70 per single journey
(Sha Tin KCR Station to Tai Wai KCR Transport Interchange - \$2.60)
(Tai Wai KCR Transport Interchange to Julimount Garden - \$2.60)

## Journey time

# New Territories PLB (Scheduled) Service Route No. 69K

Route-5.3 km

Sha Tin KCR Station (Pai Tau Street) to Ville De Jardin/Greenwood Terrace: via Pai Tau Street, Sha Tin Rural Committee Road, Tai Po Road, Fo Tan Road, Shan Mei Street and Sui Wo Road.

Ville De Jardin/Greenwood Terrace to Sha Tin KCR Station (Pai Tau Street): via Sui Wo Road. Shan Mei Street, Fo Tan Road, Tai Po Road, Sha Tin Rural Committee Road and Pai Tau Street.

Timetable

From Ville De Jardin/ From Sha Tin KCR Station Frequency Greenwood Terrace (Pai Tau Street) minutes 6.30 a.m. - 11.30 p.m. 6.30 a.m. - 11.30 p.m. 4/10

Faretable

\$4.70 per single journey (Sha Tin KCR Station to Sui We Court - \$3.60) (Shi Wo Court to Ville De Jardin/Greenwood Terrace - \$2.70)

Journey time 15 minutes

# New Territories PLB (Scheduled) Service Route No. 71

Route -8.4 km

Yuen Long (Yuen Long Tai Hang Street) to Shek Wu Tong (Ho Pui): via Yuen Long Tung Tai Street, Tai Lee Street, Wang Chau Road, Yuen Long On Ning Road, Sai Tai Street, Kuk Ting Street, Castle Peak Road, Long Yat Road, Castle Peak Road, Au Tau roundabout, Kam Tin Road, Kam Sheung Road and unnamed access road to Shek Wu Tong.

Shek Wu Tong (Ho Pui) to Yueu Long (Tai Hang Street): via unnamed access road to Shek Wu Tong, Kam Sheung Road, Kam Tin Road, Au Tau roundabout, Castle Peak Road, Kik Yeung Road, Yuen Long On Ning Road and Yuen Long Tai Hang Street.

Timetable

From Yuen Long From Shek Wu Tong (Ho Pui) Frequency minutes 6.00 a.m. - 8.30 p.m. 10/15

6.00 a.m. - 8.50 p.m.

Faretable

Yuen Long (Yuen Long Tai Hang Street) \$3.50 Junction of Kam Tin Road and Kam Sheung Road \$4.50 \$3.50 Shek Wu Tong (Ho Pui Tsuen)

Journey time 30 minutes

## New Territories PLB (Scheduled) Service Route No. 72

Route—10.1 km

Yuen Long (Yuen Long Tai Hang Street) to Lui Kung Tin: via Yuen Long Tung Tai Street, Tai Lee Street, Wang Chau Road, Yuen Long On Ning Road, Sai Tai Street, Kuk Ting Street, Castle Peak Road, Long Yat Road, Castle Peak Road, Au Tau roundabout, Kam Tin Road, Kam Sheung Road, Kam Tin Road and Route Twisk.

Lui Kung Tin to Yuen Long (Tai Hang Street): via Route Twisk, Kam Tin Road, Kam Sheung Road, Kam Tin Road, Au Tau roundabout, Castle Peak Road, Kik Yeung Road, Yuen Long On Ning Road and Yuen Long Tai Hang Street.

Timetable

From Yuen Long From Lui Kung Tin Frequency minutes

Daily

6.00 a.m. - 9.00 p.m. 6.05 a.m. - 8.55 p.m.

8/10

Faretable

Yuen Long (Tai Hang Street) \$3.50 Junction of Kam Tin Road and Kam Sheung Road \$4.50 \$3.50 Lui Kun Tin

Journey time

28 minutes

# New Territories PLB (Scheduled) Service Route No. 73

Route-5.0 km

Yuen Long (Fook Hong Street) to Sung Shan San Tsuen: via Sau Fu Street, Tung Lok Street, Yuen Long On Ning Road, Sai Tai Street, Kuk Ting Street, Tai Tong Road, Tai Sha Ha Road East and unnamed access road to Sung Shan San Tsuen.

Sung Shan SanTsuen to Yuen Long (Fook Hong Street): via unnamed access road to Sung Shan San Tsuen, Tai Shu Ha Road East, Tai Tong Road, Hop Yick Road, Fung Cheung Road, Castle Peak Road (Yuen Long), Kik Yeung Road, Yuen Long On Ning Road, Sau Fu Street, Tung Lok Street and Fook Tak Street.

\*Yuen Long (Fau Tsoi Street) to Tong Tau Po (Circular): via Fau Tosi Street, Tai Tong Road, Tai Shu Ha Road East, Tong Tau Po, Tai Shu Ha Road East, Tai Tong Road, Hop Yick Road, Hop Choi Street and Fau Tsoi Street.

Timetable

5.45 a.m. - 8.33 p.m.

From Yuen Long From Sung Shan San Tsuen Frequency minutes Daily 8/12

6.05 a.m. - 8.53 p.m.

Note:

\*Additional short working trips to be operated between Tong Tau Po and Yuen Long (Fau Tsoi Street) from 7.00 a.m. to 9.15 a.m. at 10 minutes interval.

### Faretable.

Inware Outward \$3.30 per single journey Yuen Long (Fook Hong Street) \$3.30 Tong Tau PO \$3.30 \$2.00 Sung Shan SanTsuen

Journey time

# New Territories PLB (Scheduled) Service Route No. 74

## Route-3.9 km

Yuen Long (Fook Hong Street) to Shing Uk Tsuen: via Sau Fu Street, Yuen Long On Ning Road, Tai Kiu Road, Yuen Long On Lok Road, Wang Lok Street, Fuk Hi Street, Fuk Yan Street. Fuk Wang Street, Fuk Hi Street, Fuk Shun Street and unnamed access road to Shing UK Tsuen.

Shing UK Tsuen to Yuen Long (Fook Hong Street): via unnamed access road to Shing UK Tsuen, Fuk Shun Street, Fuk Hi Street, Fuk Wang Street, Fuk Yan Street, Fuk Hi Street, Wang Lok Street, Ma Wang Road, Ping Wui Street, Yuen Long On Ning Road, Sau Fu Street, Tung Lok Street and Fook Tak Street.

#### Timetable

From Shing Uk Tsuen From Yuen Long Freauency minute 5.45 a.m. - 9.00 p.m.6.00 a.m. - 9.20 p.m. 8/15

#### Faretable

\$3.30 per single journe

Journey time

17 minutes

# New Territories PLB (Scheduled) Service Route No. 75

#### Route—12.8 km

Yuen Long (Fook Hong Street) to Ha Wan Tsuen: via Sau Fu Street, Tung Lok Street, Yuen Long On Ning Road, Sai Tai Street, Kuk Ting Street, Castle Peak Road (Yuen Long), Long Yat Road, Castle Peak Road (Yuen Long), Au Tau roundabout, Castle Peak Road, and Lok Ma Chau Road.

Ha Wan Tsuen to Yuen Long (Fook Hong Street): via Lok Ma Chau Road, Castle Peak Road, Au Tau roundabout, Castle Peak Road (Yuen Long), Kik Yeung Road, Yuen Long On Ning Road, Sau Fu Street, Tung Lok Street and Fook Tak Street.

### Timetable

From Yuen Long	From Ha Wan Tsuen	Frequency minutes
6.05 a.m 8.25 p.m.	5.35 a.m 8.35 p.m.	20

#### Faretable

Yuen Long (Fook Hong Street)

\$3.00 Pok Wai

\$3.50 \$3.00 Ngau Tam Mei

\$3.50 \$4.00 \$ 3.00 Castle Peak Road near its junction with Lok Ma Chau Road

\$5.00 \$4.00 \$3.50 \$3.00 Ha Wan Tsuen

# Journey time

30 minutes

# New Territories PLB (Scheduled) Service Route No. 76

### Route-11.6 km

Yuen Long (Fook Hong Street) to Siu Hom Tsuen: via Sau Fu Street, Tung Lok Street, Yuen Long On Ning Road, Sai Tai Street, Kuk Ting Street, Castle Peak Road (Yuen Long), Long Yat Road, Castle Peak Road (Yuen Long), Au Tau roundabout, Castle Peak Road, Kwu Tung Road and Ka Lung Road.

Siu Hom Tsuen to Yuen Long (Fook Hong Street): via Ka Lung Road, Kwu Tung Road, Castle Peak Road, Au Tau roundabout, Castle Peak Road (Yuen Long), Kik Yeung Road, Yuen Long On Ning Road, Sau Fu Street, Tung Lok Street and Fook Tak Street.

Timetable

From Siu Hom Tsuen From Yuen Long Frequency minutes 5.50 a.m. - 8.38 p.m. 5.30 a.m. - 8.30 p.m.12

Faretable |

Yuen Long (Fook Tak Street) \$3.00 Pok Wai \$3.50 \$3.00 Ngau Tam Mei \$4.00 \$3.50 \$3.00 Castle Peak Road near the Petrol Station \$4.50 \$4.00 \$3.50 \$2.50 Siu Hom Tsuen

Journey time

24 minutes

# New Territories PLB (Scheduled) Service Route No. 80

### Route - 7.4 km

Tsuen Wan (Chuen Lung Street/Shiu Wo Street) to Chuen Lung: via Chuen Lung Street, Shiu Wo Street, Chung On Street, Tsuen Wan Market Street, Tai Ho Road, Sha Tsui Road, Yuen Tun Circuit, unnamed link road, Tai Ho Road, Tai Ho Road flyover, Tsuen Kam Interchange, Route Twisk and access road to Chuen Lung Village.

Chuen Lung to Tsuen Wan (Chuen Lung Street/Shiu Wo Street): via access road to Chuen Lung Village, Route Twisk, Tsuen Kam Interchange, Wai Tsuen Road, Miu Kong Street, Shing Mun Road, Castle Peak Road, Chung On Street, Tsuen Wan Market Street and Chuen Lung Street.

Timetable

From Tsuen Wan

minutes 7/156.00 a.m. -- 11.45 p.m.

5.30 a.m. - 11.15 p.m.

From Chuen Lung

Frequency

Faretable

\$3.80 per single journe (Tsuen Wan Chuen Lung Street to Kwong Pan Tin Tsuen - \$2.70) (Kwong Pan Tin Tsuen to Tsuen Wan Chuen Lung Street - \$2.70)

Journey time 22 minutes

## New Territories PLB (Scheduled) Service Route No. 81

#### Route-4.1 km

Tsuen Wan (Shiu Wo Street) to Lo Wai: via Shiu Wo Street, Chung On Street, Hoi Pa Street, Chuen Lung Street, Sha Tsui Road, Texaco Road, Tsuen Kam Interchange, Wai Tsuen Road, Shek Wai Kok Road, Yi Pei Chun Road and Lo Wai Road.

Lo Wai to Tsuen Wan (Shiu Wo Street): via Lo Wai Road, Yi Pei Chun Road, Shek Wai Kok Road, Wai Tsuen Road, Tsuen Kam Interchange, Texaco Road, Tsuen Fu Street, Tsuen Wah Street, Castle Peak Road, Chung On Street, Tsuen Wan Market Street, Chuen Lung Street and Shiu Wo Street.

Timetable

From Lo Wai From Tsuen Wan Frequency minutes

5.50 a.m. – 11.45 p.m. 6.00 a.m. - 11.45 p.m.

5/15

Faretable

From Lo Wa From Tsuen Wan

Lo Wai Tsuen Wan \$3.30 Shek Wai Kok Estate \$3.30 Shek Wan Kok Estate \$3.30 \$2.00 Lo Wai \$3.30 \$2.00 Tsuen Wan

Journey time

Tsuen Wan (Shiu Wo Street)-Lo Wai: 17 minutes

# New Territories PLB (Scheduled) Service Route No. 81M

Route-1.9 km

Tsuen Wan (Shiu Wo Street) to Shek Wai Kok Estate: via Chung On Street, Hoi Pa Street, Chuen Lung Street, Sha Tsui Road, Texaco Road, Tsuen Kam Interchange, Wai Tsuen Road and Shek Wai Kok Road.

Shek Wai Kok Estate to Tsuen Wan (Shiu Wo Street): via Shek Wai Kok Road, Wai Tsuen Road, Miu Kong Street, Shing Mun Road, Castle Peak Road, Chung On Street and Shiu Wo Street.

Timetable

From Tsuen Wan From Shek Wai Kok Frequency

minutes

5/15

Daily

6.15 a.m. - 11.00 p.m. 5.45 a.m. - 11.25 p.m. 12/20

Faretable \$2.00 per single journey Journey time

12 minutes

# New Territories PLB (Scheduled) Service Route No. 82

Route—5.8 km

Tsuen Wan (Shiu Wo Street) to Shing Mun Reservoir: via Shiu Wo Street, Chung On Street, Hoi Pa Street, Chuen Lung Street, Sha Tsui Road, Texaco Road, Tsuen Kam Interchange, Wai Tsuen Road, Shek Wai Kok Road, Yi Pei Chun Road, Sam Tung UK Road, Wo Yi Hop Interchange, Wo Yi Hop Road and Shing Mun Road.

Shing Mun Reservoir to Tsuen Wan (Shiu Wo Street): via Shing Mun Road, Wo Yi Hop Road, Wo Yi Hop Interchange, Sam Tung UK Road, Yi Pei Chun Road, Shek Wai Kok Road, Wai Tsuen Road, Tsuen Kam Interchange, Texaco Raod, Sha Tsui Road roundabout, Tai Ho Road, Tsuen Wan Market Street, Chuen Lung Street and Shiu Wo Street.

Timetable

From Tsuen Wan From Shek Mun Freauency minutes

6.15 a.m. - 11.45 p.m. 5.50 a.m. - 11.30 p.m.

From Tsuen Wan

From Shing Mun

Tsuen Wan

\$3.30 Shek Wai Kok Estate

\$3.30 \$2.00 Shing Mun

Shing Mun

\$3.30 Shek Wai Kok Estate

\$3.30 \$2.00 Tsuen Wan

Journey time

20 minutes

# New Territories PLB (Scheduled) Service Route No. 82M

## Route-2.8 km

Tsuen Wan (Shiu Wo Street) to Cheung Shan Estate: via Chung On Street, Hop Pa Street, Chuen Lung Street, Sha Tsui Road, Texaco Road, Tsuen Kam Interchange, Wai Tsuen Road, Shek Wai Kok Road, Yi Pei Chun Road, Sam Tung Uk Road, Wo Yi Hop Interchange and Cheung Shan Estate Road West.

Cheung Shan Estate to Tsuen Wan (Shiu Wo Street): via Cheung Shan Estate Road West, Wo Yi Hop Interchange, Sam Tung UK Road, Yi Pei Chun Road, Shek Wai Kok Raod, Wai Tsuen Road, Miu Kong Street, Shing Mun Road, Castle Peak Road, Chung On Street, Tsuen Wan Market Street, Chun Lung Street and Shiu Wo Street.

Timetable

From Tsuen Wan

From Shek Mun

Frequency minutes

6.15 a.m. - 11.00 p.m.

5.45 a.m. - 11.00 p.m.

12/20

Faretable

\$2.40 per single journey

Journey time

15 minutes

# New Territories PLB (Scheduled) Service Route No. 83

## Route-4.7 km

Tsuen Wan (Chuen Lung Street) to Shek Yam (Shek Yam Road): via Chuen Lung Street, Sha Tsui Road, Yuen Tun Circuit, unnamed link road, Tai Ho Road, Sha Tsui Road, Texaco Road, Tsuen Fu Street, Tsuen Wah Street, Kwan Mun Han Street, Castle Peak Road, unnamed link road, Kwok Shui Road, Cheung Wing Road Gyratory, Castle Peak Road, Wo Yi Hop Road, Tai Loong Street, Tai Pak Tin Street and Tung Chi Street and Shek Yam Road.

Shek Yam (Shek Yam Road) to Tsuen Wan (Chuen Lung Street): via Shek Yam Road, Shek Yi Road, Wo Yi Hop Road, Cheung Wing Road, Cheung Wing Road Gyratory, Kwok Shui Road, Texaco Road, Sha Tsui Road, Chung On Street, Ho Pui Street and Chuen Lung Street.

\*Special circular service plying between On Chit Street and Lei Muk Road will be operated from 7.00 a.m. to 8.30 a.m., 11.00 a.m. to 1.00 p.m. and 5.00 p.m. to 6.00 p.m. during weekdyas except Sundays and Public Holidays at a frequency of 5/6 minutes.

Timetable

From Tsuen Wan (Chuen Lung Street)

From Shek Yam (Shek Yam Road)

Frequency minutes

6.10 a.m. - 11.53 p.m.

5.50 a.m. - 11.34 p.m.

5/7

\$3.10 per single journey

Special circular service: \$1.00 (student) per single journey \$1.50 (adult) per single journey

Journey time

23 minutes

# New Territories PLB (Scheduled) Service Route No. 83A

Route-10.5 km

Tsuen Wan (Chuen Lung Street) to On Yam Estate (On Chit Street) (Circular): via Chuen Lung Street, Sha Tsui Road, Yuen Tun Circuit, unnamed linked Road, Tai Ho Road, Sha Tsui Road, Texaco Road, Tsuen Fu Street, Tsuen Wah Street, Kwan Mun Han Street, Castle Peak Road, unnamed link road, Kwok Shui Road, Cheung Wing Road Gyratory, Castle Peak Road, Wo Yi Hop Road, Tai Loong Street, Tai Pak Tin Street, On Chit Street, Tai Pak Tin Street, Tung Chi Street, Shek Yam Road, Shek Yi Road, Wo Yi Hop Road, Cheung Wing Road Gyratory, Kwok Shui Road, Texaco Road, Sha Tsui Road, Chung On Street, Ho Pui Street and Chuen Lung Street.

Timetable

 From Tsuen Wan
 Frequency minutes

 6.00 a.m. - 11.30 p.m.
 15/16

Faretable

To: On Yam Estate

Tsuen Wan

\$3.10 Tai Loong Street/Tai Pak Tin Street

\$3.10 \$1.50 On Chit Street

To: Tsuen Wan On Chit Street

\$1.50 Shek Yam Road

\$3.10 \$3.10 Tsuen Wan

Journey time

46 minutes

#### New Territories PLB (Scheduled) Service Route No. 85

Route-3.5 km

Tsuen Wan (Shin Wo Street) to Fu Yung Shan (Chuk Lam Sim Yuen): via Shiu Wo Street, Chung On Street, Tsuen Wan Market street, Tai Ho Road, Sha Tsui Road, Yuen Tun Circuit, unnamed link road, Tai Ho Road, Tai Ho Road flyover, Tsuen Kam Interchange, Route Twisk, Ma Sim Pai Road, Route Twisk and Fu Yung Shan Road.

Fu Yung Shan (Chuk Lam Sim Yuen) to Tsuen Wan (Shiu Wo Street): via Fu Yung Shan Road, Route Twisk, Ma Sim Pai Road, Route Twisk, Tsuen Kam Interchange, Wai Tsuen Road, Miu Kong Street, Shing Mun Road, Castle Peak Road, Chung On Street, Tsuen Wan Market Street, Chuen Lung Street and Shiu Wo Street.

Timetable

 From Tsuen Wan
 From Fu Yung Shan
 Frequency minutes

 6.00 a.m. - 11.00 p.m.
 6.15 a.m. - 10.55 p.m.
 5/20

\$3.10 per single journey

Journey time

13 minutes

# New Territories PLB (Scheduled) Service Route No. 86

Route-5.9 km

Tsuen Wan (Chuen Lung Street) to Shek Lei (Lei Pui Street): via Chuen Lung Street, Sha Tsui Road, Yuen Tun Circurit, unnamed link road, Tai Ho Road, Sha Tsui Road, Texaco Road, Tsuen Fu Street, Tsuen Wah Street, Kwan Mun Hau Street, Castle Peak Road, unnamed link road, Kwok Shui Road, Castle Peak Road Roundabout, Lei Muk Road, Tung Chi Street, Tai Pak Tin Street, Shek Li Street, Wai Kek Street, Shek Pai Street and Lei Pui Street.

Shek Lei (Lei Pui Street) to Tsuen Wan (Chuen Lung Street): via Lei Pui Street, Shek Pai Street, Wai Kek Street, Tai Loong Street, Wo Yi Hop Road, Cheung Wing Road, roundabout, Kwok Shui Road, Texaco Raod, Sha Tsui Road, Chung On Street, Ho Pui Street and Chuen Lung Street.

Timetable

From Tsuen Wan From Shek Lei Frequency minutes

6.15 a.m. - 11.57 p.m.

5.50 a.m. - 11.55 p.m.

6/7

Faretable

To: Tsuen Wan
To: Shek Lei
\$3.10 per single journey
Tsuen Wan

\$3.10 Shek Yam Estate \$3.10 \$1.50 Shek Li Street

\$3.10 \$1.50 \$1.00 Shek Lei Estate

Journey time 25 minutes

# New Territories PLB (Scheduled) Service Route No. 86A

(All Night Service)

Route--6.1 km

Tsuen Wan (Chuen Lung Street) to Shek Lei (Lei Pui Street): via Chuen Lung Street, Sha Tsui Road, Yuen Tun Circuit, unnamed link road, Tai Ho Road, Sha Tsui Road, Texaco Road, Tsuen Fu Street, Tsuen Wah Street, Kwan Mun Hau Street, Castle Peak Road, unnamed link road, Kwok Shui Road, Castle Peak Road Roundabout, Lei Muk Road, Wo Yi Hop Road, Tai Loong Street, Tai Pak Tin Street, Shek Li Street, Wai Kek Street, Shek Pai Street and Lei Pui Street.

Shek Lei (Lei Pui Street) to Tsuen Wan (Chuen Lung Street): via Lei Pui Street, Shek Pai Street, Wai Kek Street, Tai Loong Street, Wo Yi Hop Road, Cheung Wing Road, roundabout, Kwok Shui Road, Texaco Road, Sha Tsui Road, Chung On Street, Ho Pui Street and Chuen Lung Street.

Timetable

From Tsuen Wan . From Shek Li Frequency minutes

11.59 p.m. - 2.00 a.m.

11.58 p.m. - 2.00 a.m.

10/15

\$4.00 per single journey

Journey time

20 minutes

# New Territories PLB (Scheduled) Service Route No. 86M

## Route-5.8 km

Tsuen Wan (Chuen Lung Street) to Shek Lei (Lei Pui Street): via Chuen Lung Street, Sha Tsui Road, Yuen Tun Circuit, unnamed link road, Tai Ho Road, Sha Tsui Road, Texaco Road, Tsuen Fu Street, Tsuen Wah Street, Kwan Mun Hau Street, Castle Peak Road, unnamed link road, Kwok Shui Road, Castle Peak Raod Roundabout, Lei Muk Road, Tung Chi Street, Tai Pak Tin Street, Shek Li Street, Wai Kek Street, Shek Pai Street and Lei Pui Street.

Shek Lei (Lei Pui Street) to Tsuen Wan (Chuen Lung Street): via Lei Pui Street, Shek Pai Street, Wai Kek Street, Tai Loong Street, Wo Yi Hop Road, Cheung Wing Road, roundabout, Castle Peak Raod, Chung On Street, Ho Pui Street and Chuen Lung Street.

#### Timetable

From Tsuen Wan	From Shek Lei	Frequency
		minutes

6.15 a.m. – 11.59 p.m. 5.50 a.m. – 11.58 p.m. 4/6

#### Faretable.

To: Tsuen Wan	To Shek Lei
Shek Lei	Tsuen Wan
\$3.10 Tai Wo Hau MTR	\$3.10 Shek Yam Estate
\$3.10 \$1.50 Tsuen Wan	\$3.10 \$1.50 Shek Li Street
	\$3.10 \$1.50 \$1.00 Shek Lei Estate

Journey time 24 minutes

# New Territories PLB (Scheduled) Service Route No. 87

## Route-4.2 km

Tsuen Wan (Ham Tin Street) to Kwai Shing (Shing Fong Street): via Ham Tin Street, Yeung Uk Road, Texaco Road, Kwai Fuk Road, Shing Fuk Street, Kwai Shing Circuit, Hing Shing Road, Ko Fong Street, Wing Fong Road, Yan Fong Street and Shing Fong Street.

Kwai Shing (Shing Fong Street) to Tsuen Wan (Ham Tin Street): via Shing Fong Street, Ko Fong Street, Hing Shing Road, Kwai Shing Circuit, Shing Fuk Street, Kwai Fuk Road, Texaco Road, Yeung Uk Road, Kwu Hang Road, Sha Tsui Road and Ham Tin Street.

## Timetable

From Tsuen Wan	From Kwai Shing	Frequency
		minutes

Mondays to Saturdays (Public Holidays excepted)

6.50 a.m. - 11.00 p.m. 6.30 a.m. - 11.00 p.m. 5/10

Sundays and Public Holidays

6.00 a.m. - 11.10 p.m. 6.30 a.m. - 11.00 p.m.

10

\$2.30 per single journey

Journey time

18 minutes

# New Territories PLB (Scheduled) Service Route No. 87A

Route-12.0 km

Stonecutters Islands to Kwai Fong MTR Station (Hing Ning Road) (Circular): via Stonecutters Island access road, Container Port Road South, Kwai Tai Road, Container Port Road, Kwai Yi Road, Kwai Foo Road, Hing Fong Road, Hing Ning Road, Kwai Yan Road, Kwai Yi Road, Container Port Road, Kwai Tai Road, Container Port Road South and Stonecutter Island access road.

Timetable

From Kwai Fong MTR Station Transport Interchange	Frequency minutes
7.00 a.m 8.00 p.m.	10/15

Faretable

\$2.50 per single journey

Journey time

28 minutes

# New Territories PLB (Scheduled) Service Route No. 87M

Route-13.8 km

Tsuen Wan (Ham Tin Street) to Container Port Road South (Terminal 4): via Ham Tain Street, Hoi Pui Street, Chung On Street, Yeung Uk Road, Texaco Road, Kwai Fuk Road, Shing Fuk Street, Kwai Shing Circuit, Hing Shing Road, Ko Fong Street, Wing Fong Road, Hing Fong Road, Hing Ning Road, Kwai Yan Road, Kwai Yi Road, Container Port Road, Kwai Tai Road and Container Port Road South.

Container Port Road South (Terminal 4) to Tsuen Wan (Ham Tin Street): via Container Port Road South, Kwai Tai Road, Container Port Road, Kwai Yi Road, Kwai Foo Road, Hing Fong Road, Wing Fong Road, Ko Fong Street, Hing Shing Road, Kwai Shing Circuit, Sing Fuk Street, Kwai Fuk Road, Texaco Road, Yeung Uk Road, Kwu Hang Road, Sha Tsui Road and Ham Tin Street.

Timetable

From Tsuen Wan	From Container Port Road South (Terminal 4)	Frequency minutes
	Mondays to Saturdays (Public Holidays excepted)	
6.30 a.m 11.30 p.m.	6.30 a.m 11.30 p.m.	7/15
	Sundays and Public Holidays	
7.00 a.m 11.15 p.m.	7.00 a.m 11.15 p.m.	15

Faretable

Outward

Inward Container Port Road South (Terminal 4)

Tsuen Wan

\$4.00 Hing Ning Road

\$4.00 \$2.30 Container Port Road South (Terminal 4)

\$4.00 Kwai Foo Road

\$4,00 \$2.30 Tsuen Wan

Journey time

35 minutes

# New Territories PLB (Scheduled) Service Route No. 88

### Route-4.5 km

Tsing Yi Estate to Kwai Fong MTR Station: via Tsing Luk Street, Tsing Yip Street, Fung Shue Wo Road, Tsing Yi Heung Sze Wui Road, Tsing Yi Bridge, Kwai Tsing Road, Hing Fong Road, Kwai Foo Road, Kwai Yan Road and Kwai Fong MTR Station.

Kwai Fong MTR Station to Tsing Yi Estate: via Kwai Fong MTR Station, Kwai Yi Road, Kwai Foo Road, Hing Fong Road, Kwai Tsing Road, Tsing Yi Bridge, Tsing Yi Heung Sze Wui Road, Fong Shue Wo Road, Tsing Yip Street and Tsing Luk Street.

Timetable

From Tsing Yi Estate

From Kwai Fong MTR Station

Frequency minutes

6.30 a.m. - 12.00 midnight

6.30 a.m. - 12.00 midnight

4/12

Faretable

\$2.50 per single journey

Journey time

15 minutes

## New Territories PLB (Scheduled) Service Route No. 88A

### Route-13 km

Tam Kon Shan Road (Shipyards) to Mayfair Gardens (Circular): via Tam Kon Shan Road, Tam Kon Shan Interchange, Tsing King Road, Cheung On Public Transport Terminus, Tam Kon Shan Road, Tam Kon Shan Interchange, Fung Shue Wo Road, Tsing Yip Street, Tsing Luk Street, Tsing King Road, Fung Shue Wo Roundabout, Fung Shue Wo Road, Tsing Yi Ferry Pier, Tsing Yi Heung Sze Wui Road, Chung Mei Road, Ching Hong Road, Ching Hong Road Roundabout, Ching Hong Road, Chung Mei Road, Tsing Yi Heung Sze Wui Road, Fung Shue Wo Roundabout, Tsing King Road, Tsing Luk Street, Tsing Yip Street Roundabout, Tsing Luk Street, Tsing King Road, Cheung On Public Transport Termines and \* Tam Kon Shan Road.

\*The service will operate between Cheung On public transport terminus and Mayfair Gardens after 7.00 p.m.

Timetable

From Tam Kon Shan Shipvard

Frequency minutes

6.30 a.m. - 9.30 p.m.

9/15

Faretable

\$2.00 per single journey

Journey time
30 minutes

# New Territories PLB (Scheduled) Service Route No. 88B

Route-6.0 km

Greenfield Garden to Kwai Fong MTR Station: via Fung Shue Wo Road, Tsing Yi Heung Sze Wui Road, \*Cheung Wan Street, Cheung Fai Road, Cheung Lung Street, Cheung Tat Road, Tsing Yi Heung Sze Wui Road, Chung Mei Road, Tsing Yi Heung Sze Wui Road, Tsing Yi Bridge, Kwai Tsing Road, Hing Fong Road, Kwai Foo Road, Kwai Yan Road and Kwai Yi Road.

\*Journeys will be operated via Fung Shue Wo Road, Tsing Yi Heung Sze Wui Road and Tsing Yi Bridge to omit Tsing Yi Heung Sze Wui Road, Cheung Wan Street, Cheung Fai Road, Cheung Lung Street, Cheung Tat Road, Tsing Yi Heung Sze Wui Road, Chung Mei Road, Tsing Yi Heung Sze Wui Road during the peak-hour from 7.00 a.m. to 10.00 a.m. and 4.00 p.m. to 7.00 p.m. on weekdays.

Kwai Fong MTR Station to Greenfield Garden: via Kwai Yan Road, Kwai Foo Road, Hing Fong Road, Kwai Tsing Road, Tsing Yi Bridge, Tsing Yi Heung Sze Wui Road, Chung Mei Road, Tsing Yi Heung Sze Wui Road and Fung Shue Wo Road.

Timetable

From Greenfield Garden

From Kwai Fong MTR Station

Frequency minutes

6.30 a.m. - 11.30 p.m.

6.45 a.m. - 12.00 midnight

6/15

Faretable

\$2.50 per single journey

Journey time 20 minutes

## New Territories PLB (Scheduled) Service Route No. 88C

### Route-4 km

Kwai Fong MTR Station to Mayfair Gardens: via Kwai Fong MTR Station, Kwai Foo Road, Hing Fong Road, Kwai Tsing Interchange, Kwai Tsing Road, Tsing Yi Bridge, Tsing Yi Road and Mayfair Gardens access road.

Mayfair Gardens to Kwai Fong MTR Station: via Mayfair Gardens access road, Tsing Yi Road, Tsing Yi Bridge, Kwai Tsing Road, Kwai Tsing Interchange, Hing Fong Road, Kwai Foo Road and Kwai Fong MTR Station.

Timetable

From Kwai Fong

From Mayfair Gardens

Frequency minutes

9.30 a.m. - 11.00 p.m.

9.30 a.m. - 11.00 p.m.

10

Faretable

\$2.50 per single journey

Journey time

## New Territories PLB (Scheduled) Service Route No. 88M

Route-10 km

Kwai Fong MTR Station to Tsing Yi Road (Hong Kong United Dockyard): via Kwai Fong MTR Station, Kwai Foo Road, Hing Fong Road, Kwai Tsing Interchange, Kwai Tsing Road, Tsing Yi Bridge, Tsing Yi Road, Ching Hong Road\*, and Tsing Yi Road (H.U.D.).

- (\*During the morning peak hour between 5.45 a.m. and 9.30 a.m., vehicles should not be operated via Ching Hong Road on their journeys towards Tsing Yi Road (H.U.D.))
- (\* During peak periods, vehicels will be redeployed from NT PLB (Scheduled) Service Route No. 88 (Tsing Yi Estate -Kwai Fong MTR Station) to NT PLB (Scheduled) Service Route No. 88M subject to demand.)

Tsing Yi Road (Hong Kong United Dockyard) to Kwai Fong MTR Station: via Tsing Yi Road (H.U.D.), Tsing Yi Road, Ching Hong Road\*, Tsing Yi Bridge, Kwai Tsing Road, Kwai Tsing Interchange, Hing Fong Road, Kwai Foo Road and Kwai Fong MTR Station.

(\* During the morning peak hour between 5.45 a.m. and 9.30 a.m., all vehicles should be diverted via Mayfair Gardens access road instead of Ching Honag Road on their journeys towards Kwai Fong MTR Station.)

Timetable

From Kwai Fong

From Tsing Yi

Frequency minutes

5.45 a.m. - 12 midnight

5.45 a.m. - 12 midnight

3/15

Faretable

H.U.D.

\$4.50 Mayfair Gardens

\$4.50 \$2.50 Kwai Fong MTR Station

Journey time

23 minutes

### New Territories PLB (Scheduled) Service Route No. 88S

(All Night Service)

Route---13 km

Kwai Fong MTR Station to Cheung Hong Estate (Circular): via Kwai Yi Road, Kwai Foo Road, Hing Fong Road, Kwai Tsing Road, Tsing Yi Bridge, Tsing Yi Road, Ching Hong Road, Chung Mei Road, Tsing Yi Heung Sze Wui Road, \* Fung Shue Wo Road, Tsing King Road, Tsing Luk Street, Tsing Yip Street, Fung Shue Wo Road, Tam Kon Shan Road, Tsing King Road, Cheung On Public Transport Terminus, Tam Kon Shan Road, Tsing Tsuen Road, Tsing Tsuen Bridge, Tsuen Wan Road, Hing Fong Road, Kwai Fuk Road and Kwai Fong MTR Station.

 (From 12.00 midnight to 5.30 a.m., vehicles of this route will be diverted via Tsing Yi Ferry Peir subject to demand.)

Timetable

From Kwai Fong MTR Station

Frequency minutes

12 midnight - 5.30 a.m.

15/20

Faretable

\$4.00 per single journey

Journey time

## New Territories PLB (Scheduled) Service Route No. 89

### Route-6.5 km

Tsuen Wan (Ho Pui Street) to Kwai Shing North (Kwai Hau Street): via Ho Pui Street, Ham Tin Street, Yeung Uk Road, Texaco Road, Tai Wo Hau Road, Shek Tau Street, Tai Wo Hau Road, WoTong Tsui Street, Kwai Hing Road, Hing Fong Road, Kwai Hing MTR Staion, Kwai Hing Road, Hing Fong Road, Tai Wo Hau Road, Kwai Shing Circuit, Kwai Luen Road, Kwai Shing Circuit and Kwai Hau Street.

Kwai Shing North (Kwai Hau Street) to Tsuen Wan (Ho Pui Street): via Kwai Hau Street, Kwai Shing Circuit, Kwai Luen Road, Kwai Shing Circuit, Tai Wo Hau Road, Hing Fong Road, Kwai Hing MTR Station, Kwai Hiang Road, Wo Tong Tsui Street, Tai Wo Hau Road, Shek Tau Street, Tai Wo Hau Road, Texaco Road, Sha Tsui Road, Chung on Street and Ho Pui Street.

\*Short working journeys are operated between Tai Ha Street and Tsuen Wan (Ho Pui Street) from 9.30 a.m. to 11.00 p.m. daily at a peak frequency of 15 minutes. It will operate between Tai Ha Street and Kwai Hing MTR Station from 6.30 a.m. to 9.30 a.m.

#Additional trips are operated between Kwai Shing North and Kwai Hing MTR Station via Kwai Hau Street, Kwai Shing Circuit, Tai Wo Hau Road, Hing Fong Road and Kwai Hing MTR Staiton from 7.30 a.m. to 9.00 a.m. and 5.30 p.m. at 7.30 p.m. at a peak frequency of 10 minutes.

### Timetable

From Tsuen Wan

From Kwai Shing (North)

Frequency minutes

6.30 a.m. - 11.15 p.m.

6.30 a.m. - 11.15 p.m.

7/15

Faretable

Inward

Outward

Tsuen Wan (Ho Pui Street)
\$2.50 Kwai Hing MTR Station
\$2.50 \$2.30 Kwai Shing North
(Kwai Hau Street)

Kwai Shing North (Kwai Hau Street) \$2.30 Kwai Hing MTR Station \$2.50 \$2.50 Tsuen Wan (Ho Pui Street)

Journey time 27 minutes

# New Territories PLB (Scheduled) Service Route No. 89M

## Route-5 km

Kwai Shing North (Kwai Hau Street) to Kwai Fong MTR Station (Circular): via Kwai Hau Street, Kwai Shing Circuit, Tai Wo Hau Road, Hing Fong Road, Hing Ning Road, Kwai Yan Road, Kwai Yi Road, Kwai Foo Road, Hing Fong Road, Tai Wo Hau Road, Kwai Shing Circuit and Kwai Hau Street.

Timetable

From Kwai Shing (North)

Frequency minutes

6.30 a.m. - 11.15 p.m.

5/8

Faretable

\$2.30 per single journey

Journey time

# New Territories PLB (Scheduled) Service Route No. 90M

### Route-11.3 km

Lai King Headland to Mei Foo MTR Station (Circular): via Lai Kong Street, Lai Chi Ling Road, Wah Yiu Road, Lai Yiu Street, Lai Cho Road, Joint Street, Lai King Hill Road, Lai Wan Road, Mei Lai Road, Lai Wan Road, Lai King Hill Road, Joint Street, Lai Cho Road, Lai Yiu Street, Wah Yiu Road, Lai Chi Ling Road and Lai Kong Street.

Special short-working journeys numbers as Route 90P are operated between Mei Foo and Princess Margaret Hospital from 6.30 a.m. to 10.00 p.m.

Special short-working journeys numbers as Route 90A are operated between Mei Foo and Kwai Chung Hospital at 6.45 a.m. and 2.15 p.m.

Special short-working journeys may be operated between Lai Yiu Estate and Mei Foo MTR Station during morning peak hours form 7.00 a.m. to 9.30 a.m.

### Timetable

From Lai King Headland	Frequency minutes
Mondays to Saturdays	
5.40 a.m 12.00 midnight	4/6
Sundays and Public Holidays	
*5.40 a.m 12.00 midnight	6

### Faretable

Inward	Outward
Lai King Headland	Mei Foo MTR Station
\$2.50 Lai King MTR Station	\$2.50 Lai King MTR Station
\$3.50 \$2.50 Mei Foo MTR Station	\$3.50 \$2.50 Lai King Headland

Journey time 40 minutes

### New Territories PLB (Scheduled) Service Route No. 91

### Route-5.5 km

Lai King Headland to Tsuen Wau (Ham Tin Street): via Lai Kong Street, Lai Chi Ling Road, Wah Yiu Road, Lai Yiu Street, Lai Cho Road, Joint Street, Lai King Hill Road, Kwai Fuk Road, Texaco Road, Yeung Uk Road, Kwu Hang Road, Sha Tsui Road and Ham Tin Street.

Tsuen Wan (Ham Tin Street) to Lai King Headland: via Ham Tin Street, Hop Pui Street, Yeung Uk Road, Texaco Road, Kwai Fuk Road, Lai King Hill Road, Joint Street, Lai Cho Road, Lai Yiu Street, Wah Yiu Road, Lai Chi Ling Road and Lai Kong Street.

## Timetable

From Lai King Headland	From Tsuen Wan	Frequency minutes
	Mondays to Fridays	
6.30 a.m. – 11.30 p.m.	6.20 a.m 11.30 p.m.	5/12
	Sundays and Public Holidays	
6.30 a.m 11.20 p.m.	6.30 a.m. – 11.30 p.m.	8/10

### Note:

Short working trips shall be operated between Lai King Headland and Kwai Shing South according to the following routing and time table:

#### Route

Lai King Headland to Kwai Shing South: via Lai Kong Street, Lai Chi Ling Road, Wah Yiu Road, Lai Yiu Street, Lai Cho Road, Lim Cho Road, King Cho Road, Lai King Hill Road, Kwai Fuk Road, Shing Fuk Street, Kwai Shing Circuit.

Kwai Shing South to Lai King Headland: via Kwai Shing Circuit, Shing Fuk Street, Kwai Fuk Road, Lai King Hill Road, King Cho Road, Lim Cho Road, Lai Cho Road, Lai Yiu Street, Wah Yiu Road, Lai Chi Ling Road, Lai King Street.

### Timetable

From Lai King Headland

From Kwai Shing South

Frequency minutes

## Mondays to Fridays

6.30 a.m. - 5.30 p.m.

6.30 a.m. - 5.30 p.m.

15

\*The short-working trips shall not be operated during Saturdays, Sundays, Public Holidays and school holidays (included summer vacation between 16 July and 31 August).

## Faretable

Outward

Inward

Lai King Headland
\$2.50 Lai King Hill Road outside
Lai King Catholic Secondary School
\$3.50 \$2.50 Tsuen Wan

Tsuen Wan \$2.50 Lai Cho Road near Lamp Post No. 5757 \$3.50 \$2.50 Lai King Headland

## Short-working trips between Lai King Headland and Kwai Shing South

Outward

Inward

Lai King Headland
\$2.50 Lai King Hill Road outside
Lai King Catholic Secondary School
\$3.00 \$2.50 Kwai Shing South

Kwai Shing South \$2.50 Lai Cho Road near Lamp Post No. 5757 \$3.00 \$2.50 Lai King Headland

Journey time 18 minutes

## New Territories PLB (Scheduled) Service Route No. 92M

### Route-10.3 km

Wah Yuen Chuen to Mei Foo MTR Station (Circular):via Wah Yuen Drive, Wah King Shan Road, Tai Wo Interchange, Wah Yiu Road, Lai Chi Ling Road, Lim Cho Road, King Cho Road, Lai King Hill Road, Lai Wan Road, Mei Lai Road, Lai Wan Road, Lai King Hill Road, King Cho Road, Lim Cho Road, Lai Chi Ling Road, Wah Yiu Road, Tai Wo Interchange, Wah King Shan Road and Wah Yuen Drive.

Special short-working journeys may be operated between Mei Foo and Princess Margaret Hospital during Hospital visiting hour from 1.30 p.m. to 8.00 p.m.

Timetable

From Wah Yuen Chuen Frequency minutes Mondays to Saturdays (Public Holidays excepted) 6.00 a.m. - 12.00 midnight 5/10 Sundays and Public Holidays

\*6.30 a.m. - 12.00 midnight

8/10

Outward

\*During hospital visiting hours between 1.30 p.m. and 8.00 p.m., Mei Foo bound journeys are diverted via Princess Margaret Hospital

### Faretable

Inward Outward Mei Foo MTR Station Wah Yuen Chuen \$2.50 King Cho Road \$2.50 King Cho Road \$3.50 \$2.50 Mei Foo MTR Station \$3.50 \$2.50 Wah Yuen Chuen

Journey time 36 minutes

## New Territories PLB (Scheduled) Service Route No. 93

## Route-5.8 km

Wah Yuen Chuen to Tsuen Wan (Ham Tin Street): via Wah Yuen Path, Wah King Shan Road, Tai Wo Interchange, Wah Yiu Road, Lai Chi Ling Road, Lim Cho Road, King Cho Road, Lai King Hill Road, Kwai Fuk Road, Texaco Road, Yeung Uk Road, Kwu Hang Road, Sha Tsui Road and Ham Tin Street.

Tsuen Wan (Ham Tin Street) to Wah Yuen Chuen: via Ham Tin Street, Ho Pui Street, Yeung Uk Road, Texaco Road, Kwai Fuk Road, Lai King Hill Road, King Cho Road, Lim Cho Road, Lai Chi Ling Road, Wah Yiu Road, Tai Wo Interchange, Wah King Shan Road and Wah Yuen Path.

Additional short-working journeys may be operated between Lai King MTR Station and Wah Yuen Chuen during evening peak hours from 4.00 p.m. to 7.00 p.m.

## Timetable

From Wah Yuen Chuen From Tsuen Wan Freauency minutes Mondays to Saturdays (Public Holidays excepted) 6.00 a.m. - 11.15 p.m. 6/15 6.30 a.m. - 11.30 p.m. Sundays and Public Holidays 7.00 a.m. - 11.15 p.m.15 7.00 a.m. - 11.30 p.m.

## Faretable

Inward

Wah Yuen Chuen Tsuen Wan \$2.50 Lai King Hill Road Outside \$2.50 Lai King Hill Road opposite Wo King House Lai King Catholic Secondary School \$3.50 \$2.50 Tsuen Wan \$3.50 \$2.50 Wah Yuen Chuen

Journey time 20 minutes

# New Territories PLB (Scheduled) Service Route No. 94

### Route-5.5 km

Shek Wai Kok to Kwai Shing: via Shek On Street, Shek Wai Kok Road, Yi Pei Chun Road, Sam Tung Uk Road, Wo Yi Hop Interchange, Wo Yi Hop Road, Cheung Wing Road, Castie Peak Road roundabout, Kwai Chung Road, Kwai Foo Road, Kwai Yi Road, Kwai Fuk Road, Shing Fuk Street and Kwai Shing Circuit.

Kwai Shing to Shek Wai Kok: via Kwai Shing Circuit, Shing Fuk Street, Kwai Fuk Road, Hing Fong Road, Kwai Hing MTR Station, Kwai Hing Road, Wo Tong Tsui Street, Kwai Chung Road, Castle Peak Road roundabout, Castle Peak Road, Wo Yi Hop Road, Wo Yi Hop Interchange, Sam Tung Uk Road, Yi Pei Chun Road, Shek Wai Kok Road and Shek On Street.

### Timetable

From Shek Wai Kok	From Kwai Shing	Frequency minutes
	Mondays to Saturdays	
6.30 a.m 11.30 p.m.	6.30 a.m 11.30 p.m.	6/10
	Sundays and Public Holidays	
6.30 a.m. – 11.30 p.m.	6.30 a.m. – 11.30 p.m.	10
Equatobia		

#### Faretable

Inward	Outward
Shek Wai Kok	Kwai Shing
\$2.00 Lei Muk Shue	\$2.30 Castle Peak Gyratory
\$2.50 \$2.50 Castle Peak Gyratory	\$3.00 \$2.50 Lei Muk Shue
\$3.00 \$3.00 \$2.30 Kwai Shing	\$3.00 \$2.50 \$2.00 Shek Wai Kok

Journey time 26 minutes

## New Territories PLB (Scheduled) Service Route No. 94A

### Route-3.5 km

Lei Muk Shue to Kwai Shing: via Lei Shue Road, Wo Yi Hop Road, Cheung Wing Road, Castle Peak Road roundabout, Kwai Chung Road, Kwai Foo Road, Kwai Yi Road, Kwai Fuk Road, Shing Fuk Street and Kwai Shing Circuit.

Kwai Shing to Lei Muk Shue: via Kwai Shing Circuit, Shing Yuk Street, Kwai Fuk Road, Hing Fong Road, Kwai Hing MTR Station, Kwai Hing Road, Wo Tong Tsui Street, Kwai Chung Road, Castle Peak Road roundabout, Castle Peak Road, \*Wo Yi Hop Road and Ngong Hom Road.

\*Note: Route terminate at Wo Yi Hop Road opposite Sik Sik Yuen Ho Fung College instead of Lei Muk Shue Estate between 7.30 a.m. to 8.30 a.m. of a school day.

### Timetable

From Lei Muk Shue	From Kwai Shing	Frequency minutes
700 am = 700 pm	7.00  a.m. - 7.00  n.m.	10

## Faretable

\$3.00 per single journey

Jowney time

# New Territories PLB (Scheduled) Service Route No. 94S

### Route-4.8 km

Tsuen Wan Ferry to Shing Mun Reservoir: via Tai Ho Road, Sai Lau Kok Road, Wai Tsuen Road, Shek Wai Kok Road, Yi Pei Chun Road, Sam Tung Uk Road, Wo Yi Hop Interchange, Wo Yi Hop Road and Shing Mun Road.

Shing Mun Reservoir to Tsuen Wan Ferry: via Shing Mun Road, Wo Yi Hop Road, Wo Yi Hop Interchange, Sam Tung Uk Road, Yi Pei Chun Road, Shek Wai Kok Road, Wai Tsuen Road, Miu Kong Street, Shing Mun Road, Castle Peak Road, Tsuen Wan Market Street and Tai Ho Road.

#### Timetable

From Tsuen Wan Ferry From Shing Mun Reservoir Frequency minutes

Sundays and Public Holidays Only

8.00 a.m. - 7.00 p.m. 8.16 a.m. - 7.04 p.m.

12/15

Faretable

\$3.00 per single journey

Journey time
15 minutes

# New Territories PLB (Scheduled) Service Route No. 95

### Route - 4.5 km

Tsuen Wan Centre to Tsuen Wan Ferry: via Tsuen King Circuit, Castle Peak Road, Sai Lau Kok Road, Tai Ho Road, Tsuen Wan Market Street, Chuen Lung Street, Shiu Wo Street, Chung On Street, Yeung Uk Road and access road to new Tsuen Wan Ferry Terminus.

Tsuen Wan Ferry to Tsuen Wan Centre: via access road to new Tsuen Wan Ferry bus Terminus, Tai Ho Road, Castle Peak Road and Tsuen King Circuit.

\*Note: Supplementary circular service shall be operated between Tsuen Wan Centre and Tsuen King Circuit Market via Tsuen King Circuit, On Yin Street and Tsuen King Circuit with one public light bus at a frequency of 7/10 minutes from 8.00 a.m. to 8.00 p.m. daily at a fare of \$1.20 per single journey.

## Timetable

From Tsuen Wan Centre From Tsuen Wan Ferry Frequency minutes

6.00 a.m. – 12.00 midnight 6.15 a.m. – 12.00 midnight 5/10

Faretable

\$2.00 per single journey
(Tsuen Wan Centre to Tsuen Wan MTR Station :\$1.70)
(Castle Peak Road (outside New Territories Restaurant )to Tsuen Wan Centre:\$1.70)

Journey time 18 minutes

## New Territories PLB (Scheduled) Service Route No. 95A

Route-3.2 km (Round Trip)

Tsuen Tak Garden to Tsuen Wan MTR Station (Circular): via Castle Peak Road, Sai Lau Kok Road, Tai Ho Road, Castle Peak Road, Hoi Shing Road Roundabout, Castle Peak Road.

Timetable

From Tsuen Tak Garden

Frequency minutes

6.30 a.m. - 11.15 p.m.

7/12

Faretable

\$1,70 per single journey

Journey time

15 minutes (round trip)

## New Territories PLB (Scheduled) Service Route No. 95M

Route-2 km

Tsuen Wan MTR Station To Tsuen Wan Centre: via Sai Lau Kok Road, Tai Ho Road, Castle Peak Road and Tsuen King Circuit.

Tsuen Wan Centre to Tsuen Wan MTR Station: via Tsuen King Circuit, Castle Peak Road and Sai Lau Kok Road.

Timetable

From Tsuen Wan MTR Station

From Tsuen Wan Centre

Frequency minutes

6.10 a.m. - 2.00 a.m.

6.00 a.m. - 2.00 a.m.

2/15

Faretable

\$1.70 per single journey

Journey time

10 minutes

## New Territories PLB (Scheduled) Service Route No. 96A

Route--6.6 km

Yau Kom Tau Village to Tsuen Wan MTR Station (Circular):via Po Fung Road, Castle Peak Road, Sai Lau Kok Road, Tai Ho Road, Sha Tsui Road, Castle Peak Road and Po Fung Road.

Timetable

From Yau Kom Tau Village

Frequency minutes

7.00 a.m. - 10.00 p.m.

15

Faretable

\$2.70 per single journey

Journey time

## New Territories PLB (Scheduled) Service Route No. 96

### Route-9.5 km

Tsuen Wan Ferry to Tsing Lung Tau: via access road to new Tsuen Wan Ferry Terminus, Tai Ho Road, Sha Tsui Road, Castle Peak Road and Lung Yue Road.

Tsing Lung Tau to Tsuen Wan Ferry: via Lung Yue Road, Castle Peak Road, Sha Tsui Road, Tai Ho Road, Tsuen Wan Market Street, Chuen Lung Street, Shiu Wo Street, Chung On Street, Yeung Uk Road and access road to new Tsuen Wan Ferry Terminus.

### Timetable

From Tsuen Wan Ferry	From Tsing Lung Tau	Frequency minutes
5.30 a.m 11.30 p.m.	6.00 a.m 11.30 p.m.	6/10

### Note:

Circular short-working trips shall be operated with 4 vehicles betwen Tsing Lung Tau and Tsuen Wan (Chung On Street) via Lung Yue Road, Castle Peak Road, Sha Tsui Road, Tai Ho Road, Tsuen Wan Market Street, Chuen Lung Street, Shiu Wo Street, Chung On Street, Yeung Uk Road, Tai Ho Road, Sha Tsui Road, Castle Peak Road and Lung Lue Road at a basic frequency of 10 minutes from 7.00 a.m. to 9.00 a.m. and from 5.00 p.m. to 8.00 p.m. daily.

### Faretable

\$3.80 per single journey (Tsing Lung Tau to Sham Tseng – \$2.00) (Sham Tseng to Tsing Lung Tau – \$2.00) (Yau Kom Tau To Tsuen Wan Ferry – \$2.00)

Journey time 25 minutes

# New Territories PLB (Scheduled) Service Route No. 96M

### Route-9.5 km

Tsuen Wan MTR Station to Tsing Lung Tau: via Sai Lau Kok Road, Tai Ho Road, Castle Peak Road and Lung Yue Road.

Tsing Lung Tau to Tsuen Wan MTR Station: via Lung Yue Road, Castle Peak Road and Sai Lau Kok Road.

## Timetable

From Tsuen Wan MTR Station	From Tsing Lung Tau	Frequency minutes
5.30 a.m 12.00 midnight	6.00 a.m. – 12.00 midnight	6/15

### Notes:

- (1) Short-working trips shall be operated with 4 vehicles between Tsuen Wan MTR Station and Sham Tseng at a basic frequency of 10 minutes from 6.30 a.m. to 11.00 p.m.; and
- (2) Short working trips shall be operated with 7vehicles between Tsuen Wan MTR Station and Belvedere Garden at a basic frequency of 4/5 minutes from 6.30 a.m. to 12.45 a.m. on the next day.

## Faretable

Inward

Outward

Tsuen Wan MTR Station \$3.80 Sham Tseng \$3.80 \$2.00 Tsing Lung Tau

Tsing Lung Tau \$2.00 Sham Tseng

\$3.80 \$3.80 Yau Kom Tau/Tsuen Wan West

\$3.80 \$3.80 \$2.00 Tsue:

00 Tsuen Wan MTR Station

# Short-working trips between Tsuen Wan MTR Station and Sham Tseng

Inward

Outward

Tsuen Wan MTR Station \$2.00 Belvedere Garden \$3.80 \$3.80 Sham Tseng

Sham Tseng \$3.80 Belvedere Garden

\$3.80 \$2.00 Tsuen Wan MTR Station

Short-working trips between Tsuen Wan MTR Station and Belvedere Garden

\$2.00 per single journey

Journey time

Tsuen Wan MTR Station - Tsing Lung Tau: 25 minutes

Short-working Route

Tsuen Wan MTR Station - Sham Tseng: 15 minutes

Tsuen Wan MTR Station - Belvedere Garden (Round trip): 15 minutes

### New Territories PLB (Scheduled) Service Route No. 97

Route-8 km

Wonderland Villas to Tsuen Wan Ferry: via Wah King Hill Road, Castle Peak Road, Kwun Mun Hau Street, Sha Tsui Road and Tai Ho Road.

Tsuen Wan Ferry to Wonderland Villas: via Tai Ho Road, Sha Tsui Road, Texaco Road, Texaco Road Interchange, Castle Peak Road and Wah King Hill Road.

Timetable

From Wonderland Villas

From Tsuen Wan Ferry

Frequency minutes

6.30 a.m. - 10.30 p.m.

6.30 a.m. - 10.30 p.m.

15/20

Faretable

Outward

Inward

Wonderland Villas \$3.50 Cheung Wing Road Gyratory \$4.50 \$3.50 Tsuen Wan Ferry Tsuen Wan Ferry \$4.50 Cheung Wing Road Gyratory \$4.50 \$3.50 Wonderland Villas

Journey time 26 minutes

# New Territories PLB (Scheduled) Service Route No. 97A

Route--- 6 km

Wonderland Villas to Cheung Sha Wan (Cheung Fat Street): via Wah King Hill Road, Castle Peak Road, Butterfly Valley Road, Cheung Sha Wan Road, Hing Wah Street, Castle Peak Road and Cheung Fat Street.

Cheung Sha Wan (Cheung Fat Street) to Wonderland Villas: via Cheung Fat Street, Un Chau Street, Hing Wah Street, Cheung Sha Wan Road, Castle Peak Road, Tai Wo Interchange and Wah King Hill Road.

Wonderland Villas to Lai Chi Kok MTR Station (Special Circular Service): via Wah King Hill Road, Castle Peak Road, Butterfly Valley Road, Lai Chi Kok Road, Cheung Lai Street, Cheung Shun Street, Tai Nam West street, Cheung Yee Street, Cheung Lai Street, Cheung Sha Wan Road, Castle Peak Road and Wah King Hill Road.

Timetable

From Wonderland Villas	From Cheung Sha Wan (Hing Wah Street)	Frequency minutes
	Mondays to Saturdays	
6.00 a.m. – 11.20 p.m.	6.00 a.m 11.20 p.m.	10/20
	Sundays and Public Holidays	
6.00 a.m 11.15 p.m.	6.00 a.m. – 11.15 p.m.	10/15

Faretable

\$3.80 per single journey

Circular short-working service

From Wonderland Villas to Lai Chi Kok MTR Staion - \$3.80 From Lai Chi Kok MTR Station to Wonderland Villas - \$3.50

Journey time

25 minutes

## New Territories PLB (Scheduled) Service Route No. 98

Route-3.5 km

Tsuen Wan (Ho Pui Street) to Kwai Shing North (Kwai Hau Street): via Ho Pui Street, Ham Tin Street, Yeung Uk Road, Texaco Road, Kwai Fuk Road, Shing Fuk Street, Kwai Shing Circuit (North), Kwai Luen Road, Kwai Shing Circuit (North) and Kwai Hau Street.

Kwai Shing North (Kwai Hau Street) to Tsuen Wan (Ho Pui Street): via Kwai Hau Street, Kwai Shing Circuit (North), Kwai Luen Road, Kwai Shing Circuit (North), Shing Fuk Street, Kwai Fuk Road, Texaco Road, Sha Tsui Road, Chung On Street and Ho Pui Street.

Timetable

From Tsuen Wan (Ho Put Street)	From Kwai Shing North (Kwai Hau Street)	Frequency minutes
6.25 a.m. – 11.08 p.m.	6.25 a.m 11.08 p.m.	5/11

Faretable

\$2.30 per single journey

Journey time 17 minutes

# New Territories PLB (Scheduled) Service Route No. 99

Route-1.8 km

Tsuen Wan Ferry to Riviera Gardens: via access road to Tsuen Wan Ferry, Yeung Uk Road, Ma Tau Pa Road, Wing Shun Street, Yi Hong Street and Yi Lok Street.

Riviera Gardens to Tsuen Wan Ferry: via Yi Lok Street, Wing Shun Street, Ma Tau Pa Road, Yeung Uk Road and access road to Tsuen Wan Ferry.

Timetable

 From Tsuen Wan Ferry
 From Riviera Gardens
 Frequency minutes

 6.30 a.m. - 11.30 p.m.
 6.30 a.m. - 11.30 p.m.
 10/15

Faretable

\$2.20 per single journey

Journey time 12 minutes

# New Territories PLB (Scheduled) Service Route No. 101

Route-14.3 km

Han Tak Estate to Sai Kung: via Ngan O Road, Pui Shing Road, Sheung Ning Road, Po Ning Road (westbound), Po Ning Road (eastbound), Hang Hau Road, Clear Water Bay Road (northbound), Clear Water Bay Road (southbound), Hiram's Highway, Po Tung Road, Fuk Man Road and Wai Man Road.

Sai Kung to Hau Tak Estate: via Wai Man Road, Fuk Man Road, Po Tung Road, Hiram's Highway, Clear Water Bay Road, Hang Hau Road, Po Ning Road, Sheung Ning Road, Chung Wa Road, Pui Shing Road, Ngan O Road, Chiu Shun Road (southbound), Chiu Shun Road (northbound) and Ngan O Road.

Timetable

 From Hau Tak Estate
 From Sai Kung
 Frequency minutes

 7.00 a.m. - 8.30 p.m.
 7.00 a.m. - 8.30 p.m.
 25/30

Faretable

\$6.50 per single journey

Journey time

30 minutes

# New Territories PLB (Scheduled) Service Route No. 102

Route-12.6 km

Hau Tak Estate to San Po Kong: via Ngan O Road, Chiu Shun Road, Po Ning Road, Po Shun Road, Tseung Kwan O Tunnel Road, Tseung Kwan O Tunnel, Tseung Kwan O Tunnel Road, Tseung Kwan O Road, flyover, Cha Kwo Ling Road, Lei Yue Mun Road, Kwun Tong roundabout, Kwun Tong Road, flyover, Lung Cheung Road, Hammer Hill Road, Choi Hung roundabout, Choi Hung Road, Tai Yau Street, Tseuk Luk Street and Hong Keung Street.

San Po Kong to Hau Tak Estate: via Hong Keung Street, Shung Ling Street, Tseuk Luk Street, King Fuk Street, King Tai Street, Prince Edward Road East, Kwun Tong Road, Kwun Tong roundabout, Lei Yue Mun Road, Tseung Kwan O Road, Tseung Kwan O Tunnel Road, Tseung Kwan O Tunnel, Tseung Kwan O Tunnel Road, Po Shun Road, Po Ning Road, Sheung Ning Road, Chung Wa Road, Pui Shing Road and Ngan O Road.

Timetable

From Hau Tak Estate From San Po Kong Frequency minutes

7.00 a.m. - 12.00 midnight

7.00 a.m. - 12.00 midnight

4/8

Faretable

Outward Inward
Hau Tak Estate

San Po Kong \$6.50 Kwun Tong \$6.50 \$5.00 Hau Tak Estate

\$6.50 Kwung Tong \$6.50 5.00 San Po Kong

Journey time 30 minutes

## New Territories PLB (Scheduled) Service Route No. 301

### Route-3 km

Clague Garden Estate to Tsuen Wan MTR Station (Circular): via Hoi Shing Road, Yuen Tun Circuit, south side-Street of Tsuen Wan Town Hall, Tai Ho Road, Castle Peak Road, Sai Lau Kok Road, Tai Ho Road, Castle Peak Road, Tai Chung Road and Hoi Shing Road.

Timetable

From Clague Garden Estate Frequency minutes
7.00 a.m. - 10.00 p.m. 5/10

Faretable

\$2.00 per single journey

Journey time

16 minutes (round trip)

# New Territories PLB (Scheduled) Service Route No. 301M

Route—5.0 km (Round trip)

Hing Shing THA to Tsuen Wan MTR Station (Circular): via Hoi Shing Road, Hoi Kok Street, Hoi Hing Road, Tai Chung Road, Sha Tsui Road, Tso Kung Street, Hoi Pa Street, Heung Che Street, Tai Chung Road, Hoi Shing Road, Yuen Tun Circuit, south side-street of Tsuen Wan Town Hall, Tai Ho Road, Castle Peak Road, Sai Lau Kok Road, Tai Ho Road, Castle Peak Road, Tai Chung Road and Hoi Shing Road outside Hing Shing THA.

Timetable

From Hing Shing THA Frequency minutes

7.00 a.m. - 10.00 p.m. 25/35

Faretable

\$2.00 per single journey

Journey time

20 minutes (round trip)

# New Territories PLB (Scheduled) Service Route No. 302

Route-25 km (Round trip)

Hong Kong Gardens to Kwai Fong (Circular): via Lung Yue Road, Castle Peak Road, Sha Tsui Road, Texaco Road, Tsuen Fu Street, Kwan Mun Hau Street, Castle Peak Road, Kwai Chung Road, Kwai Foo Road, Hing Fong Road, Kwai On Road, Kwai Chung Road, Castle Peak Road, Kwan Mun Hau Street, Sha Tsui Road, Castle Peak Road and Lung Yue Road.

### Note:

Supplementary service numbered as Route 302P, is operated from Hong Kong Gardens to Kwai Fong via Sham Tseng Interchange and Tuen Mun Road at a basic frequency of 10/12 minutes between 7.00 a.m. to 9.00 a.m. from Mondays to Saturdays except public holidays

Timetable

From Hong Kong Garden

Frequency minutes

7.00 a.m. - 10.00 p.m.

7/12

Faretable \$6.50 per single journey

Section fare

Hong Kong Gardens to Sha Tsui Road (near Ham Tin Street) - \$3.60 Sha Tsui Road near Ham Tin Street to Kwai Fong - \$3.00 Kwai Fong to Sha Tsui Road (Goodview Theatre) - \$3.00 Sha Tsui Road near Ham Tin Street to Hong Kong Gardens - \$3.60

Journey time

55 minutes (round trip)

### New Territories PLB (Scheduled) Service Route No. 401

Route-7.8 km

Tsing Yi Ferry Pier to Shek Yam: via Tsing Yi Ferry Pier, Fung Shue Wo Road, Fung Shue Wo Roundabout, Fung Shue Wo Road, Tam Kon Shan Interchange, Tsing King Road, Cheung On Public Transport Terminus, Tam Kon Shan Road, Tam Kon Shan Interchange, Tsing Tsuen Road, Tsing Tsuen Bridge, Tsuen Tsing Interchange, Texaco Road, Texaco Road, Ma Tau Pa Road, Luen Yan Street, Kwun Mun Hau Street, Castle Peak Road, Wo Yi Hop Road, Tai Loong Street, Tai Pak Tin Street, Tung Chi Street and Shek Yam Road.

Shek Yam to Tsing Yi Ferry Pier: via Shek Yam Road, Shek Yi Road, Wo Yi Hop Road, Cheung Wing Road, Castel Peak Road, Kwun Mun Hau Street, Luen Yan Street, Ma Tau Pa Road, Texaco Road, Tsuen Tsing Interchange, Tsing Tsuen Road, Tsing Tsuen Bridge, Tam Shan Kon Interchange, Tsing King Road, Cheung On Public Transport Terminus, Tam Kon Shan Road, Tam Kon Shan Interchange, Fung Shue Wo Road and Tsing Yi Ferry Pier.

\*Short working are operated between Cheung On and Shek Yam from 7.00 a.m. to 10.00 a.m. at a frequency of 15 minutes everyday except Sundays and Punlic Holidays.

Timetable

From Tsing Yi Ferry Pier

From Shek Yam

Frequency minutes

6.20 a.m. - 10.00 p.m.

Tsing Yi Ferry Pier

\$4.20 Texaco Road \$4.20 \$3.30 Shek Yam 6.20 a.m. - 10.00 p.m.

8/15

Faretable

Inward

Shek Yam

\$3.30 Texaco Road

\$4.20 \$4.20 Tsing Yi Ferry Pier

Outward

Journey time 25 minutes

# New Territories PLB (Scheduled) Service Route No. 402S

(All Night Service)

Route-6.9 km

Cheung Hang to Tsuen Wan (Chung On Street): via Liu To Road, Tsing Yi Road West, Ching Hong Road, Chung Mei Road, Tsing Yi Heung Sze Wui Road, Fung Shue Wo Roundabout, Fung Shue Wo Road, Tsing Yi Ferry Pier, Fung Shue Wo Road, Fung Shue Wo Roundabout, Tsing King Road, Tsing Luk Street, Tsing Yip Street, Fung Shue Wo Road, Tam Kon Shan Interchange, Tsing King Road, Chueng On Public Transport Terminus, Tam Kon Shan Road, Tam Kon Shan Interchange, Tsing Tsuen Road, Tsing Tsuen Bridge, Tsuen Tsing Interchange, Texaco Road, Ma Tau Pa Road, Luen Yan Street, Kwun Mun Hau Street, Tsuen Wan Market Street and Chung On Street.

Tsuen Wan (Chung On Street) to Chueng Hang: via Chung On Street, Hoi Pa Street, Chuen Lung Street, Sha Tsui Road, Luen Yan Street, Ma Tau Pa Road, Texaco Road, Tsuen Tsing Interchange, Tsing Tsuen Road, Tsing Tsuen Bridge, Tam Kon Shan Interchange, Tsing King Road, Cheung On Public Transport Terminus, Tam Kon Shan Road, Tam Kon Shan Interchange, Fung Shue Wo Road, Tsing Yip Street, Tsing Luk Street, Tsing King Road, Fung Shue Wo Road, Tsing Yi Ferry Pier, Fung Shue Wo Road, Tsing Yi Heung Sze Wui Road, Chung Mei Road, Ching Hong Road, Tsing Yi Road West and Liu To Road.

Timetable

From Cheung Hang

From Tsuen Wan (Chung On Street)

Frequency minutes

11.30 p.m. - 6.00 a.m.

11.30 p.m. -- 6.00 a.m.

30

Faretable

Outward

Inward

Cheung Hang \$5.00 Texaco Road \$5.00 \$3.00 Chung On Street

Chung On Street \$5.00 Cheung On \$5.00 \$3.00 Cheung Hang

Journey time 25 minutes

# New Territories PLB (Scheduled) Service Route No. 403

Route-24.4 km

Shek Lei (Lei Pui Street) to Sha Tin Wai (Circular): via Lei Pui Street, Shek Pai Street, Wai Kek Street, Tai Loong Street, Wo Yi Hop Road, Wo Yi Hop Interchange, Shing Mun Tunnels, Shing Mun Tunnel Road, Tai Po Road, Mei Tin Road, Tai Po Road, Shatin Centre Street, Pak Hok Ting Street, Shatin Centre Street, Lion Rock Tunnel Road, Tai Chung Kiu Road, Sha Kok Street, Sha Tin Wai Road, Sha Tin Rural Committee Road, Yuen Wo Road, Tam Kon Po Street, Sha Tin Centre Street, Wang Pok Street, Yuen Wo Road, Sha Tin Rural Committee Road, Tai Po Road, Shing Mun Tunnel Road, Shing Mun Tunnels, Wo Yi Hop Interchange, Wo Yip Hop Road, Tai Long Street, Wai Kek Street, Shek Pai Street and Lei Pui Street.

Timetable

From Shek Lei (Lei Pui Street)
Frequency
minutes
6.30 a.m. - 11.30 p.m.
7/15

Faretable

\$7.00 per single journey

24.4 km

Section Fare

We Yi Hop Road to Shek Lei (Lei Pui Street) - \$3.80

Journey time

60 minutes

## New Territories PLB (Scheduled) Service Route No. 403A

Route-24.4 km

Shek Lei (Lei Pui Street) to Sha Tin Wai via On Yam Estate (Circular): via Lei Pui Street, Shek Pai Street, On Chuk Street, Shek Pai Street, Tai Pak Tin Street, Lei Muk Road, Wo Yi Hop Road, Wo Yi Hop Interchange, Shing Mun Tunnels, Shing Mun Tunnel Road, Tai Po Road, Tai Wai Road, Mei Tin Road, Tai Po Road, Shatin Centre Street, Pak Hok Ting Street, Shatin Centre Street, Lion Rock Tunnel Road, Tai Chung Kiu Road, Sha Kok Street, Sha Tin Wai Road, Sha Tin Rural Committee Road, Yuen Wo Road, Tam Kon Po Street, Sha Tin Centre Street, Wang Pok Street, Yuen Wo Road, Sha Tin Rural Committee Road, Tai Po Road, Shing Mun Tunnel Road, Shing Mun Tunnels, Wo Yi Hop Interchange, Wo Yi Hop Road, Lei Muk Road, Tai Pak Tin Street, Shek Pai Street, On Chuk Street, Shek Pai Street and Lei Pui Street.

Timetable

From Shek Lei (Lei Pui Street)	Frequency minutes
6.30 a.m 11.30 p.m.	12

Faretable

\$7.00 per single journey

Section Fare

From Wo Yi Hop Road to Shek Lei - \$3.80

Student Fare

From Wo Yi Hop Road to Shek Lei (Lei Pui Street) - \$3.00

Journey time

# New Territories PLB (Scheduled) Service Route No. 404M

Route-4.4 km

Kwai Fong MTR Station to Jin Drinker's Bay (Circular): via Hing Ning Road, Kwai Yan Road, Kwai Yi Road, roundabout, Kwai Fuk Road, Kwai Hei Street, Wing Kei Road, Kwai Fuk Road, Kwai Yi Road, Kwai Foo Road, Hing Fong Road and Hing Ning Road.

Timetable

From Kwai Fong MTR Station (Hing Ning Road)	Frequency minutes
Mondays to Saturdays	
6.30 a.m 7.40 p.m.	5/10

Faretable

\$2.70 per single journey

Journey time 17 minutes

# New Territories PLB (Scheduled) Service Route No. 405

Route-13.2 km

Cheung Hang to Lai King South (Circular): via Liu To Road, Tsing Yi Road West, Ching Hong Road, Tsing Yi Road, Kwai Tsing Road, Kwai Fuk Road, Lai King Hill Road, King Cho Road, Lai King Hill Road, Kwai Fuk Road, Kwai Tsing Road, Tsing Yi Road, Ching Hong Road, Tsing Yi Road West and Liu To Road.

Timetable

From Cheung Hang	Frequency minutes
6.00 a.m 11.00 p.m.	6/10

Faretable

\$3.80 per single journey

Journey time

37 minutes

### New Territories PLB (Scheduled) Service Route No. 481

# Route-14.1 km

Fo Tan (Shan Mei Street) to Tsuen Wan Central: via Shan Mei Street, Fo Tan Road, Tai Po Road, (Shatin Centre Street, Pak Hok Ting Street, Tai Po Road, Mei Tin Road, Tai Po Road,)\* Shing Mun Tunnels Road, Shing Mun Tunnels, Cheung Pei Shan Road, Tsuen Kam Interchange, Wai Tsuen Road, Miu Kong Street, Shing Mun Road, Sai Lau Kok Road, Tai Ho Road, Tsuen Wan Market Street, Chuen Lung Street, Shiu Wo Street, Chun On Street and Tsuen Wan Market Street.

Tsuen Wan Central to Fo Tan (Shan Mei Street): via Tsuen Wan Market Street, Tai Ho Road, Sha Tsui Road, Yuen Tun Circuit, Tai Ho Road, Sai Lau Kok Road, Wai Tsuen Road, Tsuen Kam Interchange, Cheung Pei Shan Road, Shing Mun Tunnels, Shing Mun Tunnels Road, Tai Po Road, (Mei Tin Road, Tai Po Road, Shatin Centre Street, Pak Hok Ting Street, Lion Rock Tunnel Road, Tai Chung Kiu Road,)\* Fo Tan Road, Kwei Tei Street and Shan Mei Street.

\*Supplementary trips will be operated at a frequency of 15/20 minutes via Sha Tin Central from 10.00 a.m. to 4.00 p.m. on Mondays to Saturdays and from 7.00 a.m. to 7.00 p.m. on Sundays and statutory public holidays.

Timetable

From Fo Tan (Shan Mei Street)

From Tsuen Wan Central

Frequency
minutes

7.00 a.m. - 11.10 p.m.

6.20 a.m. - 11.20 p.m.

5/20

Faretable

Fo Tan (Shan Mei Street) \$7.50 per single journey \$7.50 Sai Lau Kok Road \$7.50 \$1.00 Tsuen Wan Market Street

Journey time 40 minutes

# New Territories PLB (Scheduled) Service Route No. 482

(All Night Service)

Route-13.4 km

Sha Tin Central to Tsuen Wan Central: via Tam Kon Po Street, Sha Tin Centre Street, Wang Pok Street, Yuen Wo Road, Sha Tin Rural Committee Road, Tai Po Road, Shing Mun Tunnels Road, Shing Mun Tunnels, Cheung Pei Shan Road, Tsuen Kam Interchange, Wai Tsuen Road, Miu Kong Street, Shing Mun Road, Sai Lau Kok Road, Tai Ho Road, Tsuen Wan Market Street, Chuen Lung Street, Shiu Wo Street, Chung On Street and Tsuen Wan Market Street.

Tsuen Wan Central to Sha Tin Central: via Tsuen Wan Market Street, Chuen Lung Street, Shiu Wo Street, Chung On Street, Yeung Uk Road, Kwu Hang Road, Sha Tsui Road, Tai Ho Road, Sai Lau Kok Road, Wai Tsuen Road, Tsuen Kam Interchange, Cheung Pei Shan Road, Shing Mun Tunnels, Shing Mun Tunnels Road, Tai Po Road, Sha Tin Rural Committee Road, Yuen Wo Road and Tam Kon Po Street.

Timetable

From Sha Tin Central From Tsuen Wan Central Frequency minutes

11.30 p.m. - 6.00 a.m. 30

Faretable

\$11.00 per single journey

Journey time 20 minutes

## New Territories PLB (Scheduled) Service Route No. 601

## Route-5.0 km

Yuen Long (Fung Cheung Road) to Pak Wai Tsuen: via Fung Cheung Road, Castle Peak Road, Yuen Long On Lok Road, Yuen Long Tai Cheung Street, Kuk Ting Street, Castle Peak Road, Long Yat Road, Castle Peak Road, Au Tau roundabout, Kam Tin Road and unnamed access road to Pak Wai Tsuen.

Pak Wai Tsuen to Yuen Long (Fung Cheung Road): via unnamed access road to Pak Wai Tsuen, Kam Tin Road, Au Tau roundabout, Castle Peak Road, Tai Tong Road, Fau Tsoi Street, Kin Lok Street and Fung Cheung Road.

Timetable

 From Yuen Long
 \*From Pak Wai Tsuen
 Frequency minutes

 (Fung Cheung Road)
 6.00 a.m. - 8.30 p.m.
 6.15 a.m. - 8.45 p.m.
 15/20

Faretable

Inward

Pak Wai Tsuen

\$3.50 Junction of Kam Tin Road
and access road to Pak Wai Tsuen

\$4.50 \$3.50 Yuen Long
(Fung Cheung Road)

\$4.50 \$3.50 Yuen Long
(Fung Cheung Road)

\$4.50 \$3.50 Pak Wai Tsuen

Journey time
20 minutes

# New Territories PLB (Scheduled) Service Route No. 602

### Route-6.5 km

Yueu Long (Fung Cheung Road) to Tai Kong Po: via Fung Cheung Road, Castle Peak Road, Yuen Long On Lok Road, Yuen Long Tai Cheung Street, Kuk Ting Street, Castle Peak Road, Long Yat Road, Castle Peak Road, Au Tau roundabout, Kam Tin Road and Kong Tai Road.

Tai Kong Po to Yuen Long (Fung Cheung Road): via Kong Tai Road, Kam Tin Road, Au Tau roundabout, Castle Peak Road, Tai Tong Road, Fau Tsoi Street, Kin Lok Street and Fung Cheung Road.

Timetable

 From Yuen Long
 From Tai Kong Po
 Frequency minutes

 (Fung Cheung Road)
 6.00 a.m. - 8.35 p.m.
 6.20 a.m. - 8.50 p.m.
 20/25

Faretable

Inward

Tai Kong Po

\$3.50 Junction of Kam Tin Road
and access road to Tai Kong Po

\$4.50 \$3.50 Yuen Long
(Fung Cheung Road)

Summard

Yuen Long (Fung Cheung Road)

\$3.50 Junction of Kam Tin Road
and access road to Tai Kong Po
\$4.50 \$3.50 Tai Kong Po

\$4.50 \$3.50 Tai Kong Po

Journey time 23 minutes

## New Territories PLB (Scheduled) Service Route No. 603

### Route-5.2 km

Yuen Long (Fung Cheung Road) to Fung Kat Heung: via Fung Cheung Road, Castle Peak Road, Yuen Long On Lok Road, Yuen Long Tai Cheung Street, Kuk Ting Street, Castle Peak Road, Long Yat Road, Castle Peak Road, Au Tau roundabout, Castle Peak Road, San Tam Road and Fung Kat Heung Road.

Fung Kat Heung to Yuen Long (Fung Cheung Road): via Fung Kat Heung Road, San Tam Road, Castle Peak Road, Au Tau roundabout, Castle Peak Road, Tai Tong Road, Fau Tsoi Street, Kin Lok Street and Fung Cheung Road.

Timetable

From Yuen Long From Fung Kat Heung Frequency (Fung Cheung Road) minutes

6.00 a.m. - 8.25 p.m.

6.15 a.m. - 8.40 p.m.

20/25

Faretable

Inward Outward

Fung Kat Heung
\$3.50 Junction of Fung Kat Heung Road
and San Tam Road
\$4.50 \$3.50 Yuen Long
(Fung Cheung Road)

\$4.50 \$3.50 Fung Kat Heung Road
\$4.50 \$3.50 Fung Kat Heung
\$4.50 \$3.50 Fung Kat Heung

Journey time 18 minutes

# New Territories PLB (Scheduled) Service Route No. 604

### Route-3.0 km

Yuen Long (Fung Cheung Road) to Shan Ha Tsuen: via Fung Cheung Road, Hop Yick Road, Tai Tong Road, Kau Yuk Road, Yuen Long Tai Yuk Road, Ma Tin Road, Town Park Road South and Shan Ha Road.

Shan Ha Tsuen to Yuen Long (Fung Cheung Road): via Shan Ha Road, Town Park Road South, Ma Tin Road, Yuen Long Tai Yuk Road, Kau Yuk Road, Tai Tong Road, Hop Yick Road and Fung Cheung Road.

Timetable

From Yuen Long From Shan Ha Tsuen Frequency (Fung Cheung Road) From Shan Ha Tsuen Frequency minutes

5.45 a.m. - 9.10 p.m. 6.00 a.m. - 9.20 p.m. 10/15

Faretable

Inward Outward

Shan Ha Tsuen Yuen Long (Fung Cheung Road)
\$2.50 Town Park Road South
\$3.00 \$2.50 Yuen Long \$3.00 \$2.50 Shan Ha Tsuen
(Fung Cheung Road)

Journey time 10 minutes

# New Territories PLB (Scheduled) Service Route No. 605

## Route-7.0 km

Ki Lun Tsuen to Sheung Shui (Area 7B): via unnamed access road to Ki Lun Tsuen, Kwu Tung Road, Pak Shek Au Interchange, Castle Peak Road, Sheung Shui roundabout, Po Shek Wu Road, Po Wan Road, San Fung Avenue, Lung Sum Avenue and Lung Wan Street.

Sheung Shui (Area 7B) to Ki Lun Tsuen: via Lung Wan Street, San Fung Avenue, Po Wan Road, Po Shek Wu Road, Sheung Shui roundabout, Castle Peak Road, Pak Shek Au Interchange, Kwu Tung Road and unnamed access road to Ki Lun Tsuen.

Timetable

From Ki Lun Tsuen From Sheung Shui (Area 7B) Frequency minutes

6.30 a.m. – 8.30 p.m. 6.50 a.m. – 8.45 p.m. 20/25

Faretable.

Inward Outward

 Kí Lun Tsuen
 Sheung Shui (Area 7B)

 \$3.50
 Castle Peak Road

 \$4.50
 \$3.50

 Sheung Shui (Area 7B)
 \$3.50

 Castle Peak Road
 \$4.50

 \$3.50
 Ki Lun Tsuen

Journey time 20 minutes

## New Territories PLB (Scheduled) Service Route No. 606S

## Route-40 km

Yuen Long (Fung Cheung Road) to Tsim Sha Tsui East (Mody Road) (All-Night Service): via Fung Cheung Road, Castle Peak Road, Tuen Mun Road, Tuen Fat Road, Tuen Mun Road, Tsuen Wan Road, Kwai Chung Road, Cheung Sha Wan Road, Nathan Road, Salisbury Road, Science Museum Road and Mody Road.

Tsim Sha Tsui East (Mody Road) to Yuen Long (Fung Cheung Road) (All-Night Service): via Mody Road, Chatham Road South, Salisbury Road, Nathan Road, Cheung Sha Wan Road, Kwai Chung Road, Tsuen Wan Road, Tuen Mun Road, Tuen Hi Road, Tuen Mun Road, Castle Peak Road, Long Yat Road, Castel Peak Road and Fung Cheung Road.

Timetable

From Yuen Long From Tsim Sha Tsui East Frequency (Fung Cheung Road) (Mody Road) minutes

12.00 midnight - 5.00 a.m. 12.00 midnight - 5.50 a.m. 6/13

## Faretable

Inward

 Yuen Long (Fung Cheung Road)

 \$6.00
 Tuen Mun

 \$15.00
 \$15.00
 Mei Foo

 \$15.00
 \$6.00
 Mong Kok

 \$18.00
 \$6.00
 \$6.00
 Tsim Sha Tsui East (Mody Road)

Outward

\$18.00 per single journey

Journey time 50 minutes

## New Territories PLB (Scheduled) Service Route No. 6078

Route-6.9 km

Yuen Long (East) to Tin Shui Estate, Tin Shui Wai (All-Night Service): via Long Lok Road, Long Yat Road, Castle Peak Road, Kik Yeung Road, Yuen Long On Ning Road, Ma Miu Road, Wang Tat Road, Wang Lok Street, Fuk Hi Street, Long Ping Road, Long Ping Estate access road, Long Ping Road, Long Tin Road, Tin Fuk Road, Tin Yiu Road, Tin Wu Road, Tin Shui Road and access road to Tin Shui Bus Terminus.

Tin Shui Estate, Tin Shui Wai to Yuen Long (East) (All-Night Service): via access road to Tin Shui Bus Terminus, Tin Shui Road, Tin Wu Road, Tin Yiu Road, Tin Fuk Road, Long Tin Road, Long Ping Road, Long Ping Estate access road, Long Ping Road, Fuk Hi Street, Wang Lok Street, Ma Wang Road, Ping Wui Street, Yuen Long On Ning Road, Ma Miu Road, Castle Peak Road, Long Yat Road and Long Lok Road.

TT:		7.	r
Time	ш	o	и

From Yuen Long From Tin Shui Estatet Frequency (East) Tin Shui Wai minutes

12.00 midnight - 5.40 a.m. 12.00 midnight - 6.00 a.m. 10

Faretable \$4.50

Journey time 20 minutes

### New Territories PLB (Scheduled) Service Route No. 608

Route-8 km

Wang Toi Shan (Pat Heung) to Fung Cheung Road (Yuen Long): via access road to Wang Toi Shan (Wing Ning Lei), Fan Kam Road, Kam Tin Road, Au Tau roundabout, Castle Peak Road, Tai Tong Road, Fau Tsoi Street, Kin Lok Street and Fung Cheung Road.

Fung Cheung Road (Yuen Long) to Wang Toi Shan (Pat Heung): via Fung Cheung Road, Castle Peak Road, Yuen Long On Lok Road, Wang Chau Road, Yuen Long On Ning Road, Tung Lok Street, Fook Tak Street, Fook Hong Street, Castle Peak Road, Long Yat Road, Castle Peak Road, Au Tau roundabout, Kam Tin Road, Fan Kam Road and access road to Wang Toi Shan (Wing Ning Lei).

Timetable	
1 imeluote	

From Fung Chueng Road From Wang Toi Shan Frequency minutes
7.00 a.m. - 9.00 p.m. 6.30 a.m. - 9.00 p.m. 18/20

Faretable.

Inward Outward

 Wang Toi Shan
 Yuen Long

 \$4.50
 Kam Tin Post Office
 \$4.50
 Kam Tin Post Office

 \$4.50
 \$3.50
 Yuen Long
 \$4.50
 \$3.50
 Wang Toi Shan

Journey time 25 minutes

# New Territories PLB (Scheduled) Service Route No. 609

Route-6.1 km (round trip)

On Hong Road (Yuen Long) to Pok Oi Hospital (Circular): via On Hong Road, Kau Yuk Road, Yuen Long Tai Yuk Road, Castle Peak Road, Long Yat Road, Castle Peak Road, unnamed access road to Pok Oi Hospital, Castle Peak Road, Au Tau roundabout, Castle Peak Road, Yuen Long Tai Yuk Road, Kau Yuk Road and On Hong Road.

Note:

2 additional trips are operated from Pok Oi Hospital to On Hong Road at 10.00 p.m. and 10.40 p.m.

Timetable

From On Hong Road Frequency minutes 6.30 a.m. - 8.00 p.m.

**Faretable** 

\$3.00 per single journey

Journey time

30 minutes

## New Territories PLB (Scheduled) Service Route No. 6108

Route-46 km

Tin Shui Wai (Tin Shui Estate) to Tsim Sha Tsui (Haiphong Road) (All-Night Service): via access road to Tin Shui Bus Terminus, Tin Shui Road, Tin Wing Road, Tin Shing Road, Tin Wu Road, Tin Yiu Road, Tin Fuk Road, Long Tin Road, Tong Yan San Tsuen Interchange, Yuen Long Highway, Fu Tei Interchange, Tsing Lun Road, Tsing Chung Koon Road, Tsun Wen Road, Pui To Road, Ho Pong Street, Yan Ching Street, Tuen Mun Heung Sze Wui Road, Tuen Hing Road, Tuen Mun Road, Tsuen Wan Road, Kwai Chung Road, Cheung Sha Wan Road, Lai Chi Kok Road, West Kowloon Corridor, Prince Edward Road West, Tong Mi Road, Mong Kok Road. Nathan Road, Peking Road, Hankow Road and Haiphong Road.

Tsim Sha Tsui (Haiphong Road) to Tin Shui Wai (Tin Shui Esatae) (All-Night Service): viz Haiphong Road, Nathan Road, Argyle Street, Cherry Street, West Kowloon Corriodor, Lai Chi Kok Road, Cheung Sha Wan Road, Kwai Chung Road, Tsuen Wan Road, Tuen Mun Road, Tuen Hing Road, Tuen Mun Heung Sze Wui Road, Choy Yee Bridge, Tsun Wen Road, Tsing Chung Koon Road, Tsing Lun Road, Fu Tei Interchange, Yuen Long Highway, Tong Yan San Tsuen Interchange, Long Tin Road, Tin Fuk Road, Tin Yiu Road, Tin Wu Road, Tin Shing Road, Tin Wing Road, Tin Shui Road and access road to Tin Shui Bus Terminus.

Timetable

From Tin Shui Estate

From Tsim Sha Tsui (Haiphong Road)

Frequency minutes

10/15

12.00 midnight - 5.00 a.m.

12.00 midnight – 6.00 a.m.

12/15

Faretable

Inward

Tin Shui Estate \$6.00 Tuen Mun (Pui To Road) \$16.00 \$16.00 Mong Kok \$16.00 \$16.00 \$5.00 Tsim Sha Tsui (Haiphong Road) Outward
Tsim Sha Tsui
(Haiphong Road)
\$16.00 Tuen Mun (Pui To Road)
\$16.00 \$6.00 Tin Shui Estate

Journey time 50 minutes

# New Territories PLB (Scheduled) Service Route No. 801

Route-14.7 km

Yiu On to Fo Tan (Shan Mei Street) (Circular): via Yiu On Estate access road, Hang Hong Street, Ma On Shan Road, Tai Chung Kiu Road, Fo Tan Road, Kwei Tei Street, Wong Chuk Yeung Street, Sui Wo Road, Shan Mei Street, Fo Tan Road, Tai Chung Kiu Road, Ma On Shan Road, Hang Hong Street and Yiu On Estate access road.

Daily

Timetable

Frequency minutes

7.00 a.m. - 8.00 p.m.

Faretable \$6.50 per single journey

Journey time
40 minutes

# New Territories PLB (Scheduled) Service Route No. 803

Route-12.5 km

Hin Keng to Lee On: via Hin Tin Street, Hin Keng Street, Fu Kin Street, Tin Sam Street, Che Kung Miu Road, Tai Chung Kiu Road, Shek Mun Interchange, A Kung Kok Street, Hang Shun Street, Ma On Shan Road, Hang Hong Street, Sai Sha Road, and Kam Ying Road.

Lee On to Hin Keng: via Kam Ying Road, Sai Sha Road, Hang Hong Street, Ma On Shan Road, Hang Tak Street, A Kung Kok Street, Shek Mun Interchange, Tai Chung Kiu Road, Che Kung Miu Road, Tin Sam Street, Fu Kin Street, Hin Keng Street and Hin Tin Street.

Timetable

From Hin Keng From Lee On Frequency minutes

6.30 a.m. - 10.30 p.m.

6.30 a.m. - 10.30 p.m.

10/12

Faretable

\$5.50 per single journey (Tai Chung Kiu Road south of Siu Lek Yuen Road to Hin Keng - \$4.00) (Hang Hong Street to Lee On - \$2.80)

Journey time

# New Territories PLB (Scheduled) Service Route No. 804

### Route-8.8 km

Kwong Yuen to Hin Keng: via unnamed road, Siu Lek Yuen Road, Chap Wai Kon Street, Yuen Chau Kok Transport Terminus, Ngan Shing Street, Siu Lek Yuen Road, Tai Chung Kiu Road, Che Kung Miu Road, Tin Sam Street, Fu Kin Street, Hin Keng Street and Hin Tin Street.

Hin Keng to Kwong Yuen: via Hin Tin Street, Hin Keng Street, Che Kung Miu Road, roundabout, Che Kung Miu Road, Hin Keng Street, Fu Kin Street, Tin Sam Street, Hung Mui Kuk Road, Che Kung Miu Road, Tai Chung Kiu Road, Siu Lek Yuen Road, Ngan Shing Street, Chap Wai Kon Street, Siu Lek Yuen Road and unnamed road.

### Timetable

From Kwong Yuen	From Hin Keng	Frequency
		minutes

6.30 a.m. – 10.30 p.m. 6.30 a.m. – 10.30 p.m. 12/15

Faretable

\$4.00 per single journey
(Ngan Shing Street to Kwong Yuen—\$2.80)

Journey time 28 minutes

# New Territories PLB (Scheduled) Service Route No. 805S (All-night service)

### Route-20.2 km

Kam Ying Court to Mong Kok: via access road to Kam Ying Court, Kam Ying Road, Sai Sha Road, Hang Hong Street, Ma On Shan Road, slip road, Sai Sha Road, Hang Tak Street, Hang Shun Street, Chevalier Garden Bus Terminus, Hang Shun Street, A Kung Kok Street, Shek Mun Interchange, Tate's Cairn Highway, Tate's Cairn Tunnel, Kwun Tong By-pass, Prince Edward Road East, flyover, Prince Edward Road West, Sai Yee Street and Mong Kok Road.

Mong Kok to Kam Ying Court: via Mong Kok Road, Sai Yeung Choi Street, Argyle Street, flyover, Prince Edward Road East, Kwun Tong By-pass, Tate's Cairn Tunnel, Tate's Cairn Highway, Shek Mun Interchange, A Kung Kok Street, Hang Shun Street, Chevalier Garden Bus Terminus, Hang Shun Street, slip road, Ma On Shan Road, Hang Hong Street, Sai Sha Road, Kam Ying Road and access road to Kam Ying Court.

Timetable

From Kam Ying Court From Mong Kok Frequency minutes

12.00 midnight - 6.00 a.m. 12.00 midnight - 6.00 a.m. 8/15

Faretable \$11.50 per single journey

Journey time 30 minutes

## New Territories PLB (Scheduled) Service Route No. 806M

### Route-22.4 km

Wong Tai Sin MTR Station to Fo Tan (Circular): via Shatin Pass Road, Choi Hung Road, Hammer Hill Road, Fung Tak Street, Lung Poon Street, Tai Hom Street, Tate's Cairn Tunnel, Sha Tin Wai Road, Siu Lek Yuen Road, Tai Chung Kiu Road, Fo Tan Road, (Shan Mei Street, Sui Wo Road, Fo Tan Road, Tsung Tau Ha Road, Lok Lam Road, Lok Shun Path, Lok King Street)\* Fo Tan Road, Tai Chung Kiu Road, Siu Lek Yuen Road, Tate's Cairn Tunnel, Hammer Hill Road, roundabout, Hammer Hill Road, Choi Hung Road and Shatin Pass Road.

\*Departure are diverted to operate via Lok King Street, Lok Shun Path, Lok Lin Path, Lok Lam Road, Tsung Tau Ha Road, Au Pui Wan Street, Min Fong Street, Fo Tan Road, Sui Wo Road and Shan Mei street after 4.00 p.m. daily.

## Timetable

From Wong Tai Sin MTR Station	Frequency minutes
Mondays to Saturdays (except Public Holidays)	
7.00 a.m 8.00 p.m.	12/25
Sundays and Public Holidays	
7.00 a.m 8.00 p.m.	20/30

### Faretable

\$7.00 per single journey
(Lok Lam Road to Fo Tan KCR Station: \$3.00)
(Siu Lek Yuen Road to Wong Tai Sin MTR Station: \$4.50)

Journey time 70 minutes

## New Territories PLB (Scheduled) Service Route No. 807K

## Route-9.0 km

University KCR Station to Nai Chung: via access road to Ma Liu Shui Public Transport Interchange, Tate's Cairn Highway, Ma On Shan Road, On Luk Street, On Yuen Street, On Chun Street, On Chiu Street and Sai Sha Road.

Nai Chung to University KCR Station: via Sai Sha Road, access road to Wu Kai Sha New Village, Sai Sha Road, On Chiu Street, On Chun Street, On Yuen Street, Sai Sha Road, Ma On Shan Road, Tate's Cairn Highway, and access road to Ma Liu Shui Public Transprot.

### Timetable

From University KCR Station	From Nai Chung	Frequency minutes
6.00 a.m 12.00 midnight	6.00 a.m 12.00 midnight	12

## Faretable

\$5.00 per single journey (journeys between University KCR Station and On Chiu Street—\$3.50)

Journey time

## 'STAR' FERRY CROSS HARBOUR FERRY SERVICES

## **Edinburgh Place to Kowloon Point**

Journey Distance-1.5 km

Timetable

From Edinburgh Place From Kowloon Point Frequency (minutes)

Mondays to Saturdays (except public holidays)

6.30 a.m. – 11.30 p.m. 6.30 a.m. – 11.30 p.m. 4/10

Sundays and public holidays

6.30 a.m. – 11.30 p.m. 6.30 a.m. – 11.30 p.m. 5/10

Frequency may be adjusted to meet traffic requirements

Faretable

Upper Deck Adult - \$2.00

Child under 12 years old - \$1.20

Child (accompanied) under 3 years old - Free

Lower Deck Adult - \$1.70

Child under 12 years old - \$1.20

Child (accompanied) under 3 years old - Free

Monthly Ticket \$100.00 Tourist Ticket \$25.00

Tourist Ticket \$25.00 Passengers aged 65 or above

(upon production of HKID card or senior citizen card) - Free

Journey time

7 minutes

### Edinburgh Place to Hung Hom

Journey Distance-3.7 km

Timetable

From Edinburgh Place From Hung Hom Frequency (minutes)

Mondays to Saturdays (except public holidays)

7.00 a.m. - 7.20 p.m. 7.00 a.m. - 7.20 p.m. 12/20

Sundays and public holidays

20

7.00 a.m. - 7.20 p.m. 7.00 a.m. - 7.40 p.m.

Frequency may be adjusted to meet traffic requirments

Faretable

Upper Deck Adult - \$2.50

Child uner 12 years old - \$1.20

Child (accompanied) under 3 years old - Free

(upon production of HKID card or senior citizen card) - Free

Passengers aged 65 or above

Lower Deck

Adult - \$2.00

Child under 12 years old - \$1.20

Child (accompanied) under 3 years old - Free

Tourist Ticket

Passengers aged 65 or above

(upon production of HKID card or senior citizen card) - Free

15 minutes

## Wan Chai to Kowloon Point

Journey Distance-1.9 km

Timetable

From Wan Chai

From Kowloon Point

Frequency (minutes)

Mondays to Saturdays (except public holidays)

7.30 a.m. - 11.00 p.m.

7.30 a.m. - 10.50 p.m.

7/20

Sundays and public holidays

7.40 a.m. - 11.00 p.m.

7.30 a.m. - 10.50 p.m.

10/20

Frequency may be adjusted to meet traffic requirements

Faretable

Upper Deck

Adult - \$2.00

or Lower Deck

Child under 12 years old - \$1.20

Child (accompanied) under 3 years old - Free \$100.00

Monthly Ticket

Tourist Ticket \$25.00 Passengers aged 65 or above

(upon production of HKID card or senior citizen card) - Free

Journey time

# HYF CROSS HARBOUR VEHICULAR FERRY SERVICES

# North Point to Kowloon City

Journey	Distance-	_7.	8	km

Timetable	
i imetanie	?

From North Point

From Kowloon Point

Frequency (minutes)

Mondays to Saturdays (except public holidays)

7.00 a.m. - 7.40 p.m. 7.00 a.m. - 7.40 p.m. 12/20

### Faretable

TATABLE OF COLUMN CONTRACTOR CONT	-	****
Motor cycle (with or without side car)	\$	4.50*
Light bus	\$	14.00*
Bus	\$	14.00*
Goods vehicle not exceeding 5.31 tonnes permitted gross vehicle		
weight (or 104.3 cwt maximum laden weight)	\$	13.00†
Goods vehicle exceeding 5.31 tonnes permitted gross vehicle weight		
(or 104.3 cwt maximum laden weight) but not exceeding 12.73		
tonnes permitted gross vehicle weight (or 250 cwt maximum laden		
weight)	\$	19.00†
Goods vehicle (articulated vehicle or rigid vehicle) exceeding 12.73		
tonnes permitted gross vehicle weight (or 250 cwt maximum laden		
weight) which does not exceed 11 metres in length	\$	25.00†
Articulated vehicle or riged vehicle exceeding 11 metres in length	S	145.00
*inclusive or passengers		'
†inclusive of passengers and freight		
Additional charges.		

Private car or taxi

Additional charges—

(ii) Vehicle towing another vehicle ...... Each vehicle will pay the

(iii) Vehicle (other than articulated vehicle) towing a trailer .......

overhanging prescribed fare for its

\$ 8.00\*

particular category
The towing vehicle will pay the fare prescribed for its particular category and the trailer will pay \$25.00

Journey time 11 minutes

## North Point to Kwun Tong

(Dangerous goods vehicular ferry service)

Journey Distance-3.7 km

Timetable

From North Point From Kwun Tong 7.30 a.m. 7.25 a.m. 7.50 a.m. 8.15 a.m. 8.40 a.m. 9.05 a.m.

From North Point	From Kwun Tong
9.30 a.m.	9.55 a.m.
10.20 a.m.	10.45 a.m.
11.10 a.m.	11.35 a.m.
12.00 noon	12,35 p.m.
12.50 p.m.	1,15 p.m.
1.40 p.m.	2.05 p.m.
2.30 p.m.	2.55 p.m.
3.20 p.m.	3.45 p.m.
4,10 p.m.	4.35 p.m.

According to demand.

Service provided at the absolute discretion of the Hongkong & Yaumati Ferry Co.

Ltd. and is subject to cancellation wothout notice.

## Faretable

	Charge per Vehicle
(a) Only one (1) vehicle is carried	\$1,190.00
(b) More than one (1) vehicles are carried:—	•
(i) Each vehicle not exceeding 11 metres in length	\$ 600.00
(ii) Each vehicle exceeding 11 metres in length	\$1.150.00

Journey time

25 minutes

# **Booking Arrangements**

The services is operated on advance booking basis and details of booking arrangement are available from the Hongkong & Yaumati Ferry Co. Ltd. (Tel: 2780 5257).

## HYF CROSS HARBOUR PASSENGER FERRY SERVICES

## Central to Jordan Road

Journey Distance-2.4 km

From Central	From Jordan Road	Frequency (minutes)	
	Mondays to Saturdays (except public holidays)		
6.10 a.m 12.00 midnight	6.10 a.m 12.00 midnight	10/20	
	Sundays and public holidays		
6.10 a.m 11.50 p.m.	6.10 a.m 11.50 p.m.	20	

Faretable

Ordinary Class: Adult - \$4.40

Child under 12 years old - \$2.20 Handicapped person - \$2.20 Passengers aged 65 or above - \$2.20

(upon production of HKID card or senior citizen card)

Monthly ticket - \$175.00

Child (accompanied) under 3 yearsd old - Free Freight per 60 kilograms or 0.12 cubic metre - \$18.00 Deluxe Class:

Adult - \$7.00

Child under 12 years old - \$4.50 Handicapped person - \$4.50

Child (accompanied) under 3 years old - Free

No freight to be carried

Journey time 12 minutes

## North Point to Hung Hom

Journey Distance-1.6 km

Timetable

From North Point

From Hung Hom

Frequency (minutes)

Daily

6.03 a.m

6.20 a.m. - 10.40 p.m.

6.15 a.m. - 10.15 p.m. 10.45 p.m.

20

Faretable

Ordinary Class:

Adult - \$4.40

Child under 12 years old - \$2.20 Handicapped person - \$2.20 Passengers aged 65 or above - \$2.20

(upon production of HKID card or senior citizen card)

Monthly ticket - \$175.00

Child (accompanied) under 3 years old - Free

Freight per 60 kilograms or 0.12 cubic metre - \$18.00

Deluxe Class:

Adult - \$7.00 Child under 12 years old - \$4.50 Handicapped person - \$4.50

Child (accompanied) under 3 years old - Free

No freight to be carried

Journey time
7 minutes

# North Point to Kowloon City

Journey Distance-2.8 km

Timetable

From Kowloon City From North Point Frequency (minutes)

Daily

6.05 a.m. – 10.25 p.m. 6.10 a.m. – 10.30 p.m. 20

20

**Faretable** 

Ordinary Class: Adult - \$4.40

Child under 12 years old – \$2.20 Handicapped person – \$2.20 Passengers aged 65 or above – \$2.20

(upon production of HKID card or senior citizen card)

Monthly ticket - \$175.00

Child (accompanied) under 3 years old - Free

Freight per 60 kilograms or 0.12 cubic metre - \$18.00

Deluxe Class: Adult - \$7.00

Child under 12 years old - \$4.50 Handicapped person - \$4.50

Child (accompanied) under 3 years old - Free

No freight to be carried

Journey time
11 minutes

## North Point to Kwun Tong

Journey Distance-3.7 km

Timetable

From North Point From Kwung Tong Frequency (minutes)

Daily

7.00 a.m. - 8.00 p.m. 7.00 a.m. - 8.00 p.m.

Faretable

Ordinary Class: Adult - \$4.40

Child under 12 years old – \$2.20 Handicapped person – \$2.20 Passengers aged 65 or above – \$2.20

(upon production of HKID card or senior citizen card)

Monthly ticket - \$175.00

Child (accompanied) under 3 years old - Free

Freight per 60 kilograms or 0.12 cubic metre - \$18.00

Deluxe Class: Adult - \$7.00

Child under 12 years old - \$4.50 Handicapped person - \$4.50

Child (accompanied) under 3 years old - Free

No freight to be carried

Journey time

18 minutes

Wan Chai to Hung Hom

Journey Distance-2.6 km

Timetable From Wan Chai	From Hung Hom	Frequency (minutes)
	Mondays to Fridays (except public holidays)	
6.30 a.m. – 9.50 p.m.	6.30 a.m 9.50 p.m.	15/20
	Saturdays (except public holidays)	
6.30 a.m. – 9.30 p.m.	6.30 a.m. – 9.45 p.m.	15/30

Faretable

Ordinary Class:

Adult - \$4,40

Child under 12 years old - \$2.20 Handicapped person - \$2.20 Passengers aged 65 or above - \$2.20

(upon production of HKID card or senior citizen card)

Monthly ticket - \$175.00

Child (accompanied) under 3 years old - Free Freight per 60 kilograms or 0.12 cubic metre - \$18.00

Deluxe Class:

Adult - \$7.00

Child under 12 years old - \$4.50 Handicapped person - \$4.50

Child (accompanied) under 3 years old - Free

No freight to be carried

Journey time 10.5 minutes

# Central (Edinburgh Place) to Tsim Sha Tsui (East)

(Hoverferry Service)

Journey Distance-2.6 km

Timetable

From Central (Edinburgh Place) From Tsim Sha Tsui (East) Frequency (minutes) Daily 8.00 a.m. - 8.00 p.m. 8.10 a.m. - 8.10 p.m. 20

Faretable

Adult - \$5.20 Child under 12 years old - \$3.00 Passengers aged 65 or above - \$3.00 (upon production of HKID card or senior citizen card) Child (accompanied) under 1 year old - Free No freight to be carried

Journey time 5-8 minutes

## HYF NEW TOWN FERRY SERVICES

# Tsuen Wan to Central /Wan Chai via Tsing Yi

(Ordinary Ferry Service)

## Journey Distance

Tsing Yi -- Central : 9.8 km
Tsuen Wan -- Tsing Yi -- Central : 11.2 km
Tsuen Wan -- Tsing Yi -- Central -- Wan Chai : 12.7 km

### Timetable

From Tsuen W	an	From Tsin	ig Yi	From Ce	entral	Wan Chai
			days to Satur pt public holi			
		#7.40 a.m.	<del></del>	*8.15 a.m.		
7.40 a.m.	<del></del> →	7.50 a.m.	<del>&gt;</del>	*8.25 a.m.	<del>&gt;</del>	
7.50 a.m.	——→	8.00 a.m.	<del>&gt;</del>	+*8.35 a.m.	<del>&gt;</del>	*8.45 a.m.
8.05 a.m.	——→	8.15 a.m.	~ <del>~~~</del>	+*8.50 a.m.	<b></b>	*9.00 a.m.
8.15 a.m.	<del></del>	8.25 a.m.	<del></del>	+*9.00 a.m.	<del>&gt;</del>	*9.10 a.m.
@6.20 p.m.				*6.50 p.m.		
*6.20 p.m.	←	6.10 p.m.	<u> </u>	@5.35 p.m.		
*6.45 p.m.	←	6.35 p.m.	←	@6.00 p.m.		_
*7.05 p.m.		6.55 p.m.		@6.20 p.m.		

- # Direct sailing from Tsing Yi.
- \* Estimated arrival time.
- @Operated on Mondays to Fridays (except public holidays) only.
- + Berthing at landing portoon at Edinburgh Place.

Note: Evening ordinary ferry service from Central to Tsuen Wan via Tsing Yi from Mondays to Fridays will not pick up passengers from Tsing Yi to Tsuen wan.

7.35 p.m. \_\_\_\_\_ @7.00 p.m.

Morning ordinary ferry service from Tsuen Wan to Wan Chai via Tsing Yi and Central from Mondays to Saturdays will not pick up passengers from Central to Wan Chai.

### Faretable

\*7.45 p.m.

Adult - \$7.00

Child under 12 years old - \$3.50

Passengers aged 65 or above - \$3.50

(upon production of HKID card or senior citizen card)

Child (accompanied) under 3 years old - Free

No freight to be carried

## Journey time

Tsing Yi - Central: 32 minutes

Tsuen Wan - Tsing Yi - Central: 37 minutes

Tsuen Wan - Tsing Yi - Central - Wan Chai: 43 minutes

#### Central to Tsuen Wan

(Hoverferry Service)

Journey Distance-10.9 km

7	imetabl	e

From Central	From Tsuen Wan	Frequency (minutes)
	Mondays to Saturdays (except public holidays)	
7.00 a.m. – 9.30 p.m. — 9.50 a.m. A 10.10 a.m. – 5.10 p.m. A †5.30 a.m. – 6.30 p.m.	A 7.00 a.m 7.15 a.m. A 7.30 a.m 8.15 a.m. A 8.30 a.m 9.45 a.m. 	15 15 15 20 20
	Sundays and public holidays	
A 7.30 a.m. – 5.10 p.m. A 5.30 p.m. A †5.50 p.m. – 6.30 p.m.	A 7.20 a.m. – 5.20 p.m. — A †5.40 p.m. – 6.40 p.m.	$\frac{20}{20}$

<sup>†</sup> Subject to cancellation/adjustment according to sunset hours. A Sailing operated via Tsing Yi.

### Faretable

Adult - \$9.00 Child under 12 years old - \$5.00 Passengers aged 65 or above - \$5.00 (upon production of ID card) Child (accompanied) under 1 years old - Free No freight to be carried

Journey time 22 minutes

#### Tuen Mun to Central

(Hoverferry, Catamaran and Ordinary Ferry Service)

Journey Distance-25.9 km

Timetable

Hoverferry Service

From Central	From Tuen Mun	Frequency (minutes)
	Mondays to Saturdays (except public holidays)	
6.45 a.m 8.30 p.m.	6.30 a.m 7.40p.m.	5/15
	Sundays and public holidays	
7.00 a.m 8.30 p.m.	6.55 a.m 7.40 p.m.	15/20

Evening service may be subject to canncellation/adjustment according to sunset hours.

#### Catamaran Service

From Central From Tuen Mun Mondays to Saturdays (except public holidays)

7.20 a.m. 7.40 a.m. 8.00 a.m. 8.35 a.m.

Ordinary Ferry Service

From Tuen Mun

From Central

#### Mondays to Saturdays (except public holidays)

7.30 a.m.	<del>&gt;</del>	# 8.30 a.m.
7.45 a.m.	<del>&gt;</del>	# 8.45 a.m.
***9.30 a.m.	<del>&gt;</del>	# 10.30 a.m.
#7.05 p.m.	<del></del>	**6.05 p.m.
# 7.30 p.m.	<del></del>	**6.30 p.m.
# 9.45 p.m.	<del>&lt;</del>	**8.45 p.m.

- \*\* Operated on Mondays to Fridays (except public holidays) only.
- \*\*\* Supplementary sailing operated during summer holidays.
- Estimated arrival time.

#### Faretable

#### Hoverferry Service:

Adult - \$19.00

Child under 12 years old - \$10.00 Passengers aged 65 or above - \$10.00

(upon production of HKID card or senior citizen card)

Child (accompanied) under 1 year old - Free

No freight to be carried

### Catamaran Service:

Adult - \$25.00

Child under 12 years old - \$13.00

Passengers aged 65 or above -- \$13.00

(upon production of HKID card or senior citizen card)

Child (accompanied) under 1 year old - Free

No freight to be carried

#### Ordinary Ferry Service:

Adult - \$14.00

Child under 12 years old - \$7.00

Passengers aged 65 or above - \$7.00

(upon production of HKID card or senior citizen card)

Child (accompanied) under 3 years old - Free

No freight to be carried

#### Journey time

Hoverferry: 42 minutes Catamaran: 30 minutes Ordinary ferry: 60 minutes

### Gold Coast to Central (Edinburgh Place)

(Hoverferry Service)

### Journey Distance-21.3 km

### Timetable

From Gold Coast	From Central (Edinburgh Place)
7.20 a.m.	8.05 a.m.
7.40 a.m. 8.00 a.m.	8.45 a.m.

### Mondays to Saturdays (except public holidays)

8.50 a.m.	9.35 a.m.
9.30 a.m.	12.30 p.m.
10.30 a.m.	1.30 p.m.
1.30 p.m.	2.30 p.m.
2.30 p.m.	4.30 p.m.
3.30 p.m.	5.30 p.m.
5.30 p.m.	6.55 p.m.
6.10 p.m.	8.30 p.m.
7.45 p.m.	10.00 p.m.
9.15 p.m.	•

### Sundays and public holidays

9.30 a.m.	9.30 a.m.
10.30 a.m.	10.30 a.m.
12.30 p.m.	12.30 p.m.
1.20 p.m.	1.30 p.m.
2.20 p.m.	2.30 p.m.
3,20 p.m.	3.30 p.m.
4,20 p.m.	4.30 p.m.
5.20 p.m.	5.35 p.m.
6.20 p.m.	7.00 p.m.
7.45 p.m.	8.30 p.m.
9.15 p.m.	10.00 p.m.

#### Faretable

Adult - \$21.00 Child under 12 years old - \$10.50 Passengers aged 65 or above - \$10.50 Child (accompanied) under 1 year old - Free No freight to be carried

Journey time

35 minutes

#### Tuen Mun to Wan Chai

(Hoverferry and Ordinary Ferry Services)

Journey Distance-26.9 km

#### Timetable

Hoverferry Service

From Tuen Mun

From Wan Chai

Mondays to Saturdays (except public holidays)

+ 7.50 a.m. + 8.10 a.m. 9.30 a.m. 10.00 a.m. \*\*6.10 p.m. \*\*6.30 a.m.

\*\*5.20 p.m. \*\*5.40 p.m. \*\*7.05 p.m.

\*\*7.20 p.m.

Ordinary Ferry Service (via Central)

From Tuen Mun

From Wan Chai

Mondays to Saturdays (except public holidays)

7.30 p.m.		# 8.40	a.m.
7,40 a.m.	<b></b>	# 8.50	a.m.
# 7.05 p.m.	<del></del>	**5.50	p.m.
# 7.30 p.m.	<del></del>	**6.10	p.m.

- \*\*Operated on Mondays to Fridays (except public holidays) only.
- # Estimated arrival time
- + Berthing at Wan Chai (West) Ferry Pier

Note: The morning ordinary ferry service from Tuen Mun to Wan Chai (via Central) will not pick up passengers at Central.

#### Faretable

### Hoverferry:

Adult - \$23.00

Child under 12 years old - \$11.50

Passengers aged 65 or above - \$11.50

(upon production of HKID card or senior citizen card)

Child (accompanied) under 1 year old - Free

No freight to be carried

### Ordinary:

Adult - \$14.00

Child under 12 years old - \$7.00

Passengers aged 65 or above - \$7.00

(upon production of HKID card or senior citizen card)

Child (accompanied) under 3 years old - Free

No freight to be carried

#### Journey time

Hoverferry: 45 minutes Ordinary ferry: 70 minutes

### HYF OUTLYING DISTRICTS FERRY SERVICES

#### Central to Cheung Chau

(Ordinary and Hoverferry Services)

Journey Distance-19.1 km

### Timetable

	E 01 61
From Central	From Cheung Chau
	ays to Saturdays
(except	: public holidays)
6.25 a.m.	**5.35 a.m.
7.30 a.m.	5.50 a.m.
8.00 a.m.	6.40 a.m.
9.00 a.m.	7.25 a.m.
@ 9.00 a.m.	7.45 a.m.
10.00 a.m.	8.00 a.m.
@ 10.15 a.m.	8.40 a.m.
11.00 a.m.	9.15 a.m.
12,00 noon	@ 9.40 a.m.
@ 12.15 p.m.	10.15 a.m.
1.00 p.m.	@ 10.50 a.m.
2.00 p.m.	11.15 a.m.
@ 2.15 p.m.	12.15 p.m.
3.00 p.m.	@ 12.50 p.m.
@ 4.05 p.m.	1.15 p.m.
4.15 p.m.	2.15 p.m.
5.15 p.m.	@ 2.50 p.m.
5.45 p.m.	3.15 p.m.
6.20 p.m.	4.15 p.m.
6.45 p.m.	@ 4.50 p.m.
7.30 p.m.	5.20 p.m.
8.15 p.m.	6.20 p.m.
9.30 p.m.	7.00 p.m.
10.30 p.m.	7.45 p.m.
11.30 p.m.	8.30 p.m.
*** 12.30 a.m.	9.30 p.m.
	10.30 p.m.
	*** 11.30 p.m.
Sundays i	and public holidays
6.25 a.m.	**5.35 a.m.
7 30 a m	6.00 a.m

	7
6.25 a.m.	**5.35 a.m.
7.30 a.m.	6.00 a.m.
8.40 a.m.	6.40 а.т.
*9.15 a.m.	7.30 a.m.
10.00 a.m.	8.45 a.m.
*10.45 a.m.	10.00 a.m.
11.15 a.m.	11.15 a.m.
12.00 noon	* 12.10 p.m.
12.30 p.m.	12.30 p.m.
*1.20 p.m.	* 1.20 p.m.
2.00 p.m.	1.45 a.m.
3.00 p.m.	*2.45 p.m.
4.30 p.m.	3.15 p.m.
5.45 p.m.	*4,00 p.m.
6.25 p.m.	4.30 p.m.
7.05 p.m.	*5.15 p.m.
8.20 p.m.	5.40 p.m.
9.30 p.m.	6,50 p.m.
10.30 p.m.	*8.00 p.m.
11.30 p.m.	8.20 p.m.
**12.30 a.m.	9.30 p.m.
	10.30 p.m.
	***11.30 p.m.
	11.50 p.m.

- Hoverferry sailings operated on Mondays to Fridays (except public holidays) only
   Supplementary sailings operated if required to meet recreational traffic damand
   Sailings operated via Mui Wo and Peng Chau
   No freight to be carried

Ordinary Ferry Service

Ordinary Class:

Mondays to Saturday

mornings except

\$9.00

\$4.50

\$4.50

public holidays

Saturday afternoons Sundays and public holidays

Adult Child under 12 years old

Passenger aged 65 or above (upon production of HKID

(card or senior citizen card)

Free

\$16.00 \$8.00 \$8.00

Child (accompanied)

under 3 years old

Free

Return ticket\*

Adult - \$18.00

Child under 12 years old - \$9.00 Passenger aged 65 or above - \$9.00

(upon production of HKID card or senior citizen card) Monthly ticket (valid on ordinary class only) - \$365.00

Deluxe Class:

Mondays to Saturday

mornings except public holidays

Adult

Child under 12 years old Child (accompanied) under 3 years old

\$16.00 Free

Saturday afternoons Sundays and public holidays

\$30.00 \$16.00 Free

Freight

\$10.00 per 50 kilograms or 0.1 cubic metre

Hoverferry Service

Adult - \$22.00

Child under 12 years old - \$11.50

Passenger aged 65 or above - \$11.50

(upon production of HKID card or senior citizen card)

Child (accompanied) under 1 year old - Free

No freight to be carried.

\*Ordinary class return tickets at normal weekday rates will be offered for sale on Fridays, Saturdays, Sundays and public holidays to Central-bound passengers. These return tickets must be used within one Friday to Monday period or one holiday period; and sale of such tickets is restricted to one return ticket per Central-bound passenger.

Journey time

Ordinary ferry: 57 minutes Hoverferry: 35 minutes

Central to Sok Kwu Wan (Lamma Island)

. Journey Distance-14.1 km

#### Timetable

From Central	From Sok Kwu Wan Mondays to Saturdays (except public holidays)
8.00 a.m.	6.50 a.m.
10.00 a.m.	9.00 a.m.

8.00 a.m.	6.50 a.m.
10.00 a.m.	9.00 a.m.
2.30 p.m.	11.00 a.m.
4.15 p.m.	3,30 p.m.
7.10 p.m.	5.20 p.m.
9.00 p.m.	8.05 p.m.
11.00 p.m.	10.00 p.m.

### Sundays and public holidays

7.30 a.m.	8.20 a.m.
9.15 a.m.	10.05 a.m.
11.00 a.m.	12.00 noon
1.00 p.m.	2.00 p.m.
3.00 p.m.	4.00 p.m.
4.50 p.m.	5.45 p.m.
6.35 p.m.	7.30 p.m.
9.00 p.m.	10.00 p.m.
11.00 p.m.	_

#### Faretable

Ordinary Class:	Mondays to Saturday mornings except public holidays	Saturday and afternoons, Sundays and public holidays
Adult	\$8,50	\$11.50
Child under 12 years old	\$4.30	\$6.00
Passenger aged 65 or above (upon production of HKID card or senior citizen card)	\$4.30	\$6.00
Child (accompanied) under 3 years old	Free	Free

### Return ticket\*

Adult - \$17.00 Child under 12 years old - \$8.60 Passenger aged 65 or above - \$8.60 (upon production of HKID card or senior citizen card)

Monthly ticket (valid on ordinary class only) - \$365.00

Deluxe Class:	Mondays to Saturday mornings except public holidays	Saturday afternoons Sundays and public holidays
Adult Child under 12 years old	\$16.00 \$16.00	\$30.00
Child (accompanied) under 3 years old	Free	\$16.00 Free

\*Ordinary class return tickets at normal weekday rates will be offered for sale on Fridays, Saturdays, Sundays and public holidays to Central-bound passengers. These return tickets must be used within one Friday to Monday period or one holiday period; and sale of such tickets is restricted to one return ticket per Central-bound passenger.

#### Freight

\$8.50 per 50 kilograms or 0.1 cubic metre

Journey time 50 minutes

### Central to Yung Shue Wan (Lamma Island)

### Journey Distance-11.7 km

### Timetable

From Central

### From Yung Shue Wan

### Mondays to Saturdays (except public holidays)

(0.7.0.	op passar nondays)
6.45 a.m.	6.20 a.m.
8.30 a.m.	7.20 a.m.
10.30 a.m.	8.00 a.m.
12.00 noon	9.30 a.m.
12.50 p.m.	11,30 a.m.
2.00 p.m.	12.50 p.m.
3.50 p.m.	1.40 p.m.
*4.35 p.m.	3.00 p.m.
5,30 p.m.	4.40 p.m.
6.40 p.m.	*5.20 p.m.
7.40 p.m.	6.20 p.m.
8.20 p.m.	7.30 p.m.
9.50 p.m.	9.05 p.m.
11.20 p.m.	10.35 p.m.
**12.30 p.m.	_

### Sundays and public holidays

\* Sailings operated on Mondays to Fridays (except public holidays) only \*\* No freight to be carried

#### Faretable

Ordinary Class:	Mondays to Saturday mornings except public holidays	Saturday and afternoons, Sundays and public holidays
Adult Child under 12 years old Passenger aged 65 or above (upon production of HKID card or senior citizen card)	\$8.50 \$4.30 \$4.30	\$11.50 \$6.00 \$6.00
Child (accompanied) under 3 years old	Free	Free

### Return ticket\*

Adult -- \$17.00 Child under 12 years old - \$8.60 Passenger aged 65 or above - \$8.60 (upon production of HKID card or senior citizen card) Monthly ticket (valid on ordinary class only) - \$365.00

Deluxe Class: Mondays to Saturday Saturday afternoons, mornings except public holidays

Adult \$16.00 \$30.00

Child under 12 years old \$16.00

Adult 510.00 \$50.00 Child under 12 years old \$16.00 \$16.00 Child (accompanied) Free Free

under 3 years old

\*Ordinary class return tickets at normal weekday rates will be offered for sale on Fridays, Saturdays, Sundays and public holidays to Central-bound passengers. These return tickets must be used within one Friday to Monday period or one holiday period; and sale of such tickets is restricted to one return ticket per Central-bound passenger.

#### Freight

\$8.50 per 50 kilograms or 0.1 cubic metre

Journey time

42 minutes

#### Central to Mui Wo

(Ordinary and Hoverferry Services)

#### Journey Distance

\*\*\*A 12.20 a.m.

Central to Mui Wo (direct): 17.6 km

(via Peng Chau): 19.5 km

#### Timetable

From Central From Mui Wo

Mondays to Saturdays (except public holidays)

			(except public holidays)	
A	7.30 a	.m.		6.10 a.m.
	8.30 a	ι.π).		7.00 a.m.
	9.30 a		A	7.15 a.m.
@	9.40 a	m.		8.30 a.m.
	10.30 a			9.30 a.m.
@	11.20 a		@	10.20 a.m.
	11.30 a			10.30 a.m.
	12.30 p	.m.	_	11.30 a.m.
	1.30 p	m,	@	12.10 p.m.
**				12.30 p.m.
@	2.25 p	.m.		1.30 p.m.
	2.30 p	m.	_	2.30 p.m.
**	2.00 P	m.	@	
_	3.30 p	m.		3.30 p.m.
@	4.25 p	.щ.	_	4.30 p.m.
	4.30 p	m.	@	5.10 p.m.
	5.30 p			5.30 p.m.
	6.30 p	m.		6.30 p.m.
	7.30 p	m.		7.30 p.m.
	8.30 p	ı.m.	A	9.00 p.m.
Ą	9.00 p	).D],	ΑΑ	10.00 p.m.
	10.00 p		***A	11.10 p.m.
ļΑ	.11,15 p	).m.		

From Central Sundays and public holidays	From Mui Wo
A 7.00 a.m. # 8.00 a.m. 8.30 a.m. # 9.00 a.m. 9.30 a.m. # 10.00 a.m. 10.30 a.m. # 11.00 a.m. 11.30 a.m.	A 6.10 a.m. A 7.00 a.m. A 8.15 a.m. 9.30 a.m. 10.30 a.m. 11.30 a.m. 12.30 p.m. 1.30 p.m. 2.30 p.m.
12.30 p.m. 1.30 p.m. 2.30 p.m. 3.30 p.m. 4.30 p.m. 5.30 p.m. 6.30 p.m. A 7.45 p.m. A 8.50 p.m. A 10.00 p.m. A 11.15 p.m. ***A 12.20 a.m.	# 3.00 p.m. 3.30 p.m. # 4.00 p.m. 4.30 p.m. 5.00 p.m. 5.30 p.m. 6.00 p.m. 6.30 p.m. 7.30 p.m. A 9.00 p.m. A 10.00 p.m.

- @ Hoverferry sailings via Peng Chau operated on Mondays to Fridays (except public holidays) only.
- A Sailing operated via Peng Chau.
- \*\* Supplementary sailings (direct to Mui Wo) operated on Saturdays (except public holidays) if required to meet recreational traffic demand.
- \*\*\* No freight to be carried.
  - # Supplementary sailings operated if required to meet recreational traffic demand.

Ordinary Ferry Service	Ord	linary	Ferry	Ser	vice
------------------------	-----	--------	-------	-----	------

Ordinary Class:	Mondays to Saturday mornings except public holidays	Saturday afternoons, Sundays and public holidays
Central to Mui Wo		
Adult	\$9.00	\$16.00
Child under 12 years old	\$4.50	\$8.00
Passenger aged 65 or above (upon production of HKID card or senior citizen card)	\$4.50	\$8.00
Child (accompanied) under 3 years old	Free	Free
Datum tialeat		

#### Return ticket\*

Adult - \$18.00

Child under 12 years old - \$9.00

Passenger aged 65 or above (upon production of HKID card or senior citizen card)- \$9.00

Monthly ticket (valid on ordinary class only) - \$365.00

midmini, montos (suma de de	42.44.) 22.450 04.3) 42.00.01	
Central - Peng Chau	Mondays to Saturday mornings except public holidays	Saturday afternoons, Sundays and public holidays
Adult Child under 12 years old Passenger aged 65 or above (upon production of HKID card or senior citizen card)	\$8.50 \$4.30 \$4.30	\$15.00 \$7.50 \$7.50
Child (accompanied) under 3 years old	Free	Free

#### Return ticket\*

Adult - \$17.00

Child under 12 years old - \$8.60

Passenger aged 65 or above (upon production of HKID card or senior citizen card)-\$8.60

Monthly ticket (valid on ordinary class only) - \$365.00

Deluxe Class:
. Mondays to Saturday Saturday and public holidays

Adult \$16.00 \$30.00

Child under 12 years old Child (accompanied) Free Free

Freight

Central - Mui Wo \$10.00 per 50 kilograms or 0.1 cubic metre

Central - Peng Chau \$8.50 per 50 kilograms or 0.1 cubic metre

Hoverferry Service

under 3 years old

Audlt - \$22.00

Child under 12 years old - \$11.50

Passenger aged 65 or above (upon production of HKID card or senior citizen card) - \$11.50

Child (accompanied) under 1 year old - Free

No freight to be carried.

\*Ordinary class return tickets at normal weekday rates will be offered for sale on Fridays, Saturdays, Sundays and public holidays to Central-bound passengers. These return tickets must be used within one Friday to Monday period or one holiday period; and sale of such tickets is restricted to one return ticket per Central-bound passenger.

Journey time

Ordinary ferry

Central - Mui Wo (via Peng Chau): 71 minutes

(direct) :60 minutes

Hoverferry

Central - Peng Chau; 25 minutes Peng Chau - Mui Wo:10 minutes

### Central to Peng Chau

(Ordinary and Hoverferry Services)

Journey Distance-14.3 km

Timetable

From Central From Peng Chau

Mondays to Saturdays
(except public holidays)

7.00 a.m. 6.30 a.m. 7.15 a.m. 9.15 a.m. 7.40 a.m. 8.15 a.m. 9.40 a.m. 8.15 a.m. 9.15 a.m. 9.15 a.m. 9.15 a.m. 10.15 a.m. 9.15 a.m. 10.15 a.m. 9.15 a.m. 20.15 a.m. 20.30 a.m. 20

From Central	From Peng Chau
12.15 p.m.	11.15 a.m.
1.15 p.m.	12.15 p.m.
2.15 p.m.	@ 12.20 p.m.
@ 2.25 p.m.	1.15 p.m.
3.15 p.m.	2.15 p.m.
4.15 p.m.	3.15 p.m.
@ 4.25 p.m.	@ 3.20 p.m.
5,15 p.m.	4.15 p.m.
6.15 p.m.	5.15 p.m.
7.15 p.m.	@ 5.20 p.m.
8.15 p.m.	6.15 p.m.
9.00 p.m.	7.15 p.m.
10.00 p.m.	8.15 p.m.
11.15 p.m.	9.20 p.m.
*** 12.20 a.m.	10.20 p.m.
12.20 4.111.	*** 11.30 p.m.
	11.50 р.ш.
Sundays and Public Holidays	
7.00 a.m.	6.30 a.m.
8.15 a.m.	7,20 a.m.
9.15 a.m.	8.35 a.m.
10.15 a.m.	9.15 a.m.
11.15 a.m.	10.15 a.m.
12.15 p.m.	11.15 a.m.
1.15 p.m.	12.15 p.m.
2.15 p.m.	1,15 p.m.
3.15 p.m.	2.15 p.m.
4.15 p.m.	3.15 p.m.
5.15 p.m.	4.15 p.m.
6.15 p.m.	5.15 p.m.
7.15 p.m.	6.15 p.m.
7.45 p.m.	7.15 p.m.
8.50 p.m.	8.15 p.m.
10.00 p.m.	9.20 p.m.
11.15 p.m.	10.20 p.m.
*** 12.20 a.m.	*** 11.30 p.m.

@ Hoverferry sailings operated on Mondays to Fridays (except public holidays) only.

\*\*\* No freight to be carried.

### Faretable

Ordinary Ferry Service

Ordinary Class:	Mondays to Saturday mornings except public holidays	Saturdays afternoons, Sundays and public holidays
Adult Child under 12 years old Passenger aged 65 or above (upon production of HKID card or senior citizen card)	\$8.50 \$4.30 \$4.30	\$15.00 \$7.50 \$7.50
Child (accompanied) under 3 years old	Free	Free

### Return ticket\*

Adult - \$17.00

Child under 12 years old - \$8.60 Passenger aged 65 or above (upon production of ID card) - \$8.60

Monthly ticket (valid on ordinary class only) - \$365.00

Deluxe Class:

Mondays to Saturday mornings except public holidays Saturdays afternoons, Sundays and public holidays

Adult Child under 12 years old Child (accompanied) \$16.00 \$16.00 Free \$30.00 \$16.00 Free

### Freight

\$8.50 per 50 kilograms or 0.1 cubic metre

Hoverferry Service

under 3 years old

Audlt - \$22.00

Child under 12 years old - \$11.50

Passenger aged 65 or above (upon production of HKID card or senior citizen card) - \$11.50

Child (accompanied) under 1 year old - Free

No freight to be carried.

\*Ordinary class return tickets at normal weekday rates will be offered for sale on Fridays, Saturdays, Sundays and public holidays to Central-bound passengers. These return tickets must be used within one Friday to Monday period or one holiday period; and sale of such tickets is restricted to one return ticket per Central-bound passenger.

### Journey time

Ordinary ferry: 50 minutes Hoverferry: 25 minutes

### Peng Chau - Mui Wo - Chi Ma Wan - Cheung Chau

Peng Chau to Cheung Chau-18.2 km

Timetable						
From Peng C	hau	From Mui Wo	Froi	n Chi Ma Wa	n Proi	n Cheung Chau
	M	Condays to Satu	rdays (except p	ublic holiday	s)	
	κ	6.10 a.m.		<u> </u>		5.35 a.m.
5.40 a.m.	<del></del>	6.05 a.m.	<del></del>	6.25 a.m.	<b></b>	
7.45 a.m.	<del>&gt;</del>					
	<del>&lt;</del>	7.55 a.m.	←	7.30 a.m.	<del>&lt;</del>	7.00 a.m.
8.20 a.m.	<del>&gt;</del>	8.40 a.m.	<del>&gt;</del>	9.00 a.m.	<del>&gt;</del>	
	<del></del>	10.20 a.m.	<del></del>	10.00 a.m.	<del></del>	9.30 a.m.
10.45 a.m.	<del></del>	11.10 a.m.	<del></del>	11.30 a.m.	<del></del>	
	←	12.50 p.m.	←	12.30 p.m.	←	12.00 noon
1.20 p.m.	<del></del>	1.40 p.m.	<del>&gt;</del>	2.00 p.m.	<del>&gt;</del>	
	<del></del>	3.05 p.m.	<del></del>			2.30 p.m.
3.25 p.m.	<del>&gt;</del>	3.45 p.m.	<b></b>	4.05 p.m.	<del></del>	
	←	5.20 p.m.	←	5.00 p.m.	*	· 4.30 p.m.
5.45 p.m.	<del>&gt;</del>	6.05 p.m.			<del></del>	
	<del></del>	7.25 p.m.	<del></del>	7.05 p.m.	<del></del>	6.40 p.m.
7.50 p.m.	<del></del>	8.10 p.m.	$\longrightarrow$	8.30 p.m.		•
	←	9.00 p.m.				
	<del></del>				•	9,00 p.m.
0.45		9.35 p.m.			<del></del>	•
9.45 p.m.	<del></del>	10.00				
10.45	<del></del>	10.00 p.m.				
10.45 p.m.	<del></del>	10.50		10.25		10.10
10.00	*	10.50 p.m.	<del>~</del>	10.35 p.m.	*	· 10.10 p.m.
12.00	<del>&gt;</del>					
midnight						

			Sundays	and public ho	lidays		
	-		6.10 a.m.	*		<del></del>	5.35 p.m.
6.00 a.m.		<del>&gt;</del>	6.25 a.m.		6.45 a.m.	<del>&gt;</del>	0100 <b>F</b> .—.
	←		7.00 a.m.				
7.45 a.m.		<del>&gt;</del>					
	<del>&lt;</del>		7.55 a.m.	<del></del>	7.35 a.m.	*	7.10 a.m.
0.70	<del>-</del>		8.15 a.m. 8.45 a.m.		9.05 a.m.		
8.20 a.m			10.10 a.m.		9.55 a.m.		9.30 a.m.
10.45 a.m	-	<b></b>	11.10 a.m.	<del></del>	11.30 a.m.	<del></del>	7.50 a.m.
10.15 4	` ←		12.50 p.m.	<del></del>	12.30 p.m.		12.00 noon
1.20 p.m	. —	<del>&gt;</del>	1.40 p.m.	<del>&gt;</del>	2.00 p.m.	<del></del> →	
- •	←		3.10 p.m.	←	2.50 p.m.	<del>&lt;</del>	2.30 p.m.
3.40 p.m		$\longrightarrow$	4.10 p.m.	<del>&gt;</del>	4.30 p.m.	<del></del>	
	<del></del>		5.50 p.m.	<del></del>	5.30 p.m.	<del>-</del>	5.00 p.m.
6.20 p.m		<del></del>	6.40 p.m.	<del></del>	7.00 p.m. 7.45 p.m.	<del></del>	7.25 p.m.
			8.10 p.m.	<u> </u>	8.30 p.m.	<del>`                                    </del>	7.25 p.u
8.30 p.m		<del>-</del>	, 0.10 P.III.	-	. c.se p.m.	_	
0.54 P	. ←		9.00 p.m.				
			-	<del>«</del>	9.20 p.m.	←	9.00 p.m.
9,35 p.m	. '	<del></del> →					
			9.40 p.m.		NT.		
10.45	<b>←</b>		10.00 p.m.				
10.45 p.m			10.55 p.m.		10.35 p.m.		10.15 p.m.
12.00	` _		10.55 p.m.	•	10.55 p.m.	•	10.12 Pilli
midnigh		•					
Faretable							
Audlt - \$6							
Child und	er 12 yea	urs old — \$	3.30 ¢3.30				
Passenger	ageu oo	or above	ard or senior cit	tizen card)			
Child (acc	ompanie	d) under	3 years old - Fro	ee .			
			grams or 0.1 cub				
Peng Cha		•	•				
\$3.50	Mui W	0					
\$4.00	\$3,50	Chi Ma	Wan				
\$4.50	\$4.00	\$3.50	Cheung Chau				
Journey ti	me (min	utes)		•			
Peng Cha		•					
19	Mui W	0					
35	16	Chi Ma					
46	27	21	Cheung Chau				

# Kowloon Point to Mui Wo/Cheung Chau

### Journey Distance-

Kowloon Point to Mui Wo: 17.6 km Kowloon Point to Cheung Chau: 19.1 km

Timetable

1 metance	
From Kowloon	Point From Mui Wo
S	aturdays (excepted public holidays)
1.00 p.m.	2.00 p.m. 3.00 p.m.
2.00 p.m. 3.00 p.m.	4.00 p.m.
5.00 p.m.	6.00 p.m.
7.00 p.m.	0.00 p.m.
, ive process	Sundays and public holidays
9.00 a.m.	10.00 a.m.
9.00 a.m. 11.00 a.m.	12.00 noon
1.00 p.m.	2.00 p.m.
2.00 p.m.	3.00 p.m.
3.00 p.m.	4.00 p.m.
4.00 p.m.	5.00 p.m.
5.00 p.m.	6.00 p.m.
6.00 p.m.	7.00 p.m.
From Kowloon	Point From Cheung Chau
	Saturdays (except public holidays)
4.00 p.m.	<del></del>
•	Condens and antition half days
	Sundays and public holidays
8.00 a.m.	12.45 p.m.
10.00 a.m.	
Faretable	
Ordinary Class	e: Audlt - \$16.00
•	Child under 12 years old – \$8.00
	Passenger aged 65 or above – \$8.00
	(upon production of HKID card or senior citizen card)
	Child (accompanied) under 3 years old – Free
	No freight to be carried
Deluxe Class:	Audlt - \$30.00
	Child under 12 years old – \$16.00
	Child (accompanied) under 3 years old – Free
	No freight to be carried
T	
Journey time	
	at to Mui Wo: 60 minutes
Kowloon Poir	nt to Cheung Chau: 70 minutes
	HYF OUTLYING DISTRICTS EXCURSION FERRY SERVICES
	Central – Tuen Mun – Sha Lo Wan – Tai O
	Central - Then with - Sha to Man - Tai A
Central to Tai	O47.2 km
Timetable	
From Central	From Tuen Mun From Sha Lo Wan From Tai Ou
	Saturdays (except public holidoys)
	(except public holidays)
9.15 a.m.	→ 10.40 a.m. → 11.20 a.m. → 11.50 a.m. #
215	1.00 p.m. 12.20 p.m.
2.15 p.m.	3.40 p.m. 4.20 p.m. 4.50 p.m.
	6.10 p.m.#† ← 5.30 p.m. ← 5.00 p.m.

### Sundays and public holidays

8.15 a.m.	$\longrightarrow$	9.40 a.m.	<del></del>	10.20 a.m.	<del>&gt;</del>	10.50 a.m.#
		4.10 p.m.#†	<del></del>	3.30 р.т.	<b>←</b> ——	3.00 p.m.
		4.15 p.m.	<del></del>	4.55 p.m.	<del></del> →	5.25 p.m.#
8.20 p.m.#	<del>&lt;</del>	6.40 p.m.	<del></del>	6.00 p.m.	<del></del>	5.30 p.m.

# Estimated arrival time.

†Service terminates at Tuen Mun.

#### Faretable.

Central/Tuen Mun - Sha Lo Wan/Tai O

Adult - \$16.00

Child under 12 years old - \$14.00

Passenger aged 65 or above (upon production of HKID card or senior citizen card) – \$14.00 Child (accompanied) under 3 years old – Free

Central - Tuen Mun

Adult - \$14.00

Child under 12 years old - \$7.00

Passenger aged 65 or above (upon production of HKID card or senior citizen card) - \$7.00 Child (accompanied) under 3 years old - Free

Freight (accepted on Saturdays (except public holidays) only) \$6.00 per 50 kilograms or 0.1 cubic metre)

#### Journey time (minutes)

Central

75 Tuen Mun 115 40 Sha Lo Wan 145 70 30 Tai O

#### Tsuen Wan -- Tuen Mun -- Sha Lo Wan -- Tai O

#### Journey Distance

Tsuen Wan to Tai O-42.8 km

#### Timetable

From Tsuen Wan	From Tuen Mun	From Sha Lo Wa	n	From Tai Ou	
Sundays and public holidays					
8.00 a.m	V	→ 9.15 a.m. 5.15 p.m.	<del></del>	9.45 a.m. # 4.45 p.m.	

#### #Estimated arrival time

#### Faretable

Adult - \$16.00

Child under 12 years old - \$14.00

Passenger aged 65 or above (upon production of HKID card or senior citizen card) - \$14.00 Child (accompanied) under 3 years old - Free

No freight to be carried.

### Journey time (minutes)

#### Tsuen Wan

43	1 ucn	Mun	
75	30	Sha Lo	Wan
105	60	30	Tai O

# HYF OUTLYING DISTRICT VEHICULAR FERRY SERVICES North Point/Kwun Tong to Discovery Bay

(Vehicular ferry service for vehicles already issued with Lantau Island closed road permits and granted landing approval at Discovery Bay by the Hong Kong Resort Company Ltd.)

#### Journey Distance

North Point to Discovery Bay—21 km Kwun Tong to Discovery Bay—24 km

#### Timetable

Ordinary Vehicles

	From North Point	From Kwun Tong	From Discovery Bay
Wednesday	10.00 a.m.		2.00 p.m.
Saturday		2.00 p.m.	5.00 p.m.

#### Dangerous Goods Vehicles

#### According to demand

Service provided at the absolute discretion of the Hongkong & Yaumati Ferry Co. Ltd. and is subject to cancellation without notice

#### Faretable

#### Ordinary Vehicles

Where a minimum of 16 motor cycles or 10 private cars or 8 light goods vehicles/light buses or 6 medium goods vehicles/heavy goods vehicles/buses not exceeding 11 metres each are presented for carriage, a total charge of \$5,000 will apply. Additional vehicles are charged at the following rates:

Maximum

Charge ner Vehicle

	Charge per
	Return Journey
	(on the same day)
Private car	\$1,200
Goods vehicle not exceeding 12.73 tonnes, permitted gross vehicle weight	\$2,000
Goods vehicle (articulated vehicle or rigid vehicle) exceeding 12.73 tonnes,	\$2,900
permitted gross vehicle weight, but not exceeding 11 metres in length	
Goods vehicle (articular vehicle or rigid vehicle) exceeding 11 metres in length	\$7,000
Charges for vehicles not included in the faretable to be by mutual agreement,	

Dangerous Goods Vehicles

		Charge per remote
(a)	One vehicle carries per trip	\$13,800.00
(b)	Two vehicles carries per trip	\$6,900.00
(c)	Three vehicles carries per trip	\$4,600.00
	Four vehicles carries per trip	\$3,450.00
(e)	Five vehicles carries per trip	\$2,760.00
<b>(f)</b>	Six vehicles carries per trip	\$2,300.00

(Note: At most, only six vehicles can be carried per trip)

#### Journey time

North Point to Discovery Bay: 75 minutes Kwun Tong to Discovery Bay: 85 minutes

#### Booking Arrangements

The service is operated on booking basis and details of booking arrangements are available from the Hongkong & Yaumati Ferry Company (Tel. 2780 5257) and the Hong Kong Resort Company Ltd. (Tel. 2987 7351).

5/15

### North Point/Kwun Tong to Mui Wo

(Vehicular ferry service for vehicles already issued with Lantau Island closed road permits)

#### Journey Distance

North Point to Mui Wo-21.2 km Kwun Tong to Mui Wo-25.0 km

#### Timetable

According to demand

Service provided at the absolute discretion of the Hongkong & Yaumati Ferry Co. Ltd. and is subject to cancellation without notice

#### Faretable

Where a minimum of 16 motor cycles or 10 private cars or 8 light goods vehicles/light buses or 6 medium goods vehicles/heavy goods vehicles/buses not exceeding 11 metres each are presented for carriage, a total charge of \$8,000 will apply. Additional vehicles are charged at the following rates:

#### Ordinary Vehicles

	Charge per Vehicle
(a) Motor cycle	\$540.00
(b) Private car	\$900.00
(c) Light goods vehicle or light bus	\$1,000.00
(d) Medium goods vehicle, heavy goods vehicleor bus	\$1,400.00

Dangerous Goods Vehicles

Charge per Vehicle (a) Only one vehicle is carried \$9,000.00 (b) more than one vehicle are carried \$4,500.00

#### Journey time

North Point to Mui Wo: 75 minutes Kwun Tong to Mui Wo: 90 minutes

#### Booking Arrangements

The service is operated on advance booking basis and details of booking arrangements are available from the Hongkong & Yaumati Ferry Co. Ltd. (Tel. 2516 2348).

# LICENSED FERRY SERVICES

#### Aberdeen to Ap Lei Chau

#### Journey Distance-0.37 km

#### Timetable

From Aberdeen From Ap Lei Chau Frequency (minutes)

6.00 a.m. - 12.00 midnight 6.00 a.m. - 12.00 midnight \*Short-working journeys are operated between Ap Lei Chau and the public landing steps off

Aberdeen Promenade subject to demand.

#### Faretable

Adult: \$1.50 per single journey Child under 12 years: \$0.80 per single journey

50 cents per 60.5 kilograms or 0.11 cubic metre

Journey time 3.5 minutes

### Aberdeen to Sok Kwu Wan via Mo Tat (Lamma Island)

Journey Distance-7.4 km

Timetable

From Sok Kwu Won From Aberdeen Mondays to Saturdays (except public holidays) 6.50 a.m. 6.05 a.m. 8.00 a.m. \*7.25 a.m. 8.45 a.m. 9.30 a.m. 11.15 a.m. 10.15 a.m. 12.45 p.m. 2.00 p.m. 4.00 p.m. 3.00 p.m. 6.00 p.m. 5.00 p.m. 7.25 p.m. 6.45 p.m.

Sundays and public holidays

	Dunidays und public nondays	
8.00 a.m.		6.15 a.m.
9.30 a.m.		8.45 a.m.
11.00 a.m.		10.15 a.m.
12.30p.m.		11.45 a.m.
2.45 p.m.		2.00 p.m.
4.15 p.m.		3.30 p.m.
5.45 p.m.		5.00 p.m.
7.15 p.m.		6.30 p.m.

<sup>\*</sup>Direct Sailing

Faretable

Mondays to Saturdays (except public holidays)

Sundays and public holidays \$9.00 (\$3.00)

Adult Child under 12 years \$6.60 (\$2.00) \$3.40 (\$1.00)

\$4.50 (\$1.50)

Fares for the section between Mo Tat and Sok Kwu Wan in brackets.

Freight

\$5.00 per picul or 0.11 cubic metre

Journey time

Aberdeen - Mo Tat: 25 minutes Mo Tat - Sok Kwu Wan: 10 minutes Aberdeen - Sok Kwu Wan: 30 minutes

### Central to Yi Long Wan

(Operated on a pre-booked basis for the exclusive use of Sea Ranch Club members and accompanied guests)

Journey Distance-21.3 km

Timetable

From Central

From Yi Long Wan (Sea Ranch)

Mondays to Fridays (except public holidays)

8.30 a.m. 7.40 a.m. 6.30 p.m. 5.15 p.m.

From Central	From Yi Long Wan (Sea Ranch)
Saturdays (except public holiday	
8.30 a.m.	7.40 a.m.
1.30 p.m.	12.30 p.m.
6.45 p.m.	5.45 p.m.
9.00 p.m.	8.00 p.m.
Sundays and public holidays	
10.00 a.m.	9.00 a m
1.30 p.m.	9.00 a.m. 12.30 p.m.
6.45 p.m.	5.45 p.m.
9.00 p.m.	8.00 p.m,
Faretable	•
Mondays to Fridays (except public holidays)	\$25.00
Saturdays, Sundays and public holidays \$30.	00
(Maximum approved: \$25.00 Mondays to Fri	idays (except public holidays)
\$32.00 Saturdays, Sun	days and public holidays)
Journey time	
45 minutes	
,, =====	
	iu to Yi Long Wan
	ed basis for the exclusive use of
Sea Ranch Club memb	pers and accompanied guests)
Journey Distance—4.8 km	
Timetable	
From Cheung Chau	From Yi Long Wan (Sea Ranch)
Mondays to Fridays (except public h	- '
, , , , , ,	= :
7.25 a.m.	9.30 a.m. 12.45 a.m.
9.15 a.m. 11.30 a.m.	12.45 a.m.
3.10 p.m.	3.45 p.m.
4.10 p.m.	5.15 p.m.
8.40 p.m.	8.10 p.m.
<del>_</del>	10.00 p.m.
10.35 p.m.	11.00 p.m.
Saturdays (except public holida	ys)
7.25 a.m.	9.30 а.т.
9.15 a.m.	12.00 noon
11.30 a.m.	2.45 p.m.
12.15 p.m.	5.15 p.m.
3.10 p.m.	<del>-</del>
5.30 p.m.	<del></del>
<del>_</del>	10.00 p.m.
10.35 p.m.	11.00 p.m.
Sundays and public holidays	
7.25 a.m.	7.40 a.m.
8.45 a.m.	11.30 a.m.
11.30 a.m.	2.45 p.m.
3.10 p.m.	5.15 p.m.
5.30 p.m.	10.00 p.m.
<del></del>	10.00 h'mr

10.35 p.m.

10.00 p.m. 11.00 p.m.

Mondays to Fridays (except public holidays): \$8.00 per single journey Saturdays, Sundays and public holidays \$10.00 per single journey (Maximum approved: Mondays to Fridays (except public holidays - \$10.00 Saturdays, Sundays and public holidays - \$15.00

Journey time

10 minutes

#### Central to Discovery Bay

Journey Distance-16.7 km

Timetable

From Central (Edinburgh Place Ferry Pier) From Discovery Bay

Freauency (minutes)

10/30

6.50 a.m. 6.30 a.m. 6.20 a.m.

5.50 a.m.

Faretable

Adult: \$23.00 per single journey

Child under 12 years: \$12.00 per single journey

Child (accompanied) under 1 year: Free

50-trip ticket - Adult \$980.00 50-trip ticket - Child \$490.00

Full-time Students under 18 useding in Discovery Bay: \$12.00 per single journey

\$490 per 50 trips

Journey time

25 minutes - hoverferry, double-decked motor launch, waterjet ferry and catamaran

30 minutes - single-decked motor launch

#### Discovery Bay to Mui Wo

Journey Distance-8.5 km

Timetable

From Discovery Bay From Mui Wo Mondays to Fridays (except public holidays) 7.25 a.m.

11.00 a.m.	I 1.20 a.m.
3.00 p.m.	3.20 p.m.
4.10 p.m.	4.30 p.m.
6.10 p.m.	6.30 p.m.
<b>F</b>	0150 P.L

### Saturdays, Sundays and public holidays

*7.25 a.m.	*7.45 a.m
#8.40 a.m.	#9.00 a.m
10.35 a.m.	10.55 a.m
1.10 p.m.	1.30 р.д
4.10 p.m.	4.30 р.ш
6.10 p.m.	6.30 p.m
7.50 p.m.	8.10 p.m

Additional sailings may be operated to meet traffic requirements

<sup>\*</sup>Saturdays only (except public holidays) #Sundays and public holidays only

Adult or child: \$10.00 per single journey Child (accompanied) under 1 year old: Free

Journey time 12 minutes

### Peng Chau to Hei Ling Chau

(Weather Permitting)

### Journey Distance-2.8 km

#### Timetable

From Peng Chau Mondays to Saturdays (except public holidays) 6.00 a.m. 6.20 a.m. 6.40 a.m. 7.00 a.m. 7.20 a.m. 7.55 a.m. 8.20 a.m. 9.05 a.m. 9.35 a.m. 10.05 a.m. 10.35 a.m. 11.05 a.m. 11.35 a.m. 12.15 p.m. 12.35 p.m. 1.05 p.m. 1.45 p.m. 2.05 p.m. 2.35 p.m.

5.15 p.m. 6.05 p.m. 7.05 p.m. 8.05 p.m. 9.50 p.m. 10.50 p.m. 12.00 midnight

3.05 p.m.

4.05 p.m.

## 11.10 p.m. Sundays and public holidays

7.50 a.m. 8.30 a.m. 9,10 a.m. 10.05 a.m. 11.05 a.m. 12.05 p.m. 1.05 p.m. 2.05 p.m. 4.05 p.m. 6.05 p.m. 8.35 p.m. 9.35 p.m. 10.45 p.m. 12.00 midnight

8.10 a.m. 8,50 a.m. 9.30 a.m. 10.30 a.m. 11.30 a.m. 12.30 p.m. 1.45 p.m. 3.30 p.m. 4.30 p.m. 5,30 p.m. 7.30 p.m. 8.55 p.m. 9,55 p.m.

11.05 p.m.

From Hei Ling chau

3,35 p.m.

4.45 p.m.

5.45 p.m.

6.35 p.m.

7.35 p.m.

8.35 p.m.

9.35 p.m.

10.10 p.m.

6.50 a.m.

### Faretable

\$6.00 per single journey

Journey time

13 minutes

#### Sai Wan Ho to Rennie's Mill

Journey Distance-6.4 km

Timetable

Fom Sai Wan Ho From Rennie's Mill Frequency (minutes)

6.30 a.m. - 11.30 p.m. 6.00 a.m. - 11.00 p.m. 60

Faretable

**Passengers** 

Adult: \$6.00 per single journey (adult aged 70 years or above - \$3.00 per single journey)

Child under 12 years old: \$3.00 per single journey

Freight

\$6.00 per picul or 0.11 cubic metre

Journey time

25 minutes

#### Sai Wan Ho to Sam Ka Tsuen

Journey Distance-1.9 km

Timetable

 Fom Sai Wan Ho
 From Sam Ka Tsuen
 Frequency (minutes)

 6.15 a.m. - 11.45 p.m.
 6.00 a.m. - 11.30 p.m.
 24/30

Faretable

Adult: \$4.20 per single journey

Child below 12 years old: \$2.10 per single journey Freight: \$10.00 per 60 kg or 0.12 cubic metre

Journey time 7 minutes

### Ma Liu Shui to Tung Ping Chan

Journey Distance-31.5 km

Timetable

From Ma Liu Shui From Tung Ping Chau

Saturdays

9.00 a.m. 3.30 p.m.

5.30 p.m.

•

Sundays and public holidays

9.00 a.m.

5.30 p.m.

Ordinary class: \$50.00 per return journey Deluxe class: \$70.00 per return journey

No half fare for children

Freight: \$10.00 per 50 kg or 0.1 cubic metre

Journey time 105 minutes

### Ma Liu Shui to Tap Mun

				-			
Timetable							
From Ma Liu Shi	From ii Sham Ch	From ung Lai Chi	From Chong Tap		om Lau Wan	From Chek Keng	From Wong Shek
		Mondays	to Saturdays	(except publi	c holidays)	3	G
9 20 a m	0.00 a	m 9 15	a.m. → 9.	45 a m>	0 50 am		10 05 a m
11.55 a.m.	* 11.25 a	m11.10	a.m. ← 10.	40 a.m. <del>&lt; −</del>	7.50 a.m.	-10.20 a.m. <del>&lt;</del>	- 10.05 a.m.
3.15 p.m.	$\rightarrow$ 3.45 p.	.m> 4.00 j	p.m> 4.1	30 p.m. →	4.35 p.m. —	> 4.45 p.m.—	→ 5.00 p.m.
6.35 p.m.*	← 6.05 p	.m. ← 5.50 j	p.m. ←~ 5.3	20 p.m. ←	<del>.</del>	<del></del>	J ·
			Sundays and p	oublic holida	ys		
8.30 a.m.	> 9.00 a	.m.—> 9.15	a.m> 9.	45 a.m> !	9.50 a.m. —		- 10.05 a.m.
3.00 p.m.	* 2.30 p	.m.← 2.15	p.m. ← 1.	45 p.m. ←—		– 10.20 a.m.←	
3.15 p.m.	—→ 3.45 p +— 6.05 p	.m	p.m. → 4.: p.m. ← 5.:	30 p.m 4	4.35 p.m. —	► 4.45 p.m.—	→ 5.00 p.m.
*Arrival t	-	.111.4 0.00	рап. ч	20 p.m. 4			
Faretable							
Passenger	<b>.</b>						
•		cept public h	olidavs)				
Ma Liu Sh							
\$10.00	Sham Chu	ng					
\$13.00	\$10.00	Lai Chi Cl					
\$13.00	\$13.00	\$13.00	Wong Shel				
\$13.00	\$13.00	\$13.00	\$10.00	Chek Keng	Ko Lau W		
\$13.00 \$13.00	\$13.00 \$13.00	\$13.00 \$13.00	\$10.00 \$10.00	\$10.00 \$10.00	\$10.00	ап Тар Мип	
	*	l public holid		******	410.00		
Ma Liu Si		paono nom					
\$13.00	Sham Chu	ing					
\$20.00	\$13.00	Lai Chi Ch	iong				
\$20.00	\$20.00	\$20.00	Wong Shel				
\$20.00	\$20.00	\$20.00	\$13.00	Chek Keng			
\$20.00	\$20.00	\$20.00	\$13.00	\$13.00	Ko Lau W		
\$20.00	\$20.00	\$20.00	\$13.00	\$13.00	\$13.00	Tap Mun	
	re for childr icket: \$500.(						
Freight C	harges (per 5	0 kg or 0.10 c	cubic metre)				
Ma Liu Sl							
\$8.00	Sham Chu	<b>~</b>					
\$10.00	\$8.00	Lai Chi Ch \$10.00	¥	•			
\$10.00 \$10.00	\$10.00 \$10.00	\$10.00	Wong Shek \$800	Chek Keng			
\$10.00	\$10.00	\$10.00	\$8.00	\$8.00	Ko Lau W	an	
\$10.00	\$10.00	\$10.00	\$8.00	\$8.00	\$8.00	Tap Mun	
						-	

Journey	Distanc	e (km)						
Ma Liu	Shui							
11.1	Sham C	hung						
_	4.3	Lai Chi	Chong					
_		8.3	Tap Mu	ın				
_	_	_	1.5	Ko Lau				
_	_	_		4.1	Chek K	eng		
_	_	_		4.3	3.2	Wong:		
	_		_	_	4.4	4.4	Tap	Mun
Journey	Time (n	ninutes)						
Ma Liu	Shui							
30	Sham (	Chung						
	15	Lai Chi						
_		30	Tap Mu	ın				
_	_	_	5	Ko Lau				
_		_	<del>_</del>	10	Chek K	eng		
<del></del>		<b>→</b>		15	15	Wong	Shek	
			_	_	20	20	Tap	Mun

#### 'KAITO' FERRY SERVICES

#### No. ABDN. 1

### Aberdeen to Po Toi Island via Stanley

Timetable

Tuesdays, Thursdays and Saturdays only (Public Holidays excepted)

From Aberdeen 9:00 a.m.

From Po Toi Island

10.30 a.m.

Sundays and Public Holidays

From Aberdeen	From Stanley	From Po Toi Island
	(Direct to Po Toi Island)	(Direct to Stanley)
8.00 a.m.	10.00 a.m.	+ 9.15 a.m.
<del></del>	11.30 a.m.	+10.45 a.m.
_	+ 3.30 p.m.	3.00 p.m.
_	+ 5.00 p.m.	4.30 p.m.
<del>_</del>	_	* 6.00 p.m.

<sup>\*</sup>via Stanley to Aberdeen

#### Faretable

#### On Weekday

Locals (Residents on Po Toi) \$15.00 per single journey

Others (on pre-booked basis) \$17.00 per single journey

Sundays to Public Holidays Locals: \$16.00 per single journey

Others \$34.00 per return journey (same day return) \$62.00 per return journey (not same day return)

Freight

General cargo-negotiable

Journey time (minutes)

Aberdeen

35 Stanley

70 35

Po Toi Island

#### No. ABDN. 2

### Yung Shue Wan to Kennedy Town

Timetable

From Yung Shue Wan

From Kennedy Town

Mondays to Saturdays (Public Holidays excepted)

6.00 a.m.

11.25 a.m. 4.35 p.m.

2.15 p.m.

From Yung Shue Wan

From Kennedy Town

Sundays and Public Holidays

6.00 a.m.

10.25 a.m.

<sup>+</sup>single journey fare is also available to passengers other than locals.

#### **Passengers**

Mondays to Saturdays (Public Holidays excepted)

Adult: \$4.00 per single journey Child: \$2.50 per single journey

Sundays and Public Holidays Adult: \$5.00 per single journey Child: \$2.50 per single journey

Freight

General cargo-negotiable

Journey time

60 minutes

#### No. ABDN. 4

#### Yung Shue Wan to Kennedy Town

#### Timetable

From Yung Shue Wan

From Kennedy Town

Mondays to Saturdays

7.30 a.m.

6.00 a.m.

1.30 p.m.

#### Faretable

#### **Passengers**

Mondays to Saturdays (Public Holidays excepted) Adult: \$4.00 per single journey

Child: \$2.50 per single journey

Sundays and Public Holidays Adult: \$5.00 per single journey Child: \$2.50 per single journey

Freight

General cargo-negotiable

Journey time 30 minutes

#### No. ABDN. 8

#### Aberdeen to Mo Tat

### Timetable

Service on Mondays to Saturdays (Public Holidays excepted) according to demand

From Aberdeen

From Mo Tat

\*12.30 p.m.

\*10.40 a.m.

Sundays and Public Holidays 8.45 a.m. 7.40 a.m.

10.15 a.m.

9.40 a.m.

11.45 a.m.

11.10 a.m.

From Aberdeen	From Mo Tat
2.00 p.m.	12.40 p.m.
3.30 p.m.	2.55 p.m.
5.00 p.m.	4.25 p.m.
6.30 p.m.	5.55 p.m.
7.55 p.m.	7.25 p.m.

\*Every Friday (Public Holidays excepted)—for transportation of cargo only

#### Faretable

Passengers (per single journey)

Mondays to Saturdays

(Public Holidays excepted) Sundays and Public Holidays

Adult \$6.60 \$9.00 Child under 12 years \$3.40 \$4.50

Freight

General cargo-negotiable

Journey time

25 minutes

#### No. ABDN. 9

#### Mo Tat to Sok Kwu Wan

#### Timetable

. . .

Service on Mondays to Saturdays (Public Holidays excepted) according to demand

From Mo Tat From Sok Kwu Wan \*12.55 p.m. \*10.30 a.m.

#### Sundays and Public Holidays

9.10 a.m.	7.30 a.m.
10.40 a.m.	9.30 a.m.
12.10 p.m.	11.00 a.m.
2.25 p.m.	12.30 p.m.
3.55 p.m.	2.45 p.m.
5.25 p.m.	4.15 p.m.
6.55 p.m.	5.45 p.m.
8.20 p.m.	7.15 p.m.

<sup>\*</sup>Every Friday (Public Holidays excepted) - for transportation of cargo only

#### Faretable

Passengers (per single journey)

Mondays to Saturdays

(Public Holidays excepted) Sundays and Public Holidays

Adult \$2.00 \$3.00 Child under 12 years \$1.00 \$1.50

Freight

General cargo-negotiable

Journey time

10 minutes

No. C.C. 2

Peng Chau to Nim Shue Wan via Trappist Monastery

Timetable				
From Peng	Chau		From Trappist Monastery	From Nim Shue Wan
		Mondays to Saturd	ays (Public Holidays excepted)	
†5.30 a.m				†5.45 a.m.
6.30 a.m			8.10 a.m.	6.55 a.m.
*7.45 a.m			9.30 a.m.	*8.00 a.m.
*9.05 a.m				9.15 a.m.
10.15 a.m			11.30 a.m.	10.30 а.т.
*11.15 a.m			12.30 p.m.	11.40 a.m.
*12.15 p.m	l <b>.</b>		2.45 p.m.	12.40 p.m.
*2.20 p.m			4.30 р.т.	*2.35 p.m.
*4.20 p.m				4.40 p.m.
†Oı	nly be opera	ated on Saturdays	*Voyage through T	rappist Monastery
From Peng	Chau		From Trappist Monastery	From Nim Shue Wan
		Sundays	and Public Holidays	
5,30 a.m.			_	†5.45 a.m.
6.30 a.m.			<del></del>	6.55 a.m.
*7.45 a.m.			8.10 a.m.	*8.00 a.m.
*10.00 a.m.			10.15 a.m.	10.30 a.m.
*12.15 p.m.			12.30 p.m.	12.40 p.m.
*2.30 p.m.			3.00 p.m.	*2.45 p.m.
*4.30 p.m.			4.45 p.m.	5.00 p.m.
*V	oyag <del>e</del> throu	gh Trappist Monast	tery	
Faretable .				
	rs (adult or r single jou			
Freight General	cargoneg	otiabl <del>e</del>		
Journey tim Peng Chau	. ,			
15	Trappist	Monastery		
30	15	Nim Shue Wan		•

# No. C.C. 4

# Cheung Chan Public Pier to Sai Wan

Timetable		•
From Cheung Chau Public Pier	From Sai Wan	Frequency minutes
	Daily	mides
7.00 a.m. to 8.30 p.m.	6.40 a.m. to 8.00 p.m.	17/20

**Passengers** 

Locals

Adult: \$1.00 per single journey

Child and school student: \$0.50 per single journey

and person with age 60 or over

Others (adult or child) \$2.50 per single journey

Freight

General cargo—negotiable

Journey time

7 minutes

#### No. C.C. 6

### Cheung Chau to Tai Long

Timetable

From Cheung Chau From Tai Long

Daily

7.30 a.m. 8.00 a.m. 11.00 a.m.

10.30 a.m.

Faretable

Passenger (adult or child) \$6.00 per single journey

Freight

General cargo-negotiable

Journey time

30 minutes

#### No. C.C. 7

### Cheung Chau to Tai Long

Timetable

From Cheung Chau From Tai Long

Daily

7.30 a.m. 8.00 a.m. 10.30 a.m. 11.00 a.m.

Faretable

Passenger (adult or child) \$6.00 per single journey

Freight General cargo-negotiable

Journey time

30 minutes

#### No. C.C. 8

### Cheung Chau Public Pier to Sai Wan

Timetable

According to demand

Faretable

**Passengers** 

Locals

Adult: \$1.00 per single journey
Child and student: \$0.70 per single journey
People aged 60 or over: \$0.50 per single journey
child and student (lower than secondary school level): \$0.50 per single journey

Others and Tourists \$2.50 per single journey

Freight

General cargo-negotiable

Journey time 7 minutes

#### No. C.P. 9

#### Castle Peak Bay to San Shek Wan/Sha Lo Wan

Timetable

According to demand

Faretable

Passengers

Adult: \$15.00 per single journey Child: \$8.00 per single journey

Freight

General cargo—negotiable

Journey time

Castle Peak Bay to San Shek Wan: 75 minutes Castle Peak Bay to Sha Lo Wan: 90 minutes

#### No. C.P. 11

#### Tai O to Tuen Mun via Sha Lo Wan

Timetable

From Tai O

From Tuen Mun

Mondays to Saturdays only (except Chinese festivals)

7.00 a.m.

3.30 p.m.

Subject to weather and tidal conditions.

The timetable may be changed according to weather and tidal conditions. Additional sailings may be operated to meet demand.

#### Faretable

Passengers (adult or child)

Tai O

\$9.00

\$15.00

\$13.00

Sha Lo Wan

Tuen Mun

Fare per single journey

Freight

General cargo-negotiable

Journey time (minutes)

Tai O

30

Sha Lo Wan 60

90

Tuen Mun

#### No. C.P. 15

### Tung Chung to Castle Peak Bay

#### Timetable

From Castle Peak Bay

From Tung Chung

Daily

10.30 a.m. 2.30 p.m. 8.00 a.m. 1.00 p.m.

5.45 p.m. 4.30 p.m.

#### Faretable.

Passengers (adult or child)

Tung Chung to Castle Peak Bay: \$10.00 per single journey

Tung Chung to Castle Peak Bay: \$12.00 per single journey

General cargo—negotiable

Journey time

Tung Chung to Castle Peak Bay: 55 minutes

#### No. S.K. 4

### Sai Kung to Kiu Tsui/Hap Mun Bay/Yim Tin Tsai

#### Timetable

7.00 a.m. to 8.00 p.m. (daily) according to demand

#### Faretable

Passengers (adult or child)

Sai Kung to Kiu Tsui: \$9.00 per single journey

Sai Kung to Hap Mun Bay: \$9.00 per single journey

Sai Kung to Yim Tin Tsai; \$9.00 per single journey

Freight General cargo—negotiable

Journey time

Sai Kung to Kiu Tsui: 12 minutes Sai Kung to Hap Mun Bay: 20 minutes Sai Kung to Yim Tin Tsai: 18 minutes

#### No. S.K. 6

### Pak Sha Wan to Kiu Tsui/Hap Mun Bay/Sam Sing Wan

Timetable
According to demand

Faretable

Passengers (adult or child)

Pak Sha Wan to Kiu Tsui: \$8.00 per return journey Pak Sha Wan to Hap Mun Bay: \$8.00 per return journey Pak Sha Wan to Sam Sing Wan: \$6.00 per return journey

Freight
General cargo—negotiable

Journey time

Pak Sha Wan to Kiu Tsui: 25 minutes Pak Sha Wan to Hap Mun Bay: 25 minutes Pak Sha Wan to Sam Sing Wan: 10 minutes

#### No. S.K. 7

#### Sai Kung to Kiu Tsui/Hap Mun Bay/Yim Tin Tsai/Tai She Wan/Kau Sai/Leung Shuen Wan

Timetable
According to demand

#### Faretable

Passengers (adult or child)

Sai Kung to Kiu Tsui: \$18.00 per return journey Sai Kung to Hap Mun Bay: \$20.00 per return journey

Sai Kung to Yim Tin Tsai: \$22.00 per return journey

Sai Kung to Tai She Wan: \$22.00 per return journey Sai Kung to Kau Sai: \$24.00 per return journey

Sai Kung to Leung Shuen Wan: \$28.00 per return journey

Freight

General cargo-negotiable

Journey time

Sai Kung to Kiu Tsui: 15 minutes Sai Kung to Hap Mun Bay: 25 minutes Sai Kung to Yim Tin Tsai: 25 minutes Sai Kung to Tai She Wan: 45 minutes Sai Kung to Kau Sai: 60 minutes Sai Kung to Leung Shuen Wan: 60 minutes

### No. S.K. 12

# Pak Sha Wan to Kui Tsui/Hap Mun Bay/Yim Tin Tsai/Sam Sing Wan

Timetable According to demand	
Faretable	Journey time minutes
Passengers (adult or child) Pak Sha Wan to Kiu Tsui: \$10.00 per return journey Pak Sha Wan to Hap Mun Bay: \$10.00 per return journey Pak Sha Wan to Yim Tin Tsai: \$10.00 per return journey Pak Sha Wan to Sam Sing Wan: \$6.00 per return journey	40 30 40 10
Freight General cargo—negotiable	-
No. S.K. 15	
Sai Kung to Kiu Tsui/Wong Yi Chau/Leung Shuen Wan	
Timetable	
According to demand  Faretable	Journey time
	minutes
Passengers (adult or child)	
Sai Kung to Kiu Tsui: \$5.00 per single journey	15
Sai Kung to Wong Yi Chau; \$6.00 per single journey Sai Kung to Leung Shuen Wan: \$8.00 per single journey	30 45
	43
Freight General cargo—negotiable	
No. S.K. 18	
Sai Kung to Kiu Tsui/Yim Tin Tsai/Kau Sai	
W 11.	
Timetable According to demand	
Faretable	Journey time minutes
Passengers (adult or child)	1.5
Sai Kung to Kiu Tsui: \$5.00 per single journey Sai Kung to Yim Tin Tsai: \$5.00 per single journey Sai Kung to Kau Sai: \$7.00 per single journey	15 30 45

Freight General cargo-negotiable

#### No. S.K. 19

# Pak Sha Wan to Kiu Tsul/Hap Mun Bay/Sam Sing Wan/Ma Nam Wat/Kau Sal/Leung Shuen Wan

Timetable According to demand	
Faretable	Journey time minute
Passengers (adult or child)	
Pak Sha Wan to Kiu Tsui: \$16.00 per return journey	30
Pak Sha Wan to Hap Mun Bay: \$18.00 per return journey	3( 3(
Pak Sha Wan to Sam Sing Wan: \$10.00 per return journey	10
Pak Sha Wan to Ma Nam Wat: \$10.00 per return journey	15
Pak Sha Wan to Kau Sai: \$20.00 per return journey	45
Pak Sha Wan to Leung Shuen Wan; \$18.00 per return journey	60
Freight General cargo-inegotiable	

# No. S.K. 20

### Sai Kung to Kiu Tsui/Hap Mun Bay/Yim Tin Tsai/Kau Sai/Leung Shuen Wan

Timetable According to demand	
Faretable	Journey time minutes
Passengers (adult or child)	•
Sai Kung to Kiu Tsui: \$9.00 per single journey	15
Sai Kung to Hap Mun Bay: \$9.00 per single journey	20
Sai Kung to Yim Tin Tsai: \$9.00 per single journey	20
Sai Kung to Kau Sai: \$11.00 per single journey	40
Sai Kung to Leung Shuen Wan: \$12.00 per single journey	65
Freight General cargo—negotiable	

### No. S.K. 27

### Sai Kung to Kiu Tsui/Hap Mun Bay/Yim Tin Tsai

Timetable According to demand	
Faretable	Journey time minutes
Passengers (adult or child)	
Sai Kung to Kiu Tsui: 10.00 per single journey	15
Sai Kung to Hap Mun Bay: \$13.00 per single journey	20
Sai Kung to Yim Tin Tsai: \$13.00 per single journey	20
Freight General cargo—negotiable	

# No. S.K. 30

# Sai Kung to Kiu Tsui/Hap Mun Bay/Yim Tin Tsai/Kau Sai/Leung Shuen Wan

Sai Kung to Kiu Tsui/Hap Mun Bay/Yim Tin Tsai/Kan Sai/Leung Shuen Wan		
Timetable According to demand		
Faretable	Journey time	
	minutes	
Passengers (adult or child)		
Sai Kung to Kiu Tsui: \$6.00 per single journey	15	
Sai Kung to Hap Mun Bay: \$7.00 per single journey	30	
Sai Kung to Yim Tin Tsai: \$7.00 per single journey Sai Kung to Kau Sai: \$8.00 per single journey	25 40	
Sai Kung to Leung Shuen Wan: \$8.00 per single journey	50	
Freight General cargo—negotiable		
No. S.K. 33		
Sai Kung to Kiu Tsui/Hap Mun Bay/Yim Tin Tsai/I	Kau Sai/Leung Shuen Wan	
Timetable According to demand		
Faretable	Journey time	
	minutes	
Passengers (adult or child)		
Sai Kung to Kiu Tsui: \$5.00 per single journey	15	
Sai Kung to Hap Mun Bay: \$5.00 per single journey Sai Kung to Yim Tin Tsai: \$5.00 per single journey	20 18	
Sai Kung to Tai She Wan: \$7.00 per single journey	45	
Freight		
General cargo—negotiable		
No. S.K. 34		
Sai Kung to Kiu Tsui/Hap Mun Bay/Yim Tin Tsai/Kau Sai/Nam Fung Wan/Leung Shuen Wan		
Timetable	•	
According to demand  Faretable	Journey time	
Faretable	minutes	
Passengers (adult or child) Sai Kung to Kiu Tsui: \$5.00 per single journey	15	
Sai Kung to Hap Mun Bay: \$5.00 per single journey	25	
Sai Kung to Yim Tin Tsai: \$5.00 per single journey	25	
Sai Kung to Kau Sai: \$8.00 per single journey	40 70	
Sai Kung to Nam Fung Wan: \$8.00 per single journey Sai Kung to Leung Shuen Wan: \$8.00 per single journey	60	
Freight General cargo—negotiable		
+		

### Sai Kung to Kiu Tsui/Yim Tin Tsai/Kau Sai

Inetable According to demand	
Faretable	Journey time minutes
Passengers (adult or child)	
Sai Kung to Kiu Tsui: \$5.00 per single journey	20
Sai Kung to Yim Tin Tsai: \$5.00 per single journey	25
Sai Kung to Kau Sai: \$6.00 per single journey	40
Freight	
General cargo—negotiable	

### No. S.K. 38

### Sai Kung to Kiu Tsui/Hap Mun Bay/Yim Tin Tsai//Nam Fung Wan/Leung Shuen Wan

#### Timetable

7.00 a.m. to 7.00 p.m. (daily) according to demand

### Sai Kung to Leung Shuen Wan

Mondays to Saturdays (Public Holidays excepted)

9.00 a.m. from Leung Shuen Wan to Sai Kung 2.30 p.m. from Sai Kung to Leung Shuen Wan Holidays: According to damand

Faretable	Journey time minutes
Passengers (adult or child)	
Sai Kung to Kiu Tsui: \$7.00 per single journey	15
Sai Kung to Hap Mun Bay: \$8.00 per single journey	25
Sai Kung to Yim Tin Tsai: \$8.00 per single journey	20
Sai Kung to Nam Fung Wan: \$12.00 per single journey	60
Sai Kung to Leung Shuen Wan: \$10.00 per single journey (locals)	50
\$12.00 per single journey (others)	
Sai Kung to Leung Shuen Wan: (Sundays and Public Holidays)	50
\$10.00 per single journey (locals)	
\$14.00 per single journey (others)	

Freight
General cargo—negotiable

### No. S.K. 39

### Pak Sha Wan to Sam Sing Wan/Hap Mun Bay/Kau Sai

Faretable	Journey time minutes
Passengers (adult or child)	
Pak Sha Wan to Sam Sing Wan: \$6.00 per return journey	10
Pak Sha Wan to Hap Mun Bay: \$10.00 per return journey	10
Pak Sha Wan to Kau Sai: \$12.00 per return journey	30
Freight	40
General cargo—negotiable	
No. S.K. 41	
Sai Kung to Kiu Tsui/Leung Shuen Wan	
Timetable According to demand	
•	
Faretable	Journey time
	minutes
Passengers (adult or child)	
Sai Kung to Kiu Tsui: \$5.00 per single journey	15
Sai Kung to Leung Shuen Wan: \$8.00 per single journey	60
Freight General cargo—negotiable	
No. S.K. 44	
Sai Kung to Kiu Tsui/Hap Mun Bay/Yim Tin Tsai/Kau Sai/Leung S	Shuen Wan
Timetable	
According to demand	
Faretable	Journey time
	minutes
D	
Passengers (adult or child)	20
Sai Kung to Kiu Tsui: \$6.00 per single journey	20 30
Sai Kung to Hap Mun Bay: \$7.00 per single journey	25
Sai Kung to Yim Tin Tsai: \$6.00 per single journey	45
Sai Kung to Kau Sai: \$9.00 per single journey Sai Kung to Leung Shuen Wan: \$12.00 per single journey	60
Sat King to Leaning States Watt, \$12.00 per Single Journey	00
No. S.K. 46	
Sai Kung to Kiu Tsui/Yim Tin Tsai/Kau Sai/Leung Shuen Wan/Ta	i She Wan
Timetable	
According to demand	
Faretable	Journey time
	minutes
Passengers (adult or child)	
Sai Kung to Kiu Tsui: \$5.00 per single journey	. 15
Sai Kung to Yim Tin Tsai: \$5.00 per single journey	15
Sai Kung to Kau Sai: \$6.00 per single journey	40
Sai Kung to Leung Shuen Wan: \$8.00 per single journey	60
Sai Kung to Tai She Wan: \$7.00 per single journey	50

Freight General cargo-negotiable

### No. S.K. 50

Sai Kung to Kiu Tsui/Hap Mun Bay/Yim Tin Tsai	
Timetable According to demand	
Faretable	Journey time minutes
Passengers (adult or child) Sai Kung to Kiu Tsui: \$5.00 per single journey Sai Kung to Hap Mun Bay: \$7.00 per single journey Sai Kung to Yim Tin Tsai: \$6.00 per single journey	15 35 25
Freight General cargo—negotiable	
No. S.K. 51	
Sai Kung to Kiu Tsui/Hap Mun Bay/Yim Tin Tsai/Tai She Wan	
Timetable According to demand Faretable	Journey time minutes
Passengers (adult or child) Sai Kung to Kin Tsui: \$5.00 per single journey Sai Kung to Hap Mun Bay: \$5.00 per single journey Sai Kung to Yim Tin Tsai: \$5.00 per single journey Sai Kung to Yim Tin Tsai: \$5.00 per single journey Sai Kung to Tai She Wan: \$7.00 per single journey	15 30 25 45
Freight General cargo—negotiable	•
No. S.K. 53	
Sat Kung to Kiu Tsui/Yim Tin Tsai/Leung Shuen Wan/Pak Lap	
Timetable According to demand	
Faretable	Journey tîme mînutes
Passengers (adult or child)	

Freight General cargo-negotiable

Sai Kung to Kiu Tsui: \$10.00 per single journey
Sai Kung to Yim Tin Tsai: \$10.00 per single journey
Sai Kung to Leung Shuen Wan: \$15.00 per single journey
Sai Kung to Pak Lap: \$20.00 per single journey

Sai Kung to Kiu Tsni/Hap Mun Bay/Yim Tin Tsai/Kau Sai/Leung Shuen	Wan
Timetable	
According to demand	
Faretable	Journey time
	minutes
Passengers (adult or child)	
Sai Kung to Kiu Tsui: \$18.00 per single journey	10
Sai Kung to Hap Mun Bay: \$20.00 per single journey Sai Kung to Yim Tin Tsai: \$20.00 per single journey	20
Sai Kung to Yan 13ai: \$20.00 per single journey	20 35
Sai Kung to Leung Shuen Wan: \$30.00 per single journey	60
	•
Freight General cargo—negotiable	
Ocheral cargo—negotiable	
No. S.K. 63	
Sai Kung to Kiu Tsui/Hap Mun Bay/Yim Tin Tsai	
Timetable	
According to demand	
Faretable	Journey time
	minutes
Passengers (adult or child)	
Sai Kung to Kiu Tsui: \$5.00 per single journey	15
Sai Kung to Hap Mun Bay: \$5.00 per single journey	25
Sai Kung to Yim Tin Tsai: \$5.00 per single journey	25
Freight	
General cargo—negotiable	
No. S.K. 71	
CONTRACTOR AND ADDRESS OF THE OWNER	
Sai Kung to Kiu Tsui/Hap Mun Bay/Yim Tin Tsai/Tai She Wan	
Timetable	
According to demand	
Faretable	Journey time
	minutes
Passengers (adult or child)	
Sai Kung to Kiu Tsui: \$5.00 per single journey	15
Sai Kung to Hap Mun Bay: \$5.00 per single journey	20
Sai Kung to Yim Tin Tsai: \$5.00 per single journey	20
Sai Kung to Tai She Wan: \$7.00 per single journey	45
Freight	
General cargo—negotiable	

# Pak Sha Wan to Sam Sing Wan/Kiu Tsui/Hap Mun Bay/Yim Tin Tsai/Kau Sai/Leung Shuen Wan

Timetable According to demand	
Faretable	Journey time minutes
Passengers (adult or child)	
Pak Sha Wan to Sam Sing Wan: \$6.00 per return journey	10
Pak Sha Wan to Kiu Tsui: \$10.00 per return journey	25
Pak Sha Wan to Hap Mun Bay: \$10,00 per return journey	25
Pak Sha Wan to Yim Tin Tsai: \$10.00 per return journey	30
Pak Sha Wan to Kau Sai: \$10.00 per return journey	30
Pak Sha Wan to Leung Shuen Wan: \$16.00 per return journey	60
Freight	
General cargo—negotiable	

### No. S.K. 76

# Pak Sha Wan to Kiu Tsui/Hap Mun Bay/Yim Tin Tsai/Sam Sing Wan/Kau Sai

According to demand	
Faretable	Journey time minutes
Passengers (adult or child)	
Pak Sha Wan to Kiu Tsui: \$8.00 per return journey	30
Pak Sha Wan to Hap Mun Bay: \$8.00 per return journey	30
Pak Sha Wan to Yim Tin Tsai: \$8.00 per return journey	50
Pak Sha Wan to Sam Sing Wan: \$6.00 per return journey	30
Pak Sha Wan to Kau Sai: \$12.00 per return journey	60
Freight	
General cargo—negotiable	

### No. S.K. 78

# Sai Kung to Kiu Tsui/Hap Mun Bay/Ylm Tin Tsai/Kau Sai/Leung Shuen Wan/Tai She Wan

Timetable According to demand	
Faretable	Journey time minutes
Passengers (adult or child)	
Sai Kung to Kiu Tsui: \$8.00 per single journey	20
Sai Kung to Hap Mun Bay: \$8.00 per single journey	20
Sai Kung to Yim Tin Tsai: \$8.00 per single journey	20
Sai Kung to Kau Sai: \$10.00 per single journey	40
Sai Kung to Leung Shuen Wan: \$15.00 per single journey	60
Sai Kung to Tai She Wan: \$12.00 per single journey	50
Freight	

General cargo—negotiable

# Sai Kung to Kiu Tsui/Yim Tin Tsai/Pak Wan

Timetable According to demand	
Faretable	Journey time minutes
Passengers (adult or child) Sai Kung to Kiu Tsui: \$5.00 per single journey Sai Kung to Yim Tin Tsai: \$5.00 per single journey Sai Kung to Pak Wan: \$8.00 per single journey	12 20 30
Freight General cargo—negotiable	
No. S.K. 80	
Pak Sha Wan to Kiu Tsui/Hap Mun Bay/Sam Sing Wan	
Timetable According to demand	
Faretable	Journey time minutes
Passengers (adult or child) Pak Sha Wan to Kiu Tsui: \$10.00 per return journey Pak Sha Wan to Hap Mun Bay: \$10.00 per return journey Pak Sha Wan to Sam Sing Wan: \$6.00 per return journey	40 30 10
Freight General cargo—negotiable	
No. S.K. 82	
Sai Kung to Kiu Tsui/Leung Shuen Wan	
Timetable According to demand	
Faretable	Journey time minutes
Passengers (adult or child) Sai Kung to Kiu Tsui: \$5.00 per single journey Sai Kung to Leung Shuen Wan: \$8.00 per single journey	15 55
Freight General cargo—negotiable	

### No. S.K. 83

### Sai Kung to Kiu Tsui/Hap Mun Bay/Yim Tin Tsai

Faretable	Journey time minutes
Passengers (adult or child) Sai Kung to Kiu Tsui: \$9.00 per single journey Sai Kung to Hap Mun Bay: \$10.00 per single journey Sai Kung to Yim Tin Tsai: \$10.00 per single journey	15 20 20
Freight General cargo—negotiable	

## Sai Kung to Kiu Tsui/Hap Mun Bay/Yim Tin Tsai/Kau Sai/Leung Shuen Wan

Timetable According to demand	
Faretable	Journey time minutes
Passengers (adult or child)	
Sai Kung to Kiu Tsui: \$5.00 per single journey	15
Sai Kung to Hap Mun Bay: \$5.00 per single journey	15
Sai Kung to Yim Tin Tsai: \$5.00 per single journey	15
Sai Kung to Kau Sai: \$7.00 per single journey	40
Sai Kung to Leung Shuen Wan: \$10.00 per single journey	60
Freight General cargonegotiable	

### No. S.K. 93

### Sai Kung to Hap Mun Bay/Leung Shuen Wan/Sai Wan

Timetable According to demand	
Faretable	Journey time minutes
Passengers (adult or child)	
Sai Kung to Hap Mun Bay: \$5.00 per single journey	20
Sai Kung to Leung Shuen Wan: \$8.00 per single journey	60
Sai Kung to Sai Wan: \$12.00 per single journey	120
Freight General cargo—negotiable	

### No. S.K. 97

### Pak Sha Wan to Kiu Tsul/Hap Mun Bay/Yim Tin Tsal/Sam Sing Wan/Leung Shuen Wan

	201	
Faretable	Journey time minutes	
Passengers (adult or child) Pak Sha Wan to Kiu Tsui: \$10.00 per return journey Pak Sha Wan to Hap Mun Bay: \$10.00 per return journey Pak Sha Wan to Yim Tai Tsai: \$10.00 per return journey Pak Sha Wan to Sam Sing Wan: \$6.00 per return journey Pak Sha Wan to Leung Shuen Wan: \$16.00 per return journey	30 30 30 15 60	
Freight General cargo—negotiable		
No. S.K. 98		
Pak Sha Wan to Kiu Tsui/Hap Mun Bay/Yim Tin Tsai/Sam Sing Wa	tı.	
Timetable According to demand		
Faretable	Journey time minutes	
Passengers (adult or child) Pak Sha Wan to Kiu Tsui: \$10.00 per return journey Pak Sha Wan to Hap Mun Bay: \$10.00 per return journey Pak Sha Wan to Yim Tai Tsai: \$10.00 per return journey Pak Sha Wan to Sam Sing Wan: \$6.00 per return journey	30 30 30 15	
Freight General cargo—negotiable		
No. S.K. 101		
Sai Kung to Kiu Tsui/Hap Mun Bay/Yim Tin Tsai/Wong Yi Chau		
Timetable According to demand		
Faretable	Journey time minutes	
Passengers (adult or child) Sai Kung to Kiu Tsui: \$5.00 per single journey Sai Kung to Hap Mun Bay: \$5.00 per single journey Sai Kung to Yim Tin Tsai: \$5.00 per single journey Sai Kung to Wong Yi Chau: \$6.00 per single journey Freight General cargo—negotiable	15 25 25 30	

# Sai Kung to Kiu Tsui/Hap Mun Bay/Yim Tin Tsai/Leung Shuen Wan

Faretable	Journey time minutes	
Passengers (adult or child) Sai Kung to Kiu Tsui: \$5.00 per single journey Sai Kung to Hap Mun Bay: \$5.00 per single journey Sai Kung to Yim Tin Tsai: \$5.00 per single journey Sai Kung to Leung Shuen Wan: \$8.00 per single journey	15 25 25 50	
Freight General cargo—negotiable		
No. S.K. 103		
Sai Kung to Kau Sai		
Timetable According to demand Faretable  Passengers Adult: \$7.00 per single journey Child: \$4.00 per single journey Freight General cargo—negotiable	Journey time minutes 40	
No. S.K. 108		
Sai Kung to Kiu Tsui/Hap Mun Bay/Yim Tin Tsai		
Timetable Sai Kung to Kiu Tsui/Hap Mun Bay/Yim Tin Tsai According to demand Faretable	<b>.</b>	
raresante	Journey time minutes	
Passengers (adult or child) Sai Kung to Kiu Tsui: \$4.00 per single journey Sai Kung to Hap Mun Bay: \$5.00 per single journey Sai Kung to Yim Tin Tsai: \$5.00 per single journey Freight General cargo—negotiable	15 20 20	

# Pak Sha Wan to Kiu Tsui/Hap Mun Bay/Yim Tin Tsai/Sam Sing Wan

Faretable	Journey time minutes
Passengers (adult or child) Pak Sha Wan to Kiu Tsui: \$10.00 per return journey Pak Sha Wan to Hap Mun Bay; \$10.00 per return journey Pak Sha Wan to Yim Tai Tsai: \$10.00 per return journey Pak Sha Wan to Sam Sing Wan: \$6.00 per return journey Freight General cargo—negotiable	40 30 40 10

# Sai Kung to Kiu Tsui/Hap Mun Bay/Yim Tin Tsai/Kau Sai/Leung Shuen Wan

Timetable	
7.00 a.m. to 7.00 p.m. (daily) according to demand	
Faretable	Journey time minutes
Passengers (adult or child)	
Sai Kung to Kiu Tsui: \$8.00 per single journey	12
Sai Kung to Hap Mun Bay: \$9.00 per single journey	20
Sai Kung to Yim Tin Tsai: \$9.00 per single journey	18
Sai Kung to Kau Sai: \$10.00 per single journey	40
Sai Kung to Leung Shuen Wan: \$10.00 per single journey	50
Freight General cargo—negotiable	

### No. S.K. 112

## Sai Kung to Kiu Tsui/Hap Mun Bay/Yim Tin Tsai/Kau Sai/Lenng Shuen Wan/ Nam Fung Wan/Tai Long Sai Wan

Timetable According to demand	
Faretable	Journey time minutes
Passengers (adult or child)	
Sai Kung to Kiu Tsui: \$6.00 per single journey	10
Sai Kung to Hap Mun Bay: \$7.00 per single journey	15
Sai Kung to Yim Tin Tsai: \$7.00 per single journey	15
Sai Kung to Kau Sai: \$8.00 per single journey	25
Sai Kung to Leung Shuen Wan: \$10.00 per single journey	50
Sai Kung to Nam Fung Wan: \$10.00 per single journey	60
Sai Kung to Tai Long Sai Wan: \$13.00 per single journey	90
(Mondays to Fridays)	
\$15.00 per single journey	
(Saturdays, Sundays and Public Holidays)	

Freight
General cargo—negotiable

## Sai Kung to Kiu Tsui/Hap Mun Bay/Wong Yi Chau

Timetable According to demand	
Faretable	Journey time minutes
Passengers (adult or child)	
Sai Kung to Kiu Tsui: \$7.00 per single journey	15
Sai Kung to Hap Mun Bay: \$8.00 per single journey	20
Sai Kung to Wong Yi Chau: \$8.00 per single journey	30
Freight General cargo—negotiable	

### - No. S.K. 120

### Sai Kung to Kiu Tsui/Hap Mun Bay/Yim Tin Tsai/Kau Sai/Leung Shuen Wan

Timetable According to demand	
Faretable	Journey time minutes
Passengers (adult or child) Sai Kung to Kin Tsui: \$5.00 per single journey Sai Kung to Hap Mun Bay: \$6.00 per single journey Sai Kung to Yim Tin Tsai: \$5.00 per single journey Sai Kung to Kau Sai: \$8.00 per single journey Sai Kung to Leung Shuen Wan: \$8.00 per single journey	15 20 15 45 45
Freight General cargo—negotiable	

### No. S.K. 121

# Pak Sha Wan to Kiu Tsui/Hap Mun Bay/Yim Tin Tsai/Leung Shuen Wan

Timetable According to demand Faretable	Journey time minutes
Passengers (adult or child) Pak Sha Wan to Kiu Tsui: \$10.00 per return journey Pak Sha Wan to Hap Mun Bay: \$10.00 per return journey Pak Sha Wan to Yim Tin Tsai: \$10.00 per return journey	20 20 20
Pak Sha Wan to Leung Shuen Wan: \$20.00 per return journey  Freight  General cargo—negotiable	45

# Pak Sha Wan to Hap Mun Bay/Sam Sing Wan

Timetable According to demand	
Faretable	Journey time minutes
Passengers (adult or child) Pak Sha Wan to Hap Mun Bay: \$10.00 per return journey Pak Sha Wan to Sam Sing Wan: \$6.00 per return journey	45 15
Freight General cargo—negotiable	

### No. S.K. 123

# Sai Kung to Kiu Tsui/Hap Mun Bay/Sam Sing Wan/Ma Nam Wat/Kau Sai/Leung Shuen Wan

Timetable According to demand	
Faretable	Journey time minutes
Passengers (adult or child)	
Sai Kung to Kiu Tsui: \$10.00 per return journey	40
Sai Kung to Hap Mun Bay: \$10.00 per return journey	30
Sai Kung to Sam Sing Wan: \$6.00 per return journey	10
Sai Kung to Ma Nam Wat: \$6.00 per return journey	10
Sai Kung to Kau Sai: \$14.00 per return journey	40
Sai Kung to Leung Shuen Wan: \$16.00 per return journey	60
Freight General cargo—negotiable	

### No. S.K. 124

# Pak Sha Wan te Kiu Tsui/Hap Mun Bay/Sam Sing Wan/Kau Sai

Timetable According to demand	
Faretable	Journey time minutes
Passengers (adult or child) Pak Sha Wan to Kiu Tsui: \$7.00 per single journey Pak Sha Wan to Hap Mun Bay: \$7.00 per single journey Pak Sha Wan to Sam Sing Wan: \$5.00 per single journey Pak Sha Wan to Kau Sai: \$8.00 per single journey	30 30 10 40
Freight General cargo—negotiable	

### Pak Sha Wan to Kiu Tsui/Hap Mun Bay/Sam Sing Wan/Kau Sai

Timetable According to demand	
Faretable	Journey time minutes
Passengers (adult or child) Pak Sha Wan to Kiu Tsui: \$7.00 per single journey	30
Pak Sha Wan to Hap Mun Bay: \$7.00 per single journey Pak Sha Wan to Sam Sìng Wan: \$5.00 per single journey Pak Sha Wan to Kan Sai: \$8.00 per single journey	30 10 40
Freight General cargo—negotiable	
No. S.K. 126	
Sai Kung to Sam Sing Wan/Hap Mun Bay/Yim Tin Tsai/Kiu Tsui/Leung	Shuen Wan
Timetable According to demand	
Faretable	Journey tîme minutes
Passengers (adult or child)	
Sai Kung to Sam Sing Wan: \$6.00 per return journey	8
Sai Kung to Hap Mun Bay: \$10.00 per return journey	30
Sai Kung to Yim Tin Tsai: \$16.00 per return journey	45
Sai Kung to Kiu Tsui: \$12.00 per return journey Sai Kung to Leung Shuen Wan: \$16.00 per return journey	30 30
	30
Freight General cargonegotiable	
. No. S.K. 128	
Sai Kung to Kiu Tsui/Hap Mun Bay/Yim Tin Tsai/Leung Shuen Wan/Tai Sh	e Wan/Kau Saí
Timetable According to demand	
Faretable	Journey time

Passengers (adult or child)
Sai Kung to Kiu Tsui: \$5.00 per single journey
15
Sai Kung to Hap Mun Bay: \$5.00 per single journey
25
Sai Kung to Yim Tin Tsai: \$5.00 per single journey
25
Sai Kung to Leung Shuen Wan: \$8.00 per single journey
60
Sai Kung to Tai She Wan: \$7.00 per single journey
50
Sai Kung to Kau Sai: \$6.00 per single journey
40

Freight General cargo-negotiable

# Sai Kung to Kiu Tsui/Hap Mun Bay/Yim Tin Tsai/Kau Sai/Leung Shuen Wan

Timetable	
From 7.00 a.m. to 7.00 p.m. (daily) according to demand	
Faretable	Journey time
	minutes
Passengers (adult or child)	
Sai Kung to Kiu Tsui: \$8.00 per single journey	20
Sai Kung to Hap Mun Bay: \$10.00 per single journey	30
Sai Kung to Yim Tin Tsai: \$10.00 per single journey	30
Sai Kung to Kau Sai: \$12.00 per single journey	40
Sai Kung to Leung Shuen Wan: \$15.00 per single journey	60
Freight	
General cargo—negotiable	
No. S.K. 130	
Sai Kung to Kiu Tsui/Hap Mun Bay/Yim Tin Tsai/Tai She Wan/Leung	Shuen Wan
Timetable	
From 7.00 a.m. to 7.00 p.m. (daily) according to demand	
Faretable	Journey time
1 th etable	minutes
Passengers (adult or child)	
Sai Kung to Kiu Tsui: \$8.00 per single journey	20
Sai Kung to Hap Mun Bay: \$8.00 per single journey	30 30
Sai Kung to Yim Tin Tsai: \$8.00 per single journey Sai Kung to Tai She Wan: \$12.00 per single journey	50 \$0
Sai Kung to Leung Shuen Wan: \$12.00 per single journey	60
Freight Control of the Control of th	
General cargo—negotiable	
No. S.K. 132	
Sai Kung to Kiu Tsui/Hap Mun Bay/Yim Tin Tsai	
Timetable	
According to demand	
Faretable	Journey time
2 10 010000	minutes
N	
Passengers (adult or child)	15
Sai Kung to Kiu Tsui: \$9.00 per single journey Sai Kung to Hap Mun Bay: \$9.00 per single journey	25
Sai Kung to Yim Tin Tsai: \$9.00 per single journey	25
Freight	
General cargo—negotiable	

### Pak Sha Wan to Sam Sing Wan/Hap Mun Bay/Kau Sai

Timetable According to demand	
Faretable	Journey time minutes
Passengers (adult or child)	
Pak Sha Wan to Sam Sing Wan: \$6.00 per return journey	10
Pak Sha Wan to Hap Mun Bay: \$10.00 per return journey	30
Pak Sha Wan to Kau Sai: \$12.00 per return journey	40
Freight	
General cargo—negotiable	

### No. S.K. 134

# Sai Kung to Kiu Tsui/Hap Mun Bay/Yim Tin Tsai

Timetable According to demand	
Faretable	Journey time minutes
Passengers (adult or child) Sai Kung to Kiu Tsui: \$5.00 per single journey	15
Sai Kung to Hap Mun Bay: \$5.00 per single journey Sai Kung to Yim Tin Tsai: \$5.00 per single journey	20 20
Freight General cargo—negotiable	

# No. S.K. 135

# . Sai Kung to Kiu Tsui/Hap Mun Bay/Sam Sing Wan/Kau Sai/Leung Shuen Wan

Timetable According to demand	
Faretable	Journey time minutes
Passengers (adult or child)	
Sai Kung to Kiu Tsui: \$18.00 per return journey	20
Sai Kung to Hap Mun Bay: \$20.00 per return journey	20
Sai Kung to Sam Sing Wan: \$17.00 per return journey	7
Sai Kung to Kau Sai: \$27.00 per return journey	10
Sai Kung to Leung Shuen Wan: \$30.00 per return journey	30
Freight General cargo—negotiable	

# Sal Kung to Kiu Tsui/Hap Mun Bay/Yim Tin Tsai/Kau Sai/Leung Shuen Wan

Timetable According to demand Faretable	Journey time minutes
Passengers (adult or child) Sai Kung to Kiu Tsui: \$6.00 per single journey Sai Kung to Hap Mun Bay: \$7.00 per single journey Sai Kung to Yim Tin Tsai: \$7.00 per single journey Sai Kung to Kau Sai: \$8.00 per single journey Sai Kung to Leung Shuen Wan: \$8.00 per single journey	15 25 25 40 45
Freight General cargo—negotiable	

### No. S.K. 138

### Pak Sha Wan to Kiu Tsui/Hap Mun Bay/Yim Tin Tsai/Sam Sing Wan

Timetable	
According to demand	
Faretable	Journey time minutes
Passengers (adult or child)	
Pak Sha Wan to Kiu Tsai: \$10.00 per return journey	40
Pak Sha Wan to Hap Mun Bay: \$10.00 per return journey	30
Pak Sha Wan to Yim Tin Tsai: \$10.00 per return journey	40
Pak Sha Wan to Sam Sing Wan: \$6.00 per return journey	10
Freight	
General cargo—negotiable	

### No. S.K. 139

### Sai Kung to Kiu Tsui/Hap Mun Bay/Yim Tin Tsai

Timetable 7.00 a.m. to 7:00 p.m. (daily) according to demand Faretable	Journey time minutes
Passengers (adult or child) Sai Kung to Kiu Tsui: \$5.00 per single journey Sai Kung to Hap Mun Bay: \$6.00 per single journey Sai Kung to Yim Tin Tsai: \$6.00 per single journey Freight General cargo—negotiable	. 12 20 18

### Sai Kung to Kiu Tsui/Hap Mun Bay/Yim Tin Tsai

Timetable	
7.00 a.m. to 7:00 p.m. (daily) according to demand	
Faretable	Journey time minutes
Passengers (adult or child)	
Sai Kung to Kiu Tsui: \$5.00	20
Sai Kung to Hap Mun Bay: \$5.00	30
Sai Kung to Yim Tin Tsai: \$5.00	25

#### No. S.K. 141

### Sai Kung to Kiu Tsui/Hap Mun Bay/Yim Tin Tsai

Timetable	
8.00 a.m. to 7:00 p.m. (daily) according to demand	
Faretable	Journey time minutes
Passengers (adult or child)	
Sai Kung to Kiu Tsui: \$10.00 per single journey	15
Sai Kung to Hap Mun Bay: \$10.00 per single journey	25
Sai Kung to Yim Tin Tsai: \$10.00 per single journey	25

#### No. S.K. 142

### Sai Kung to Tai Long Sai Wan/Ham Tin

### Timetable

From Sai Kung	From Ham Tin
*9.00 a.m.	*5.00 p.m.

<sup>\*</sup>Sailing Schedule will be cancelled subject to adverse weather

### Faretable

Passengers (adult or child)

Mondays, Wednesday, Fridays (Public Holidays except) Sai Kung to Tai Long Sai Wan: \$20.00 per single journey Sai Kung to Ham Tin: \$20.00 per single journey

Sundays and Public Holidays

Sai Kung to Tai Long Sai Wan: \$25.00 per single journey Sai Kung to Ham Tin: \$25.00 per single journey

Freight General cargo-negotiable

Journey Time

Sai Kung to Tai Long Sai Wan: 90 minutes Sai Kung to Ham Tin: 100 minutes

### Sai Kung to Kiu Tsui/Hap Mun Bay/Nam Fung Wan

Timetable
According to demand

#### Faretable

Passengers (adult or child)

Sai Kung to Kiu Tsui: \$5.00 per single journey Sai Kung to Hap Mun Bay: \$5.00 per single journey Sai Kung to Nam Fung Wan: \$10.00 per single journey

Freight General cargo—negotiable

### Journey Time

Sai Kung to Kiu Tsui: 15 minutes Sai Kung to Hap Mun Bay: 25 minutes Sai Kung to Nam Fung Wan: 45 minutes

#### No. S.K.W. 3

### Sai Wan Ho to Joss House Bay via Tung Lung Island

Timetable

From Sai Wan Ho

From Tung Lung Chau

Saturdays, Sundays and Public Holidays

8.30 a.m. 3.30 p.m. 9.30 a.m. 5.00 p.m.

Mondays to Fridays (Public Holidays excepts)
According to demand

#### Faretable

Passengers

Adult: \$6.00 per single journey Child: \$3.00 per single journey

Freight

General cargo-negotiable

#### Journey Time (minutes)

Sai Wan Ho

30 Tung Lung Island

35 5 Joss House Bay

### No. T.P. 2

# Tap Mun to Tai Tan via Ko Lau Wan

1

Timetable		
From Tap M	lun	From Tai Tan
		Mondays to Saturdays (Public Holidays excepted)
7.45 a.m. 9.45 a.m. 11.45 a.m. 1.45 p.m. 3.45 p.m. From Tap M		8.20 a.m. 10.20 a.m. 12.20 p.m. 2.20 p.m. 4.20 p.m. From Tai Tan Sundays and Public Holidays
7.45 a.m. 9.45 a.m. 11.45 a.m. 1.45 p.m. 3.45 p.m. 5.00 p.m. 6.20 p.m.		8.20 a.m. 10.20 a.m. 12.20 p.m. 2.20 p.m. 4.20 p.m. 5.40 p.m. 7.10 p.m.
Faretable		
Passengers (adult or child) Mondays to Saturdays (excepted Public Holidays) Tap Mun to Tai Tan: \$6.00 per single journey Ko Lau Wan to Tap Mun: \$3.00 per single journey Sundays and Public Holidays Tap Mun to Tai Tan: \$8.00 per single journey Ko Lau Wan to Tap Mun: \$4.00 per single journey		
Freight General	cargo—nego	iiable
Journey Tin	re (minutes)	
Tap Mun 15	Ko Lau Wa	n
30	15	Tai Tan

### No. T.P. 4

### Sha Tau Kok to Lai Chi Wo/Sai Lau Kong/Sam Ah Village/Kat O

Timetable	
From Lai Chi Wo	From Sha Tau Kok
	Mondays to Fridays
6.30 a.m.	8.30 a.m.
2.00 р.т.	1.30 p.m.

From Sha Tau Kok to Sai Lau Kong: According to demand From Sam Ah Village to Kat O: According to demand

#### Faretable

**Passengers** 

Sha Tan Kok to Lai Chi Wo Adult: \$20.00 per single journey

Child: \$10.00 per single journey Sha Tau Kok to Sai Lau Kong

Adult: \$10.00

Child: \$5.00 Sam Ah Village to Kat O

Adult: \$12.00 Child: \$10.00

Freight

General cargo-negotiable

Journey time

Sha Tau Kok to Lai Chi Wo/Sai Lau Kong: 35 minutes Sam Ah Village to Kat O: 30 minutes

### No. T.P. 7

### Sha Tau Kok to Kuk Po

Timetable From Kuk Po	From Sha Tau Kok	-	Frequency minutes
	Daily		
6.30 a.m 11.00 a.m. 1.45 p.m 4.45 p.m.	6.45 a.m 11.15 a.m. 1.30 p.m 5.30 p.m.		30 60

### Faretable

Passengers

Adult: \$2.50 per single journey Child: \$1.50 per single journey

Freight

General cargo-negotiable

Journey time

10 minutes

#### No. T.P. 10

### Sha Tau Kok to Kuk Po

Timetable

According to demand

Faretable

Passengers (adult or child)

Sha Tau Kok to Kuk Po: \$2.50 per single journey

Freigh

General cargo-negotiable

Journey time

10 minutes

### No. T.P. 12

### Sha Tau Kok to Fung Hang

Timetable According to demand

#### Faretable

Passengers (per single journey)
Adult: \$2.50
Child: \$1.00
Freight
General cargo—negotiable

Journey time

10 minutes

### No. T.P. 13

### Sha Tau Kok to Ap Chau

Timetable According to demand

### Faretable

Passengers

Adult: \$4.00 per single journey Child: \$2.00 per single journey

Freight

General cargo-negotiable

Journey time 25 minutes

#### No. T.P. 14

### Sha Tau Kok to Kat O

#### Timetable

From Sha Tau Kok	From Kat O
	Daily
8.30 a.m.	6.00 a.m. (A)
12.00 noon	6.30 a.m. (B)
2.45 p.m.	10.00 a.m.
5.30 p.m. (A)	1.15 p.m.
5.00 p.m. (B)	4.00 p.m.

- (A) Sailing time from 1st May to 31st October
- (B) Sailing time from 1st November to 30th April

### Faretable

Passengers

Adult: \$7.00 per single journey Child: \$4.00 per single journey

Freight

General cargo-negotiable

Journey time

35 minutes

#### No. T.W. 4

### Tsing Lung Tau to Luk Keng via Tai Tsing Chau

### Timetable

From Tsing Lung Tau	From Luk Keng
	Daily
7.45 a.m.	7.00 a.m.
9.30 a.m.	8.15 a.m.
11.00 a.m.	10.00 a.m.
1.00 p.m.	11.30 a.m.
2.30 p.m.	1.30 p.m.
4.00 p.m.	3.00 p.m.
5.30 p.m.	5.00 p.m.

Additional sailings may be operated on Sundays and Public Holidays to meet recreational demand

### Faretable

Passengers (adult or child) (per single journey)

Tsing Lung Tau to Luk Keng: \$8.00

Journey time

Tsing Lung Tau to Luk Keng: 30 minutes

### No. T.W. 7

### Ma Wan to Sham Tseng via Tai Chuen/Fa Peng/Tso Wan

### Timetable

11/10/12010	
From Ma Wan	From Sham Tseng
(Direct sailing to Sham Tseng)	(Direct sailing to Ma Wan)
6.00 a.m.	6.15 a.m.
6.30 a.m.	6.45 a.m.
7.00 a.m.	7.15 a.m.
7.30 a.m.	7.45 a.m.
8.00 a.m.	*8.30 a.m.
9.00 a.m.	**9.30 a.m.
10,10 a.m.	10.30 a.m.
11.00 a.m.	11.30 a.m.
12.00 (noon)	*12.30 p.m.
1.15 p.m.	1.30 p.m.
2,00 p.m.	2.30 p.m.
3.00 p.m.	3.30 p.m.
•	•

From Ma Wan	From Sham Tseng
(Direct sailing to Sham Tseng)	(Direct sailing to Ma Wan)
4.00 p.m.	*4.30 p.m.
5.00 p.m.	5.15 p.m.
5.30 p.m.	5,45 p.m.
6.00 p.m.	6.15 p.m.
6.30 p.m.	6.45 p.m.
7.00 p.m.	7.15 p.m.
7.30 p.m.	7.45 p.m.
8.00 p.m.	8.30 p.m.
9.15 p.m.	9.30 p.m.
10.15 p.m.	10.30 p.m.
11.15 p.m.	11.30 p.m.

\*Sailings from Sham Tseng via Tai Chuen, Fa Peng, Tso Wan to Ma Wan
\*\*Supplementary sailing operated if required to meet traffic demand

#### Faretable

#### Passengers

Mondays to Saturdays (Public Holidays excepted)
Ma Wan to Sham Tseng: \$3.00 per single journey
Ma Wan to Tai Chuen: \$3.50 per single journey
Ma Wan to Tso Wan/Fa Peng: \$5.50 per single journey
Sham Tseng to Tai Chuen: \$5.50 per single journey
Sham Tseng to Tso Wan/Fa Peng: \$6.50 per single journey
Sundays and Public Holidays
Ma Wan to Sham Tseng: \$4.50 per single journey
Ma Wan to Tso Wan/Fa Peng: \$6.50 per single journey
Ma Wan to Tso Wan/Fa Peng: \$6.50 per single journey
Sham Tseng to Tso Wan/Fa Peng: \$7.50 per single journey
Child under 6 years—Free

Adult monthly ticket \$90.00

Child 6 to 10 years - \$2.00

Student monthly ticket \$25.00

Freight
General cargo—negotiable

### Journey time (minutes)

Ma W	an			
5	Tai Chi	ien		
20	15	Fa Peng		
25	20	5	Tso Wan	
35	30	15	10	Ma Wan
12	Sham T	seng		

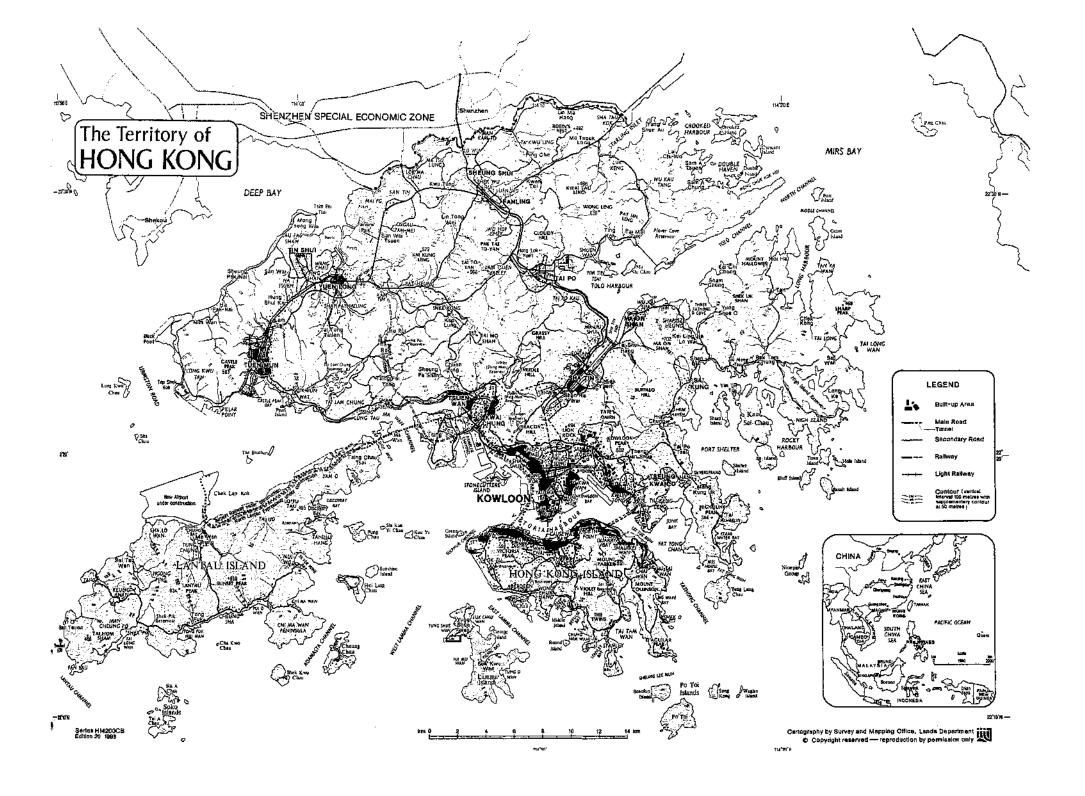
# Road Traffic (Public Service Vehicles) Regulations FIFTH SCHEDULE

### TAXI FARES (as at 4 February 1996)

1.	Ţaxi	s licensed to operate in Hong Kong and Kowloon	\$14.00 for the first 2 kilometres or any part thereof and \$1.20 for every 200 metres or part thereof thereafter.
2.	Taxi	s licensed to operate in the New Territories	\$11.80 for the first 2 kilometres or any part thereof and \$1.10 for every 200 metres or part thereof thereafter.
3.	Taxi	s licensed to operate within Lantau	\$10.00 for the first 2 kilometres or any part thereof and \$1.00 for every 200 metres or part thereof thereafter.
4.	Wait	ring Time	
	(i)	Taxis licensed to operate in Hong Kong and Kowloon: For every period of 1 minute or part thereof during which the taxi is hired but not in motion	\$1.20
	(ii)	Taxis licensed to operate in the New Territories:  For every period of 1 minute or part thereof during which the taxi is hired but not in motion	\$1.10
	(iii)	Taxis licensed to operate within Lantau: For every period of 1 minute or part thereof during which the taxi is hired but not in motion	\$1.00
5.	Add	itional Fares	
	(i)	Taxis licensed to operate in Hong Kong and Kowloon: For every article of baggage carried in accordance with regulation 41*	\$5.00
	(ii)	Taxis licensed to operate in the New Territories: For every article of baggage carried in accordance with regulation 41*	\$4.00
	(iii)	Taxis licensed to operate within Lantau: For every article of baggage carried in accordance with regulation 41*	\$4.00
	` '	Taxis licensed to operate in Hong Kong and Kowloon: For every animal or bird carried in accordance with regulation 42**	\$5.00
	(v)	Taxis licensed to operate in the New Territories: For every animal or bird carried in accordance with regulation 42**	\$4.00
	(vi)	Taxis licensed to operate within Lantau: For every animal or bird carried in accordance with regulation 42**	\$4.00

(vii)	For every hiring involing the payment of a toll charge, other than a toll charge for the use of the Lion Rock Tunnel, the Aberdeen Tunnel, the Shing Mun Tunnels, the Tseung Kwan O Tunnel or the Tate's Caim Tunnel	Twice the oppropriate toll Charge, or in the case of a journey, which starts from a cross-harbour taxi stand, a single toll charge.	
(viii)	For every hiring involing the payment of a toil charge, for the use of the Lion Rock Tunnel, the Aberdeen Tunnel, the Shing Mun Tunnels, the Tseung Kwan O Tunnel or the Tate's Cairn Tunnel	A single toll charge	
(ix)	For every hiring involing the crossing the harbour by vehicular ferry	Twice the appropriate ferry Charge	
(x)	For every hiring involing the payment of a tax under the Cross-Harbour Tunnel (Passage Tax) Ordinance 1984	Twice the appropriate tax, or in the case of a journey which starts from a cross-harbour taxi stand, a single passage tax.	
(xi)	Taxis licensed to operate in Hong Kong and Kowloon: For every hiring arranged through telephone booking	\$5.00	
(xii)	Taxis licensed to operate in the New Territories: For every hiring arranged through telephone booking	\$4.00	
(xiii)	Taxis licensed to operate on Lantau: For every hiring arranged through telephone booking	\$5.00	
Regulation 41 states that no goods other than nersonal hand happage shall be carried on a taxi			

- Regulation 41 states that no goods other than personal hand baggage shall be carried on a taxi.
   The personal hand baggage should be securely wrapped and should not be of a dangerous or offensive nature.
- \*\* Regulation 42 states that the carriage of animals and birds on a taxi and the terms and conditions, under which they are carried shall be at the sole discretion of the taxi driver. In addition, the passenger shall be responsible for any damage caused to the vehicle by the animal or bird.







.

Please return this book by date due

Date Due		2101007	
	VOT.		
		FOR L	Aiv
······································			
	·		<del></del>

